
# National Register of Historic Places Inventory—Nomination Form



See instructions in *How to Complete National Register Forms* Type all entries—complete applicable sections

<u>1.</u>	Nam	<u>1e</u>						
histo	ric Co	ollege Hi	ll Hist	oric	District		And the second s	
and/o	r common	San	ne		_			
2.	Loca	ation	TN	19	and	u.s.	70/79	
street	& number	See (	Continu	ation	Sheet			not for publication
city, t	own Bro	ownsville			vi	icinity of	congressional district	Seventh
state	Tenne	essee		code	047	county	Haywood	code 075
3.	Clas	sifica	ition					
_X t s _X s	district building(s) structure	Ownershi public privat _X_ both Public Ac in pro	e equisitio		Accessib X yes: r	cupied in progress le	Present Use agricultureX commercialX educational entertainment government industrial military	museum park X private residence religious scientific transportation other:
4.	Own	er of	Proj	per	ty			
name		Multiple	- Owner	s				
street	& number							
city, t	own	_			vi	cinity of	state	
<u>5.</u>	Loca	ation	of L	ega	l Des	criptic	on	
court	house, regi	stry of deed	s, etc.	_1	Haywood (	County Cou	rthouse	
street	& number				Court Squ	ıare		
city, t	own	_		_1	Brownsvil	le	state	Tennessee 39012
<b>6.</b>	Rep	resen	tatio	on i	n Exi	sting	Surveys	<del>_</del>
title	Histori	cally & A	rchite	ctura	LInvento	has this pro	perty been determined el	egible? _X_ yes no
date		, 1979				-	federal X sta	
depos		urvey record	s Tei	nnesse	ee Histor	ical Comm		
city, t	own 47	21 Trousd	ale Dr	ive, I	Nashville		state ]	Tennessee 37219

#### 7. Description

Condition		Check one	Check one	No. 49 moved c. 1912	from	site	of	No.	51
excellent good fair	, deteriorated ruins unexposed	unaltered _X_ altered	X original site X moved date	No. 61 moved c. 1890	from	site	<u>o</u> f	No.	81

#### Describe the present and original (if known) physical appearance

Brownsville, the county seat of Haywood County, is located in southwestern Tennessee. The College Hill Historic District is irregular in shape and located west of the court square. It includes eighty-three buildings, one site (a cemetery), and a single vacant lot. Seventy-five buildings and the cemetery contribute to the significance of the district, and there are eleven buildings and the vacant lot that are intrusive. Seventy-seven of the buildings in the district are residences and there are four commercial buildings, one school, and a community center complex.

#### Buildings and sites which contribute to the character of the district.

- 1. Harbert-Hooper House (843 West Main Street): 1859, Greek Revival one and one half story frame cottage, weatherboarded, raised brick foundation, porch with square pillars and simple trim, headlight and side lights, 2 interior brick chimneys, lighted gable, painted buff with dark brown, louvered shutters.
- 2. Anderson-Austin-Moss House (West Main Street): ca. 1867, Gothic Revival one and one half story frame house, weatherboarded, shouldered architraves on first story door and windows and lancet windows in upper story, projecting center gabled porch chamber, porch with polygonal columns and ornate trim, head light and side lights, 2 interior brick chimneys, 2 gable dormers, painted white.
- 4. Bond House, "Whitehall" (727 West Main Street): 1868, Greek Revival 2 story frame house, weatherboarded, low hip roof, cornice with modillions, 3-bay double portico with 4 polygonal pillars, 4 interior end brick chimneys, painted white with green louvered shutters.
- 5. Herring-Mullikin House (605 West Main Street): ca. 1850 vernacular 1 story frame cottage, weatherboarded, front porch in antis with round columns, four interior brick chimneys, painted white with green louvered shutters.
- 6. Christman House (103 North Grand Avenue): ca. 1940, one and one half story frame house, weatherboarded, two interior dormers, entrance porch supported by wooden columns.
- 7. Haywood County High School, "Brownsville Baptist Female College," (127 North Grand): 1852, two story brick building with 4 interior chimneys, hip roof, stuccoed, altered C. 1911, new brick veneer facade.
- 8. Gray House (233 North Grand): ca. 1880, frame cottage with weatherboard siding, delicately shaped label molds over windows and doors, wrap around porch, 3 sides of the house added ca. 1910, bay window added c. 1910, two interior gable end chimneys, painted white.
- 9. Walpole House (241 North Grand): ca. 1950, one story frame house with brick veneer, Herringbone pattern window sized insert in front gable, gable over front door, one gable end chimney.
- 10. Thomas-Harper House (251 North Grand): 1856, two story frame house with weatherboard siding with exterior gable end brick chimneys, double porch stretching almost the full length of the facade added about 1883, contains elements of the Eastlake design, hood molds over windows added at that time, frontice pieces around doorways first and second

#### 8. Significance

Period prehistoric 1400–1499 1500–1599 1600–1799 X 1800–1899 X 1900–	Areas of Significance—C  archeology-prehistoric y agriculture X architecture art commerce communications		g landscape architectul _X_ law _x_ literature military music	re religion science sculpture social/ humanitarian theater transportation other (specify)
Specific dates	C. 1824-C. 1950	Builder/Architect	Varied	

Statement of Significance (in one paragraph)

College Hill Historic District derives its name from the Brownsville Female College complex constructed in 1852 and centrally located in the district at 127 North Grand (#7) in Brownsville, Tennessee. Brownsville, the county seat of Haywood County, was laid off in 1823 and named in honor of General Jacob Brown, distinguished in the War of 1812. As Brownsville prospered and grew in the three decades prior to the War Between the States, one of the primary growth areas was to the west of the town square. This area extended out West Main Street, West Margin Street marking the southern boundary of the town, and College Street leading to the Brownsville Female College. Many of the town's leading citizens, who were involved in the settling and development of Brownsville and Haywood County, chose this district as the initial homesites for their families. The building of fine homes in this area by the leading citizens of Brownsville which began in the mid-1820's, continued through the 19th century and well into the 20th century. Thomas Bond, who came to Brownsville from North Carolina in 1826, is best remembered for the beautiful homes he was responsible for having built in the ditrict. Two of these homes, the Bond-Livingston-Tripp House (#58) and the Nelson House (#78) still stand on West Main Street. James Bond, a nephew of Thomas Bond, was responsible for several other lovely homes built during the nineteenth century. The Harbert-Hooper House (#1) and the Thornton House (#48) built for the President of the Brownsville Female College in 1851 are both attributed to James Bond. In addition, Bond was responsible for the acquisition of the property on which the Brownsville Female College (#7) was constructed in 1852. H. C. Anderson, an early settler who developed large farming interests in western Haywood County and later became a leading merchant of Brownsville built the Anderson-Austin-Moss House (#2) circa 1867. Folk House, "Villa di Rosa", built circa 1857 was the birthplace and home of the Honorable Joseph W. Folk, later to become governor of Missouri. Noted author and world traveler Richard Halliburton was born in the McLemore-Thomas House (#11) located at 719 Key Corner Road. Other early settlers and residents who contributed significantly to the development of Brownsville and the College Hill District and who resided in the district were John Bomer, lumberman, president of Brownsville Bank and former Mayor of Brownsville, whose home was on West College (#45); Spencer Thomas, a trustee of the University of Tennessee and president of Brownsville Savings Bank resided in one of the earlier homes built in the district circa 1856, on North Grand (#10) and Judge John R. Bond, prominent attorney and jurist lived many years at "Whitehall" (ca. 1868) on West Main (#4). From this representation of residents in the district who were the leaders in the development of Brownsville and Haywood County from an economic, legal, political and social standpoint, it is demonstrated that the residential area encompassed by the College Hill District was of primary significance in the establishment of Brownsville as a center of culture and trade in West Tennessee. In addition, due to the rapid growth and prosperity in Brownsville during the nineteenth century, structures in the district exhibit a full range of architectural styles from the Greek Revival beginning in the 1820s through Gothic Revival of the 1860s and 70s to Victorian homes of the late

#### 9. Major Bibliographical References

"West Tennessee Combination Directory," <u>Circulating Directory Company</u>, Louisville, Ky.,1872. Taylor, Mrs. Lee Bond, "A Sketch of Haywood County," Haywood County Directory, October 1948. "Brownsville's Richard Halliburton Turned Dreams into Realities," <u>The Tattler</u>, February 1966. Deed Records, Haywood County Courthouse.

10. Geographical Data	a UTM NOT	VERIFIED
Acreage of nominated property 96  Quadrangle name Brownsville	ACREAGE NOT	VERIFIED 1:24000
UMT References See Continuation Sheet		
Zone Easting Northing	B Zone	Easting Northing
C	D	
GLU LLUL LLUL	H	
Verbal boundary description and justification	n	
Refer to last entry in Item No. 8		
List all states and counties for properties ov	erlapping state or c	ounty boundaries
state code	county	code
state code	county	code
11. Form Prepared By		
name/title Mr. and Mrs. Wallace C. Mor	rey, Jr., and Mrs	s. Emma Nunn
name/title Mr. and Mrs. Wallace C. Moroganization Haywood County Historical S C/O Wallace C. Morey, S street & number Route 5, Box 296	Society d	ate December 11, 1979 elephone 772-4178
organization Haywood County Historical S C/O Wallace C. Morey, G	Society d Jr.	ate December 11, 1979
organization Haywood County Historical S C/O Wallace C. Morey, S street & number Route 5, Box 296 city or town Brownsville	Society d Jr. to	ate December 11, 1979 elephone 772-4178
organization Haywood County Historical S C/O Wallace C. Morey, S street & number Route 5, Box 296 city or town Brownsville	Society d Jr. servation	ate December 11, 1979 elephone 772-4178 tate Tennessee 38013
organization Haywood County Historical S C/O Wallace C. Morey, S street & number Route 5, Box 296 city or town Brownsville 12. State Historic Pres	Society d Jr. servation	ate December 11, 1979 elephone 772-4178 tate Tennessee 38013
organization Haywood County Historical S  C/O Wallace C. Morey, S street & number Route 5, Box 296  city or town Brownsville  12. State Historic Pres  The evaluated significance of this property within the	Society d  Jr.  s  Servation  ne state is:  X local  er for the National Histor the National Register	ate December 11, 1979  elephone 772-4178  tate Tennessee 38013  Officer Certification  oric Preservation Act of 1966 (Public Law 89- and certify that it has been evaluated
organization Haywood County Historical S  C/O Wallace C. Morey, S street & number Route 5, Box 296  city or town Brownsville  12. State Historic Pres  The evaluated significance of this property within the national state  As the designated State Historic Preservation Office 665), I hereby nominate this property for inclusion in	Society d  Jr.  s  Servation  ne state is:  X local  er for the National Histor the National Register	ate December 11, 1979  elephone 772-4178  tate Tennessee 38013  Officer Certification  oric Preservation Act of 1966 (Public Law 89- and certify that it has been evaluated
organization Haywood County Historical S  C/O Wallace C. Morey, S street & number Route 5, Box 296  city or town Brownsville  12. State Historic Pres  The evaluated significance of this property within the national state  As the designated State Historic Preservation Office 665), I hereby nominate this property for inclusion is according to the criteria and procedures set forth by State Historic Preservation Officer signature  title Executive Director, Tennessee Historic Preservation Officer State Historic Preservati	Society  Jr.  to  Servation  ne state is:  X local  er for the National History the Heritage Conserv  L. H.	elephone 772-4178  tate Tennessee 38013  Officer Certification  oric Preservation Act of 1966 (Public Law 89- and certify that it has been evaluated ation and Recreation Service.
organization Haywood County Historical School	Society  Jr.  to  Servation  ne state is:  X local  er for the National History the Heritage Conserv  L. H.	elephone 772-4178  tate Tennessee 38013  Officer Certification  oric Preservation Act of 1966 (Public Law 89- and certify that it has been evaluated ation and Recreation Service.
organization Haywood County Historical School	Society  Jr.  to  Servation  ne state is:  X local  er for the National History the Heritage Conserv  L. H.	elephone 772-4178  tate Tennessee 38013  Officer Certification  oric Preservation Act of 1966 (Public Law 89- and certify that it has been evaluated ation and Recreation Service.
organization Haywood County Historical School	Society  Jr.  to  Servation  ne state is:  X local  er for the National History the Heritage Conserv  L. H.	elephone 772-4178  tate Tennessee 38013  Officer Certification  oric Preservation Act of 1966 (Public Law 89- and certify that it has been evaluated ation and Recreation Service.

# National Register of Historic Places Inventory—Nomination Form



Continuation sheet

Item number

2

Page

2

Irregular pattern along West College, West Main, West Margin, and Key Corner Street; North Grand, North McLemore and Russell Avenues and Williamsburg Lane

## National Register of Historic Places Inventory—Nomination Form



Continuation sheet

Item number

4

Page 2

#### PROPERTY OWNERS

- 1. Mr. and Mrs. Jefferson M. Hooper 843 West Main Street Brownsville, Tennessee 38012
- 2. Mrs. Charlene Moss West Main Brownsville, TN 38012
- 3. Mr. Walter Powell 807 West Main Street Brownsville, TN 38012
- 4. Mrs. Maxwell Bond 727 West Main Street Brownsville, TN 38012
- 5. Mr. and Mrs. Stanley Mullikin, Jr. 605 West Main Street Brownsville, TN 38012
- 6. Mr. Charles W. Christman 103 North Grand Avenue Brownsville, Tennessee 38012
- 7. Haywood County Board of Education 900 East Main Street Brownsville, TN 38012
- 8. Mrs. John T. Gray 233 North Grand Avenue Brownsville, TN 38012
- 9. Mr. Newman R. Walpole 241 North Grand Avenue Brownsville, TN 38012
- 10. Mrs. Bess Bomer Harper 251 North Grand Avenue Brownsville, TN 38012
- 11. Mr. and Mrs. Jere Williamson, Jr. 719 Key Corner Street Brownsville, TN 38012

- 12. Mrs. Arthur Smith, Sr. 625 West College Street Brownsville, TN 38012
- 13. Mr. Moody Castellaw 615 West College Street Brownsville, TN 38012
- 14. Mr. and Mrs.John B. Bond 611 West College Street Brownsville, TN 38012
- 15. Mr. & Mrs. Stanley Mullikin, Jr. 605 West College Street Brownsville, TN 38012
- 16. Mr. and Mrs. Jerry Smith 521 West College Street Brownsville, TN 38012
- 17. Mrs. Guy Burton
  513 West College Street
  Brownsville, TN 38012
- 18. Mr. and Mrs. Alex Claiborne 509 West College Street Brownsville, TN 38012
- 19. Mr. and Mrs. Billy J. Reece 901 Vivian Village Brownsville, TN 38012
- 20. Mr. and Mrs. Selle English 433 West College Street Brownsville, TN 38012
- 21. Mrs. J.R. Wilson
  425 West College Street
  Brownsville, TN 38012
- 22. Mrs. H.N. Grose 417 West College Street Brownsville, TN 38012

## National Register of Historic Places Inventory—Nomination Form



Continuation sheet Item number 4 Page 3

- 23. Mr. and Mrs. Raymond Terry Scallions 413 West College Street Brownsville, TN 38012
- 24. Mr. and Mrs. Otha Leek 403 West College Street Brownsville, TN 38012
- 25. Mr. Joe Taylor, Mayor
  City of Brownsville City Hall
  111 North Washington Avenue
  Brownsville, TN 38012
- 26. Mrs. Paul Sims 327 West College Street Brownsville, TN 38012
- 27. Mr. and Mrs. Franklin Smith 321 West College Street Brownsville, TN 38012
- 28. Mrs. Carolyn Key Raney 315 West College Street Brownsville, TN 38012
- 29. Mr. D.L. Lovett
  313 West College Street
  Brownsville, TN 38012
- Mrs. Marjorie W. Smoot
   307 West College Street
   Brownsville, TN 38012
- 31. Mr. Harbert Thornton, Jr. 308 West College Street Brownsville, TN 38012
- 32. Mrs. Harbert Thornton, Sr. 318 West College Street Brownsville, TN 38012
- 33. Mr. and Mrs. Dean Woodard P.O. Box 186 Hornbeak, TN 38232
- 34. Mr.and Mrs. Henry L. Carlton, Jr. 340 West College Street Brownsville, TN 38012

- 35. Mrs. Gladys Waetzel 344 West College Street Brownsville, TN 38012
- 36. Miss Kathleen Livingston 410 West College Street Brownsville, TN 38012
- 37. Mr. Jerry L. Wilson 416 West College Street Brownsville, TN 38012
- 38. Mr. and Mrs. Walter F. Duncan 1334 Dovercrest Memphis, TN 38100
- 39. Mr. and Mrs. Walter F. Duncan 1334 Dovercrest Memphis, TN 38100
- 40. Mr. and Mrs. Rooks Cobb 504 West College Street Brownsville, TN 38012
- 41. Mr. Solon Hamer 514 West College Street Brownsville, TN 38012
- 42. Mr. and Mrs. Ronald C. Richards 522 West College Street Brownsville, TN 38012
- 43. Mrs. F.B. Crawford 606 West College Street Brownsville, TN 38012
- 44. Mr. and Mrs. A. W. Ferguson 616 West College Street Brownsville, TN 38012
- 45. Mr. Dan Bomer 626 West College Street Brownsville, TN 38012
- 46. Mr. and Mrs. J.D. Clinton P.O. Box 179 Brownsville, TN 38012
- 47. Mrs. Melissa Taylor MacKenzie 647 West Main Street Brownsville, TN 38012

59. Mr. and Mrs. Jerry Kizer

430 West Main Street

Brownsville, TN 38012

# National Register of Historic Places Inventory—Nomination Form



71. Mr. Jim Tom Newsom

604 West Margin Street

Brownsville, TN 38012

	rentory—Nonlination Fo	riii		
Contin	nuation sheet	Item number	4	Page 4
48.	Mrs. Helen Thornton Lutz 561 Clover Lane Perrysburg, Ohio 43551	6	0.	Mrs. R. C. Hawkins Vaughn Road Nashville, TN 37221
49.	Mrs. and Mrs. Owen Burgess 629 West Main Street Brownsville, TN 38012	6	1.	Mrs. J.W. Dickinson 105 South McLemore Avenue Brownsville, TN 38012
50.	Mrs. Marshall Mulherin 621 West Main Street Brownsville, TN 38012	6	2.	Mrs. Helen C. Reid 812 North Park Avenue Brownsville, TN 38012
51.	Mr. and Mrs. L.K. Livingston, Jr. 611 West Main Street Brownsville, TN 38012	6	3.	Mr. Ben Bridgewater 421 North Lafayette Avenue Brownsville, TN 38012
52.	Mrs. Ann Nuckolls 603 West Main Street Brownsville, TN 38012	6	4.	Mrs. Charles Laster 511 West Margin Street Brownsville, TN 38012
53.	Mr. and Mrs. William M. Lea 601 West Main Street Brownsville, TN 38012	6	5.	Mr. Landell Vestal 228 South Grand Avenue Brownsville, TN 38012
54.	Mrs. Norma Lee Smith 511 West Main Street Brownsville, TN 38012	6	6.	Mr. Isaac Lowell 506 West Margin Street Brownsville, TN 38012
55.	Mr. and Mrs. E.D. Thompson 503 West Main Street Brownsville, TN 38012	6	<b>7.</b>	Mr. Eugene Cain 510 West Margin Street Brownsville, TN 38012
56.	Miss Jessie May Harvey 429 West Main Street Brownsville, TN 38012	6	8.	Mr. Joseph Howse 516 West Margin Street Brownsville, TN 38012
57.	Mrs. J.T. Davis 419 West Main Street Brownsville, TN 38012	6	9.	Mrs. T.B. Haralson 520 West Margin Street Brownsville, TN 38012
58.	Rev. Charles A. Tripp 420 West Main Street Brownsville, TN 38012	7	'O.	Mr. James White 526 West Margin Street Brownsville, TN 38012

## National Register of Historic Places Inventory—Nomination Form



Continuation sheet

Item number 4

Page 5

- 72. Mr. James C. Black, Jr. 610 West Margin Street Brownsville, TN 38012
  - Ms. Dorothy Ann Kent 610 West Margin Street Brownsville, TN 38012
- 73. Ms. Annie Mae Martin 616 West Margin Street Brownsville, TN 38012
- 74. Mr. E. Pershing Sills 622 West Margin Street Brownsville, TN 38012
- 75. Mr. Roy Sullivan 631 West Margin Street Brownsville, TN 38012
- 76. Mr. Robert W. Haywood 617 West Margin Street Brownsville, TN 38012
- 77. Mrs. Rosa Haywood 122 South Grand Avenue Brownsville, TN 38012
- 78. Mr. and Mrs. Robert Brantley 21 South Grand Avenue Brownsville, TN 38012
- 79. Mr. and Mrs. Louis Sellari 630 West Main Street Brownsville, TN 38012
- 80. Mr. and Mrs. Louis Sellari 630 West Main Street
- 81. Haywood County Board of Education 900 East Main Street Brownsville, TN 38012

- 82. Mr. and Mrs. Louis Sellari 630 West Main Street Brownsville, TN 38012
- 83. Mr. C.T. Hooper 236 North Grand Avenue Brownsville, TN 38012
- 84. Mrs. Rosa Haywood 122 South Grand Avenue Brownsville, TN 38012
- 85. Mr. Joe Taylor, Mayor City of Brownsville City Hall Ill North Washington Avenue Brownsville, TN 38012

#### **National Register of Historic Places Inventory—Nomination Form**



Continuation sheet

Item number


7

Page

floor added also at that time, painted white with dark green louvered shutters.

- 11. McLemore-Thomas House (719 Key Corner): ca. 1870, two story brick townhouse with Greek Revival entrance portico supported by fluted Doric columns, segmentally arched windows, scrolled modillions, dentilled cornice, louvered shutters; ca. 1830 frame structure attached to rear.
- 12. King-Smith House (625 West College): ca. 1850 vernacular 1 story frame cottage, weatherboarded, front porch in antis with square columns, four interior brick chimneys, painted white with green louvered shutters.
- Ray-Castellaw House (615 West College): ca. 1940, two story frame house with brick 13. veneer, classical pediment over entrance.
- 14. Dickinson-Bond House (611 West College): 1913, one story frame house with weatherboard siding, rectangular head and side lights, wood columns support the wrap-around porch, single attic dormer, painted white.
- Mullikin House (605 West College): ca. 1850 Greek Revival cottage, head lights and 15. side lights around entrance, front porch supported by wooden columns, lintels over windows, painted olive with dark green louvered shutters.
- Short-Smith House (521 West College): ca. 1898, one story frame house with weatherboard siding, ca. 1920 porch wraps around front and side supported by wooden columns, semi-circular window, entrance door surrounded by beveled edge cut tulip glass, painted white.
- 17. Burton House (513 West College): ca. 1935, one and a half story frame house with brick veneer, entrance portico supported by iron columns, elliptical light over door.
- 18. Claiborne House (509 West College): ca. 1935, one and a half story frame house with weatherboard siding, attic dormer.
- Reece House (503 West College): ca. 1945, one and a half story frame house with brick veneer, brick chimney on facade.
- 20. English House (433 West College): 19th century, drastically remodeled ca. 1925, one story frame house with weatherboarding, attic dormer, door framed with rectangular head and side lights.
- Escue-Wilson House (425 West College): 1931, one story frame house with weatherborad siding, attic dormer, porch across facade supported by wooden columns on brick pillars.
- 22. Grose House (417 West College): 19th century, one and a half story frame cottage with weatherboard siding, entrance framed by rectangular head and side lights, front porch supported by wooden columns.


## National Register of Historic Places Inventory—Nomination Form



Continuation sheet Item number 7 Page

- 23. Scallions House (411 West College): ca. 1920, one story frame house with weather-board siding.
- 24. Leek House (403 West College): ca. 1920, one and a half story frame with weather-board siding, front porch supported by wooden columns, painted light green.
- 26. Sims House (327 West College): 1932, one story frame house with weatherboard siding.
- 27. Russell-Tamm-Lesser-Smith House (321 West College): ca. 1875, one story frame cottage with weatherboard siding and shingles on bay window, front porch supported by wooden columns exhibiting Eastlake influence, painted pale green with medium green trim.
- 28. Freeman-Raney House (315 West College): ca. 1925, one and a half story frame house with weatherboard siding, porch supported by wooden columns, painted white.
- 29. Freeman-Lovett House (313 West College): ca. 1925, one a half story frame house with weatherboard siding, attic dormer, front porch supported by wooden columns.
- 30. Smoot House (307 W. College): ca. 1925, one story frame house with weatherboard siding, attic dormer, porch supported by iron grill columns.
- 31. Thornton duplex (308 West College): ca. 1950, one story frame duplex cased with weatherboard siding.
- 32. Thornton House (318 West College): ca. 1944, wood frame house covered with weatherboard siding, portico supported with paried wood columns, wood railing, painted white with green louvered shutters.
- 33. Woodard House (338 West College): ca. 1850 Greek Revival cottage, weatherboard, front portico supported by four square wood columns, wood railing, painted white.
- 34. Carlton House (340 West College): mid-nineteenth century, one story frame cottage cased with weatherboard siding, front porch supported by wood columns, dentilled cornice, foor crowned by elliptical fanlight, painted white with green louvered shutters.
- 35. Carpenter-Waetzel House (417 West College): ca. 1895, one story frame cottage with weatherboard siding, turned grill across top of porch, elaborate hood molds, porch supported by turned wood columns, painted white.
- 36. Livingston House (410 West College): ca. 1890, one story wood frame cottage with weatherboard siding, front porch supported by square wood columns, painted white.

## National Register of Historic Places Inventory—Nomination Form



Continuation sheet

Item number


P

7

Page 4

- 37. Bauman-Wilson House (416 West College): ca. 1900, one story frame house with weatherboard siding, porch wrap around front and sides supported by wood columns on brick piers.
- 38. Duncan House (424 West College): ca. 1885, one story frame cottage with weather-boarding siding, front porch includes some Eastlake details, painted dark yellow. This house has been destroyed by fire since the nomination was completed.
- 39. Duncan House (West College): ca. 1930, frame house with weatherboard siding, one story enclosed front porch, painted olive green.
- 40. Ragland-Cobb House (504 West College): ca. 1932, frame house with brick veneer, eyebrow attic windows, arched entrance, porch supported by two wood columns, side porch supported by wood columns.
- 41. Rothschild-Hamer House (514 West College): ca. 1925, frame house with brick veneer, stone entrance, half stone chimney, Tudor Revival, simulated half timber gables, no front gable.
- 42. Richards House (522 West College): ca. 1925, Tudor Revival, frame house with brick veneer, clustered chimney stacks on facade, Tudor arched entrance way and simulated half timber gable on facade, painted buff with dark brown shutters and roof, modern guest cottage constructed in 1970s in rear.
- 43. Turner-Crawford House (606 West College): ca. 1913, one story wood frame with brick veneer, L-shaped porch supported by square wood columns with wood railing, gable end to street.
- 44. Ferguson House (616 West College): late 19th century, extensively altered, two story frame house with weatherboard siding, two dormers, entrance porch topped by wood railing supported by paired, square wood columns, front door surround with rectangular head and side lights, painted yellow with white trim and red roof.
- 45. Bomer House (626 West College): ca. 1890, two story frame with weatherboard siding with shingles in the gable, porch wraps around three sides of the building supported with paired columns on brick piers, presently painted gray with red standing seam metal roof, several dependencies in the back yard including square well house with pier metal roof and lattice siding.
- 47. Taylor House (647 West Main): ca. 1920, one story frame house covered with weatherboards with brick front porch, painted pale green.
- 48. Thornton House (637 West Main): ca. 1851, Greek Revival, one story brick cottage, covered with hip roof, entrance portico topped with a railing, segmental lintels, shouldered architraves around the front door, door enclosed with rectangular head and side lights, corbelled brick cornice, presently painted red with white trim.

## National Register of Historic Places Inventory—Nomination Form



Continuation sheet

Item number

7

Page 5

- 49. Owen Burgess House (629 West Main): ca. 1880, moved c. 1912, one story frame cottage with weatherboard siding, facade highlighted by a tower cased with shingles and surmounted with a mansard roof tipped with iron cresting, painted white with a green roof.
- 50. Mulherin House (621 West Main): ca. 1933, two story frame house with masonite siding, pedimented hood over entrance, painted buff with dark green louvered shutters, gable roof.
- 51. Livingston House (611 West Main): ca. 1915, two story frame house with weatherboard siding stained brown, field stone chimneys and porch columns and front terrace enclosure.
- 52. Nuckolls House (603 West Main): ca. 1935, one and a half story frame cottage with weatherboard siding, center exterior chimney on facade, gable roof, side carport, painted white.
- 54. Freeman-Smith House (511 West Main): ca. 1930, one and a half story frame cottage with weatherboard siding, attice dormer on facade, front porch supported by square brick columns, painted yellow.
- 55. Drake-Thompson House (503 West Main): ca. 1925, one story frame house with weather-board siding, attic dormer, painted white.
- 56. Harvey House (429 West Main): ca. 1860, two story frame house with weatherboard siding, rectangular head light and side lights around first and second floors doors, double porch across entire facade supported with square columns, two interior gable end brick chimneys, hip roof, one story L-addition in rear, presently painted gray with white trim and white louvered shutters.
- 57. Davis House (419 West Main): 1925, bungalow with clipped gables and simulated timber framing infilled with stucco, two stories.
- 58. Bond-Livingston-Tripp House (420 West Main): 1824, 1830, 1835, Greek Revival two story frame house with weatherboard siding, double portico second floor level enclosed with iron railing, portico supported at each level by paired, square Tuscan columns, shouldered architraves around center door and windows, denticulated cornice, painted white with green louvered shutters.
- 59. Kizer House (930 West Main): ca. 1925, two story frame house with brick veneer and weatherboard siding, gable end to street, flipped gable, entrance door flanked by rectangular side lights.
- 60. Eader-Walker House (508 West Main): ca. 1865, Greek Revival, two story frame house with weatherboard siding, portico stretches full length of the facade, double portico with octagonal columns and a railing, painted white with green louvered shutters.

## National Register of Historic Places Inventory—Nomination Form



Continuation sheet

Item number

7

Page

6

- 61. Bond-Ragland-Dickinson House (105 S. McLemore): ca. 1850, moved c. 1890, Greek Revival, two story frame house with weatherboard siding, two story portico supported by four square columns, second story balcony contained within the portico, front door flanked by pilasters and rectangular head and side lights, hip roof, balcony enclosed with latticed railing, presently painted white with green louvered shutters.
- 62. Reid House (115 S. McLemore): ca. 1910 one story frame house with weatherboard siding, front porch supported by four turned columns, brick pier foundation, painted white.
- 63. Bridgewater House (S. McLemore): ca. 1910, one story frame house with weather-board siding, front porch supported by four turned columns, brick pier foundation, painted yellow.
- 66. Lowell House (506 W. Margin): ca. 1935, one story frame house cased with weatherboards, entrance porch on the side supported with two square columns.
- 67. Cain House (510 West Main): ca. 1940, one story frame house cased with weather-boards, small portico supported with iron columns in an ivy leaf design.
- 69. Haralson House (520 West Margin): ca. 1880, one story frame cottage cased with aluminum siding, delicate label molds over windows and doors, label molds include a bead and reel molding, front porch ornamentation features Eastlake design.
- 70. White House (526 West Margin): ca. 1880, one story cottage, delicate label molds over windows, doorway flanked by pilasters and surmounted by a single transom. One story brick dependency with segmental lintels now attached to rear of house.
- 72. Troy Wallace House (610 West Margin): ca. 1900, one story wood frame house with brick veneer (ca. 1945), projecting portico with two columns, one story frame house with brick veneer also located on property.
- 73. Martin House (616 West Margin): ca. 1935, one story frame house with porch with four square columns, gable end to street, cased with asbestos siding.
- 74. Campbell-Sills House (622 West Margin): ca. 1885, one story frame vernacular cottage cased with weatherboards, delicate label molds over windows and doorway, door surrounded by fanlight with circular and semi-circular tracery, spandrails in doorway accented with applied scrolled ornaments, porch ornamented with elaborate woodwork which includes cutout guadrafalls.
- 75. Sullivan House (631 West Margin): ca. 1850 Greek Revival cottage with interior gable end brick chimneys, rectangular head and side lights surrounding the door, painted white.
- 76. Haywood House (617 West Margin): ca. 1930, one story frame house with weather-board siding, painted white.

### National Register of Historic Places Inventory—Nomination Form



Continuation sheet

Item number

7

Page

7

- 77. Rosa Haywood House (122 South Grand): ca. 1920, one story frame house with brick veneer and weatherboards stained brown.
- 78. Nelson House (21 South Grand): ca. 1865, Gothic Revival, two story frame house cased with weatherboards, second story lancet windows, facade enhanced by three gabels, the center one in a projecting pavilion, corner boards, waved molding on bargeboards, adapted for use as a restaurant.
- 80. Folk House, "Villa di Rosa", (630 West Main): ca. 1857, two story frame house with weatherboard siding, label molds over doors and windows, gable roof, two exterior end brick chimneys, full height portico going across the full facade of the house with iron balcony railing around at the second floor level (c. 1910), (original portico was a two story one bay portico supported by paired, square columns), painted white with green louvered shutters.
- 83. Hooper House (236 Grand); ca. 1929, one story frame house with brick veneer, English Medieval cottage design, shingle roof.
- 85. Oakwood Cemetery (Margin Street): 15.27 A., earliest burials date from the mid-nineteenth century, still in use by the city.

## National Register of Historic Places Inventory—Nomination Form



Continuation sheet

Item number

7

Page 8

#### Nonconforming intrusions detracting from the integrity of the district

- 3. Powell House (807 West Main) c. 1950, one story frame house with brick veneer.
- 25. Vacant Lot (College Street)
- 46. J. D. Clinton's townhouses (106 North Grand): 1979, six connecting condominiums, wood frame cased with brick veneer and aluminum siding, one is two stories, the others are one story.
- 53. Lea House (601 West Main): 1978, two story frame with masonite siding, Colonial Revival (saltbox), one exterior gable end chimney, painted buff with dark slate gray trim and iron oxide red front door.
- 64. Laster Home (511 West Margin): ca. 1952, one story frame house with masonite siding, front porch supported by four turned columns, brick pier foundations, painted white.
- 65. Vestal House (505 West Margin): ca. 1950, one story frame cottage cased with aluminum siding, small portico supported by iron columns with a scroll design.
- 68. Howse House (516 West Margin): ca. 1950, one story frame house with brick veneer and weatherboard siding, front porch supported with iron supports, three part picture window, gable end to street.
- 71. Newsome House (604 West Margin): ca. 1950 one story frame house with aluminum siding.
- 79. Service Stateion (650 West Main Street)
- 81. Anderson Grammar School (620 West Main): ca. 1965 one story brick school building.
- 82. Kream Kastle (16 South Grand): concrete block, brick veneer facade, one story fast food restaurant.
- 84. Fruit Stand (122 South Grand): one story frame fruit stand.

## National Register of Historic Places Inventory—Nomination Form



Continuation sheet

Item number

8

Page

2

nineteenth century containing elements of Eastlake and other prevelant designs of the period. Also included in the district is the Oakwood Cemetery (#85), final resting place of many of the early settlers to which the development of Brownsville is attributed. The earliest burials date in the mid-1840s and the cemetery was enlarged after 1880 to its present boundaries.

For the most part, structures in the district have been well maintained with special emphasis having been placed on stabilizing the structure of the Brownsville Female College and development of this complex into a Brownsville/Haywood County community center. Recognition of the Brownsville Female College and surrounding residential area as being of noteworthy historical significance is a project of the Haywood County Historical Society.

#### Agricultural Significance

Haywood County prospered during its first century of existence due primarily to the development and expansion of agricultural interests in the area. Several of the individuals responsible for this early development and subsequent rapid growth chose the area surrounding the Brownsville Female College as the site for homes which demonstrated their rise in affluency. James Bond, who was responsible for the construction of the Harbert-Hooper House (#1), accumulated one of the greatest fortunes due to agricultural realized in 19th century Tennessee. At one point he cultivated over 35,000 acres aided by over 600 slaves. His production expanded to the point where Bond purchased his own steamboat for the purpose of transporting his many and varied agricultural products to market. H. C. Anderson, who was successful in agricultural endeavors in the Woodville area of Northwest Haywood County, used his accrued fortune to build the Anderson-Austin-Moss House (#2) on West Main. McLemore, one of the earliest surveyors and developers of land for agricultural purposes was responsible for the construction of the McLemore-Thomas House (#11) on Key Corner Road. Other early planters such as the Bomers, Thomases and Nelsons, who cultivated thousands of Haywood County acres during the nineteenth century chose the College Hill District as homesites. The Bomer House (#45), Thomas-Harper House (#10) and Nelson House (#78), all outstanding examples of 19th century architecture, still stand as examples of the prosperity realized by these families through their agricultural activities.

#### Architectural Significance

The College Hill District of Brownsville contains a unique collection of architectural styles ranging from the Greek Revival styles of the early to mid-nineteenth century through a historical progression of styles, including Gothic Revival, Italianate, Eastlake, and Tudor Revival, to a 1978 constructed Colonial Revival saltbox which, though of recent construction, maintains the integrity of the district. This diverse mixture of styles is representative of building trends from the earliest days of settlement in West Tennessee to the present.

### National Register of Historic Places Inventory—Nomination Form



Continuation sheet Item number 8 Page 3

The most frequently visable style of architecture in the district is the Greek Revival as there are 13 houses of this style whose construction predates the War Between the States. Variations of this tyle range from a one story brick cottage as Thornton House (#48) to the large two story double porticoed Bond-Livingston-Tripp House (#58) which expanded (ca. 1824, 1830, 1835) as the needs of the family grew. Although there is a diversity in type within this style, these houses present a uniform appearance with uniform setbacks. Usually one and one half or two stories, weatherboard siding, rectangular head and side lights, single or two story portico with square or octagonal columns. Several of these houses exhibit classical Greek Revival designs and motifs such as single or double porticoes enclosed with iron railings, denticulated cornices, shouldered architraves around entrance doors and windows, exterior end brick chimneys, segmented lintels and doors enclosed with rectangular head and side lights. Although these houses range in age from ca. 1824 to 1865, for the most part they remain unchanged and stand as an outstanding concentration of a style of which such examples continue to decline in the West Tennessee area.

Two fine examples of Gothic Revival homes remain in the district. One, the Anderson-Austin-Moss House (#2), built ca. 1867, exhibits shouldered architraves on the first story door and windows and lancet windows in the second story. This one and one half story weather-board house has a projecting center gables porch chamber fronted by a porch with polygonal columns and ornate trim. The second example, Nelson House (#78) ca. 1865 has a facade enhanced by three gables, the center one in a projecting pavilion. An unusual house in this area is the McLemore-Thomas House (#11), ca. 1870 which is a two story brick townhouse with Greek Revival entrance portico supported by fluted Doric columns with segmentally arched windows, scrolled modillions and dentilled cornice. This structure fronts a two room frame structure built ca. 1830.

Overall, the architecture of the College Hill District reflects the progression of styles from the Greek Revival of the earliest structures through a logical progression of prevailing architectural styles to the present. The care given to detail, selection of building materials and distinctive mixture of styles reflects the concern on the part of the residents to demonstrate an air of affluence and tastefulness. This attitude was not restricted only to the construction of their homes as these residents were primary contributors to the development of Haywood County social, economically and politically.

#### Educational Significance

The Brownsville Female College constructed in 1852 (#7) played a large part in the early educational development of West Tennessee. Organized in 1850 by the West Tennessee Baptist Convention, the school opened its doors to students for the 1852 school year under the direction of Reverend Harvey Ball, professor of languages. Community leaders and residents of the surrounding district such as W. P. Bond and R. S. Thomas were among the first Board of Trustees. The College, offering a full range of instruction such as Greek, Latin, French, German, mental and moral science, astronomy, natural science, mathematics, political economy and history, prospered substantially. The College remained open during the Civil War with only a few local students attending as all boarding students had returned to their homes for the duration of the War. In 1865, classes were again organized and the College operated with varied success until the 1890s. At this time, the College encountered

## National Register of Historic Places Inventory—Nomination Form



Continuation sheet Item number 8 Page 4

difficulty in securing the financial support it required. Supporting a student body of approximately 150 students, the College was not able to continue operation relying only on tuitions and local Baptist support. Therefore, in 1895, its Board of Trustees offered to give the school to the State Baptist Convention. Of the approximately 18 other private schools established during the nineteenth century within a 60 mile radius of Brownsville, only the Brownsville Female still existed at the close of the century The property was sold to Haywood County in 1912 for use as the Haywood County High School, a function it performed until the past 10 years when a new high school complex was built. The main building of the old Brownsville Female College is now the central structure of the College Hill Community Center complex. Future usage of the building will include offices, meeting rooms, museum and art display areas and hopefully a home for the Haywood County Archives pending restoration of the structure.

#### Law Significance

Several early Haywood County jurists and lawmakers made their residences in the area surrounding the Brownsville Female College. Judge Livingston whose home on West Main (#58) was a center of legal discussions in the 1800s, preceded other judges such as W. P. Bond (residence #61) and John R. and W. W. Bond (residence #4). Attorneys who were responsible for development of the local Bar Association and who lived in the district were the Honorable Joseph W. Folk (residence #80) and Lewis Bond (residence #8). This trend still exists as judges and several attorneys who seek a stable and attractive neighborhood reside in the district today.

#### Literature Significance

The McLemore-Thomas House (#11) on Key Corner, built ca. 1830, 1870, was the birthplace of Richard Halliburton on January 9, 1900. Halliburton, who later became internationally known as an author and world traveler, graduated from Princeton University in 1920 and immediately set out on a world tour financed by stories he sold to National Geographic The Royal Road to Romance, his first book, was a result of this tour. appeared that during his lifetime Halliburton attempted to recreate and relive several of the greatest adventures in history. He crossed the Alps on an elephant like Hannibal, spent a summer with the convicts on Devil's Island in South America; scaled Mt. Olympus to be near the Greek gods of legend; climbed the Matterhorn and Popecateptl; climbed Japan's Mt. Fujiyama in the winter when told such a deed was impossible; dove into the "Well of Death" at Chicken Itza, Yucatan; swam the Panama Canal--locks, lakes and all; and lived on the Island of Tobago alone for a month, much like Robinson Crusoe was said to have done. Adventures such as these and others led to several books which were translated into as many as ten languages. The better known of these are The Glorious Adventure; New Worlds to Conquer; The Flying Carpet; Seven League Books; and Richard Halliburton's Complete Book of Marvels. His last trip was to have been his most adventurous and ambitious. He set out to sail a Chinese junk from Hong Kong to San Francisco, but 19 days out of Hong Kong, his last message was received: "Storm brewing up. Decks awash." Halliburton never forgot Brownsville and his friendships here as he continued to pay summer visits to the area throughout his life. Recently a biography entitled Halliburton: The Magnificent Myth was published by Jonathan Root.

## National Register of Historic Places Inventory—Nomination Form



Continuation sheet

Item number

8

Page

5

Wrote Halliburton, "We all have our dreams. Most of us dream of getting rich; many of us, of getting married; and some of us of getting unmarried...Lord Byron once wrote that he would rather have swum the Hellespont than written all his poetry. So would I." And with that, Richard Halliburton became the first American to swim the Hellespont.

#### Politics/Government Significance

Folk House or "Villa di Rosa" (#80) built ca. 1857 on West Main was the birthplace and home of the Honorable Joseph W. Folk, noted lawyer and later Governor of Missouri. Former Brownsville Mayor Bomer's house (#45) is across the street from the original Brownsville Female College campus. The Bond family contributed two to the state legislature. Lewis and W. P. resided in the Bond-Ragland-Dickinson House (#61) built ca. 1850. W. P., a judge, lawyer, and Baptist minister cast the deciding vote in the Tennessee legislature which named Nashville as the permanent state capital. These and other early formers of local and statewide political systems recognized the attractiveness of locating in the academic environment surrounding the Brownsville Female College.

#### Boundary Justification

Obvious physical boundaries combined with a strong architectural cohesiveness and neighborhood feeling dictated the defined boundaries of the College Hill Historic District. Bounded on the north by the Haywood Elementary School and a neighborhood of relatively historically and architecturally less significant structures; the downtown Brownsville commercial district to the east; Oakwood Cemetery and multihousing complexes to the south; and a modern residential neighborhood to the west, the boundaries of the College Hill Historic District were established with the architectural unity of the area as the primary objective.

The nominated district includes 83 buildings, I vacant lot and I cemetery. Of the total considered properties, only 8 or slightly less than 10 percent do not contribute to the significance of the district. There is only I vacant lot, the site of the old Haywood County Hospital, this vacant land is minimal. Wide streets, Grand and Williamsburg on the West, Key Corner and College on the North; Russell on the east and Margin on the south, well define the boundaries of the district with further boundary emphasis supported by the architectural character and significance of buildings surrounding the district.

# National Register of Historic Places Inventory—Nomination Form



Continuation sheet

Item number

10

Page

2

Latitude and longitude coordinates

UTM grid ticks not shown on map

Latitude	Longitude			
A. 35° 35' 52" B. 35° 35' 20" C. 35° 35' 20" D. 35° 35' 52"	89 <sup>0</sup> 15' 51" 89 <sup>0</sup> 15' 51" 89 <sup>0</sup> 16' 32" 89 <sup>0</sup> 16' 32"			