

SH 276 Site # **Kentucky Heritage Council** Photo # 18-4 (1) of 20 Frankfort, Kentucky 40601 Shelby County MRA **Group Nomination** Historic Property Name Duvall farm W.S. Finchville-Buck Creek Road Address Photographer C. Amos Negative Location KHC, Frankfort View or Elevation view of north portion of site from drive at east edge of boundary **Date Taken** 8-1986



Site # SH 276 **Kentucky Heritage Council** Photo # 18-6 (2) of 20 Frankfort, Kentucky 40601 Group Nomination Shelby County MRA Historic Property Name Duvall farm Address W.S. Finchville-Buck Creek Road Photographer C. Amos Negative Location KHC, Frankfort View or Elevation R to L: house, garage, spring house, shep shelter; looking west from road **Date Taken** 8-1986



Site # SH 276 Photo # 17-22 3	D 16 4 77 4 1 40001	
Group Nomination	Shelby County MRA	
Historic Property N	ame Duvall farm	
Address W.S. Finchville-Buck Ck. Rd.		
Photographer C.	Amos	
Negative Location	KHC, frankfort	
View or Elevation	front of house looking west	
-		
Date Taken	8/1986	



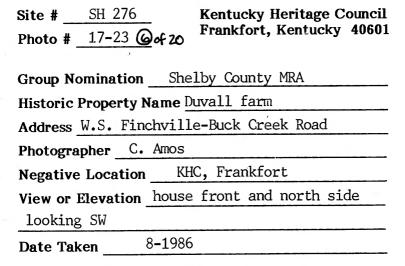
Site # SH 276	Kentucky Heritage Council
Photo # 17-21 (4)	Frankfort, Kentucky 40601
Group Nomination	Shelby County MRA
Historic Property N	ame Duvall farm
Address W.S. F	Finchvill-Buck Creek Rd.
Photographer	C. Amos
Negative Location	KHC, frankfort
View or Elevation	house looking north to south
side from drivew	ay
Date Taken	8/1986



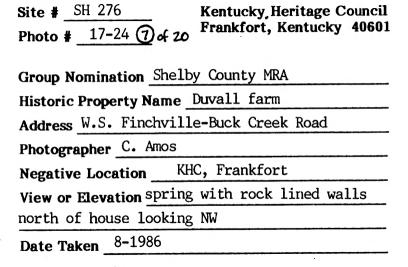
Site # SH 276 **Kentucky Heritage Council** Frankfort, Kentucky 40601 Photo # 17-35 (5) Group Nomination Shelby County MRa Historic Property Name Duvall farm Address W.S. Buck Creek-Finchville Road Photographer C. Amos Negative LocationKHC, Frankfort View or Elevation detail of porch frieze and gable end, south side looking north

Date Taken 8-1986

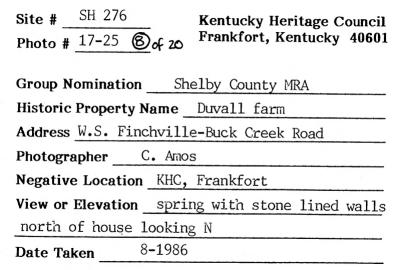














Site # SH 276 **Kentucky Heritage Council** Frankfort, Kentucky 40601 Photo # 17-26 @ & zo Group Nomination Shelby County MRA Historic Property Name Duvall farm Address W.S. Finchville Buck Creek Road Photographer C. Amos

Photographer C. Amos

Negative Location KHC, Frankfort

View or Elevation stock barn in NW corner of property looking W-NW

Date Taken 8-1986

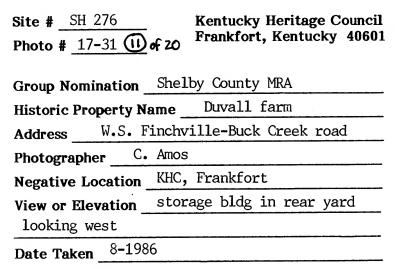


Site # SH 276 Photo # 17-32	Kentucky Heritage Council Frankfort, Kentucky 40601
Group Nomination _	Shelby County MRA
Historic Property N	ameDuvall farm
Address W.S. Fine	chville-Buck Creek Road ·
Photographer	C. Amos
Negative Location	KHC, Frankfort
View or Elevation _	meat house and wood shed to
rear of house lo	oking NW -

Date Taken

18-1986







Site # SH 276	Kentucky Heritage Council
Photo # 17-30 (2) of 20	Frankfort, Kentucky 4060
Group Nomination Shelby	County MRA
Historic Property Name _	Duvall farm
Address W.S. Finchville	-Buck Creek Road
Photographer C. Amos	
Negative Location KHC,	Farnkfort
View or Elevation looki	ing east to rear of
domestic out buildings	and house
Date Taken 8-19	986



Site # SH 270	Kentucky Heritage Council
Photo # 17-27 (13)	of 20 Frankfort, Kentucky 40601
Group Nomination	Shelby County MRA
Historic Property Name Duvall farm	
Address W.S. Finch	wille-Buck Creek Road
Photographer	C, Amos
Negative Location	KHC, Frankfort
View or Elevation	looking south from yard near
stock barn to do	mestic out buildings
Date Taken	8-1986

CII 276



Site # SH 276 Photo # 17-34 (14) of 2	Kentucky Heritage Council Frankfort, Kentucky 40601
Prioto # 17-34 (14) & 2	20
Group Nomination Sh	elby County MRA
Historic Property Name	Duvall farm
Address W.S. Finchy	ille-Buck-Creek road
Photographer C. Am	os
Negative Location KH	C, Frankfort
View or Elevation CO	oncrete block garage
looking NW	
Date Taken 8-198	36



Site # SH 276 Kentucky Heritage Council	
Photo # 17-29 (15) of 20 Frankfort, Kentucky 40601	
Group Nomination Shelby County MRA	
Historic Property Name Duvall farm	
Address W.S. Finchville-Buck Creek Road	
Photographer C. Amos	
Negative Location KHC, Frankfort	
View or Elevation looking south from domestic	
out bldg. area to barns and pasture	
Date Taken 8-1986	



Site # SH 276 Kentucky Heritage C	
Photo # 18-5 6 20 Frankfort, Kentucky	40601
Group Nomination Shelby County MRa	
Historic Property Name Duvall farm	
Address W.S. Finchville-Buck Creek Road	
Photographer C. Amos	
Negative Location KHC, Frankfort	
View or Elevation looking west to barns in	south
field of site from driveway	
Date Taken	




SH 276 Site # Kentucky Heritage Council Frankfort, Kentucky 40601 Photo # 18-2 (17) of 20 Group Nomination Shelby County MRA Historic Property Name Duvall farm Address W.S. Finchville-Buck Creek Road Photographer C. Amos Negative Location KHC, Frankfort View or Elevation stock barn looking SW, east end of tobacco barn in distance 8-1986 Date Taken



Site # SH 276 Kentucky Heritage Council
Photo # 18-3 (8) of 20 Frankfort, Kentucky 4060
Group Nomination Shelby County MRA
Historic Property Name Duvall farm
Address W.S. Finchville-Buck Creek Road
Photographer C. AMos
Negative Location KHC, Frankfort
View or Elevation shep shed; crib looking
NW ·
Date Taken 8-1986



Site # SH 276	Kentucky Heritage Council
Photo #18-1(9) of 20	Frankfort, Kentucky 40601
Group Nomination Shell	lby County MRA
Historic Property Name	Duvall farm
Address W.S. Finchvil	lle-Buck Creek Road
Photographer C. Ar	mos
Negative Location KHC,	frankfort
View or Elevation tobac	cco barn and stripping room
to south of site look	king south from driveway
Date Taken 8-198	86



	Kentucky Heritage Council Frankfort, Kentucky 4060
Group Nomination Shelby	County MRA
Historic Property Name	Duvall farm
Address W.S. Finchvil	le- BUck Creek Road
Photographer C. Amos	
Negative Location KH	C, Frankfrot
View or Elevation spring	
Date Taken 8-198	6