RECEIVED 2280

SEP | 6 1996

OMB No. 1024-0018

## United States Department of the Interior National Park Service

### National Register of Historic Places Registration Form

This form is for use in nominating or requesting determinations for individual properties and PARCES propertie

1. Name of Prop	erty		
historic name	BAKER, C. H., DOUBLE HOUSE		
other names/site number	Indiana Apartments, The Manor;	The Manor House	
2. Location			
street & number	1700-1702 6th Avenue		N/A not for publication
city or town	Des Moines		N/A vicinity
state <u>Iowa</u>	code <u>IA</u> county <u>Polk</u>	code 153 zip code	e50314
3. State/Federal	Agency Certification		
_ request for Historic Place (X meets _ de _ statewide X Signature of State or Feder	ated authority under the National Historic Preservation determination of eligibility) meets the documentation is and meets the procedural and professional requirements not meet) the National Register criteria. I recomplicately.  See continuation sheet for additional control of the National Register criteria. I recomplicately.  See continuation sheet for additional control of the National Register criteria. I recomplicately in the National Register criteria.	a standards for registering properties tents set forth in 36 CFR Part 60. In mend that this property be considered mments.)  Date  Date	in the National Register of my opinion, the property d significant (_ nationally
Signature of	certifying official/Title	Date	
State or Feder	al agency and bureau		
I hereby certify that the Y entered in the N _ See continue determined eligible National Reg _ See continue	ational Register.  nation sheet.  pible for the ster nation sheet eligible for the ster the National	Ar/Keeper Bowl	Date of Action /0/25/96

C. H. Baker Double House Name of Property	-	Polk County, Iowa County and State			
5. Classification					
Ownership of Property (Check as many lines as apply)	Category of Property (Check only one line)		per of Resources within Property at include previously listed resources in the count.)		
X private _ public-local _ public-State _ public-Federal	<ul> <li>X building(s)</li> <li>_ district</li> <li>_ site</li> <li>_ structure</li> <li>_ object</li> </ul>		buting         Noncontributing           1         1		
Name of related multiple (Enter "N/A" if property is not party			per of contributing resources pusly listed in the National Register		
Towards a Greater Des Mo	ines		0		
6. Function or Use					
Historic Functions (Enter categories from instruction	s)	Current Fun (Enter categories	ctions s from instructions)		
DOMESTIC/multiple dwelling		DOMESTIC/m	ultiple dwelling		
			······································		
7. Description					
Architectural Classification (Enter categories from instructions		Materials (Enter categories	s from instructions)		
LATE 19TH AND EARLY 20	TH CENTURY	foundation	Concrete		
AMERICAN MOVEMENT	rs/Colonial Revival	walls	Brick -		
		roof	Asphalt		
		other			
			Wood		

Narrative Description
(Describe the historic and current condition of the property on one or more continuation sheets.)

C. H.	Baker Double House	Polk County, Iowa	
Name of Property		County and State	
8	Statement of Significance		
	icable National Register Criteria	Areas of Significance	
(Mark	"x" on one or more lines for the criteria qualifying the property ational Register listing)	(Enter categories from instructions)	
XΑ	Property is associated with events that have made	COMMUNITY PLANNING AND DEVELOPMENT	
	a significant contribution to the broad patterns of	TRANSPORTATION	
	our history.	ARCHITECTURE	
_ B	Property is associated with the lives of persons		
	significant in our past.		
$\mathbf{X}\mathbf{C}$	Property embodies the distinctive characteristics		
	of a type, period, or method of construction or		
	represents the work of a master, or possesses high artistic values, or represents a significant and	David of Significance	
	distinguishable entity whose components lack	Period of Significance	
	individual distinction.	1902	
_ D	Property has yielded, or is likely to yield,		
	information important in prehistory or history.		
Crita	ria Considerations	Significant Dates	
	"x" on all the lines that apply)	Significant Dates	
Prope		1902	
_ A	owned by a religious institution or used for		
	religious purposes.	Cimilitiana Dans	
В		Significant Person	
_ D	removed from its original location.	(Complete if Criterion B is marked above)	
_ C	a birthplace or grave.	N/A	
_ D	a cemetery.		
-		Cultural Affiliation	
_ E	a reconstructed building, object, or structure.		
F	a commemorative property.		
_	r. P.		
_ G	less than 50 years of age or achieved significance		
	within the past 50 years.	Architect/Builder	
		Smith & Gutterson, architects	
Name	Aire Sandamand of Significance (C. 1) of the		
Narra	tive Statement of Significance - (Explain the significance	of the property on one or more continuation sheets)	
9. N	Aajor Bibliography References		
	ography		
	he books, articles and other sources used in preparing this form on		
	ous documentation on file (NPS):	Primary location of additional data:	
_	previous determination of individual listing (36	X State Historical Preservation Office	
	CFR 67) has been requested	_ Other State agency	
	previously listed in the National Register previously determined eligible by the National	_ Federal agency	
_ 1	Record	_ Local government _ University	
,	designated a National Historic Landmark	_ Oniversity Other	
	ecorded by American Buildings Survey	Name of repository	
_ `	#		
_ 1	recorded by Historic American Engineering		
	Record #		

C. H. Baker Double House Name of Property	Polk County, Iowa County and State		
10. Geographical Data			
Acreage of Property Less than one acre			
UTM References (Place additional UTM references on a continuation sheet.)			
1   15   4 47 900   46 06 320   Zone Easting Northing	Verbal Boundary Description (Describe the boundaries of the property on a continuation sheet)		
2           Zone Easting Northing	Boundary Justification (Explain why the boundaries were selected on a continuation sheet)		
3			
Zone Easting Northing 4			
11. Form Prepared By			
name/title William C. Page, Public Hist	orian		
organization River Bend Neighborhood Associ	tiation date June 22, 1995		
street & number 520 East Sheridan Avenue	telephone <u>515-243-5740</u> ; FAX 515-243-7285		
city or town Des Moines state Iowa	zip code		
Additional Documentation Submit the following items with the completed form: Continuation Sheets			
Maps	and to to out to		
A USGS map (7.5 or 15 minute series) indicating the property's location.			
A Sketch map for historic districts and properties having lar	<del>-</del>		
Photographs - Representative black and white photographs of	<b>.</b>		
Additional items - (Check with the SHPO or FPO for any addition	al items)		
Property Owner			
(Complete this item at the request of SHPO or FPO.)			
name Rick and Eugene Olson, Titler H	older; Manor House Corporation (Contract Holder)		
street & number 3010 Villa Vista Drive (Eugene)	50316 telephone <u>515-265-8877</u> (Rick)		
city or town <u>Des Moines</u> state	Iowa zip code 50316		

Paperwork Reduction Act Statement: This information is being collected for applications to the National Register of Historic Places to nominate properties for listing or determine eligibility for listing, to list properties, and to amend existing listings. Response to this request is required to obtain a benefit in accordance with the National Historic Preservation act, as amended (16 U.S.C. 470 et seq.).

Estimated Burden Statement: Public reporting burden for this form is estimated to average 18.1 hours per response including time for reviewing instructions, gathering and maintaining data, and completing and reviewing the form. Direct comments regarding this burden estimate or any aspect of this form to the Chief, Administrative Services Division, National park Service, P.O. Box 37127, Washington, DC 20013-7127: and the Office of Management and Budget, Paperwork Reductions Projects (1024-0018), Washington, DC 20503.

### NATIONAL REGISTER OF HISTORIC PLACES CONTINUATION SHEET

Section number	7	Page	1		CFN-259-1116

C. H. Baker Double House, Polk County, Iowa

### GENERAL DESCRIPTION

This is a 2-story residential building of balloon frame construction and clad with brick veneer. Construction was begun in 1901, and the building was completed and occupied in 1902. This double house features a side-gabled facade, massive portico supported by four Ionic columns of wood, and cast stone lintels.

### House

The main portion of the house measures approximately 44' x 46' (width by depth). The centrally situated portico on the facade measures 10' x 20' with a small, additional portion inset within the main block. Overall the portico contains 232 square feet. It is 2-story in height.

The building rests on a concrete foundation. Of balloon frame construction, the walls of the building are clad with red brick veneer. The roof is covered with asphalt shingles. A full basement stands beneath the building. It features a poured concrete floor with unfinished walls.

The house originally contained two residential units, each the mirror image of the other and each possessing a first and second floor. Each unit contained about 1,000 square feet on each of the two floors. The building is now divided into four units. The building features hardwood floors on both the first and second floors and plaster interior wall finishes.

The overall condition of this double house is fair and needs general repairs. It was converted from a double house into apartments many years ago. In 1943, for example, the building contained six units.

#### SITE

This double house is situated on Lot 8 in Block 5 of the Polk County Homestead & Trust Company's Addition to the City of Des Moines, Iowa. This parcel measures 50' x 128' (width by depth). This city lot is situated on the northwest corner of the intersection of Washington and 6th Avenues. The double house stands on the west side of 6th Avenue and faces east.

A three-bay automobile garage stands at the rear of the property and faces Washington Avenue. Of balloon frame construction, it was constructed in 1940, according to Des Moines City Assessor Office records. The garage measures 20' x 34'. Because it postdates the period of significance for the C. H. Baker House, this garage is evaluated as a noncontributing resource. Because the it stands at the rear of the site, this garage is not visually intrusive.

The immediate site of this property is generally level in topography. Two blocks to the north, 6th Avenue slopes steeply into the Des Moines River valley. The feeling of this street is that of an area densely built. Several multi-story apartment buildings stand nearby on the east side of 6th Avenue, and a large apartment building, The Maine Apartments, is situated directly across the street. Although some single-family dwellings remain on 6th Avenue in this area, most lots have been redeveloped for

OMB No. 1024-0018

United States Department of the Interior National Park Service

# NATIONAL REGISTER OF HISTORIC PLACES CONTINUATION SHEET

Section number 7	Page 2	CFN-259-1116

C. H. Baker Double House, Polk County, Iowa

commercial or multi-family purposes. This street serves as an artery into Des Moines' central business district from the north and carries heavy traffic flow. Land use to the west of the site remains residential.

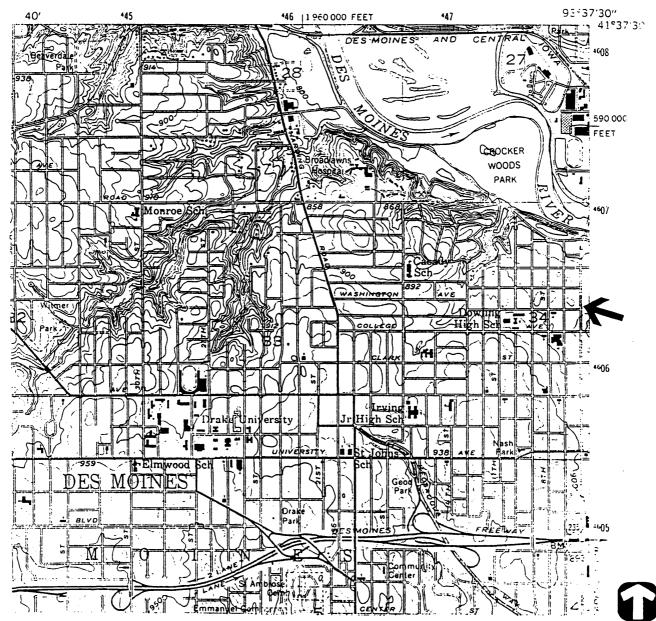
### NATIONAL REGISTER OF HISTORIC PLACES **CONTINUATION SHEET**

Section number 7	Page 3	CFN-259-1116

C. H. Baker Double House, Polk County, Iowa.

## SITE MAP

### ARROW LOCATES PROPERTY





Source: U.S.G.S. Map (7.5 Minute Series), Des Moines SW Quadrangle, 1956, Photorevised 1976.

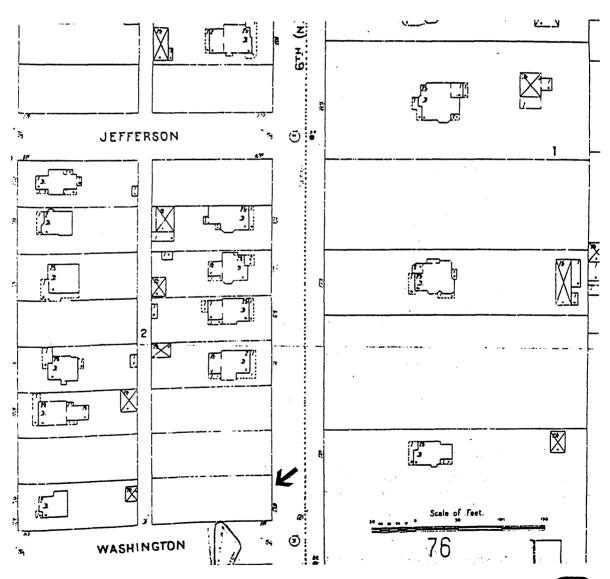
# NATIONAL REGISTER OF HISTORIC PLACES CONTINUATION SHEET

Section number 7	Page 4	CFN-259-1116

C. H. Baker Double House, Polk County, Iowa.

## 1901 PLAT MAP

ARROW LOCATES VACANT SITE





Source: Sanborn Map Company, Des Moines, 1901, p. 82.

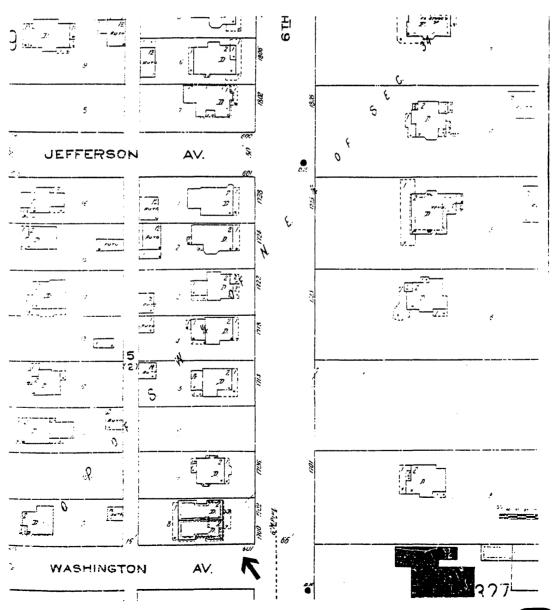
# NATIONAL REGISTER OF HISTORIC PLACES CONTINUATION SHEET

Section number 7	Page5	CFN-259-1116

C. H. Baker Double House, Polk County, Iowa.

## 1920 PLAT MAP

### ARROW LOCATES PROPERTY





Source: Sanborn Map Company, Des Moines, 1920, p. 340.

NPS/William C. Page, Public Historian, Word Processor Format (Approved 06/02/89)


## United States Department of the Interior National Park Service

### NATIONAL REGISTER OF HISTORIC PLACES **CONTINUATION SHEET**

Section number 7 Page 6	CFN-259-1116
-------------------------	--------------

C. H. Baker Double House, Polk County, Iowa.

## HISTORIC PHOTOGRAPH



Double Hoese of Mr. C. H. Baker on Sixth Avenue Smith & Gutterson, Architects, Smith & Gage, Successors

# NATIONAL REGISTER OF HISTORIC PLACES CONTINUATION SHEET

Section number	8	Page7	CFN-259-1116

C. H. Baker Double House, Polk County, Iowa.

#### SUMMARY OF SIGNIFICANCE

Built between 1901 and 1902 as a multiple-family dwelling, the C. H. Baker Double House possesses historical significance, under National Register Criterion A, in calling attention to land development within the streetcar suburb of North Des Moines. The building stands as an early example of a multiple-family dwelling erected along the important 6th Avenue streetcar route to capitalize on the appeal of public transportation. As one of the early multiple-family rental properties along 6th Avenue, the C. H. Baker Double House encouraged the somewhat later and considerably larger development of other apartments in the area.

The C. H. Baker Double House also possesses architectural significance, on the local level and under National Register Criterion C, by calling attention to the double house--a little studied but important architectural form, emerging in Des Moines during the Victorian era. The Baker Double House provides an outstanding example of this form as influenced by Colonial Revival styling. The massive portico on the facade dramatically demonstrates this influence, while architectural detailing, such as the portico's Ionic columns, add richness to the design. The large scale of this building, as well as its rich detailing, demonstrates how the double house could fulfill the architectural aspirations of the uppermiddle class in Des Moines, as distinguished from the more modest and more frequently encountered expressions of this form as erected by middle class owners in the city. Finally, the C. H. Baker Double House calls attention to the considerable skills of Smith & Gutterson, architects of Des Moines, Iowa, who designed the building.

The period of significance, under Criterion A, for this multiple-family dwelling is circa 1902, the period of time when 6th Avenue in North Des Moines began its transformation from a corridor of predominately single-family dwellings to that of denser residential uses. The period of significance, under Criterion C, is also 1902, the year in which construction of the Baker Double House was completed.

The property contains two resources for this nomination--the double house, which is contributing, and an automobile garage, which is noncontributing.

### **COMMUNITY DEVELOPMENT**

The C. H. Baker House illustrates one stage in the evolution of denser residential land uses in North Des Moines stimulated by the 6th Avenue streetcar route. The following progression of architectural forms characterized this evolution:

Single-family dwelling Double house Apartment building Apartment hotel Apartment complex

## NATIONAL REGISTER OF HISTORIC PLACES CONTINUATION SHEET

Section number 8	Page 8	CFN-259-1116
------------------	--------	--------------

C. H. Baker Double House, Polk County, Iowa.

The C. H. Baker House illustrates an early stage in this evolution. As a highly visible example of an income-producing property, this double house demonstrated that rental investments along 6th Avenue in North Des Moines could succeed. In turn, larger and more costly multiple-family dwellings were erected, each reinforcing 6th Avenue as an attractive corridor for apartment living and each reflecting a later architectural form. They include:

Name	Location	Form	Year Built	
Kromer Flats	1433-1439 6th Ave.	Apartment Building	1905	
The Maine	1635 6th Ave.	Apartment Building	1913	
New Lawn	1245 6th Ave.	Apartment Building	1915	
The Ayrshire Apartments	1815 6th Ave.	Apartment Hotel	1920	
Bailey Court Apartments	2000 Block 6th Ave.	Apartment Complex	1920s	

Charles H. Baker was a local business executive. In 1901 he was manager of the Annuity Life Association. By 1908 he had become president of the National Manufacturing Company, officed at 303 6th Avenue (City Directory 1908). In 1920 his occupation is listed as "promoter" (City Directory 1920). This latter designation probably conveys Baker's status as a "capitalist," whose income was derived from investments. Previous to his residence at 1700-1702 6th Avenue, Baker lived at 838 19th Street (City Directory 1900). Baker continued to reside at 1700 6th Avenue through at least 1920 (City Directory 1920).

The Baker Double House originally contained two units. The south unit carried "1700" as its house number, while the north unit carried the "1702" number. This two unit configuration is documented by the 1908 City Directory, which shows Charles H. Baker living at 1700 and Frank M. Correll living at 1702.

"Double house" is an historic term used to describe this multiple-family form in Des Moines. In 1902, for example, a local newspaper published a photograph of the newly completed building along with the caption "Double House of Mr. C. H. Baker on Sixth Avenue" (*The Mail and Times* 1902). The double house continued to be perceived as a distinct type of multiple-family dwelling. The 1920 *City Directory*, for example, lists apartment buildings in its classified business section but excludes double houses from the list.

### **ARCHITECTURE**

The C. H. Baker Double House possesses architectural significance on the local level by calling attention to the double house--a little studied architectural form, which emerged in Des Moines during the Victorian era. The building is additionally significant as a fine example of an architect-designed

NPS Form 10-900-a (Rev. 8/86)

## United States Department of the Interior National Park Service

## NATIONAL REGISTER OF HISTORIC PLACES CONTINUATION SHEET

Section number 8	Page9	CFN-259-1116

C. H. Baker Double House, Polk County, Iowa.

residence, calling attention to the considerable skills of Smith & Gutterson, architects of Des Moines, Iowa.

As a two-unit dwelling, the double house achieved popularity because of its flexibility. In terms of economics, double houses offered potential for income, yet did not require massive capital to construct. This recommended them to middle-class entrepreneurs. Oftentimes, one unit provided income to the owner-occupant of the second unit--or both units could be rented. The double house also possessed social significance in Des Moines. Elderly parents could live in one unit while offering the other to children or other family members in exchange for care services. Family residency in these double houses is not unusual from one generation to another. The James H. and Loraine B. Ford Double House, 1441-1443 East Grand Avenue in Des Moines, is a good case in point. Built in 1899, at least one member of the Ford family lived in this building into the 1940s (Page 1995). Architecturally, the double house fit into the traditional urban context of row houses, while its semi-detached character was also related to the growing suburban trend toward single-family dwellings. At the same time, the double house could be manipulated by a host of stylistic influences, appealing to Victorian predilections for variety.

As architect of the C. H. Baker Double House, O. O. Smith had already completed his monumental design for the Iowa State Historical Building on East Grand Avenue in Des Moines (NRHP). The strongly Classical Revival influences on that building--its portico in particular--find a residential expression in the C. H. Baker Double House.

### REPRESENTATION IN OTHER CULTURAL RESOURCES SURVEYS

This double house was also surveyed in 1994 as part of the "Towards a Greater Des Moines" reconnaissance survey of Des Moines' Victorian suburbs. As one resource within the intensive survey of the River Bend neighborhood, (another part of this project), this multiple-family dwelling was evaluated as individually eligible for nomination to the National Register of Historic Places. The State Historical Society of Iowa concurred in this determination.

### PRESENT STATUS OF PROPERTY

This property continues to serve as a multiple-family dwelling. It now contains a total of four units.

#### POTENTIAL FOR HISTORICAL ARCHAEOLOGY

The site's potential for archaeological significance is, as yet, unevaluated.

## ed States Department of the Interior

# TIONAL REGISTER OF HISTORIC PLACES NTINUATION SHEET

on number 9	Page10	CFN-259-1116	1-1116
			,,,,,,,,,,,,,,,,,,,,,,,,,,,,,,,,,,,,,,,

3aker Double House, Polk County, Iowa.

### **BIBLIOGRAPHY**

Please refer to Section I of the Multiple Property Documentation Form for complete bibliography.

### **PRIMARY**

- Iowa State Register; July 5, 1901. Lists building permit to C. H. Baker for \$7,000 for a 2-story brick at 1700-1702 6th Avenue.
- Mail and Times [Des Moines], The; "Double House of Mr. C. H. Baker on Sixth Avenue"; August 23, 1902. Pictures a photograph of the building.
- Parnham, Harold; "Speech Given by Harold Parnham on the Occasion of the Seventy-Fifth Anniversary of Trinity Methodist Church"; Typewritten manuscript, circa 1954. Copy courtesy Ralph J. Christian, State Historical Society of Iowa.

Sanborn Fire Insurance Maps for March 1901 and 1920.

### SECONDARY

- Brigham, Johnson; Des Moines, the Pioneer of Municipal Progress and Reform of the Middle West together with the History of Polk County, Iowa, the Largest, Most Populous and Most Prosperous County in the State of Iowa; Chicago: The S. J. Clarke Publishing Company; 1911; 2 volumes.
- Community Preservation Plan; Draft copy prepared by the Community Development Department of the City of Des Moines; 1994.
- Des Moines Assessor's Office; Assessment Card. This card indicates the property at 1700-1702 was constructed in 1898. Although the assessment cards in the city assessor's office are usually reliable concerning dates of construction, the date indicated here is in error. The 1901 Sanborn map of the site shows the lot vacant at that time.
- Page, William C., and Joanne R. Walroth; *Towards a Greater Des Moines: Early Suburbanization and Development, circa 1880-circa 1920*; Intensive cultural resources report prepared for and on file at the Des Moines Historic District Commission and State Historical Society of Iowa, Des Moines; 1992.

# NATIONAL REGISTER OF HISTORIC PLACES CONTINUATION SHEET

Section number	10	Page_	12		CFN-259-1116

C. H. Baker Double House, Polk County, Iowa.

### VERBAL BOUNDARY DESCRIPTION

Lot 8 in Block 5 of the Polk County Homestead & Trust Company's Addition to the City of Des Moines, Iowa.

### **BOUNDARY JUSTIFICATION**

Contains all land associated historically with the resource.

# NATIONAL REGISTER OF HISTORIC PLACES CONTINUATION SHEET

Section number	10	Page	 CFN-259-1116

C. H. Baker Double House, Polk County, Iowa.

### LIST OF PHOTOGRAPHS

- C. H. Baker Double House 1700-1702 6th Avenue Des Moines, IA 50314 Looking west William C. Page, Photographer August 16, 1995
- C. H. Baker Double House 1700-1702 6th Avenue Des Moines, IA 50314 Looking northeast William C. Page, Photographer August 16, 1995