Form 10-300 (July 1969)

 α

UNITED STATES DEPARTMENT OF THE INTERIOR NATIONAL PARK SERVICE

NATIONAL REGISTER OF HISTORIC PLACES INVENTORY – NOMINATION FORM

STATE:	
Maryland	
COUNTY:	
Howard	
FOR NPS USE ON	LY
ENTRY NUMBER	DATE

					ENTRY NUMBER	DATE	\dashv
(Type al	1 entries — comple	ete applicabl	le sectio	ns)			+
NAME							
COMMON:							
	Doughoregan	Manor (C	harles	Carroll	(III) of Carro	11ton House	16
AND/OR HISTORIC:	Doughoregan .	manor (c	1141 100	CUITOII	(III) OI CUIIO	IIIOII IIOUDE	_
	Doughonogon	Manan					
LOCATION	Doughoregan !	<u>Manor</u>					
	PO 11	- C 737.7.1.			1-1-1-D1-(O+ -+ - 144\	
STATE THE PROPERTY OF THE PROP					ederick Road (State 144)	
CITY OR TOWN:	and one mile	south on	Manor	Lane			
							}
STATE	Ellicott Cit	У	T	COUNTY:		т	
			CODE	COUNTY		CODI	
	<u>Maryland</u>		1		Howard		
CLASSIFICATION						T	
CATEGORY		OWNE	RSHIP		STATUS	ACCESSIBLE	
(Check One)						TO THE PUBLI	
☐ District 🔀 B	uilding Dublic	Publi	c Acquisit	ion:	X Occupied	Yes:	
Site St	tructure X Private		☐ In Pro	cess	☐ Unoccupied	Restricted	
☐ Object	☐ Both		Being	Considered	Preservation work	☐ Unrestricted	
					in progress	∑ No	- }
DDESENT USE (OL)						l	\dashv
PRESENT USE (Check							-
X Agricultural	Government	Park			Transportation	Comments	- }
Commercial	Industrial	X Priv	ate Reside	nce	Other (Specify)		-
☐ Educational	Military	☐ Reli	gious				-
Entertainment	Museum	☐ Scie	ntific				_
OWNER OF PROPER	TY				-		
OWNER'S NAME:		<u> </u>				1	
	Mrs. Philip	A Carrol	7				
STREET AND NUMBE		A. Carron	<u>.</u>				
	The Mener						
CITY OR TOWN:	The Manor			STATE:		CODE	
		07.040					
LOCATION OF LEG	Ellicott Cit	y 21043			Maryland		
COURTHOUSE, REGIS		<u> </u>					
						ļ	
STREET AND NUMBE	Howard Count	y Courtno	use				
Lairee Land Numbe	• • •						
SIREE I AND NUMBE							
				STATE		1 2005	
CITY OR TOWN:				STATE		CODE	
				STATE		CODE	
CITY OR TOWN:	Ellicott Cit	y		STATE	Maryland	CODE	
CITY OR TOWN: REPRESENTATION	Ellicott Cit N EXISTING SURV	y EYS		STATE	Maryland	CODE	
	N EXISTING SURV	ĒYS				CODE	
REPRESENTATION	Ellicatt Cit IN EXISTING SURV Historic Ame	ĒYS erican Bui	ildings	Survey	(13 photos)		
REPRESENTATION TITLE OF SURVEY:	N EXISTING SURV Historic Ame 1936	ĒYS erican Bui	ildings Federal			CODE	
REPRESENTATION	N EXISTING SURV Historic Ame 1936	ĒYS erican Bui	ildings Federal	Survey	(13 photos)		
REPRESENTATION TITLE OF SURVEY: DATE OF SURVEY: DEPOSITORY FOR SU	Historic Ame 1936 RVEY RECORDS: Division of	ĒYS erican Bui 🕱	Federal	Survey State	(13 photos)	Local	
REPRESENTATION TITLE OF SURVEY:	Historic Ame 1936 RVEY RECORDS: Division of	ĒYS erican Bui 🕱	Federal	Survey State	(13 photos)	Local	
CITY OR TOWN: REPRESENTATION TITLE OF SURVEY: DATE OF SURVEY: DEPOSITORY FOR SU STREET AND NUMBE	Historic Ame 1936 RVEY RECORDS: Division of	ĒYS erican Bui 🕱	Federal	Survey State Ographs,	(13 photos)	Local	
REPRESENTATION TITLE OF SURVEY: DATE OF SURVEY: DEPOSITORY FOR SU	Historic Ame 1936 RVEY RECORDS: Division of	ĒYS erican Bui 🕱	Federal	Survey State	(13 photos)	Local	
CITY OR TOWN: REPRESENTATION TITLE OF SURVEY: DATE OF SURVEY: DEPOSITORY FOR SU STREET AND NUMBE	Historic Ame 1936 RVEY RECORDS: Division of	ĒYS erican Bui 🕱	Federal	Survey State Ographs,	(13 photos)] Local	

7.	DESCRIPTION								
					(Chec	k One)			
	CONDITION	☐ Excellent	XX Good	☐ Fair	☐ Dete	eriorated	Ruins	Unexposed	
	CONDITION		(Check O	ne)			(Che	eck One)	
	<u> </u>	XX Alter	ed	☐ Unaltered			☐ Moved	Original Site	
		XX Alter	ed	Unaltered			Moved		Original Site

DESCRIBE THE PRESENT AND ORIGINAL (if known) PHYSICAL APPEARANCE

The facts about the construction of Doughoregan Manor have never been fully established. It is believed that Charles Carroll II built the house about 1727.

The main house, which is about 66-feet long and 30-feet deep, was originally a one-and-a-half story gambrel roofed brick building with two pair of end chimneys. To the north stood a small detached one-story brick family chapel and to the south, a brick kithcen, with servants' quarters. Both of these outbuildings were probably erected around 1780. In the 1830s Charles, V, enlarged and revised these three buildings into their present form. He raised the main house half-story to a full story, making it a two-story structure. gable roof was cut off at the top to form a flat deck, which was balustraded and surmounted by an octagonal cupola. The center door of the front (west) facade was sheltered by a new one-story portico with four Doric columns. A similar new portico on the rear (west) elevation had a room above it and on either side a long one-story covered veranda with iron columns and marble floor extended the length of the main house. The chapel to the north was enlarged and its height raised and the remodelled building was joined to the main house by means of a two-story passageway. 1 The kitchen to the south was similarly enlarged and connected to the central block. The resulting new fivepart composition, about 300-feet in length, was unified by the addition of wooden walkways to the roofs of the wings and the installation of a octagonal cupola on the central block.

The central house has a center hall plan. The main hall, paneled in oak, extends through from front to rear. The stair is located in a small side hall, situated on the north side of the main hall, adjacent to the east (front) entrance. Beyond the side hall is a library and to the west, the large parlor. On the south side of the main hall are the small parlor, in the southeast corner, and to the west, the dining room. The second floor bedrooms, remodelled in the 1830s, were completely renovated and redecorated around 1915. The estate, containing about 3,000 acres, and house are in excellent condition. The mansion is used as a residence and is not open to visitors.

¹The interior of the chapel was further altered in the period after 1865.

IGNIFICANCE			
PERIOD (Check One or More as	Appropriate)		
Pre-Columbian	16th Century	XX 18th Century	20th Century
☐ 15th Century	17th Century	📉 19th Century	
SPECIFIC DATE(S) (If Applica	ble and Known)	1766-1832	
AREAS OF SIGNIFICANCE (C)	neck One or More as Appropri	ate)	
Abor iginal	■ Education	X Political	Urban Planning
Prehistoric	Engineering	Religion/Phi-	Other (Specify)
Historic	☐ Industry	losophy	
☐ Agriculture	Invention	Science	
X Architecture	Landscape	Sculpture	
☐ Art	Architecture	Social/Human-	
Commerce	Literature	itarian	
Communications	☐ Military	Theater	
Conservation	☐ Music	Transportation	

Doughoregan Manor, was the country home from 1766 to 1832 of Charles Carroll (III) "of Carollton," a signer of the Declaration of Independence for Maryland, planter, landowner, politician, and U.S. The Georgian brick plantation house, built about 1727, was greatly enlarged and remodelled in the Greek Revival Style in the 1830's. His favorite country home, Charles Carroll is buried in the family chapel attached to the north end of the mansion.

Brief Sketch of the Life of Charles Carroll (III) of Carrollton, 1737-1832.

Charles Carroll, III, was born at Annapolis, Maryland, September 19, 1737, into a wealthy Roman Catholic family. He was educated by the Society of Jesus in Maryland; he attended the College de St. Omer in French Flanders from 1748 to 1752 and the College de Louis le Grand in Parish from 1753 to 1757. He then went to London for several years, where he continued the study of civil law that he had begun in France. In 1765, at the age of 28, Carroll returned to Maryland and took up the development of the 10,000 acre tract in Frederick County located at the mouth of the Monocary River and known as Carrollton Manor, which his father made over to him at this time. Here in a farmhouse he erected near present-day Buckeytown, Charles Carroll lived the life of a country gentleman of property. In 1765 he began the practice of adding "of Carrollton" to his name to distinguish himself from his father and cousins of the same name.

He took no part in Maryland politics as he was debarred by law from political activity by his legal disability as a Roman Catholic. In 1768 he married his cousin Mary Darnall, by whom he had seven children, three of whom lived to maturity. In 1773 Carroll entered politics when he published a series of letters in Annapolis news -In 1774 and 1775 he was a member of the Annapolis Committee of Correspondence, of the first Maryland convention, of the provincial committee of correspondence and the committee of safety.

9. MAJOR BIBLIOGRAPHICAL REFERENCES					
Dictionary of American Biography, Vol. IV, 34-37. Article by Edwin S. Corwin					
Maryland, A Guide to the Old Line State (American Guide Series) (New York,					
1940), 331.	- (0	-1. N. W 1000 073 W. T. T.			
132-137.	<u>i</u> (2 vo	ols., New York, 1933-37), Vol. I,			
	of Maı	ryland and Delaware (Philadelphia,			
1914), 110-30.	+ho C	overliens (New York 1020) 121 122	.		
10. GEOGRAPHICAL DATA	tue Ca	avaliers (New York, 1930), 121, 123) .		
LATITUDE AND LONGITUDE COORDINATE	s	LATITUDE AND LONGITUDE COORDINATE			
DEFINING A RECTANGLE LOCATING THE PROP		DEFINING THE CENTER POINT OF A PROPER OF LESS THAN TEN ACRES	TY		
CORNER LATITUDE LONGITUD		LATITUDE LONGITUDE			
Degrees Minutes Seconds Degrees Minutes		Degrees Minutes Seconds Degrees Minutes S	econds		
NW 39 ° 17 ' 09 " 76 ° 53 ' NE 39 ° 16 ' 54 " 76 ° 52 '		39 16 35 76 53	37		
SE 39 ° 16 ' 05 " 76 ° 52 '			01		
sw 39 ° 16 ' 23 " 76 ° 54 '		Location of house			
APPROXIMATE ACREAGE OF NOMINATED PROPER		00 acres out of total of 2800 acres	5		
LIST ALL STATES AND COUNTIES FOR PROPERTIE					
STATE:	CODE	COUNTY	CODE		
STATE:	CODE	COUNTY:	CODE		
STATE:	CODE	COUNTY:	CODE		
STATE:	CODE	COUNTY:	CODE		
	<u> </u>				
11. FORM PREPARED BY					
and the contract of the contra	T	listorian			
ORGANIZATION Division of History,					
Historic Preservation	•		7]		
STREET AND NUMBER:					
801 - 19th Street N.	,W				
CITY OR TOWN:		STATE	CODE		
Washington 12. STATE LIAISON OFFICER CERTIFICATION		D.C. NATIONAL REGISTER VERIFICATION			
12. STATE LIAISON OFFICER CERTIFICATION		NATIONAL REGISTER VERIFICATION			
As the designated State Liaison Officer for the		I hereby certify that this property is included in	the		
tional Historic Preservation Act of 1966 (Publi 89-665), I hereby nominate this property for inc	National Register.				
in the National Register and certify that it has					
evaluated according to the criteria and procedu					
forth by the National Park Service. The recom	mended	Chief, Office of Archeology and Historic Preser	vation		
level of significance of this nomination is:					
National State Local					
		Date			
Name		ATTEST:			
		MILESI;			
Titl					
Title					
		Keeper of The National Register			
Date		Date			

Form 10-300a (July 1969)

UNITE: "ATES DEPARTMENT OF THE INTERIOR NATIONAL PARK SERVICE

NATIONAL REGISTER OF HISTORIC PLACES INVENTORY - NOMINATION FORM

ATE	
Maryland	
COUNTY	
Howard	
FOR NPS USE ONL	.Y
ENTRY NUMBER	DATE

(Doughoregan Manor) (Continuation Sheet)
(Charles Carroll(III) of Carrollton House)

2. Boundaries for this Historic Site: Doughoregan Manor (Charles Carroll III).

Approximately 900 acres in the shape of a trapezoid, including the Doughoregan Manor plantation house, dependencies, and 18th century farm buildings starting at the northwest corner at the junction of the National Pike (State Route 144) and Quarter Folly Road at latitude 39° 17' 09" N. - longitude 76° 53' 43" W., proceeding in a easterly direction along the south edge of the National Pike for about 6,000-feet to the northeast corner at latitude 39° 16' 54" N. - long. 76° 52' 30" W., then proceeding in a straight line to the southwest for about 5200feet to the southeast corner at lat. 39° 16' 05" N. - long. 76° 52' 52" W., then going northwest about 7800-feet to the southwest corner on the east edge of Folly Quarter Road at lat. 39° 16' 23" N. - long.76° 54' 29" W., then returning northeast along the east edge of Folly Quarter Road about 6000-feet to the beginning, the northwest corner. Prescise boundaries, as described above, are recorded in black ink on a copy of U.S. Geological Survey Map: Sykesville Quadrangle, Maryland 7.5 Minute Series (Topographic) 1953, on file with the Branch of Historical Surveys, Division of History, Office of Archeology and Historic Preservation, National Park Service.

Total acreage in the Doughoregan Manor estate is about 2,800 acres. 900 acres are included in the proposed historic district.

Form 10-300a (July 1969) UNITE. ATES DEPARTMENT OF THE INTERIOR NATIONAL PARK SERVICE

NATIONAL REGISTER OF HISTORIC PLACES INVENTORY - NOMINATION FORM

(Continuation Sheet)

ATE	
Maryland	
OUNTY	
Howard	
FOR NPS USE ONL	Υ
ENTRY NUMBER	DATE
_	

(Number all entries)

8. Significance (1)

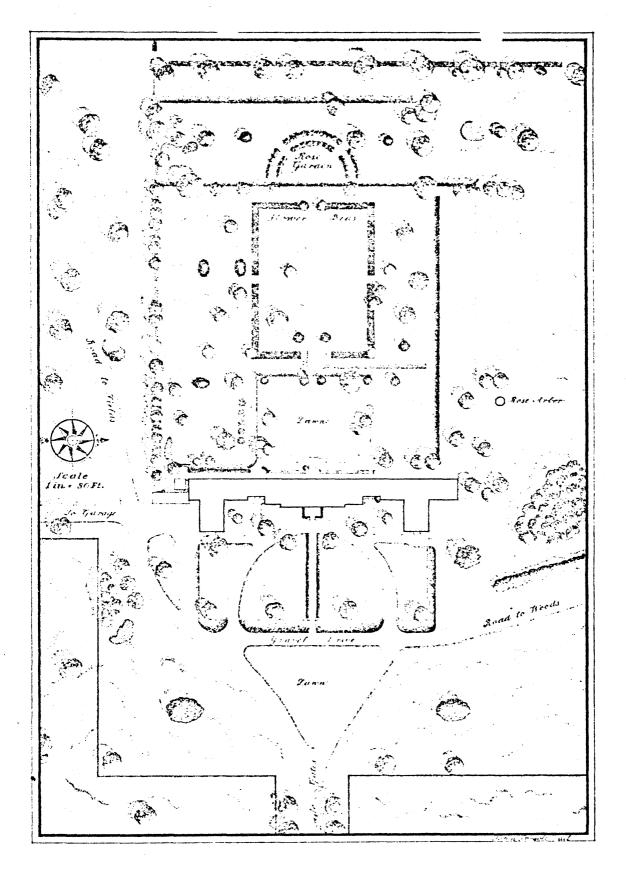
Doughoregan Manor House (Charles Carroll (III) of Carrollton)

Because of his standing among American Catholics and his knowledge of French, the Continental Congress, in February, 1776, appointed Carroll a member of a commission to visit Canada "to promote or form a union" between Canada and the colonies. The mission failed. He was a delegate to the Maryland convention of 1776 and appointed a delegate to the Continental Congress on July 4, 1776. Carroll went almost immediately to Philadelphia, voted for the engrossment of the Declaration of Independence on July 19, and signed the document on August 2. He was a member of the Continental Congress from 1776 to 1779 and a state senator from 1776 to 1804.

In 1787 he was elected to the Constitutional Convention but declined to serve. He favored, however, the adoption of the Constitution. He was chosen a U.S. Senator from Maryland in 1790 and served until 1792, when he resigned this office. In 1804, after he failed to be re-elected to the Maryland senate, he retired from public service at the age of 67. He then devoted his time to the development of an estate that included between 70 and 80,000 acres of land in Maryland, Pennsylvania, and New York. He was a member of the Potomac Company (1785) and of its successor, the Chesapeake and Ohio Canal (1823). He was on the first board of directors of the Baltimore and Ohio Railroad and laid its cornerstone on July 4, 1828. Carroll died at Baltimore on November 14, 1832 and was buried in the family chapel on his country estate, Doughoregan Manor. At the time of his death he was the last surviving signer of the Declaration of Independence and believed to be the wealthiest citizen in the United States.

HISTORY OF THE HOUSE

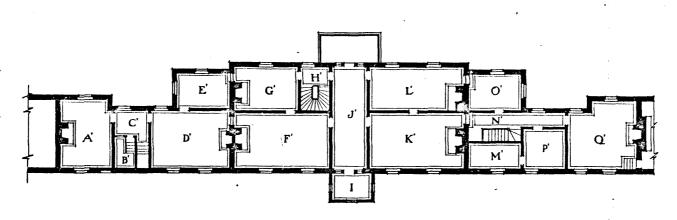
Charles Carroll, I, acquired the 10,000 acres comprising the original Doughoregan Manor in 1717. His son, Charles Carroll, II, is believed to have constructed the main section of the mansion about 1727 and on his death in the 1760's, Doughoregan Manor passed to his son, Charles Carroll III, "the signer." The mansion was the latter's favorite country home. His grandson, Charles Carroll, V, remodelled and enlarged the Georgian house in the Greek Revival style shortly after his grandfather's death in 1832. The estate, now containing about 2,800 acres, is still owned by the Carroll family.



The GARDEN PLAN of DOUGHOREGAN MANOR
Howard County Maryland

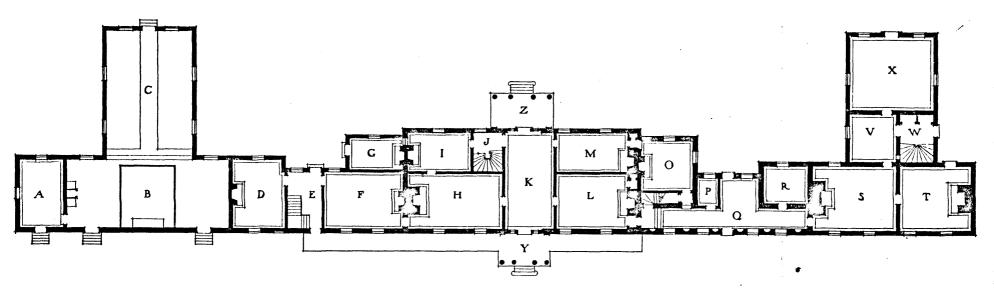
Tirst Floor 🗬 A ~ Sacristy ~~ 12-6x21-0"x11-6" B ~ Chancel ~~ 19'2% 47'0" x 26'6" D ~ Chamber No! ~ 15-62-65. To Chamber No! ~ 15-62-65. To Chamber No! ~ 15-62-65. To Chamber No. 2 ~ 16-62. To It G ~ Office ~~~~ 10:0'x 15:6'x 10:1 H - Parlorman 16'2" x28'0 x10'16 ~ Library~~~ 12.4x186x10'10" ining Room-16:42210210" all Parlor ~12'0"x21'0"x10'10" 0 - _ reakfast Room ~14'6"x15'2"x9'4" P ~ Store's ~~~ 6'0"x8'0"x10'1" Q -Service Corridor-60'x 50'0'x0'1" R — Butler's Pantry-11-4x12:05x10-1"
S — Kitchen — 20'0"x4'0x13'6"
T — Servants Hall — 20'0"x11'0"x13'6" V ~ Butlery ~ 13-8"13'8" 15'8" W~ Service Stairs-9'10" 20'9" 13'8" X -Billiard Room-22:0"x25'4"x15'8" Y - West Portico ~~~~ Z-East Portico

NOTE
Last dimension in each ~
case denotes ceiling height



Second Floor Plan

Second Floor A~Chamber~ Nº-3 15-4"x20-4x10-0" B' ~ Bath~6'-0"x9'-0"x10'-0" C' ~ Back~Stair~Hall~ D' ~ Chamber ~ No-4 16-8 x23-1"x10-0" E ~ Bath ~10'-0"x15'-6"210'-0" F' ~ Chamber ~ No-5
16-2" 26-0" 13-5" G ~ Chamber ~ No-6 12-4218-6213-5" H ~ Stair Hall~9'2"x12'4" 1 . Bath 8'0'x12'-0" x12'-0" J' ~ Main Hall ~~~ 10:0"x29-2"2/3:5" K ~ Chamber ~ No-7 16-3"x28-4x13-5" L~ Chamber~N°-8 12'6'x28'4"x13'-5" M ~ Bath~7'5"x15'2"x10'0" N ~ Passage ~~~~ 4:1"x21-10"x10'0" 0 ~ Chamber ~ No-9 10'-0"x15'2"x 10'-0" P' ~ Chamber ~ No-10 11-3x12-4x10-0" Chamber~N~11 19'4"x21'2"x10'-0"



First Floor Plan