


Form No. 10-301a (Rev. 10-74)

UNITED STATES DEPARTMENT OF THE INTERIOR NATIONAL PARK SERVICE

NATIONAL REGISTER OF HISTORIC PLACES PROPERTY PHOTOGRAPH FORM



SEE INSTRUCTIONS IN HOW TO COMPLETE NATIONAL REGISTER FORMS TYPE ALL ENTRIES -- ENCLOSE WITH PHOTOGRAPH

1	NAM	F

HISTORIC John Philip Sousa Home

AND/OR COMMON

John Philip Sousa Home

2 LOCATION

Port Washington	Nassau	New York	
2 PHOTO REFERENCE			

I HO IO KEI EKEIVCE


PHOTO CREDIT R. E. Greenwood

DATE OF PHOTO 1975

NEGATIVE FILED AT Historic Sites Survey, Washington, D.C.

IDENTIFICATION


DESCRIBE VIEW, DIRECTION, ETC. IF DISTRICT, GIVE BUILDING NAME & STREET south (end) elevation of the main house, with Manhasset Bay in the left background.



Form No. 10-301a (Rev. 10-74)

UNITED STATES DEPARTMENT OF THE INTERIOR NATIONAL PARK SERVICE

NATIONAL REGISTER OF HISTORIC PLACES PROPERTY PHOTOGRAPH FORM



SEE INSTRUCTIONS IN HOW TO COMPLETE NATIONAL REGISTER FORMS TYPE ALL ENTRIES -- ENCLOSE WITH PHOTOGRAPH

NAME		
John Philip Sousa Home		
AND/OR COMMON John Philip Sousa Home		
LOCATION		
CITY, TOWNVICINITY OF Port Washington	COUNTY Nassau	STATE New York
PHOTO REFERENCE		
PHOTO CREDIT R.E. Greenwood	DATE OF PHOTO	1975
NEGATIVE FILED AT Historic Sites Survey, Washington,	D.C.	
IDENTIFICATION		
DESCRIBE VIEW, DIRECTION, ETC. IF DISTRICT, GIVE BUILDING NAME & STREET		
DESCRIBE VIEW, DIRECTION, ETC. IF DISTRICT, GIVE BUILDING NAME & STREET		


INT: 2983-75



Form No. 10-301a (Rev. 10-74)

UNITED STATES DEPARTMENT OF THE INTERIOR NATIONAL PARK SERVICE

NATIONAL REGISTER OF HISTORIC PLACES PROPERTY PHOTOGRAPH FORM



SEE INSTRUCTIONS IN HOW TO COMPLETE NATIONAL REGISTER FORMS TYPE ALL ENTRIES -- ENCLOSE WITH PHOTOGRAPH

of county Nassau	state New York
DATE OF PHOTO	1975
shington, D.C. 20240	

DESCRIBE VIEW, DIRECTION, ETC. IF DISTRICT, GIVE BUILDING NAME & STREET

west end and south elevation of house wing

PHOTO NO.

INT: 2983-75