


Form No. (7/72)	10-301a	UNITED STATES DEPARTMENT OF THE INTERIOR NATIONAL PARK SERVICE			Louisiana				
		NATIONA	L REGISTER OF	COUNTY Fast Baton Bourse					
		PROP	ERTY PHOTOGRA		East Baton Rouge FOR NPS USE ONLY				
				· ENTRY NU					
S		(Type all ent	ries - attach to or e	nclose with pho	tograph)	MAY 5	1978	DATE	
Z II	NAME					1	I		
0	COMMON		St. James Er	oiscopal Chu	rch				
	AND/OR	HISTORIC:							
⊢ 2.	LOCATIO	IN			1040				
U	STREET	AND NUMBER:							
$\supset$			208 Nort	th 4th Stree	t				
	CITY OR	TOWN:			-	***********			
R			Baton Rou	196					
1	STATE:			CODE	COUNTY:		<b>Merinan</b>	CODE	
S			Louisiana	22	East	Baton Rouge		033	
Z 3.	PHOTO R	EFERENCE	,		<u> </u>	buton nouge		T 033	
	РНОТО С	REDIT:	Unknown (1	made from p	hoto ir	n church file	spor		
	DATE OF	PHOTO:	Unknown			and the second			
ш	NEGATIV	E FILED AT:				;	<u> </u>	1	
ш		Dept. o	<u>f Art, Historic</u>	al & Cultur	al Prese	rvationECEN	D BOUGK	The last	
s 4	IDENTIF	ICATION						6	
	DESCRI	BE VIEW, DIR	ECTION, ETC.			- 13	1912 4		
		Hand car	ved panels on t	the enderral	1_	FEBIJ			
		hand car	ved panets on t	the apse war	IS		NAL /	5/	
						NATIC	STER 1	24	
						REON		1	
							10		
			-		U.S. GO	VERNMENT PRINTING OFFIC	E 876-167		




Form No. (7/72)	10-301 a	UNITED STATES DEPARTMENT OF THE INTERIOR NATIONAL PARK SERVICE				Louisiana					
	NATIONAL REGISTER OF HISTORIC PLACES						COUNTY East Baton Rouge				
		PROPERTY PHO	FOR NPS USE ONLY								
S	(Two	e all entries - attacl	EN	DATE							
			i to or cherose i		iograph)		MAY 0 1978				
<b>z</b> 1.	NAME										
0	COMMON:	St. James Ep	piscopal Chu	rch							
	AND/OR HISTO	RIC:									
⊢ 2.	LOCATION										
U	STREET AND N										
			4th Street				······				
R	CITY OR TOWN		ι.								
		Baton Rouge	2	r							
-	STATE:			CODE	COUN TY:			CODE			
N N	PHOTO REFEI	Louisiana		22	<u>East</u>	<u>Baton</u> F	louge	033			
Z	PHOTO CREDI		(made from	n hoto	in ohu	rch fj	2011077				
	DATE OF PHO	1	(made 1rom	photo	In che	ircii 114	Est Januard /				
ш.	NEGATIVE FIL						<u> </u>	$\leftarrow$			
		of Art, Histor	rical & Cult	ural P	reservat	ion Ba	topRawen L				
ш 4	000104400-00000000000000000000000000000					1 - I	ALLEIPEB	1-1			
s E		EW, DIRECTION, ET	c.			뙨	FEB 1 9 1975	15			
	Hand	carved panels o	on the apse	walls		F	NATIONAL REGISTER				
						10	S				




Form No. (7/72)	10-301a	UNITED S	ST	Louisiana								
		NATIONAL REGISTER OF HISTORIC PLACES						COUNTY East Baton Rouge				
		PROPERTY PHOTOGRAPH FORM					FOR NPS USE ONLY					
S		(Type all entri		ENTRY NU	DATE							
z ī.	NAME							<u> </u>				
0	COMMON	st.	James Episcopal (	hurch								
	AND/OR	HISTORIC:			·····		• • • • • • • • • • • • • • • • • • •	Ar				
⊢ 2.	LOCATIO	N				_						
ບ <sup>—</sup>	STREET	AND NUMBER:										
<b>D</b>		208 N	orth 4th Street									
	CITY OR	TOWN:										
R		Bato	n Rouge									
<b>}</b>	STATE:			CODE	COUNTY	:		****	CODE			
s _		Louis	iana	22	1	East	Baton Ro	tge	033			
$\mathbf{z}$ 3.	PHOTO P	REFERENCE	. ,					LLYS	N			
	РНОТО	CREDIT:	Ken Armstron	ıg				X	12			
	DATE O	F РНОТО:	April 1974				/	TD	671			
ш	NEGATI	VE FILED AT:					RECI	INED	H			
ш			Lafayette Street.	Baton	Rouge,	La.	141-	075	a tal			
<u>ა</u> 4	<b>IDENTIF</b>							11/412	/			
	DESCRI	BE VIEW, DIREC	TION, ETC.				EFD		H			
	S	South side					N	TIONAL	1-91			
							R	EGISTER	N			
								-0	$\gg$			
								1	/			

the second secon



Form No. (7/72)	10-301 a	301a UNITED STATES DEPARTMENT OF THE INTERIOR NATIONAL PARK SERVICE				STATE	Louisiana					
		NATIONAL REGISTER OF HISTORIC PLACES						COUNTY East Baton Rouge				
		PROPERTY PHOTOGRAPH FORM					FOR NPS USE ONLY					
							ENTRY NU		DATE			
S	(1	ype all ent	ries - attach to or enclo	ose with pho	otograph)		14	1978				
ZI	NAME						- 100-					
0	COMMON:	St.	James Episcopal	Church								
-	AND/OR HIS	TORIC:										
⊢ 2	LOCATION											
U	STREET AN											
∍			8 North 4th Stree	<u>t</u>								
2	CITY OR TO											
	Baton Rouge											
-4	STATE:	-		CODE	COUNTY:	<b>T</b> D			CODE			
N N	PHOTO REF		uisiana	22	1	<u>East B</u>	aron Ko		033			
ZE	PHOTO CRE		Ken Armstrong			~~~~~~~~~~~~~~~~~~~~~~~~~~~~~~~~~~~~~~~						
	DATE OF P		April 1974					No Y	2			
ш	NEGATIVE		APIII 17/4			1	CEIV	E	Fal			
ш			, Lafayette Stre	et. Bato	n Rouge.	La.	RECEIV	.015	19			
	DENTIFIC	COLUMN AND AND AND AND AND AND AND AND AND AN						2111				
	DESCRIBE	VIEW, DIRI	ECTION, ETC.				FED	TIONAL	F91			
							AIA	TIONTER	FI			
		West si	de				R	FIONAL	ST			
							,	A.	9/ ·			
								- allow				
	L											



Form No. 10-301a (7/72)		UNITED STATES DEPARTMENT NATIONAL PARK S		STATE Louisiana						
		NATIONAL REGISTER OF	ISTORIC PLACES	COUNTY	·····					
		PROPERTY PHOTOGRA		East Baton Ro	<u> </u>					
					FOR NPS USE ONLY					
S		(Type all entries - attach to or en	close with photograph)		DATE					
Z	1. NAME			4 1979						
0	соммон	N: St. James Episcop	al Church							
	AND/OF	R HISTORIC:	r.							
	2. LOCATI	ION		-						
U	STREET	AND NUMBER:								
		208 North 4th Stree	t							
2	CITY OF	R TOWN:								
		Baton Rouge								
-	STATE:		CODE COUNTY	CODE COUNTY:						
S		Louisiana	22	East Baton Rouge						
Z	3. РНОТО	REFERENCE ,								
-	РНОТО	CREDIT: Unknown		-01						
••••		б рното: Early 1950'	S	- A MARY	$\boldsymbol{\lambda}$					
ш	NEGATI	VE FILED AT:	. 1 ( 0 1) 1 5							
ш		Department of Art, Histori	cal & Cultural Pr	eservation, Baton Roug	ex La.					
S	4. IDENTI	FICATION IBE VIEW, DIRECTION, ETC.		PECEIVED						
	D L J C K	Southwest view	FEB 1 7 1975 NATIONAL REGISTER	18						
				REGIO	$\sum$					
			U.S.	GOVERNMENT PRINTING OFFICE 87.5 16	i l					
			Ea 5	st Bata Rouge 1 595	Parish					