UNITED STATES DEPARTMENT OF THE INTERIOR NATIONAL PARK SERVICE

NATIONAL REGISTER OF HISTORIC PLACES INVENTORY -- NOMINATION FORM

١	FOR NP	S USE O	NLY			
ı						
1	RECEIV	en Mi	1Y 8	1980	1	
ı	iicceiv.	.ų				100
ı	DATE EI			JUN -		li 💮 💮

SEE INSTRUCTIONS IN HO TYPE ALL ENTRIES	W TO COMPLETE NATIONA 5 COMPLETE APPLICABL		S
NAME			
HISTORIC /O WALKERSVILLE COVERED	Diversion of the second	ranger (d. 1906) Transporte Demokratika	er en
MALKERSVILLE COVERED			
LOCATION	Carlos de la Companya de la Company La Companya de la Co	THE STATE OF STATES	
STREET & NUMBER & GO STORE TO PROTOTO FOR	to court in the state	Para di Para d	c i
ondary Route 19/17 near U.S. 19 c	rossing right fork of	West Fork River NOTFOR PUBLICATION	
CITY, TOWN STREET IN THE SET OF STREET	ាំសាល សង់ ប្រ ខ្លួនស្រាស់ ទំនាំ ១១៩១	CONGRESSIONAL DIST	RICT
	X VICINITY OF Walkersvil		
STATE West Virginia	CODE 54	COUNTY Lewis	CODE 041
CLASSIFICATION			
CATEGORY OWNERSHIP	STATUS		SENT USE
DISTRICT XPUBLIC	X OCCUPIED in service		MUSEUM
BUILDING(S)PRIVATE	UNOCCUPIED	COMMERCIAL	PARK
XSTRUCTUREBOTH	WORK IN PROGRESS	EDUCATIONAL	PRIVATE RESIDE
_SITE PUBLIC ACQUISITIO		ENTERTAINMENT	
_OBJECTIN PROCESS	YES: RESTRICTED	GOVERNMENT	SCIENTIFIC
BEING CONSIDERED	X_YES: UNRESTRICTEDNO	INDUSTRIALMILITARY	XTRANSPORTATIO
ES /			
OWNER OF PROPERTY			
NAME			
West Virginia Depart	ment of Highways		•
STREET & NUMBER			
1900 Washington Stre	et, East		
CITY, TOWN		STATE	
Charleston	VICINITY OF	West Virgin	ia 25305
ELOCATION OF LEGAL DES	CRIPTION		
COURTHOUSE.			
REGISTRY OF DEEDS, ETC. Lewis County	y Court House		•
STREET & NUMBER			
			•
CITY, TOWN		STATE	
		West Virgini	.a
Weston			
	STING SHRVEYS		
REPRESENTATION IN EXI	STING SURVEYS		
REPRESENTATION IN EXI	STING SURVEYS		
REPRESENTATION IN EXI	STING SURVEYS		
REPRESENTATION IN EXI			
REPRESENTATION IN EXI TITLE None DATE		STATECOUNTYLOCA	.L
REPRESENTATION IN EXI TITLE None DATE DEPOSITORY FOR		STATECOUNTYLOCA	ı.
REPRESENTATION IN EXI TITLE None DATE		STATECOUNTYLOCA	L



CONDITION

GOOD X_FAIR

_EXCELLENT

__DETERIORATED __RUINS UNEXPOSED

CHECK ONE X_UNALTERED __ALTERED

CHECK ONE

X_ORIGINAL SITE

MOVED

DESCRIBE THE PRESENT AND ORIGINAL (IF KNOWN) PHYSICAL APPEARANCE

The Walkersville Covered Bridge is 12 feet-12 inches wide and 39 feet-4 inches long. It has board-and-batten siding and a standing seam metal roof. The trusses, which are of the queenpost type, have two- $7\frac{1}{2} \times 13\frac{1}{2}$ inch centerposts, which are separated by the 7 x 9 inch top chord and divide the truss into three panels. Making up the bottom chord are two-8 x 131/2 inch timbers, between which fit the 71 x 91 inch diagonals. A pair of 5 x 112 inch transverse floor beams, that are bolted to the bases of the centerposts below the bottom chords, support the bottom chord and floor stringers at midspan. Tie rods, located at the four ends of the bottom chords are attached to the abutments with an iron loop and are bolted to end blocks resting on the top of the bottom chords.

Still functional, the bridge has had no modern reinforcement added to it.

PERIOD	AREAS OF SIGNIFICANCE CH	IECK AND JUSTIFY BELOW	
PREHISTORIC	ARCHEOLOGY-PREHISTORICCOMMUNITY PLANNING	LANDSCAPE ARCHITECTURE	RELIGION
1400-1499	ARCHEOLOGY-HISTORICCONSERVATION	_LAW	SCIENCE
1500-1599	AGRICULTUREECONOMICS	LITERATURE	SCULPTURE
1600-1699	_ARCHITECTUREEDUCATION	MILITARY	SOCIAL/HUMANITARIAN
1700-1799	_ART XENGINEERING	MUSIC	THEATER
1800-1899	COMMERCEEXPLORATION/SETTLEMENT	PHILOSOPHY	X TRANSPORTATION
<u>X</u> 1900-	COMMUNICATIONSINDUSTRY	POLITICS/GOVERNMENT	OTHER (SPECIFY)
	INVENTION		

SPECIFIC DATES

1903

BUILDER/ARCHITECT

John G. Sprigg

STATEMENT OF SIGNIFICANCE

Following a submission of a petition by J. E. Spriggs, G. I. Dennison, and H. O. Wilson and others to the Lewis County court on June 13, 1902, the court appointed W. E. Wick and W.D. Anderson as a committee to locate a site for a bridge across the right fork of the West Fork River, about one mile south of Walkersville. The committee was to evaluate the nature of the ground for the placement of abutments, the required length of the bridge and all other details necessary for arriving at a cost of construction.

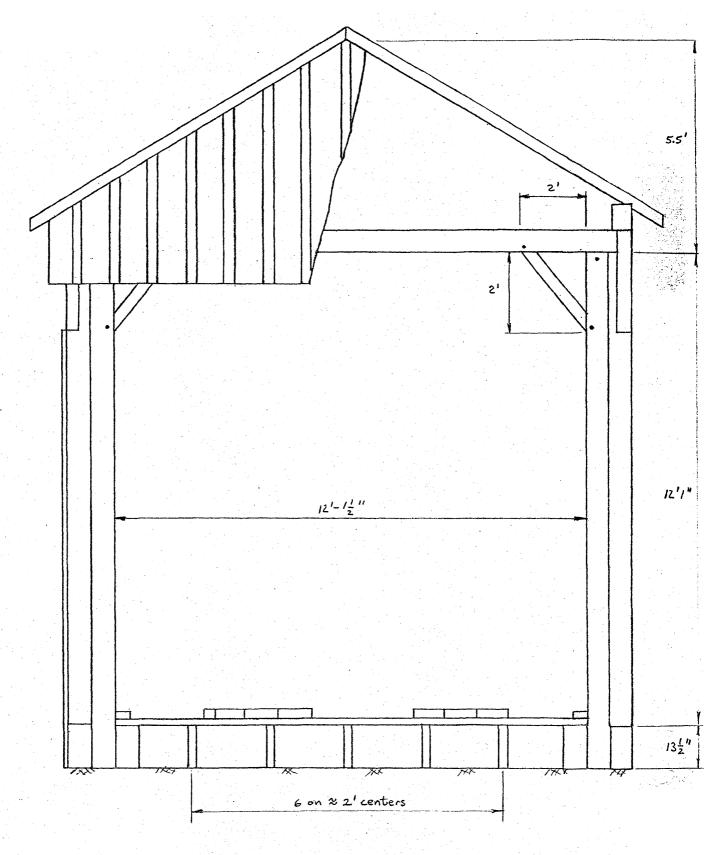
On July 1, 1902 the court decided to build three iron bridges, one of which was to be located south of Walkersville. W. S. Smith was authorized by the court to draft specifications for the stone abutments of the three bridges, and advertize for sealed bids for their construction. Smith was appointed on July 9, 1902 to have the stone abutments and the approaches constructed for the bridge above Walkersville (1). The stone for the abutments came from Morgan Galfords farm (now owned by A. J. Thompson) (2). During the next few months the court apparently decided to build a wooden bridge instead of the previously planned iron bridge. Because on December 10, 1902, John G. Sprigg was awarded a contract to build a wooden bridge on the abutments that had been completed at the West Fork River approximately one mile south of Walkersville. On March 13, 1903, the court ordered that drafts be issued payable to John G. Sprigg for \$567.00 for building the wooden superstructure of the bridge.

The Walkersville Covered Bridge is the only covered bridge remaining in Lewis County and one of four covered bridges in West Virginia, which were constructed according to a queenpost truss design. It also is one of the few covered bridges in West Virginia that has not been significantly altered from its original condition.

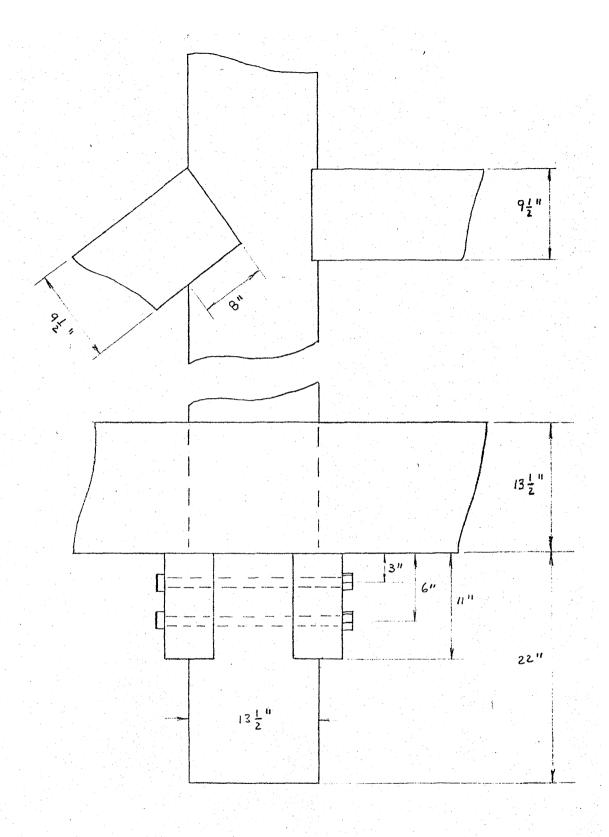
MAJOR BIBLIOGRAPHICAL REFERENCES

- Order Book #7, Lewis County Court, pp. 234, 245, 253, 331, 377.
- 2. Interview, Mrs. Ray Alkire, Walkersville, WV, August 23, 1979.

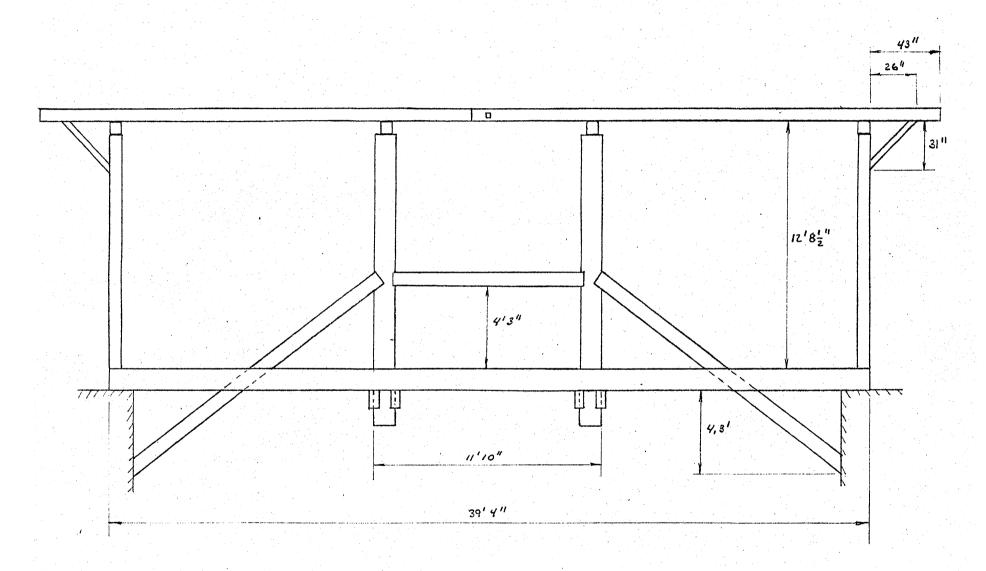
ACREAGE NO	T VEDICIEN
10 GEOGRAPHICAL DATA ACREAGE OF NOMINATED PROPERTY Not Applicable UTM REFERENCES Quad. name Walkersville	VERIFIED Quad. Scale 1:24000
A 1,7 5 4,6 7,9,0 4,3 0,1 0,0,0 B ZONE EASTING NORTHING ZONE	EASTING NORTHING
VERBAL BOUNDARY DESCRIPTION	
estibles w.J. E. Seithers with court on June 10 1000 cas desset is destible to locate cested for a but be court to some each ils donces of the revision of the	and representation of the second section of the sect
LIST ALL STATES AND COUNTIES FOR PROPERTIES OVERLAPPI	
STATE CODE COUNTY	ear e san ser la company code Code
STATE CODE COUNTY	CODE
ORGANIZATION West Virginia University STREET & NUMBER Gl4 Woodburn Hall, Town Campus	TELEPHONE (304) 293-3867
공항 하는 경기 가게 하는 것이 못했다. 이 사람들은 사람들은 사람들은 사람들은 사람들은 사람들은 사람들은 사람들은	
Morgantown,	West Virginia 26506
THE EVALUATED SIGNIFICANCE OF THIS PROPERTY NATIONAL STATE	் இந்த நாகுருக்க நாக்கு குறு குறுக்கு குறுக்கு குறுக்கு குறுக்கு குறுக்கு குறுக்கு குறுக்கு குறுக்கு குறுக்கு
As the designated State Historic Preservation Officer for the National Historic F hereby nominate this property for inclusion in the National Register and certicriteria and procedures set forth by the National Park Service.	
FEDERAL REPRESENTATIVE SIGNATURE	
BALL TITLE . LE COMPANIE DE LA COMP	DATE
FOR NPS USE ONLY I HEREBY CERTIFY THAT THIS PROPERTY IS INCLUDED IN THE NATIONAL	
DIRECTOR, OFFICE OF ARCHEOLOGY AND HISTORIC PRESERVATION ATTEST: KEEPER OF THE NATIONAL RECISTER	DATE DATE
KEEPER OF THE NATIONAL REGISTER	



12. WALKERSVILLE COVERED BRIDGE



12. WALKERSVILLE COVERED BRIDGE



12. WALKERSVILLE COVERED BRIDGE