

STATE Form No. 10-301a UNITED STATES DEPARTMENT OF THE INTERIOR NATIONAL PARK SERVICE (7/72)Washington COUNTY NATIONAL REGISTER OF HISTORIC PLACES Klickitat PROPERTY PHOTOGRAPH FORM FOR NPS USE ONLY ENTRY NUMBER DATE (Type all entries - attach to or enclose with photograph) JUN 1 0 1975 ·· · · 0 1975 Z I. NAME COMMON: none AND/OR HISTORIC: Whitcomb Cabin 2. LOCATION STREET AND NUMBER: Approximately 8 miles south of Glenwood on County road 163. The only structure in the NEt. sect. 8. T5N. R12E. CITY OR TOWN: α Glenwood Klicktrat RECEIVED STATE: COUNTY: CODE Washington 3. PHOTO REFERENCE PHOTO CREDIT: Winifred Benvenuti DATE OF PHOTO: April. 1974 NEGATIVE FILED AT: Paul Benvenuti, Assistant Manager, Comboy Lake ш Wildlife Refuge. Glenwood, Washington 98619 ш 4. IDENTIFICATION DESCRIBE VIEW, DIRECTION, ETC. Photo shows south end and east side. Taken from County Road-163. Mt. Adams out of frame to the left. PROPERTY OF THE NATIONAL REGISTER



Whitcomb Cabin, Klickitat Co., WA Darrell Lloyd, photog., Sept. 1970 Slide on file, US FWS, Ridgefield, WA View from SW shows short grass and lack of trees and shrubs due to intensive cattle grazing, PHOTO #1



Whitcomb Cabin, Klickitat Co., WA Harold Cole, photog., March 24, 1987 Slide on file, US FWS, Ridgefield, WA View from N shows remnant large oldgrowth trees, second-growth forest and invading young trees. PHOTO #2



Whitcomb Cabin, Klickitat Co., WA Harold Cole, photog., March 24, 1987 Slide on file, US FWS, Ridgefield, WA View from NE shows how alders and conifers have invaded the site since grazing was eliminated. PHOTO #3



Whitcomb Cabin, Klickitat Co., WA Harold Cole, photog., March 24, 1987 Slide on file. US FWS. Ridgefield, WA View to N from cabin toward refuge headquarters and proposed relocation site. PHOTO #4



Whitcomb Cabin, Klickitat Co., WA Harold Cole, photog., March 23, 1987 Slide on file, US FWS, Ridgefield, WA View to S from proposed relocation site toward Whitcomb Cabin, PHOTO #5



Whitcomb Cabin, Klickitat Co., WA Harold Cole, photog., March 23, 1987 Slide on file, US FWS, Ridgefield, WA View to NE from proposed relocation site shows refuge headquarters buildings. PHOTO #6



Whitcomb Cabin, Klickitat Co., WA Harold Cole, photog, March 23, 1987 Slide on file, US FWS, Ridgefield, WA View to SW from proposed relocation site shows lakebed and forested PHOTO #7 upland.



Whitcomb Cabin, Klickitat Co., WA Harold Cole, photog., March 23, 1987 Slide on file, US FWS, Ridgefield, WA View to SE from proposed relocation site shows spring site marked by dense shrubs in center of photo. PHOTO #8



Southwest view of cabin from road. Pear tree on right, lake bed in background to north. Photo No. 1



South elevation of main cabin. Front entrance in right center. Pear tree

on right. Photo No. 2




South view of SE corner of cabin and


addition, with side porch.



South elevation of back addition and side porch. Photo No. 4



North side of addition and east end of main cabin. Photo No. 5




East end of cabin and addition. Photo No. 6



North elevation of main cabin.



West elevation of main cabin.



View looking west from parlor to west main bedroom (left) and stairway to second floor (right).



Northwest corner of ground floor bedroom, with closet under stairway. Bowed interior sheathing from settlement. Photo No. 10



Northwest corner of second floor and top of stairway. Photo No. 11



Whitcomb Cabin, Conboy Lake NWR

West end of second floor west room showing wainscoting. Photo No. 12



Whitcomb Cabin, Conboy Lake NWR

Inside south wall of Kitchen addition

Photo No. 13

Frame construction with sheathing on inside, clapboard siding outside.



Whitcomb Cabin, Conboy Lake NWR


East end of second floor bedroom with

brick chimney flue.

Photo No. 14



Detail of log dovetail notching at northwest outside corner. Photo No. 15



Detail of careful coping of clapboard siding on addition to meet log end wall of main cabin, northwest corner of side porch.
Photo No. 16



Whitcomb Cabin, Conboy Lake NWR

Puis of les outbuilding possib

cabin.

Photo No. 17

Ruin of log outbuilding, possibly sma farm animal shelter, northwest of mai



Photo No. 18

Ruin of log outbuilding, possibly spr house, north of kitchen addition.



View of east end of main cabin ground floor, base of chimney. Photo No. 19



View across second floor, middle of west room over ground floor partition Photo No. 20



WHITCOMB-COLE HEWNLOG HOUSE KLICKITAT, WASHINGTON



WHITCOMB-COLE HEWN LOG, HOUSE KLICKITAT, WASHINGTON #2



WHITCOMB-COLE HEWN LOG HOUSE KLICKITAT, WASHINGTON 作ろ



WHITCOME- COLE HENUN LOG HOUSE KLICKITAT, WASHINGTON #4



"Annie Oakley", actually Anna Wellenbrock Avery, lived at Glenwood.

WHITCOMB COLE HEWN LOG HOUSE KLICKITAT, WASHINGTON #5



WHITCOMIB - COLE HEWN LOG HOUSE KLICKITAT, WASHINGTON #10



WHITCOMB-COLE HEWN LOG HOUSE KLICKITAT, WASHINGTON #7



WHITCOMB - COLE HEWN LOG HOUSE KLICKITAT, WASHINGTON # 8



WHITCOMB-COLE HEWN LOG HOUSE KLICKITAT, WASHINGTON #9



WHITCOMB- COLE HEWN LOG HOUSE KLICKITAT COUNTY, WASHINGTON # 10



WHITCOMB - COLE HEWN LOG HOUSE KLICKITAT, WASHINGTON #11



WHITCOMB- COLE HEWN LOG HOUSE KLICKITAT, WASHINGTON #12



WHITCOME - COLE HEWN LOG HOUSE KLICKITAT, WASHINGTON #13



WHITCOMB-COLE HEWN LOG HOUSE KLICKITAT, WASHINGTON ¥ 14