

Webb School Junior Room Bell Buckle Historic District Bedford County, Tennessee

#10f4



Webb School Junior Room Ball Buckle Historic District Bedford county, Tennessee #2 of 4



Webb School Junior Room Bell Buckle Historic District Bedford wonty, Tennessee #3 of 4



Webb School Junior Room Bell Buckle Historic District Bedford Country Tennessee #4 of 4



UNITED STATES DEPARTMENT OF THE INTERIOR NATIONAL PARK SERVICE

NATIONAL REGISTER OF HISTORIC PLACES PROPERTY PHOTOGRAPH FORM

FOR NPS USE ONLY RECIEVED JAN 3.0 1976 DATE ENTERED

SEE INSTRUCTIONS IN HOW TO COMPLETE NATIONAL REGISTER FORMS TYPE ALL ENTRIES -- ENCLOSE WITH PHOTOGRAPH

NAME

HISTORIC

Rell Buckle Historic District

AND/OR COMMON

LOCATION

CITY, TOWN

VICINITY OF

STATE

Tennessee

March, 1975

COUNTY

Bedford

PHOTO REFERENCE

PHOTO CREDIT

R. Paul Cross

Bell Buckle

NEGATIVE FILED AT

Tennessee Historical Commission

IDENTIFICATION

DESCRIBE VIEW, DIRECTION, ETC. IF DISTRICT, GIVE BUILDING NAME & STREET


Bell Buckle Commercial Block (Railroad Square)-Main Street-Elevations facing southwest toward Louisville and Nashville R.R.-on map #1

PHOTO NO. 1



UNITED STATES DEPARTMENT OF THE INTERIOR NATIONAL PARK SERVICE

NATIONAL REGISTER OF HISTORIC PLACES PROPERTY PHOTOGRAPH FORM



SEE INSTRUCTIONS IN HOW TO COMPLETE NATIONAL REGISTER FORMS TYPE ALL ENTRIES -- ENCLOSE WITH PHOTOGRAPH

NAME

HISTORIC

Bell Buckle Historic District

AND/OR COMMON

LOCATION

CITY, TOWN

Bell Buckle

VICINITY OF

STATE Tennessee COUNTY

Bedford

PHOTO REFERENCE

PHOTO CREDIT

R. Paul Cross

NEGATIVE FILED AT

Tennessee Historical Commission

DATE OF PHOTO

March, 1975

IDENTIFICATION

DESCRIBE VIEW, DIRECTION, ETC. IF DISTRICT, GIVE BUILDING NAME & STREET Bell Buckle Commercial Block (Railroad Square) - Main Street-Streetscape looking north-on map #1



UNITED STATES DEPARTMENT OF THE INTERIOR
NATIONAL PARK SERVICE

NATIONAL REGISTER OF HISTORIC PLACES PROPERTY PHOTOGRAPH FORM

FOR NPS USE	ONLY			
RECIEVED		9 10	7 E	
		857	ų.	
DATE ENTERE	s //:	30/76		

SEE INSTRUCTIONS IN HOW TO COMPLETE NATIONAL REGISTER FORMS TYPE ALL ENTRIES -- ENCLOSE WITH PHOTOGRAPH

1 NAME

HISTORIC

Bell Buckle Historic District

AND/OR COMMON

2 LOCATION

CITY, TOWN

__VICINITY OF

STATE

COUNTY

Tennessee

Bedford

3 PHOTO REFERENCE

Bell Buckle

R. Paul Cross

PHOTO CREDIT

DATE OF PHOTO

March, 1975

NEGATIVE FILED AT

Tennessee Historical Commission

4, IDENTIFICATION

DESCRIBE VIEW, DIRECTION, ETC. IF DISTRICT, GIVE BUILDING NAME & STREET

PHOTO NO. 3

Bell Buckle Historic District-Webb Road-Streetscape looking east



> UNITED STATES DEPARTMENT OF THE INTERIOR NATIONAL PARK SERVICE

NATIONAL REGISTER OF HISTORIC PLACES PROPERTY PHOTOGRAPH FORM

FOR NPS USE ONLY RECIEVED DATE ENTERED

SEE INSTRUCTIONS IN HOW TO COMPLETE NATIONAL REGISTER FORMS TYPE ALL ENTRIES -- ENCLOSE WITH PHOTOGRAPH

NAME

HISTORIC

Bell Buckle Historic District

AND/OR COMMON

LOCATION

CITY, TOWN

VICINITY OF

STATE

COUNTY

Bedford

PHOTO REFERENCE

PHOTO CREDIT

R. Paul Cross

Bell Buckle

NEGATIVE FILED AT

DATE OF PHOTO

Tennessee

March, 1975

Tennessee Historical Commission

IDENTIFICATION

DESCRIBE VIEW, DIRECTION, ETC. IF DISTRICT, GIVE BUILDING NAME & STREET

PHOTO NO. 4

Webb Road Commercial Block-elevations facing south-on map #2



UNITED STATES DEPARTMENT OF THE INTERIOR NATIONAL PARK SERVICE

NATIONAL REGISTER OF HISTORIC PLACES PROPERTY PHOTOGRAPH FORM

RECIEVED DEC 8 2975

DATE ENTERED

SEE INSTRUCTIONS IN HOW TO COMPLETE NATIONAL REGISTER FORMS

TYPE ALL ENTRIES -- ENCLOSE WITH PHOTOGRAPH

1 NAME

HISTORIC

Bell Buckle Historic District

AND/OR COMMON

2. LOCATION

CITY, TOWN

___VICINITY OF

STATE

COUNTY

Bell Buckle

Tennessee

Bedford

3 PHOTO REFERENCE

PHOTO CREDIT

DATE OF PHOTO

R. Paul Cross

March, 1975

NEGATIVE FILED AT

Tennessee Historical Commission

, IDENTIFICATION

DESCRIBE VIEW, DIRECTION, ETC. IF DISTRICT, GIVE BUILDING NAME & STREET

PHOTO NO. 5 4/8

Hoover Funeral Home-Lynch-Winette Hotel-Main Street-front and left elevation facing southwest-on map #3



> UNITED STATES DEPARTMENT OF THE INTERIOR NATIONAL PARK SERVICE

NATIONAL REGISTER OF HISTORIC PLACES PROPERTY PHOTOGRAPH FORM

FOR NPS USE ONLY RECIEVED HAM 3 O KINS DATE ENTERED

SEE INSTRUCTIONS IN HOW TO COMPLETE NATIONAL REGISTER FORMS TYPE ALL ENTRIES -- ENCLOSE WITH PHOTOGRAPH

NAME

HISTORIC

Bell Buckle Historic District

AND/OR COMMON

LOCATION

CITY, TOWN

VICINITY OF

STATE

COUNTY

Bedford

PHOTO REFERENCE

PHOTO CREDIT

R. Paul Cross

Bell Buckle

NEGATIVE FILED AT

Tennessee Historical Commission

DATE OF PHOTO

Tennessee

March, 1975

IDENTIFICATION

DESCRIBE VIEW, DIRECTION, ETC. IF DISTRICT, GIVE BUILDING NAME & STREET

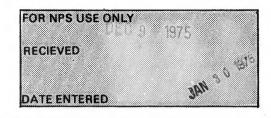
PHOTO NO.

First Baptist Church-Webb Road-facade and rightside facing south on map #5



UNITED STATES DEPARTMENT OF THE INTERIOR
NATIONAL PARK SERVICE

NATIONAL REGISTER OF HISTORIC PLACES PROPERTY PHOTOGRAPH FORM



SEE INSTRUCTIONS IN HOW TO COMPLETE NATIONAL REGISTER FORMS

TYPE ALL ENTRIES -- ENCLOSE WITH PHOTOGRAPH

1 NAME

HISTORIC

Bell Buckle Historic District

AND/OR COMMON

2 LOCATION

CITY, TOWN

Rell Buckle

___VICINITY OF

STATE

COUNTY

Bedford

3 PHOTO REFERENCE

PHOTO CREDIT

R. Paul Cross

NEGATIVE FILED AT

Tennessee Historical Commission

DATE OF PHOTO

Tennessee

March, 1975

4, IDENTIFICATION

DESCRIBE VIEW, DIRECTION, ETC. IF DISTRICT, GIVE BUILDING NAME & STREET

PHOTO NO. 7 Kg

Robertson House-Webb Road and Maple Street-Facade-facing south-on map #6



UNITED STATES DEPARTMENT OF THE INTERIOR NATIONAL PARK SERVICE

NATIONAL REGISTER OF HISTORIC PLACES PROPERTY PHOTOGRAPH FORM

RECIEVED DE ONLY

RECIEVED DE ONLY

DATE ENTERED LANGE

SEE INSTRUCTIONS IN HOW TO COMPLETE NATIONAL REGISTER FORMS

TYPE ALL ENTRIES -- ENCLOSE WITH PHOTOGRAPH

1 NAME

HISTORIC

Bell Buckle Historic District

AND/OR COMMON

2 LOCATION

CITY, TOWN

Bell Buckle

__VICINITY OF

STATE

DATE OF PHOTO

county Bedford

Tennessee

March, 1975

3 PHOTO REFERENCE

PHOTO CREDIT

R. Paul Cross

aul Cross

NEGATIVE FILED AT

Tennessee Historical Commission

4, IDENTIFICATION

DESCRIBE VIEW, DIRECTION, ETC. IF DISTRICT, GIVE BUILDING NAME & STREET

Morgan House-Ransome House-Webb Road-facade and right side facing

north-on map #12

GPO 89



> UNITED STATES DEPARTMENT OF THE INTERIOR NATIONAL PARK SERVICE

NATIONAL REGISTER OF HISTORIC PLACES PROPERTY PHOTOGRAPH FORM

FOR NPS USE ONLY RECIEVED MAN SO STO DATE ENTERED

SEE INSTRUCTIONS IN HOW TO COMPLETE NATIONAL REGISTER FORMS TYPE ALL ENTRIES -- ENCLOSE WITH PHOTOGRAPH

NAME

HISTORIC

Bell Buckle Historic District

AND/OR COMMON

LOCATION

CITY, TOWN

Bell Buckle

_VICINITY OF

STATE

DATE OF PHOTO

Tennessee

COUNTY

Bedford

PHOTO REFERENCE

PHOTO CREDIT

R. Paul Cross

NEGATIVE FILED AT

Tennessee Historical Commission

March, 1975

IDENTIFICATION

DESCRIBE VIEW, DIRECTION, ETC. IF DISTRICT, GIVE BUILDING NAME & STREET Webb School Alumni Building-Webb Road-facade, facing north-on map #13



UNITED STATES DEPARTMENT OF THE INTERIOR
NATIONAL PARK SERVICE

NATIONAL REGISTER OF HISTORIC PLACES PROPERTY PHOTOGRAPH FORM

RECIEVED BEE S 1975

DATE ENTERED

SEE INSTRUCTIONS IN HOW TO COMPLETE NATIONAL REGISTER FORMS

TYPE ALL ENTRIES -- ENCLOSE WITH PHOTOGRAPH

1 NAME

HISTORIC

Bell Buckle Historic District

AND/OR COMMON

2 LOCATION

CITY, TOWN

__VICINITY OF

STATE Tennessee COUNTY Bedford

3 PHOTO REFERENCE

Bell Buckle

R. PAul Cross

PHOTO CREDIT

DATE OF PHOTO

March, 1975

NEGATIVE FILED AT

Tennessee Historical Commission

4, IDENTIFICATION

DESCRIBE VIEW, DIRECTION, ETC. IF DISTRICT, GIVE BUILDING NAME & STREET


PHOTO NO. 10 0 1 1

Webb School Junior Room/Beale Building-Webb campus near Webb Road-National Register status as of April 11, 1973-on map #14



> UNITED STATES DEPARTMENT OF THE INTERIOR NATIONAL PARK SERVICE

NATIONAL REGISTER OF HISTORIC PLACES PROPERTY PHOTOGRAPH FORM



SEE INSTRUCTIONS IN HOW TO COMPLETE NATIONAL REGISTER FORMS TYPE ALL ENTRIES -- ENCLOSE WITH PHOTOGRAPH

NAME

HISTORIC

Bell Buckle Historic District

AND/OR COMMON

LOCATION

CITY, TOWN

Bell Buckle

VICINITY OF

STATE

Tennessee

COUNTY Bedford

PHOTO REFERENCE •

PHOTO CREDIT

R. Paul Cross

NEGATIVE FILED AT

DATE OF PHOTO

March, 1975

Tennessee Historical Commission

IDENTIFICATION

DESCRIBE VIEW, DIRECTION, ETC. IF DISTRICT, GIVE BUILDING NAME & STREET

PHOTO NO. 11 18 Bell Buckle Historic District-Maple Street, streetscape looking south-Trees which line the road on either side were reportedly planted by "Sawney" and John Webb

GPO 892-454



UNITED STATES DEPARTMENT OF THE INTERIOR NATIONAL PARK SERVICE

NATIONAL REGISTER OF HISTORIC PLACES • PROPERTY PHOTOGRAPH FORM

FOR NPS USE ONLY

RECIEVED

DATE ENTERED

JAN 30

SEE INSTRUCTIONS IN HOW TO COMPLETE NATIONAL REGISTER FORMS TYPE ALL ENTRIES -- ENCLOSE WITH PHOTOGRAPH

1 NAME

HISTORIC

Bell Buckle Historic District

AND/OR COMMON

2 LOCATION

CITY, TOWN

____VICINITY OF

STATE

COUNTY

Bedford

3 PHOTO REFERENCE

PHOTO CREDIT

R. Paul Cross

Bell Buckle

NEGATIVE FILED AT

Tennessee Historical Commission

DATE OF PHOTO

Tennessee

March, 1975

4. IDENTIFICATION

DESCRIBE VIEW, DIRECTION, ETC. IF DISTRICT, GIVE BUILDING NAME & STREET

PHOTO NO. 12 4/8

Bell Buckle United Methodist Church-Maple Street-facade and right side facing west-on map #16



UNITED STATES DEPARTMENT OF THE INTERIOR NATIONAL PARK SERVICE

NATIONAL REGISTER OF HISTORIC PLACES PROPERTY PHOTOGRAPH FORM

RECIEVED

DATE ENTERED

FOR NPS USE ONLY
1975

1975

SEE INSTRUCTIONS IN HOW TO COMPLETE NATIONAL REGISTER FORMS

TYPE ALL ENTRIES -- ENCLOSE WITH PHOTOGRAPH

1 NAME

HISTORIC

Bell Buckle Historic District

AND/OR COMMON

2 LOCATION

CITY, TOWN

___VICINITY OF

STATE

COUNTY

Bell Buckle

Tennessee

Bedford

3 PHOTO REFERENCE

PHOTO CREDIT

DATE OF PHOTO

R. Paul Cross

March, 1975

NEGATIVE FILED AT

Tennessee Historical Commission

4, IDENTIFICATION

DESCRIBE VIEW, DIRECTION, ETC. IF DISTRICT, GIVE BUILDING NAME & STREET

РНОТО NO. 13 €/8

William R. "Sawney" Webb House-Maple Street-facade-facing west-on map #19



Form No. 10-301a

UNITED STATES DEPARTMENT OF THE INTERIOR
NATIONAL PARK SERVICE

NATIONAL REGISTER OF HISTORIC PLACES PROPERTY PHOTOGRAPH FORM

RECIEVED

DATE ENTERED

JAM 3 0 1976

SEE INSTRUCTIONS IN HOW TO COMPLETE NATIONAL REGISTER FORMS

TYPE ALL ENTRIES -- ENCLOSE WITH PHOTOGRAPH

1 NAME

HISTORIC

Bell Buckle Historic District

AND/OR COMMON

2 LOCATION

CITY, TOWN

___VICINITY OF

STATE

COUNTY

Bedford

3 PHOTO REFERENCE

PHOTO CREDIT

R. Paul Cross

Bell Buckle

DATE OF PHOTO

Tennessee

March, 1975

NEGATIVE FILED AT

Tennessee Historical Commission

4. IDENTIFICATION

DESCRIBE VIEW, DIRECTION, ETC. IF DISTRICT, GIVE BUILDING NAME & STREET

рното No. 14 4/18

Cellar and above-ground entrance at the Miller-Steiner House-Maple Street and Cumberland-on map adjacent to #21



UNITED STATES DEPARTMENT OF THE INTERIOR
NATIONAL PARK SERVICE

NATIONAL REGISTER OF HISTORIC PLACES PROPERTY PHOTOGRAPH FORM

FOR NPS USE ONLY

RECIEVED

DATE ENTERED

RECIEVED

1975

SEE INSTRUCTIONS IN HOW TO COMPLETE NATIONAL REGISTER FORMS TYPE ALL ENTRIES -- ENCLOSE WITH PHOTOGRAPH

1 NAME

HISTORIC

Bell Buckle Historic District

AND/OR COMMON

2 LOCATION

CITY, TOWN

__VICINITY OF

STATE

COUNTY

Bedford

3 PHOTO REFERENCE

Bell Buckle

R. Paul Cross

PHOTO CREDIT

DATE OF PHOTO

Tennessee

March, 1975

NEGATIVE FILED AT

Tennessee Historical Commission

4. IDENTIFICATION

DESCRIBE VIEW, DIRECTION, ETC. IF DISTRICT, GIVE BUILDING NAME & STREET

РНОТО NO. 15 4/8

Cumberland Presbyterian Church-Cumberland and High-facade facing west on map #24



UNITED STATES DEPARTMENT OF THE INTERIOR
NATIONAL PARK SERVICE

NATIONAL REGISTER OF HISTORIC PLACES PROPERTY PHOTOGRAPH FORM

FOR NPS USE ONLY

RECIEVED DEC 9 1975

DATE ENTERED LAN 30 1975

SEE INSTRUCTIONS IN HOW TO COMPLETE NATIONAL REGISTER FORMS TYPE ALL ENTRIES -- ENCLOSE WITH PHOTOGRAPH

1 NAME

HISTORIC

Bell Buckle Historic District

ÁND/OR COMMON

2 LOCATION

CITY, TOWN

VICINITY OF

STATE

COUNTY

Bell Buckle

R. Paul Cross

Tennessee

Bedford

3 PHOTO REFERENCE

PHOTO CREDIT

DATE OF PHOTO

March, 1975

NEGATIVE FILED AT

Tennessee Historical Commission

4. IDENTIFICATION

DESCRIBE VIEW, DIRECTION, ETC. IF DISTRICT, GIVE BUILDING NAME & STREET

PHOTO NO. 16 04/8

Meek House-High and Abernathy-facade and right side facing weston map #26



> UNITED STATES DEPARTMENT OF THE INTERIOR NATIONAL PARK SERVICE

NATIONAL REGISTER OF HISTORIC PLACES PROPERTY PHOTOGRAPH FORM

FOR NPS USE ONLY RECIEVED DATE ENTERED NAN 3 0 1976

SEE INSTRUCTIONS IN HOW TO COMPLETE NATIONAL REGISTER FORMS TYPE ALL ENTRIES -- ENCLOSE WITH PHOTOGRAPH

NAME

HISTORIC

Bell Buckle Historic District

AND/OR COMMON

LOCATION

CITY, TOWN

VICINITY OF

STATE

COUNTY

Bedford

PHOTO REFERENCE

PHOTO CREDIT

R. Paul Cross

Bell Buckle

NEGATIVE FILED AT

Tennessee Historical Commission

DATE OF PHOTO

Tennessee

March, 1975

IDENTIFICATION

DESCRIBE VIEW, DIRECTION, ETC. IF DISTRICT, GIVE BUILDING NAME & STREET


PHOTO NO. 17 M

Gilmore House/Gill House-High Street-facade facing east-on map #27



UNITED STATES DEPARTMENT OF THE INTERIOR NATIONAL PARK SERVICE

NATIONAL REGISTER OF HISTORIC PLACES PROPERTY PHOTOGRAPH FORM



SEE INSTRUCTIONS IN HOW TO COMPLETE NATIONAL REGISTER FORMS TYPE ALL ENTRIES -- ENCLOSE WITH PHOTOGRAPH

1 NAME

HISTORIC

Bell Buckle Historic District

AND/OR COMMON

2 LOCATION

CITY, TOWN

___VICINITY OF

STATE

COUNTY

Bell Buckle

Tennessee

Bedford

3 PHOTO REFERENCE

PHOTO CREDIT

DATE OF PHOTO

R. Paul Cross

March, 1975

NEGATIVE FILED AT

Tennessee Historical Commission

4, IDENTIFICATION

DESCRIBE VIEW, DIRECTION, ETC. IF DISTRICT, GIVE BUILDING NAME & STREET

PHOTO NO. 18 0/18

Porter House-High Street-facade and left side, facing east on map #28