
UNITED STATES DEPARTMENT OF THE INTERIOR NATIONAL PARK SERVICE

NATIONAL REGISTER OF HISTORIC PLACES INVENTORY -- NOMINATION FORM



CONTINUATION SHEET

ITEM NUMBER

PAGE 2

4

- 1. Parke County Commissioners (County owned); Courthouse; Rockville, Ind., 47872

 The following covered bridges, as identified by number, are the property of Parke County and under the jurisdiction of the Parke County Commissioners

 Numbers 2, 4, 5, 6, 7, 9, 10, 11, 12, 14, 18, 19, 20, 22, 23, 24, 25, 28, 29, 30, 31, 32, 33, 35, 36, 38, and 39.
- Parke County Park Board (County owned); Courthouse; Rockville, Ind. 47872

 The following covered bridges are county owned property under the jurisdiction of the Parke County Park Board:


 Numbers 8, 16, 21, and 26.
- Y 3. Indiana Department of Natural Resources; Turkey Run State Park; Marshall, Indiana 47859.
 - Bridge No. 37 is cared for by Turkey Run State Park
- Parke County Golf Course, Inc.; U.S. 41 North; Rockville, Ind. 47872

 Bridge No 13, located on the golf course, is county owned and under the jurisdiction of the Parke County Golf Course, Inc.
- 5. Joe Woody (privately owned); Tangier Road; Bloomingdale, Ind. 47832 Bridge No. 27 is located on land owned by the Joe Woody family.
 - 6. Lee Alan Bryant Health Care Facility, Inc., R.R. 1; Rockville, Ind. 37872

 Bridge No. 1 is located on land owned by the Lee Alan Bryant Health
 Care Facility, Inc., and is under their care.

UNITED STATES DEPARTMENT OF THE INTERIOR NATIONAL PARK SERVICE

NATIONAL REGISTER OF HISTORIC PLACES INVENTORY -- NOMINATION FORM



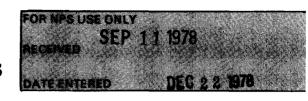
CONTINUATION SHEET

ITEM NUMBER 7 PAGE 2

- #4 Portland Mills Bridge 1 span, 130' in length. Built in 1856 by Henry Wolf. Crosses Little Raccoon. Burr Arch construction. Relocated at present site in 1961 to replace Dooley Station Bridge, which was destroyed by fire in 1960. In county road system.
- #5 Mansfield Bridge 2 spans, 247' in length, built in 1867 by J. J. Daniels. Crosses Big Raccoon Creek. Burr Arch construction. In county road system.
- #6 <u>Big Rocky Fork Bridge</u> 1 span, 72' in length, built in 1900 by J. J. Daniels. Crosses Big Rocky Fork. Burr Arch construction. In county road system. Floor beam and flooring replaced in 1977.
- #7 <u>Conley's Ford Bridge</u> 1 span, 192' in length, built in 1907 by J. P. Van Fossen. Crosses Big Raccoon. Burr Arch construction. In county road system.
- #8 Bridgeton Bridge 2 spans, 245' in length, built in 1868 by J. J. Daniels.
 Crosses Little Raccoon. Burr Arch construction. Retired from service in 1967.
 In county park system.
- #9 <u>Jeffries Ford Bridge</u> 2 spans, 200' in length, built in 1915 by J. A. Britton. Crosses Little Raccoon. Burr Arch construction. In county road system.
- #10 Neet Bridge 1 span, 143' in length, built in 1904 by J. J. Daniels. Crosses Little Raccoon. Burr Arch construction. In county road system.
- #11 McAllister Bridge 1 span, 122' in length, built in 1914 by J. A. Britton and Son. Crosses Little Raccoon. Burr Arch construction. In county road system. Floor beams and flooring repaired in 1977.
- #12 <u>Crooks Bridge</u> 1 span, 132' in length, built in 1856 by Gen. Arthur Patterson. Crosses Little Raccoon. Burr Arch construction. In county road system. Floor beams and flooring repaired in 1977.
- #13 Catlin Bridge 1 span, 54' in length, built in 1907 by C. McDaniel. Presently located on golf course north of Rockville. Original site was across Sunderland Creek at Catlin. Burr Arch construction. It was moved in 1961 to the Parke County Golf Course. New wood shingle roof installed in 1976.
- #14 Nevins Bridge 1 span, 155' in length, built in 1920 by J. A. Britton and Son. Crosses Little Raccoon Creek. Burr Arch construction. In county road system. Floor beams and flooring replaced in 1977.

UNITED STATES DEPARTMENT OF THE INTERIOR NATIONAL PARK SERVICE

NATIONAL REGISTER OF HISTORIC PLACES INVENTORY -- NOMINATION FORM



2

PAGE

10

ITEM NUMBER

CONTINUATION SHEET		
/	#1	State Sanitorium Bridge Quad Map, Rockville U.T.M. 16/486140/4401545
	#2	Jessup Bridge Quad Map, Rockville U.T.M. 16/487565/4403270
V	#4	Portland Mills Bridge Quad Map, Bellmore U.T.M. 16/492405/4412095
	/ #5	Mansfield Bridge Quad Map, Mansfield, Ind. U.T.M. 16/491280/4391540
	/ #6	Big Rocky Fork Bridge Quad Map, Mansfield, Ind. U.T.M. 16/493070/4390140
	#7	Conley's Ford Bridge Quad Map, Catlin, Ind. U.T.M. 16/488600/4389750
√ ./	#8	Bridgeton Bridge Quad Map, Catlin, Ind. U.T.M. 16/484880/4388650
V	#9	Jeffries Ford Bridge Quad Map, Catlin, Ind. U.T.M. 16/482120/4386520
/	#10	Neet Bridge Quad Map, Catlin, Ind. U.T.M. 16/483005/4394470
	#11	McAllister Bridge Quad Map, Catlin, Ind. U.T.M. 16/483575/4395310
J	#12	Crooks Bridge Quad Map, Catlin, Ind. U.T.M. 16/483745/4396960