UNITED STATES DEPARTMENT OF THE INTERIOR NATIONAL PARK SERVICE

NATIONAL REGISTER OF HISTORIC PLACES **INVENTORY -- NOMINATION FORM**

FOR NPS	USE O	NLY				
		경영관				
00000	- 01	-0 1	0 10	25		199
RECEIVE	u jut	:L I	3 13	10.5		
			1.1	14		
DATE EN	TERED	1	24	481	88 Q. J.	

FOR FEDERAL PROPERTIES

SEE INSTRUCTIONS IN HOW TO COMPLETE NATIONAL REGISTER FORMS **TYPE ALL ENTRIES -- COMPLETE APPLICABLE SECTIONS**

NAME

HISTORIC Rifle Post Office

AND/OR COMMON

Rifle Main Post Office

LOCATION

STREET & NUMBER

	NT		
Colorado	08	Garfield	0.45
STATE	CODE	COUNTY	CODE
Rifle	NA VICINITY OF	3	
CITY, TOWN	•••••	CONGRESSIONAL DISTR	RICT
Railroad Avenue an	d Fourth Street	NA NOT FOR PUBLICATION	

CLASSIFICATION

CATEGORY	OWNERSHIP	STATUS	PRESI	ENTUSE
DISTRICT	_XPUBLIC	XOCCUPIED	AGRICULTURE	MUSEUM
BUILDING(S)	PRIVATE	UNOCCUPIED	COMMERCIAL	PARK
STRUCTURE	ВОТН	WORK IN PROGRESS	EDUCATIONAL	PRIVATE RESIDENCE
SITE	PUBLIC ACQUISITION	ACCESSIBLE	ENTERTAINMENT	RELIGIOUS
OBJECT	NA IN PROCESS	YES: RESTRICTED		SCIENTIFIC
X Thematic	BEING CONSIDERED	X YES: UNRESTRICTED	INDUSTRIAL	TRANSPORTATION
Group		NO	MILITARY	OTHER:

AGENCY

REGIONAL HEADQUARTERS: (If applicable)

United States Posta	Service, Western Reg	ional Office	
STREET & NUMBER	,		
850 Cherry Ave.			
CITY, TOWN	NTΛ	STATE	

San Bruno VICINITY OF

94099 CA

81601

LOCATION OF LEGAL DESCRIPTION

COURTHOUSE

REGISTRY OF DEEDS, ETC. Garfield County Assessor

STREET & NUMBER

109 8th Street Suite 207 CITY, TOWN

Glenwood Springs

6 REPRESENTATION IN EXISTING SURVEYS

TITLE

None Known.

DATE

__FEDERAL __STATE __COUNTY __LOCAL

STATE

CO

DEPOSITORY FOR SURVEY RECORDS

CITY, TOWN

STATE

:



CONDITION		CHECK ONE	CHECK ONE
X_EXCELLENT	DETERIORATED	X_UNALTERED	X_ORIGINAL SITE
G00D	RUINS	ALTERED	MOVED DATENA
FAIR	UNEXPOSED		

DESCRIBE THE PRESENT AND ORIGINAL (IF KNOWN) PHYSICAL APPEARANCE

The Rifle Main Post Office is a square brick building with classically inspired Colonial Revival detailing. It has a hipped slate roof, and retains much of its original interior detailing in the public lobby.

LOCAL CONTEXT

Rifle was founded as a trading center in 1882, and grew substantially with the discovery of coal, vanadium, and uranium. A large experimental oil shale plant is located west of the town. Rifle contains a number of late-19th and early-20th century red brick sandstone structures. There are no designated historic districts in the community.

The Main Post Office is centrally located one block north of the principal commercial street in Rifle.

A topographic survey dated 3/22/39 showed the following structures on the site: two one-story frame houses; one two-story frame house; and miscellaneous frame sheds, garages, and coal houses. There are no known archaeologic or paleontologic sites within or adjacent to the site. Basement construction has probably eliminated any trace of previous structures.

PHYSICAL APPEARANCE

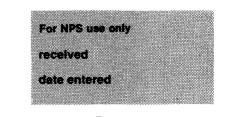
The building appears to be in excellent condition and both it and the grounds are being well maintained. All of the original fixtures excepting the interior lights are in the building.

The building and foundation are of red brick. There is a slate roof. The lobby floor is terrazzo with travertine wainscotting and wooden paneling. The workroom floor is linoleum.

The building is roughly square, with the main entrance facing west. It is one story with a full basement. Both the public

United States Department of the Interior National Park Service

National Register of Historic Places Inventory—Nomination Form



Continuation sheet	Rifle PO	Item number	7	Page	1
		the building have the American Colon			
		olding brick denti			
glass adj	acent to the doo	e cornice; and ent r, wooden fluted c	olumns,	a band	
		thirteen stars, a brass and copper			
the front				J	

There is also a mural painted on canvas and mounted over the Postmaster's office door. It is entitled "Colorado Landscape" and was painted in 1942, by George Vander Sluis. No information on Mr. Vander Sluis was available in the standard artist reference works consulted.

8 SIGNIFICANCE

PERIOD	AF	REAS OF SIGNIFICANCE CH	ECK AND JUSTIFY BELOW	
PREHISTORIC	ARCHEOLOGY-PREHISTORIC	COMMUNITY PLANNING	LANDSCAPE ARCHITECTURE	RELIGION
1400-1499	ARCHEOLOGY-HISTORIC	CONSERVATION	LAW	SCIENCE
1500-1599	AGRICULTURE	ECONOMICS	LITERATURE	SCULPTURE
1600-1699	X_ARCHITECTURE	EDUCATION	MILITARY	SOCIAL/HUMANITARIAN
1700-1799	ART	ENGINEERING	MUSIC	THEATER
1800-1899	COMMERCE	EXPLORATION/SETTLEMENT	PHILOSOPHY	TRANSPORTATION
X_1900-	COMMUNICATIONS	INDUSTRY	POLITICS/GOVERNMENT	-OTHER (SPECIEY)
		INVENTION		
		CN 2	N	
SPECIFIC DAT	es 1940	BUILDER/ARCH	HITECT OSA/LOUIS A. S	Simon, Sup. Architect

STATEMENT OF SIGNIFICANCE

The Rifle Main Post Office is the most detailed and complete of any of the five known small Colonial Revival influenced post offices in Colorado.

ARCHITECTURE

American Colonial style detailing continues to be popular, especially in residential architecture, throughout the East and Mid-West. It is much less common in the western and southwestern states. The Rifle Post Office is the finest example of the use of Colonial Revival detailing on any post office in Colorado. The quality of the workmanship and the complexity of the architectural detailing is exceptional for a post office constructed as late as 1940. The building is also in essentially its original condition.

The original plans indicate that the structure was constructed by Joseph Sebacher Construction Company of Abilene, Kansas.

9 MAJOR BIBLIOGRAPHICAL REFERENCES

None Known.

10GEOGRAPHICAL DATA

ACREAGE OF NOMINATED PROPERTY +.38 ACTES

Α 13 26,07,40	4 3 7 9 3 8 0	в	
ZONE EASTING	NORTHING	ZONE EASTING	NORTHING

VERBAL BOUNDARY DESCRIPTION

Lots 20 through 24 of Block G, original Rifle Townsite. (See attached map)

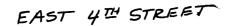
LIST ALL STATES AND COUN	ITIES FOR PROPER	TIES OVERLAPPIN	IG STATE OR COUNTY BOUNDARIES
STATE	CODE	COUNTY	CODE
NA	NA	NA	NA
STATE	CODE	COUNTY	CODE
NA	NA	NA	NA
11 FORM PREPARED BY			
Paul R. Secord, Vice P	resident/H	. James Kol	va
ORGANIZATION	Institute	e for Urban	DATE
Beland/Associates, Inc	./and Loca	L Studies	August 1984/August 1985
STREET & NUMBER			TELEPHONE
16 S. Oakland Ave., Su	ite 204/W.	705 lst. A	
	1.5		STATE
Pasadena	/Spc	okane	CA 91101/WA 99204
YES		D	STATE HISTORIC PRESERVATION OFFICER SIGNATURE
In compliance with Executive Order 11	593, I hereby nomin	nate this property to	the National Register, certifying that the State
			e nomination to the State Review Board and to
evaluate its significance. The evaluated			
FEDERAL REPRESENTATIVE SIGNATU	JRE Sh	ma 1	la
TITLE Dimension OSS!			DATE
Director, Offic	e of Réal	Estate	December 17, 1985
FOR NPS USE ONLY			
I HEREBY CERTIFY THAT THIS PROP	ERTY IS INCLUDE	DIN THE NATIONA	LREGISIER
Ace Continuation	> Sheet	for Juil	DATE
DIRECTOR, OFFICE OF ARCHEOLOG	Y AND HISTORIC I	RESERVATION	
ATTEST			DATE
KEEPER OF THE NATIONAL REGISTE	R		

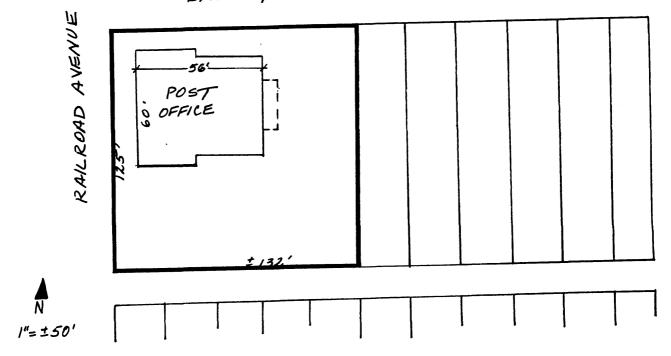
UNITED STATES DEPARTMENT OF THE INTERIOR NATIONAL PARK SERVICE

NATIONAL REGISTER OF HISTORIC PLACES INVENTORY -- NOMINATION FORM

FOR NP	S USE ONL	Y			
		MAR	7		
RECEIVI	ED				
DATE E	NTERED		<u> </u>	: Notes de	

CONTINUATION SHEET Rifle MPO ITEM NUMBER 10 PAGE 1





Source: Sanborn Map, Rifle Colorado, May 1939, 1943 revision, page 2.