

United States Department of the Interior

NATIONAL PARK SERVICE 1849 C Street, N.W. Washington, D.C. 20240

The attached property, Coyote Creek Bridge in Lane County, OREGON, reference number 79002084, and part of the Oregon Covered Bridges Thematic Resource, was listed in the National Register of Historic Places by the Keeper of the National Register on 11/29/1979, as evidenced by the FEDERAL REGISTER/WEEKLY LIST Vol. 45 number 54, notice of Tuesday, March 18, 1980, page 17475. The attached nomination form is a copy of the original documentation provided to the Keeper at the time of listing.


2-2-2010 Register of Historic Places Date Keeper of the National

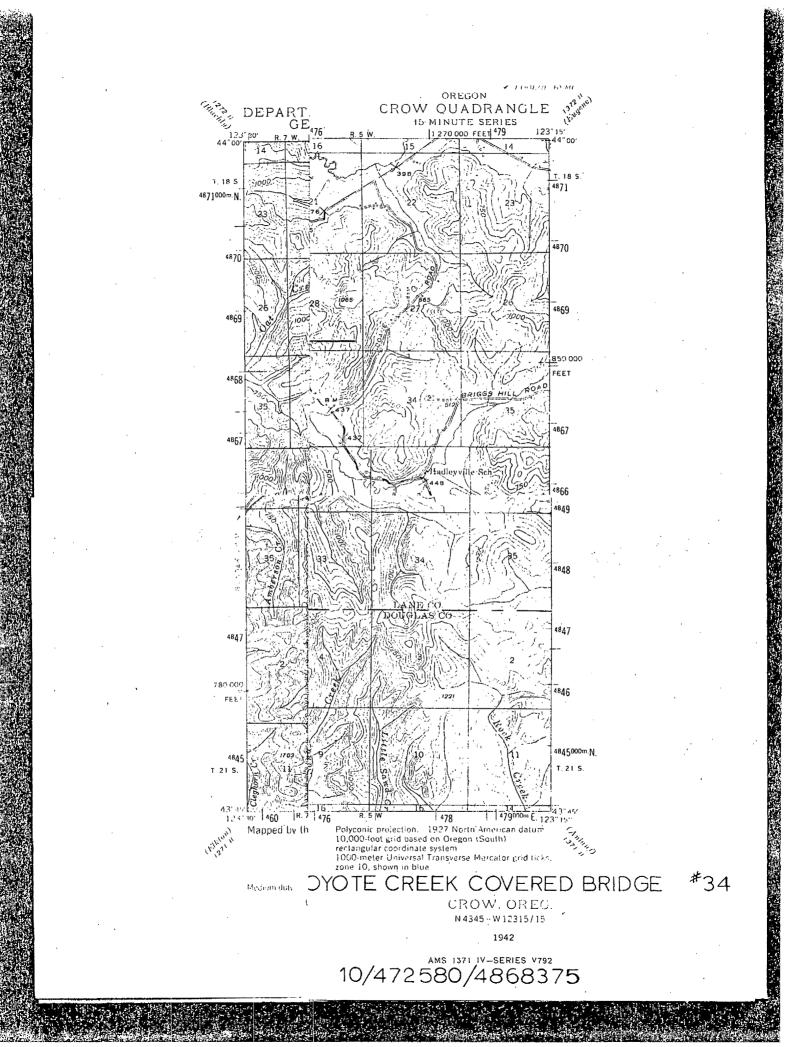
THE TIC GROUP NOMINATION ORL JN COVERED BRIDGES

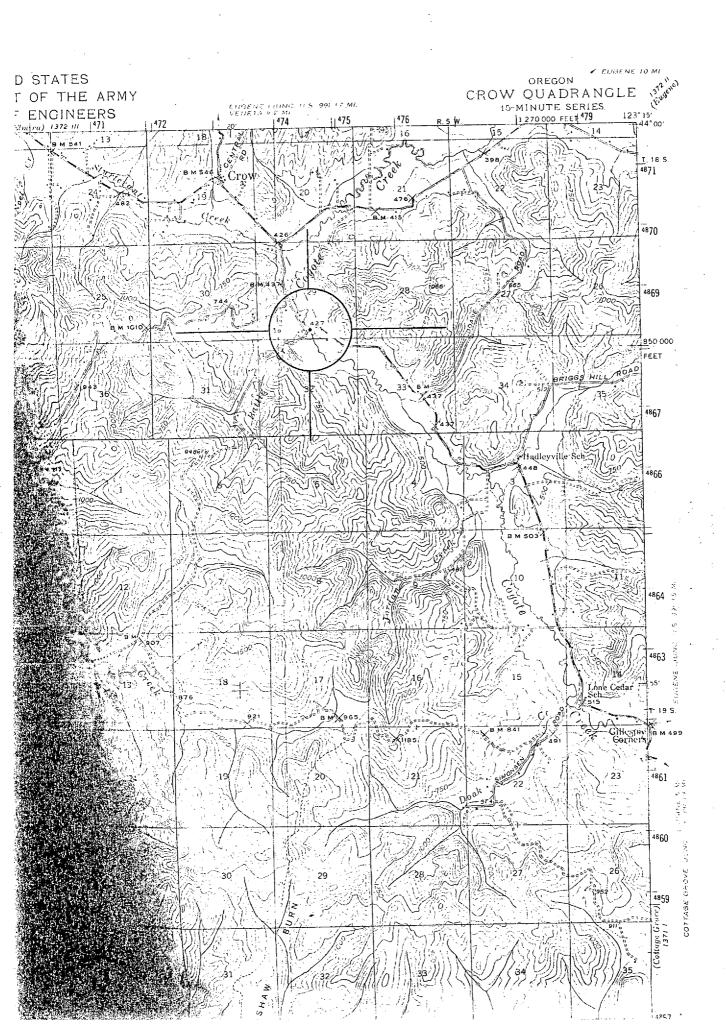
Bridge Name and Number <u>Coyote Creek Bridge, Index No. 34</u>	
County Lane	•
Stream or RiverCoyote Creek	
Location <u>Battle Creek Road, off Coyote Creek Road, ca. 2</u> miles SE of Crow	
SW14 SE14 Sec. 29, T.18S., R.5W., W.M.	
Zone 10 E472580 N4868375 Crow Quadrangle	-
Acreage and Boundary Description Full width of road right-of-way	
for the distance between abutments and ten feet additional	
at either end, containing in all approximately 4800 square feet.	
Present OwnerLane County Board of Commissioners	
Lane County Courthouse	ž
Eugene, OR 97401	9491
Date of Construction 1922	2
Description of Bridge	
Length of span 60 feet	h
Truss type Howe truss	1.2.5
Cladding Board and batten, vertical side walls with battered	1
Roofing Gable roof clad with corrugated sheet metal	1 I.I.
Decking Wood	:
Other salient features Rectangular portal arches. Ribbon openings under eaves, either side elevation. Wood piers. Housed buttresses at bridge ends.	
The roof was replaced after it collapsed under heavy snow load during the winter of 1969. Approaches were repaired in 1973 after washing out. Considered in poor condition, the bridge has rot in piers, insect damage to truss; rot in floor beams and stringers.	۱
Roadway width: 15'. Rated load limit is 10 tons.	•
	Ŀ
Legal description is included in the appropriate County Road Department right-of-way files and County Deed Records.	. (2)
Information based on following sources: Statewide Inventory Form prepared by Stephen Dow Beckham, 1976. Typescript on Oregon Covered Bridges by Nick and Bill Cockrell, 1977. Lane County Department of Public Works Covered Bridge Data Sheet, October 1976.	•

Bridge Index No. 34 Coyote Creek Covered Bridge Vicinity of Crow Lane County, Oregon West Elevation

Stephen Dow Beckham Photo, 1976 History Department Lewis and Clark College 615 SW Palantine Hill Road Portland, OR 97219







#34

Coyote Creek Bridge Stream: Coyote Creek Built: 1922 World Guide No.: 37-20-02 T18S R5W S22 Truss: Howe Length: 60 feet

The Coyote Creek Bridge was originally part of Territorial Road and was included in the state secondary road system. Truck traffic became too heavy for the bridge and a more direct highway route was constructed, perhaps insuring a longer life for the covered span.

Heavy snowfall severely damaged the Coyote Creek Bridge in 1969 as the weight of $3\frac{1}{2}$ feet of snow collasped the entire roof. Chairsaws were used to saw off the rafters and the bridge remained uncovered until early spring when county crews replaced the entire roof.

The few houses which comprise the community of Hadleyville are only a stone's trow from the bridge. Although Hadleyville could boast of a post office in 1890, by 1903 all mail service was conducted through the post office in the village of Crow, two miles to the north.

The Coyote Creek Bridge is often called the Battle Creek Bridge because it is located on Battle Creek Road. Others dub it the Swing Log Bridge because it was so called many years ago. Most folks, however, refer to it as the Coyote Creek Bridge.

Design elements include housed buttresses, roofline windows and square portals. Although it is a short span, for years it has carried a 10-ton weight limit.

TO GET THERE:

Travel Territorial Highway south to Crow. Two miles south of Crow, turn west on Battle Creek Road. The bridge is located about 100 yards from the junction, or

From Eugene, travel west on 126 to Crow Road. Crow Road intersects Territorial Highway one mile north of Coyote Creek Bridge.

STATE OREGON INVENTORY HISTORIC SITES AND BUILDINGS State Historic Preservation Office Oregon State Parks, Salem 97310
county Lane #34
Theme <u>6a</u> , 10b Name (Common) <u>Coyote Creek Covered Bridge</u>
(Historic) (same)
Address <u>Battle Creek Road imm. E of junction</u> with Coynte Creek Road (Crow, Dregon)
Address Eugene, Oregon
Original UseBridge
Date of Construction <u>1922</u>

ical description of property and statement of historical significance: The course Creek Covered Bridge is a span of 60 Feet across Course Creek immediately east of the junction of Battle Creek Road and Course Creek Road approximately 2 miles southeast of the town of Crow, Oregen. The bridge has an exterior of vertical board and battens and is open on the north and south elevations under the eaves, The gable roof is covered with corrugated sheet metal. Bridge is set on concrete piers. The towns construction is as follows:

	<i>⊢−15′−−−−− 30′−−−−−+−15′−−−</i> <i>⊢−−−−−− 60′−−−−−−−</i>	continue on back if necessary
corded by <u>Michael Don Sout</u>	thard Date 05 April, 197	Ζ
ease enclose map Township <u>18</u> (N E Sources Consulta S 5@Section 29 Lone County	ed: Transportation Pept. records