
### United States Department of the Interior Heritage Conservation and Recreation Service

# National Register of Historic Places Inventory—Nomination Form



See instructions in *How to Complete National Register Forms* Type all entries—complete applicable sections

# 1. Name

historic	First Luthe	ran Chu	rch			·····	
and/or common	same						
2. Loca	ation						
street & number	417 E. Broa	dway				-	n/a not for publication
city, town	Louisville		<u>n/a</u>	vicinity of	congressional	district	3 & 4
state	Kentucky	code	021	county	Jefferson		code 111
3. Clas	sificatio	n					
Category n/a district $\underline{X}$ building(s) n/a structure n/a site n/a object	Ownership n/a public <u>x</u> private n/a both Public Acquisit n/a in process n/a being consid	ion	Access n/a yes	ccupied k in progress	Present Use $n/a_a$ agricultu $n/a_a$ commerce $n/a_a$ educatio $n/a_a$ entertain $n/a_a$ governm $n/a_a$ industria $n/a_a$ military	ire cial nal ment ient	n/a museum n/a park n/a private residence $\underline{xx}$ religious n/a scientific n/a transportation n/a other:
4. Own	er of Pro	oper	ty				
name	First Luthera	n Churc	:h			e et e	
street & number							
city, town	Louisville			vicinity of		state	Kentucky
5. Loca	ation of l	Lega		scripti	on		
courthouse, regi	stry of deeds, etc.	Jeffe	erson Co	ounty Court	house		
street & number		517 W.	Jeffer	rson			
city, town		Louisv	ville			state	Kentucky
6. Rep	resentat	ion i	n Ex	isting	Surveys		
title K	y Survey of Hi	storic	Sites	has this pr	operty been deter	nined e	legible? xx yes n
date 19	980				n/a_federal	_xx_ sta	ate n/a_county n/a_loca
depository for su	urvey records K	Centucky	Herita	age Commiss	ion		
city, town	F	rankfor	t			state	Kentucky

# 7. Description

Condition			Check one	
<u>_x_</u> excellent	n/adeteriorated n/a	unaltered	X original site	na
<u>n/a good</u>	n/aruinsX_	altered 1	n/a_moved date _	
n/a_fair	n/_a unexposed			

#### Describe the present and original (if known) physical appearance

The First Lutheran Church is located on Broadway, a major east-west artery of Louisville. The Church lies just outside the boundaries of the Phoenix Hill Historic District (pending National Reister) and within that neighborhood. The Church is also close to St. Paul's Evangical Church (National Register, February, 1982) and the old Presbyterian Seminary (National Register, March, 1978).

First Lutheran is a three-story, limestone Gothic Revival structure influenced by the flamboyant style of the Cologne Cathedral. The various pinacles and gables are hard-edged and geometric in character. A tripartite entry protrudes from the main plane of the facade. Above the entry is a small rose window surmounted by a central gable ornamented with blind arches and pinnacles. Flanking this section are two matched towers. The lower two stories of the tower are pierced by arched windows topped with gables and pinnacles and buttresses further adorn this element. The lantern is decorated with blind arches and a multitude of pinnacles. A simple spire rises above the lantern is capped with an epi. Later additions remain behind the main facade and have been executed in a similar manner.

The rather square interior of the sanctuary has a broad chancel arch with compound columns. A stained glass clerestory lights the nave. The ceiling is paneled in wood with beams and pendants.

and the second of the second of the second of the

A CONTRACT STATES AND A CONTRACT STATES

EXPLANATION TRACTOR

### 8. Significance

Period   na prehistoric   na 1400–1499   na 1500–1599   na 1600–1699   na 1700–1799   xx 1800–1899   xx 1900–	Areas of Significance—C <u>na</u> archeology-prehistoric <u>na</u> archeology-historic <u>na</u> agriculture XX_ architecture <u>na</u> art <u>na</u> commerce <u>na</u> communications	na community planning na conservation na economics na education na engineering na exploration/settlement na industry	na law na literature na military na music	<u>na</u> science <u>na</u> sculpture na social/ na humanitarian <del>na</del> theater <del>na</del> transportation
<u>^</u> 1900–	na_ communications	<del>na invention na invention</del>	na politics/government	na- transportation na- other (specify)

Mason Maury

#### Statement of Significance (in one paragraph)

**Specific dates** 187<u>4, 1904, 1960</u>

The First Lutheran Church is an unique interpretation of the Gothic Style in Louisville's collection of ecclesiastical architecture. The structure was designed by one of the city's most prominent and avant-garde architects of the period, Mason Maury (1874-1912).

**Builder/Architect** 

The First Lutheran Church was begun in 1874. The facade and sanctuary were the 1904 design of Mason Maury. Maury was one of the few local architects to experiment with the architectural vocabulary of Louis Sullivan and Frank Lloyd Wright. His most important local building, the Kaufman Strauss Store (National Register, Feb. 14, 1978) was designed one year before the First Lutheran Church.

The First Lutheran Church is influenced by the German Gothic tradition as exhibited in Cologne Cathedral. What is unusual is the sharp, angular quality of the architectural elements which is most pronounced in the treatment of the pinnacles, gables and window tracery. The rigidity of this treatment is also marked by the use of a smooth-stone sheathing on the wall surface. This architectural interpretation stands in sharp contrast to the more plastic treatment of facade ornamentation in other Gothic Revival churches by such prominent Louisville architectural firms as Clarke & Loomis and McDonald & Dodd.

The First Lutheran Church is a unique and important part of Louisville's impressive collection of religious architecture. The church also displays the individuality and creativity of one of Louisville's most avant-garde architects of the early twentieth century.

## 9. Major Bibliographical References

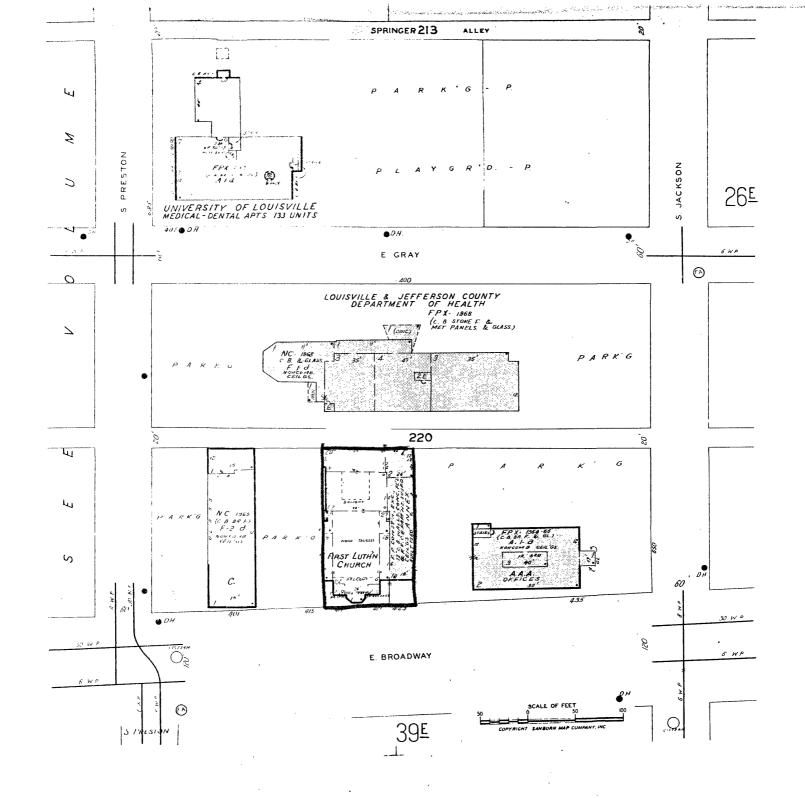
Langsom, Walter. Metropolitan Preservation Plan. Louisville:

Falls of Ohio Council of Governments, 1975. p. 71

1

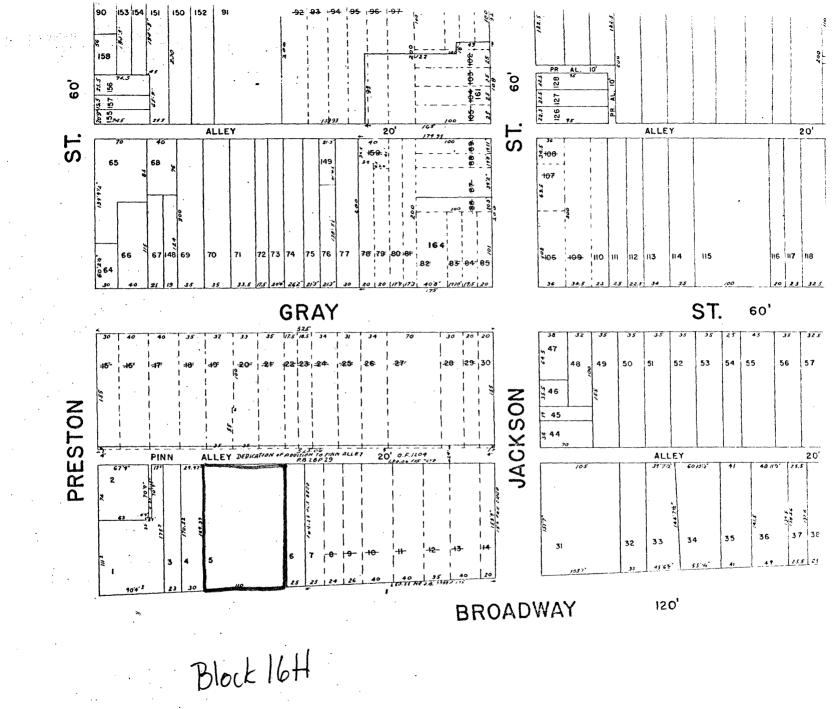
Lantham, Tooba, "Mason Maury and the Influence of the Chicago School, unpublished Master's thesis, University of Louisville, 1974, p. 39

10. Ge	eograp	hical Da	ta				
Acreage of nor Quadrangle na UMT Reference	minated proper	.29 acres		_		Quadrang	1:24000 e scale
	0   9   7  0  0. sting	4 12 3 13 6 10 1 Northing		B Zon D F H	e Easti		Northing
City of	Louisville	ion and justificat Block 16H, Lo h a small amou	ot 5	110' x 170' front side	. The walk.	structure	takes up almost
List all state state na		es for properties code	overiaj na	oping state or county <sup>na</sup>	-	boundaries	code <sup>na</sup>
state	na	code	na	county	na		code <sup>na</sup>
name/title organization street & numbe	Landsmar	dgepeth , Diro ks Commission in Street	ector	of Research	date	7-19-82 ne 587-35	01
city or town	Louisvi	11e			state	Kentuc	ky
12. St	ate Hi	storic Pr	ese	rvatior	<b>Off</b>	icer C	ertification
The evaluated	significance of	this property withi		ate is: ∠_ local			
665), I hereby r according to th State Historic I title	pominate this p be criteria and p Preservation O but the second s	pric Preservation Of property for inclusion procedures set fort fficer signature	on in the h by the manifest ed in the	National Regis Heritage Conse Conse Timi Ma	ter and co ervation a m line ter	ertify that it ha	



First Lutheran Church 417 E. Broadway Louisville, Jefferson Cty, Ky Sanborn Map Co. Pellam, N. Y. 1974

÷ .



LANPTON'S SUB. OF 204G LOTS 182-D.8.63X594-(438167)

First Lutheran Church 417 E. Broadway Louisville, Jefferson,Cty. KY Real Estate Atlas of Jefferson Cty. Real Estate Data

.

Miami, Florida 1979 Map 3