

DOWNTOWN WATERBURY HISTORIC DISTRICT Waterbury, CT HRC Photo, 2/83 Negative with Conn. Hist. Comm.. Hartford Exchange Place, view south; left, Brown Building, 20 East Main Street; right, Apothecaries Hall, 63 Bank Street



DOWNTOWN WATERBURY HISTORIC DISTRICT Waterbury, CT HRC Photo, 2/83 Negative with Conn. Hist. Comm., Hartford

North side of Grand Street, view northeast #2

Cowell-Guilfoile Building, #186; Grand Apartments, 180-182; American Building (stone, gabled parapet). 174-176; Morris Bank. 166-170: McCov's Block. 158-162; Republican Building, 154-156; Rice Building, 146-150; Bierce Block, 140-142 (left to right)



HRC Photo, 2/83 Negative with Conn. Hist. Comm., Hartford

North side of East Main St., view northeast from corner of South Elm #3 Left to right: Moriarty Building, 157-167; 171-175; Lilley Block, 177-179; Hanlon Block, 181-187; 197-201 East Main Street



HRC Photo, 2/83 Negative with Conn. Hist. Comm., Hartford

South side of East Main St., view southwest from corner of Spring Street #4 Left to right: Trott Block, 122-130; St. Patrick's Hall, 110-118; Palace Theater, 86-110; The Frederick, 70-78 East Main



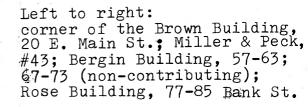
HRC Photo, 2/83 Negative with Conn. Hist. Comm., Hartford

East side of Bank Street, view southeast #5 Left to right: 102-108 (Radio Shack); Johnson Building, 111-115; M.A. Green, 117-121; Miller Building, 123-129



HRC Photo, 2/83 Negative with Conn. Hist. Comm., Hartford

East side of South Main St., view southeast from corner of Bank Street #6





HRC Photo, 2/83 Negative with Conn. Hist. Comm., Hartford

St. Patrick's Hall, 110-118 East Main Street, view south #7



DOWNTOWN WATERBURY HISTORIC DISTRICT Waterbury, CT HRC Photo, 2/83

Negative with Conn. Hist. Comm., Hartford

Reid & Hughes Building, 114-138 Bank Street, view southwest #8



HRC Photo, 11/80 Negative with Conn. Hist. Comm., Hartford

Palace Theater, 86-110 East Main Street, view southeast #9



HRC Photo, 2/83 Negative with Conn. Hist. Comm., Hartford

Interior, lobby, Brown Building, 20 East Main Street, view southeast #10




HRC Photo, 2/83 Negative with Conn. Hist. Comm., Hartford

The Green, view west toward St. John's Church #11



HRC Photo, 2/83 Negative with Conn. Hist. Comm., Hartford

St. John's Rectory, 21 Church Street, view #12 southeast



DOWNTOWN WATERBURY HISTORIC DISTRICT Waterbury. CT HRC Photo, 2/83 Negative with Conn. Hist. Comm., Hartford

The Green, view northeast; left to right: Immaculate Conception Church, Elton Hotel, Odd Fellows Hall #13



HRC Photo, 2/83 Negative with Conn. Hist. Comm., Hartford

American Brass Building, 414-436 Meadow Street, view northwest #14




DOWNTOWN WATERBURY HISTORIC DISTRICT Waterbury. CT HRC Photo, 2/83 Negative with Conn. Hist. Comm., Hartford

New Haven County Courthouse, 15-17 Kendrick Avenue, view southeast #15



DOWNTOWN WATERBURY HISTORIC DISTRICT Waterbury, CT HRC Photo, 2/83 Negative with Conn. Hist. Comm.. Hartford Post Office, Grand Street, view southeast #16



HRC Photo, 2/83 Negative with Conn. Hist. Comm., Hartford

Detail, carved panel below window, Post Office, Grand Street #17



DOWNTOWN WATERBURY HISTORIC DISTRICT Waterbury. CT HRC Photo. 2/83 Negative with Conn. Hist. Comm. Hartford

Northrop, left, Hitchcock, right, 164-184 West Main Street, view north #18



DOWNTOWN WATERBURY HISTORIC DISTRICT Waterbury, CT HRC Photo, 2/83 Negative with Conn. Hist. Comm., Hartford

Entrance, The Hitchcock, 164 West Main Street, view northwest #19



HRC Photo, 2/83 Negative with Conn. Hist. Comm., Hartford

15, 21-23, and 25-27 State Street (left to right), view northeast #20



DOWNTOWN WATERBURY HISTORIC DISTRICT

Waterbury, CT

HRC Photo, 2/83 Negative with Conn. Hist. Comm., Hartford

John Booth Burrall House, 30 Church Street, view northwest #2



DOWNTOWN WATERBURY HISTORIC DISTRICT Waterbury. CT HRC Photo, 2/83 Negative with Conn. Hist. Comm., Hartford 56 Church Street. view west



HRC Photo. 2/83 Negative with Conn. Hist. Comm.. Hartford Left. Reitner Building. 30-32 North Main St. (non-contributing); Reynolds Block, 26-28 North Main Street, view east



DOWNTOWN WATERBURY HISTORIC DISTRICT Waterbury, CT HRC Photo, 2/83 Negative with Conn. Hist. Comm., Hartford

Corbo Building, view west from Center Street toward Leavenworth Street. Building at right under construction #24



DOWNTOWN WATERBURY HISTORIC DISTRICT Waterbury, CT HRC Photo, 2/83 Negative with Conn. Hist. Comm., Hartford M.A.Green, 117-121 Bank St., view west #25




DOWNTOWN WATERBURY HISTORIC DISTRICT Waterbury, CT HRC Photo, 2/83 Negative with Conn.Hist. Comm. Hartford Waterbury Armory, Field St., view southwest #2 #うら



HRC Photo, 2/83 Negative with Conn. Hist. Comm., Hartford

Gazebo in Library Park, Grand and Meadow Streets, view east #27



HRC Photo, 2/83 Negative with Conn. Hist. Comm., Hartford

Telephone Building, entry, 348 Grand Street, view north #28



DOWNTOWN WATERBURY HISTORIC DISTRICT Waterbury. CT HRC Photo, 2/83 Negative with Conn. Hist. Comm. Hartford Left to right: Drescher's. 21 Leavenworth Street. 29 Leavenworth St., view southeast



HRC Photo, 2/83 Negative with Conn. Hist. Comm., Hartford

Odd Fellows Hall, 36 North Main Street, view east



HRC Photo, 2/83 Negative with Conn. Hist. Comm., Hartford

Croft School, South Elm St., view northwest #31