OMB No. 10024-0018

NPS Form 10-900 (Oct. 1990)

United States Department of the Interior National Park Service

National Register of Historic Places Registration Form



This form is for use in nominating or requesting determinations for individual properties and districts. See instructions in *How to Complete the National Register of Historic Places Registration Form* (National Register Bulletin 16A). Complete each item by marking "x" in the appropriate box or by entering the information requested. If an item does not apply to the property being documented, enter "N/A" for "not applicable." For functions, architectural classification, materials, and areas of significance, enter only categories and subcategories from the instructions. Place additional entries and narrative items on continuation sheets (NPS Form 10-900a). Use a typewriter, word processor, or computer, to complete all items.

. Name of Property	
Asheville School mistoric name	
Asheville School for Boys ther names/site number	
2. Location	
street & number _ Asheville School Road	N/A ☐ not for publication
city or townAsheville	N/A vicinity
state North Carolina codeNC county Buncombe	code <u>021</u> zip code <u>28806</u>
3. State/Federal Agency Certification	
request for determination of eligibility meets the documentation standards for reging Historic Places and meets the procedural and professional requirements set forth in the state of the National Register criteria. I recommend that this program is nationally a statewide in the National Register criteria. I recommend that this program is nationally astatewide in the National Register criteria. I recommend that this program is nationally astatewide in the National Register criteria. I recommend that this program is nationally astatewide in the National Register criteria. I recommend that this program is nationally astatewide in the National Register criteria comments.)	36 CFR Part 60. In my opinion, the property operty be considered significant ments.)
Signature of certifying official/Title Date	
State or Federal agency and bureau	
4. National Park Service Certification I hereby certify that the property is: I entered in the National Register. See continuation sheet. determined eligible for the National Register See continuation sheet. determined not eligible for the National Register. removed from the National Register. other, (explain:)	Beall 6/3/96

1 -1	nev:	: 1	10	Ca	h -	- 1
MOL	lev.	\perp	TE	20	no	OI

Name of Property

Buncombe Co., North Carolina

County	and	State
--------	-----	-------

5. Classification				
Ownership of Property (Check as many boxes as apply)	Category of Property (Check only one box)	Number of Res (Do not include pre	cources within Proper viously listed resources in the	ty ne count.)
XX private	☐ building(s)	Contributing	Noncontributing	
public-local	XX district	10	4	buildings
□ public-State□ public-Federal	☐ site ☐ structure	1	1	sites
_ pablic i cociai	□ object	7	5	structure
		18	10 -	objects
Name of related multiple p (Enter "N/A" if property is not part	roperty listing of a multiple property listing.)	Number of con in the National	tributing resources p Register	
N/A		-0-		
6. Function or Use				
Historic Functions (Enter categories from instructions)		Current Functions (Enter categories from	The second secon	150
EDUCATION: School	01	EDUCATION:	School .	*
		a set a set		
		_		
1 2 18				
7. Description		-		
Architectural Classification (Enter categories from instructions) Tudor Revival		Materials (Enter categories from		
		foundation bri	ck	
Art Deco		walls <u>brick</u> grani		
			200134	
		limes	lttone	
		other		

Narrative Description (Describe the historic and current condition of the property on one or more continuation sheets.)

See continuation sheets

National Register of Historic Places Continuation Sheet

		7		4
Section	number		Page	

Asheville School

Buncombe County, NO

Summary

Asheville School is located on the west side of the city of Asheville. The heavily wooded perimeter of the campus is surrounded by Highway 19/23 (Patton Avenue) on the northwest, a Southern Railroad line on the southwest, Interstate 40 on the south, Sand Hill Road on the southeast, and Malvern Hills subdivision on the northeast. (see aerial photo 1) The campus is comprised of approximately 276 acres, with a winding entrance road leading uphill from Highway 19/23 into the core of the campus, where the greatest concentration of contributing buildings are located. The entrance to this road is demarcated by a stone retaining wall, built in the 1950s when Highway 19/23 was widened to the current four lanes. Lining this entrance road are native evergreen plantings, many of them planted in the 1930s when Chauncey Beadle, landscape gardener for the Biltmore Estate, donated his design services to the school. To the west of the main entrance road is a cemetery, not historically or currently part of the school's property, but part of this nomination since it is completely surrounded by land owned by the school. On the southern edge of the property is the lakebed, now infilled with low shrubs and pines. This was the location of the lake which was an important part of the athletics program at Asheville School from its founding until the dam could no longer be maintained and the lake was drained in 1987. Continuing on the main drive, heading south, is Kehaya House to the west and the faculty duplexes, also to the west of the road. The main entrance road wraps around towards the southeast, between the Headmaster's Cottage and the Bement Guest House, at the edge of the main campus. A branch road breaks away at this point, to the southeast, leading to the rear semi-circular entrance drive of the Bement Guest House, and continuing into the wooded area to a gravel and dirt road which leads to the stables. The main drive continues up the hill in front of the three main administration/classroom/dormitory buildings. These three main buildings are located roughly in a straight line which runs from northwest to southeast, on a ridge near the northwest side of the grounds, at the center of the property. All three buildings face the athletic facilities located in the fields which slope away towards the southwest, and unobstructed views towards Mt. Pisgah. An elliptical green space with a circular drive is located in front of Anderson and Lawrence Halls. This drive breaks away towards the southwest, leading slightly downhill to the Crawford Music House and Rodgers Memorial Athletic Center. This secondary loop road completely encloses Boyd Chapel, which is set among a large, grassy area. A series of walkways connects the three main buildings with all others in this grouping, with walkways to the rear of Anderson Hall leading to the Headmaster's Cottage and the carriage house. Additional contributing buildings are closely massed around these buildings, with the only non-contributing building in this cluster being the new Rodgers Memorial Athletic Center located below

National Register of Historic Places Continuation Sheet

Section number7	Page2	Asheville School	Buncombe County, NC
-----------------	-------	------------------	---------------------

this ridge in the fields to the southeast. (See aerial photo 2) The majority of contributing buildings are of the Tudor Revival style, dating from 1900 to 1947. The exception to this architectural style is the Art Deco Boyd Chapel, built in 1928. A new girls dormitory, Kehaya House, built in 1990, is located to the northeast of the main core of historic buildings, and the Walker Arts Center, a new arts and student center, dating from 1982 and 1993, is located in the footprint of the 1912 Perkins Gymnasium, to the northeast of Lawrence Hall. Overall, the Asheville School campus retains a high degree of integrity, and shows an evolving campus which began with the original three buildings located on a ridge high above the fields, to the additional support structures, classroom buildings, and faculty housing which was built in the later part of the school's period of significance. With the exception of the Rodgers Memorial Athletic Center, all new construction within the last twenty years has been placed on the fringes of the main core of historic buildings, or on a secondary ridge to the northeast. This siting of buildings has helped to retain the original, unobstructed views to the southwest. In addition, most of the original site upon which the school was built has remained as school property, including the lake area to the south of the buildings and athletic fields, and appears today much as it did originally, with the exception of the lake no longer serving as a functional athletic facility.

1. Landscape. Contributing site. 1900-1946.

The entire campus is included in the historic district boundary, since the land currently associated with the property was also part of the property historically. The original campus consisted of approximately 397 acres, while the current property is approximately 276 acres. Lands to the north, east, and south have been sold since the mid-1920s, but the historic core of the campus, including the original lake bed and portions of the original wooded area to the west, are still part of the current campus.

Much of the land to the north of the current campus which was part of the school until at least the 1950s is currently Highway 19/23 and commercial highway buildings. To the northeast, Malvern Hills subdivision is located in an area that was originally part of the campus. This subdivision was developed by one of Asheville School's founders, Newton Anderson, in the mid-1920s. He assembled some land not part of the Asheville School, and also sold some of the land from the School in order to develop Malvern Hills. Only a small portion of this development ever happened in the 1920s, but the roads were laid out and a few houses were built. Most of the neighborhood was completed in the 1960s. The land to the southeast, which now is newer subdivisions along Sand Hill Road, was also originally part of the campus. Land along the south side of the property, now subdivisions and Interstate-40, was also part of Asheville School originally. The western boundary of the property is changed very little from its original configuration. The entrance into the property is by way of a curving, tree-lined road, originally Cranesway Drive, and now called Asheville School Road. When

National Register of Historic Places Continuation Sheet

	7		2
Section number		Page _	3

Asheville School

Buncombe County, NC

Highway 19/23 (Patton Avenue) was widened in the mid-1950s, this entrance road was redone and the current stone retaining wall structure was built. To the east of this entry road, and curving around in a hook configuration to the southeast, is a wooded area bought in 1995 by Asheville School, Inc. to serve as a buffer at the entrance to the campus. The entry road winds around to the south along what has historically been known as "Faculty Row" and then turns west into the central core of the campus. Roads leading to the various buildings are curving, with large evergreens and hardwood trees dotting the grassy areas between the roads. Chauncey Beadle, head landscape architect for the Biltmore Estate, and step-father to two boys who attended Asheville 1934 to the School. School, donated his services in His plans included a reconfiguration of the entrance road which runs north-south from Highway 19/23 and then turns in an east-west direction from in front of the Headmaster's Cottage to the front of the administration buildings. This plan was implemented by the School in the 1930s, along with individual landscape plantings for the Crawford Music House and the Bement House. Most of the foundation plantings which Beadle designed for these two buildings are gone. However, many of the large evergreen trees along the entrance road are still intact. Casual undefined fields to the south of the central core of the campus were developed very early in the school's history as athletic facilities. (See aerial photo 3) These are still in use today as soccer, baseball, hockey, and football fields, with a track surrounding the football field. A three-foot chain link fence surrounds the track area. New tennis courts were added in this same general area in the early 1980s, with a fence structure surrounding them, approximately ten feet in height. Despite this height, the green chain link fence disappears into the landscape. To the southeast of the Bement House, down a gravel and dirt road, are two new stables and a riding ring. Also on the south side of the campus is the lake bed for Lake This lakebed is the location of the original lake which was historically associated with the school and utilized until 1987, when the dam was no longer maintained and the lake was drained. This lake played a major role in the physical education of the students, serving as the site of a variety of athletic endeavors of the students including swimming instruction and a crew team. (See aerial photo 4) series of roads leads to the north side of this lake bed, all that was ever developed from a proposed sub-division in the late 1920s known as Asheville School Estates. The former dam for the lake is still visible at the southeast corner of the property from Sand Hill Road. The lake bed itself is still visible as a large clearing, although smaller scrubby undergrowth and pine trees have started to infill the area. There is a boathouse, located on the north side of the lake, near the eastern edge. To the south and west sides of the property is a large wooded area which buffers the main campus from I-40 and Highway 19/23.

Contributing Structures Within the Landscape:

1A:Road Network1D:Baseball Field1B:Hockey Field1E:Football Field1C:Soccer Field1F:Dam & Lakebed

Noncontributing Structures Within the Landscape:

1G: Track 1H: Tennis Courts

National Register of Historic Places Continuation Sheet

Section number __7 __ Page __4 __ Asheville School Buncombe County, NC

2. Cemetery. Non-contributing site. 1845-1980s.

This cemetery, while containing markers dating back as early as 1845, was never part of the Asheville School campus, and is therefore non-contributing to the significance of this nomination. Historically, it was owned by the Henry family of the Hominy Valley, but in recent years has been in the ownership and care of a local church, Acton United Methodist Church, designated as trustees for the property. This three-acre clearing is located to the west of the main entrance road into the Asheville School campus, near Highway 19/23. It sits on a hill above the road and is completely surrounded by a wooded area owned by Asheville School. A dirt and gravel access road leads to it from the school's entrance road. Some of the family names visible in the cemetery include Lovelace, Fox, Moore, Taylor, Hutsell, Henry, Hyatt, Hawkins, Gudger, and Kelly. Many of the graves are unmarked, with only granite stones protruding above the ground to denote a burial site.

Building/structure inventory runs primarily from the north to the south side of the campus:

3. Lawrence Hall. Contributing building. 1907.

Lawrence Hall is the third of the main campus buildings constructed soon after the school's founding. Its location adjacent to the Walker Arts Center (#4) provides a northern terminus for the building complex. While not fully documented, it is likely that this building, as well as Mitchell Hall (#6) and the Headmaster's Cottage (#13) were designed by John Milton Dyer of Cleveland, Ohio. School records indicate he definitely designed Anderson Hall (#11), the first building on the campus. Stylistically these other buildings are in keeping with Anderson, so Dyer probably was involved in their design as well. Funding for its construction came from the M.J. Lawrence family of Cleveland, Ohio, in memory of their son Percy Lawrence (Class of 1906). Originally this building was known as "Senior House". It is a long, linear building set on a ridge which runs north-south, and is oriented towards the southwest and the view towards the athletic fields and Mt. Pisgah beyond. This ridge drops away sharply to the northwest, providing for a lowered area and an above-ground basement level on the northwest elevation of the building. The building was originally used as a dormitory, which it

National Register of Historic Places Continuation Sheet

Section	number	7	Page	5	
Occuon	Humber		1 age		_

Asheville School

Buncombe County, NO

remains today, along with some administrative offices on the lower floor. The three-story-plus- basement building is a Tudor Revival style with a hip roof, exposed rafter ends, and hip roof dormers. Dormer walls are half-timbered. The basement, first and second story walls are brick, while the third is half-timbered. Window sills and lintels are limestone. The exterior of the building is primarily intact, except for the replacement of windows in the 1980s. The windows currently are one-over-one double hung, in single, doubles, and triples. All first floor windows are slightly taller than the other floors. A three-story addition at the northwest corner, built ca. 1965, and named Clarke House, replaces a wraparound porch which was there originally. This addition is housing for faculty and their families.

Beginning with the southwest or front elevation, there are a total of twenty bays. Bays 1 and 2 comprise Clarke House, and project out from the building to the southwest. Bay 1 on all levels have one-over-one single windows, and Bay 2 has triple windows. Bays 3 and 4 of the building forms the southeast elevation of Clarke House, with single and double one-over-one windows. Bay 5 begins the original section of the building. At the basement level is the front door which is six-panel surrounded by a limestone frame. The first floor has double one-over-one windows, and the second and third floors are single one-over-one windows. Bays 6, 8, 10, 12, and 14 are all the same, with all levels having double one-over-one windows. Bays 7, 9, 11, 13, and 15 are the same, with brick at the basement level, and double one-over-one windows on the upper three floors. An attached porch projects out to the southwest in front of Bays 16-19 of the building. Porch details are the same as on Anderson Hall (#11). Steps are to the sides of the porch, and the roof is slightly hipped. The entire porch structure is raised on brick piers with lattice between them, used for storage areas under the porch. Bay 16 at the basement is the entry to the library. The door here is a double door with small square lights. The first floor, at the porch level, is the main entry to the building. The door is a single light over a panel, with sidelights and a transom. The second and third floors have double one-over-one windows. Bay 17, at the basement, has smaller double one-over-one windows. The remaining floors have double one-over-one windows. Bay 18 is the same as Bay 15. Bay 19 has no windows at the basement level. Bay 20 comprises the stair tower which was added to the building between 1917 and 1925 (Sanborn maps). This tower recedes back slightly from the front elevation of the building. It is four stories plus a basement, with a hip roof. The basement has a door only, the first floor is brick, the second and third floors have openings where windows were originally placed, and the fourth floor is a solid half-timbered wall with no windows. The southeast elevation of the building consists of three bays. Bay 1 at the basement has smaller, double one-over-

National Register of Historic Places Continuation Sheet

Section number7 Page6	Asheville Sc	chool Buncombe County NC
-----------------------	--------------	--------------------------

one windows. The first floor has larger, double one-over-one windows, and the second and third have smaller double windows. Bays 2 and 3 project out to the southeast, as part of the stair tower, with a concrete stair structure at the front. The northeast or rear elevation has a total of 19 bays. Bay 1 is the stair tower, which projects slightly to the northeast. As on other elevations, it is four stories plus a basement. Between the first and second, and second and third floors are openings for single one-over-one windows. The fourth floor has double two-over-two windows, which are original to the building. Bays 2-4 project slightly to the northeast. Bay 2 has double one-over-one windows on all Bays 3 and 4 are the same, with small double one-over-one windows at the basement, and larger double windows on the remaining floors. The only exception to this is that on Bay 3 the first floor has a single one-over-one window opening which has been infilled with brick. Bays 5-7 are the same as Bay 4. Bays 8, 12, 14, and 16 are the same, with double one-over-one windows on the first, second, and third floors, and brick at the basement level with no window openings. Bay 9 at the basement has a single small one-over-one window opening infilled with brick, and double windows on the remaining floors. Bay 10 has a five-panel door at the basement, and double windows on the remaining floors. Bays 11, 13, and 15 are the same, with double windows on all three levels. Bays 16 and 17 continue the southeast elevation of Clarke House. Bays 18 and 19 are the northeast elevation of Clarke House, with Bay 18 consisting of small oneover-one windows at the basement only, and no other window openings. Bay 19 has a double window at the basement, and no other openings. The northwest elevation is all Clarke House, a full four stories plus basement. It is seven bays total. Bays 1 and 2 have covered parking at the sub-basement level, and double windows at the first floor only. Bays 3, 6, and 7 are essentially the same as Bays 1 and 2, with small single windows at the basement level. Bays 4 and 5 are the same, with parking at the basement level, and double windows on all other floors.

Walker Arts Center/Sharp Hall/Tyrer Center. Non-contributing building. 1912, 1982, 1993.

Located at the northern terminus of the main complex of buildings, the Walker Arts Center/Sharp Hall/Tyrer Center is a compound building facility erected in stages on a former athletic facility which was composed of a gymnasium and ball courts. While completely renovated, this building retains an unusual assymetrical footprint. The two sections of the one and one-half story building with front gable roofs are angled slightly towards each other. The main entrance door is located between these two wings. The brick plaza, located at the main or southwest elevation of the building, was added when

National Register of Historic Places Continuation Sheet

Section number7 Page Asheville School Bund	ombe County	NC
--	-------------	----

the current renovations were completed. The northern portion of this building, larger than the newer southern section, currently houses the Walker Arts Center and still retains the brick walls of the original 1912 Perkins Gymnasium which was located on the same site as this building. All of the front facade of the building, which faces southwest, has been completely remodeled, removing the original grid system of transom type windows. The rooms currently used for music and art studios on the northernmost part of the building originally housed the squash courts, and the Walker Arts Theater was the original basketball court. The southern portion of the building was also originally part of the gymnasium complex and housed the apparatus and wrestling room. This section, including the swimming pool to the southeast, was completely torn down to build the current dining hall (Sharp Hall) and student center (Tyrer Center). While the entire building fits the same footprint of the Perkins Gym and is a sensitive new structure, all of the original portions of the building have been sufficiently reworked to make this a noncontributing building. Dalton and Shook of Charlotte, NC designed the Walker Arts Center (1982), and Phil Shive, also of Charlotte, designed Sharp Hall/Tyrer Center (1993).

5. Crawford Music House. Contributing building. 1937.

Designed by Asheville architect Anthony Lord, this simple, one room, one-story building was built as the music house for the campus with funds donated to the school by John M. Crawford (Class of 1933). This simple, one-story Tudor Revival style building consists of an entry hall and a single large room. The side gable roof is slate, and walls are brick with multi-light casement windows. It has a brick end chimney. Cedar and hollies surround the foundation of the building. Chauncey Beadle worked with Mr. Lord in planning the original landscape for the building, but most of this no longer exists. It is sited towards the southwest of the campus building complex, with views out over the athletic fields. The southwest or front elevation is two bays wide. Bay 1 consists of a bay window with a fixed multi-light window in the center, and casement windows on the sides. Bay 2 is the front door which is a beaded vertical board design surrounded by a molded door frame, and an iron wall sconce which was designed by Anthony Lord. A brick patio projects out to the southwest in front of the door. The southeast elevation is one bay wide. An off-centered double casement window with a molded frame and brick sill is located at the easternmost side of the elevation. Dentil blocks are located about halfway up into the gable, the same as on Memorial Hall (#9). The northeast or rear elevation faces the other campus buildings. It is two bays wide. Bay 1 has a door and

National Register of Historic Places Continuation Sheet

Section number7	_ Page8	Asheville	School	Buncombe	County	NC
-----------------	---------	-----------	--------	----------	--------	----

wall sconce the same as on the front of the building, and Bay 2 has a double casement window. The northwest elevation is predominated by an end chimney with projecting decorative brick in a diamond pattern above the shoulder of the chimney. Dentil blocks divide the shoulder from the stack of the chimney. The chimney is corbeled at the top. There are two bays on this elevation. Bay 1 at the easternmost corner has a multi-light over panel door into the basement, and Bay 2 has a triple light rectangular window at the basement level. Inside, the building continues the Tudor Revival style, but also includes many Arts & Crafts details. An entry hall runs from the southwest to the northeast of the building, with doors to the exterior on either end. A rope design crown molding, milled in South Carolina, and probably the same molding as is used in Memorial Hall (#9), is visible in the entry area. The light fixture is original, and there is a closet on the southeast wall with double vertical panel doors. Floors here and throughout the building are oak. In the main performance/listening room, entered from the hall through double, vertical panel doors, the ceiling consists of exposed trusses and rafters, with acoustical tile panels between the rafters. Frank Arthur, an artisan who worked in the vocational arts program at Asheville School, and who was also associated with the Artisan's Workshop in Biltmore Forest, carved the frieze over the fireplace as well as the cabinet on the northeast wall. William Dodge crafted a silver plaque in memory of Howard Bement, which hangs on the northeast wall. The rope crown molding continues into this room. The wainscot in the room consists of tall, beaded boards which vary between wide and narrow panels. Walls above the wainscot are rough plaster. The window seat on the southwest wall is original. The fireplace wall on the northwest wall of the room retains its original paneling and bookcases on either side of the mantel. The mantel area projects slightly into the room, with paneling above the fireplace, and the Frank Arthur frieze in the center of the mantel consisting of a grapevine motif. On either side of this carved frieze are long, vertical panels with fluting above them. The mantel shelf is very narrow with wood dentil blocks just below it. The hearth is a herringbone brick pattern, also like Memorial Hall.

Mitchell Hall. Contributing building. 1903.

Originally called "The School", all classrooms and offices were moved from Anderson Hall (#11) into this building upon its completion. The second of the main buildings built on the campus, this building, located south of Lawrence Hall (#3) and the Walker Arts Center (#4), faces the southwest towards the fields and Mt. Pisgah. While not documented, it is likely that John Milton Dyer designed this building. It is a long, linear plan, with porches on the front and rear of the building. It is primarily a two-story plus

National Register of Historic Places Continuation Sheet

	~			2 1 2 2 2 2 2	0-11	Dunganha	Country	NIC
Section number _	1	Page	9	Asheville	School	Buncombe	county,	NC

basement in height, with a center projecting portion which is three stories plus a basement. Walls on the lower floors are brick, with half-timbering on the uppermost floor. Sills and lintels of the windows are limestone, with the sills forming a continuous band around the building, dividing the basement level from the first floor. The roof is hip, and all windows are 1980s replacements of the original, unless noted otherwise. The current windows, like those of Lawrence and Anderson halls, are one-over-one double hung style. The southwest or front elevation of the building is fifteen bays wide. Bay 1, at the northwest corner, is a two-story stair tower, added to the building in the 1960s. Single windows with wavy glass intact are placed within the tower. Bays 2-6 are the same, with double windows on every floor. Bays 7-9 forms the central entry area. Bay 7 at the basement and first floor level has a triple window, with double windows on the second and third floors. Bay 8 at the basement consists of double doors with a long, single light. The first floor entry doors are also double, each a single light over a panel, with a transom above. The original single windows on either side of the door have been retrofitted. Bay 9 is the same as Bay 7. Projecting to the southwest in front of these three central bays is the attached front porch with a hip roof and exposed rafter ends. Floors and ceiling of the porch are narrow boards. Balusters are 2 x 2's, with a beveled banister. Round columns set on a raised base are in pairs on either side of the stairs. Single columns support the roof structure elsewhere around the porch. Columns are molded at the top and bottom. Corners of the porch are brick piers, with columns adjacent to them. Above the columns is a paneled frieze and paneled soffits are located between the columns. The entire porch is raised above the basement level, and is supported on brick piers and wooden arches. The front stairs project out to the front of the porch, with two side concrete staircases covered by a high brick cheek wall leading to a central landing. This stair structure was built in 1938, but originally the wooden staircase was a single one projecting straight out from the porch. Bays 10-14 of the southwest elevation are the same, with double windows on every floor. Bay 15 is the stair tower on the southeast side of the building, also added in the 1960s. The southeast elevation is two bays wide. Bay 1 is the projecting brick wall of the stair tower, with half-timbering at the upper level. Bay 2 at the basement has double windows. The first floor is brick, and the second is half-timbered walls, with no windows. The northeast or rear elevation faces onto the newer quad area which runs in a northeastern direction with Kehaya House (#7) at the end. This elevation is fourteen bays wide. Bay 1 is the two-story stair tower, with a six-panel double door at the basement level, and a single, narrow window on the first floor. Bays 2-6 are the same, and are identical to Bays 2-6

National Register of Historic Places Continuation Sheet

Coation number	7	Page	10	Asheville	School	Buncombe	County	NC
Section number		Page	10	Mancallic	DCHOOL	Dancombe	ocuno,	

on the front of the building. Bays 7-9 are three stories plus a basement, also like on the front of the building. A new porch facing the quad area, which is an exact duplicate of the front porch, projects out to the northeast in front of these three bays. Bay 7 of the building has two single windows at the basement, a triple window on the first, and double windows on the second and third floors. Bay 8 has a new entry door at the basement level, reached by concrete semi-circular steps. The door is a single light with paneled framing, with stucco infill on either side. The first floor of this bay is a new rear doorway, with infill around it. There are no windows on the second floor. The third floor has a quadruple window, with the two center windows having been converted into a single fixed pane, and one-over-one windows on either side. Bay 9 on the basement and first floor has triple windows, and double windows on the second and third. Bays 10-14 are all the same with double windows, except Bay 10 at the second floor has a single window. Bay 1 of the **northwest elevation** is the same as the southeast elevation, except a double fire door to the stair tower is located at the lower floor. Bay 2 of this elevation has a single window, now bricked in, at the basement level, three single windows bricked in at the first floor, and no windows in the half-timbered wall of the second floor.

7. Kehaya House, Non-contributing building. 1990.

Sited to the northeast of the main cluster of historic buildings, this three-story brick building, in a triangular configuration, with a flat roof, was designed by Phil Shive of Charlotte. Windows are single two-light panes with transoms above. It currently serves as the girls' dormitory.

8. Boyd Chapel. Contributing building. 1928.

The Chapel building is the only Art Deco style building on the school campus. Designed by Thomas Hibben of Indianapolis, it is an excellent example of the style, utilizing pink and gray granite from Salisbury, NC, and most likely, Indiana limestone for much of the carved Art Deco detailing at the cornice of the exterior of the building. The large timbers used for ceiling rafters were brought from Louisiana. It is one of three new buildings constructed during the tenure of Howard Bement as headmaster of the school. (See #15 and #16). The pews, altar, pulpit, and ministers' chairs were hand-crafted by George Arthur, who taught manual training at Asheville School, and Robert Valier, a partner of Mr. Arthur in the Artisans' Shop in Biltmore Forest. In 1934, noted local architect and silversmith William Dodge designed and executed the stained glass chancel windows and the altar brassworks.

National Register of Historic Places Continuation Sheet

Section number .	7	Page .	11	Asheville	School	Buncombe	County	NC
------------------	---	--------	----	-----------	--------	----------	--------	----

The building is in a cruciform plan, oriented primarily east-west across from the administration/classroom buildings, and directly in line with and southwest of Memorial Hall (#9). It is a tall one story in height, with a bell tower projecting upward at the rear or west side of the building, and a flat roof. The chapel is surrounded by an open lawn area filled with large oak and cedar trees. The main entrance to the building is on the east side, with "William Spencer Boyd Chapel" carved in limestone above the doorway. This front or east elevation is three bays wide. Bay 1, on the southeast corner, recedes back slightly from Bay 2, and there is a center panel within this bay which recedes back, creating a series of vertical panels of rough-faced granite block. Above these granite panels is a limestone frieze approximately two feet tall with geometric patterns carved into it. Bay 2 is the main entry door. The doorway is slightly off-center towards the north side of the building. This bay projects out to the east. The limestone and granite block door frame projects out further, creating a definitive entry area. The door frame is capped by limestone coping approximately one foot tall. The double door recedes back into the wall plane. It is constructed of vertical panels, with a shallow Tudor arch at the uppermost part. Projecting out from the door is a limestone arch which echoes that of the doorway. Set within the soffit of this archway is more carved limestone, in a diamond pattern. Above the door at the balcony level is a triple stained glass window with square red and blue panes, recessed into a limestone frame. This is the only original stained glass in the building. The frieze of Bay 1 continues here, with a limestone parapet above. Bay 3 is a solid block wall, receding back slightly from Bay 2. The north elevation is six bays wide, with projecting granite block pilasters dividing the bays. Each pilaster is capped by a limestone parapet, approximately one foot wide. Bay 1, on the eastern corner, projects out to the north, and is a lower single story. A double, multi-pane stained glass window is located within this bay, also recessed into a limestone frame. This window is smaller than others on this elevation. Bays 2, 3, 4, and 6 are all the same, with long, narrow double stained glass windows of patterned colored glass, all of which are recessed into limestone frames with steeply sloping limestone sills. Above each bay is the same geometric limestone frieze as on the front of the building. Bay 5 is basically the same as the other bays in this elevation, except the pilasters on either side of the window have narrower, center projecting bands. The bell tower projects up above this bay. The center of the tower, which houses the bell, has a central limestone arch with clipped corners, set into a granite block wall, and vertical panels which open into This central arch area is surrounded by granite block pilasters, and a limestone coping above. The west or rear elevation of the building is a single bay wide.

National Register of Historic Places Continuation Sheet

Section number	7	Page _	12	Asheville	School	Buncombe	County.	NO
Section number		I aue	20 000					

The bell tower projects up above this bay. The center portion of this bay projects out slightly to the west. Located within this section is a triple window, set in a recessed frame. These are the stained glass windows of the chancel which Dodge designed in 1934. The limestone frieze continues on this elevation as well. The **south elevation** is six bays wide. Bay 1 recedes from Bay 2. It is a plain granite block wall. Bay 2 is a side doorway into the building, with the bell tower above. The limestone door frame projects outward in stepped walls of granite block with limestone coping. The doorway is basically the same as on the front, but there is no carving in the limestone soffit. This door is a single door comprised of vertical panels, with the Tudor arch and projecting limestone arch surrounding it. Bays 3-5 are the same, with pilasters dividing the bays as on the north elevation. Double, vertical stained glass windows are located within these bays, as on the north side. Bay 6 projects out to the south. Windows here are not as large as the others on this elevation. The upper one-third of this elevation is limestone, capped by the same geometric limestone frieze as on the rest of the building.

The interior of this building continues the Art Deco style of the exterior, with some Tudor Revival detailing in the boxed beam ceiling and Tudor arches. Floors throughout the building are terrazzo, with a narrow gold band dividing the panels, and a darker band of terrazzo projecting up the walls approximately one foot to form baseboards. Walls are rough plaster, painted white. From the front door on the east side of the building, the entry is through an entry vestibule, with the sanctuary and altar beyond, towards the west. To the south side of the entry are stairs which lead to the balcony, and to the north is a paneled door to an office area. Entry into the sanctuary is through a Tudor arch, into a center aisle. Originally, there were two side aisles. Pews are a pickled oak with a pointed arch on each side. All window frames are large recessed areas with segmental arches at the top, and curving pilasters which divide each double window. The muted yellow stained glass windows on the sides of the sanctuary closest to the entry vestibule were placed there in 1929-30, replacing the original darker red and blue glass, and allowing more light into the sanctuary. Other side windows, with more vivid colors, were placed there in the 1980s, and the chancel windows were designed by William Dodge in 1934. All glass is stylized views of mountain scenery. The ceiling of the sanctuary is a system of exposed heart pine beams and joists of very large timbers, with a pickled finish. Timbers are hand planed, with the marks still visible. Chandeliers are original to the building, but have been turned so the bulbs project light down into the sanctuary, allowing more light. They are very similar to the fixtures used in Memorial Hall in 1947 (#9). The altar is divided from the sanctuary by a triple Tudor arch

National Register of Historic Places Continuation Sheet

Section number	7	Page 13	Asheville School	Buncombe	County.	NO
Section number		rade 15	Hone, TTTC Como		· · · · · · · · · · · · · · · · · · ·	

comprised of one large center arch and two smaller ones supported by octagonal columns. Another triple arch across a narrow hall running north-south echoes this one just behind it before the stairs up to the altar. The balustrade at the altar has a trefoil design carved into it. On either side of this narrow hall are additional single Tudor arches. Floors at the altar are oak. The organ is not the original one; it was placed here in 1984. The balcony has terrazzo steps leading to it, but floors in the balcony seating area are concrete. Pews are the same as below. Wall sconces here are original, and the only original glass in the building is located here.

9. Memorial Hall. Non-contributing building. 1947.

Memorial Hall was built in honor and memory of the students of Asheville School who fought in World War II. Even though it completes the trio of buildings designed by Asheville architect Anthony Lord for the Asheville School campus, it is listed here as a non-contributing building since it misses by one year falling within the period of significance. (See #5 and #17 also) This handsome, architecturally intact, dining hall replaces the original dining hall, ca. 1900, which was intended to be a "temporary" structure. David Fall, headmaster of the school at the time, was responsible for seeing that this building was completed. This Tudor Revival style one and one-half story brick building with a multiple gable slate roof with decorative brackets is located to the east of the three original administration/classroom buildings (#3, #6, and #11), and is sited up on a hill above the grassy quad below. It is oriented in a northeast-southwest direction, almost directly in line with Boyd Chapel (#8). It is a long, linear plan with a large wing projecting to the southeast. A curving brick retaining wall is located in line with the northern elevation of the building. The southeast elevation of Sharp Hall/Tyrer Center (#4) is visible from the plaza of the Hall, and Kehaya House (#7) is visible to the northeast. A wooded area separates it from the Faculty Duplexes (#15 and #16) to the southeast.

The southwest or front elevation of the building faces towards Boyd Chapel and the fields beyond. It is six bays wide. Bay 1, on the northwest corner, consists of a double door with multiple lights which have a beveled molding around the lights. Bay 2 is a large, centrally located multi-light Gothic arch window is in line with the chapel, probably a purposeful orientation of the building by Anthony Lord. There is a rounded brick frame around this arched window. Projecting brick pilasters are located on either side of this central arch. Approximately one foot above the ground is a water table, which extends across all of this elevation. Bay 3 is another set of doors like Bay 1.

National Register of Historic Places Continuation Sheet

Section number _	7	Page.	14	Asheville	School	Buncombe	County	NC
Section number -		i ago .						

Receding back from these three bays is a one story wing which projects to the southeast. Bay 4 of the southeast elevation is the main entrance into the building, and consists of double, multi-light doors as described above, with cast iron handles and decorative escutcheon plates, also designed by Mr. Lord. Bay 5 is a double casement window, with multiple lights which butts up against the doorway. Bay 6 is smaller multi-light casement windows with angled brick sills. The southeast elevation is eight bays wide. The first two bays project out to the southwest of the building, while the third and fourth bays are wings which project out to the southeast. Receding from this are four additional bays along the kitchen portion of the building to the rear. Bays 1 and 2 are divided by projecting brick pilasters. Bay 1 has four multi-light casement windows, and Bay 2 has two multi-light casement windows. All windows here have transom lights above them. Bay 3 has a side gable roof with a diamond pattern of pierced brick in the gable, and dentil blocks at the bottom of the gable at the top of the wall. There are two single multilight casement windows in this bay. Bay 4 recedes slightly from Bay 3. There is a row of five multi-light casement windows here, and a brick chimney which projects above this bay, dividing this bay from the remaining portion of the elevation. The chimney is stepped, with brick pilasters all around it and corbeling at the top. The remaining four bays have a flat roof. Each bay has a double multi-light casement window with the same sloping brick sills as all other windows. The northeast or rear elevation is five bays wide. Bays 2-5 have a flat roof punctuated by raised skylights, original to the building.² Bay 1 has a side gable roof. Bay 1, which projects to the southeast, consists of a multilight doorway, which enters into the private dining room. Bay 2, in the kitchen area of the building, has a small, four-light casement window. Bay 3 has a double casement window. Bay 4 projects out towards the northeast, and forms the loading area at the rear of the kitchen. Brick here is slightly different than the rest of the building since this loading dock was added in the 1960s. Within the recessed area of the loading dock are double doors on the northeast elevation, and single doors to the southeast and northwest. Bay 5 recedes back from Bay 4 and has no windows. The northwest elevation drops down considerably in elevation into the quad area below, and is a full two stories in height. It is eleven bays wide. Bay 1 recedes back to the southeast, and is a solid brick one story wall at the loading dock area. Bays 2-6 are two stories in height. Bay 2 at the first floor level has a small four-light window, and a solid brick wall above. Bay 3 has a double casement window, and Bay 4 is a paneled garage door with transom lights on the first floor. Bay 5 is the same as Bay 3, and Bay 6 has a double casement window on the first floor and a row of four casement windows on the second floor. Bays 7-11 are divided by projecting brick pilasters. Bay 7 at the first floor level has beveled board

National Register of Historic Places Continuation Sheet

Section number	7	Page	15	Asheville	School	Buncombe	County,	NC
----------------	---	------	----	-----------	--------	----------	---------	----

double doors for deliveries. Tall, multi-light transom windows are above this. On the second floor of this bay there is a quadrangle casement window. Bays 8-11 are the same, with quadrangle casement windows on the upper floor, and single, tall sixteen-light casement windows on the lower floor.

The interior of this building continues much of the Tudor Revival style of the exterior, but is also an example of detailing in the Arts & Crafts style. The main entry to the building leads into an entry foyer with a private dining room to the rear, and the main large dining room to the northwest. There is a six-foot paneled wainscot running around all the walls in the foyer, with rough plaster walls and ceiling above this. northeast wall of this room are three alcoves which were built as coat closets. are scored concrete, in a large grid pattern. The southeast wall of the foyer has paneled doors which lead to the restrooms located on either side of the memorial plaque in the center of this wall. This plaque and the light fixture were designed by Anthony Lord.3 A paneled door leads from the foyer to the private dining room at the southeast side of the building. A lower wainscot and chair rail surround this room, with a fireplace located on the southeast wall. Original plans called for a floral wood carving above the fireplace, but apparently this was never built. The remainder of the fireplace, with its molded surround and herringbone pattern brick hearth were built as drawn.⁴ The crown molding in this room is a stylized rope motif as in the Music House (#5), but it has been painted. Wall sconces are original. A door leads from this room to the exterior of the building, and double paneled doors lead from this room into the rear of the main dining room. The main student dining room is reached from the foyer through a wide opening. Horizontal board wainscot runs around the perimeter of this room, with brick walls above. The only exception to this is the northeast wall which has vertical board paneling above the wainscot, and then brick above this. In the center of this wall is another Gothic arch window, smaller than the one at the front of the building, but directly on axis with The ceiling in the main dining room is an exposed truss system, with exposed rafters and acoustical panels between, as in the Music House (#5). A heavy dentil block crown molding is located around most of this room. Floors here are also scored concrete. The iron chandeliers in this room were also designed by Anthony Lord.⁵ The kitchen to the northeast of the main dining room is reached through a set of paneled double doors. The floor in this room is tile, and there are a total of six original skylights to allow light into this space. Walls are plaster. There are two smaller rooms off the kitchen for staff dining and storage.

National Register of Historic Places Continuation Sheet

Section number ___ 7 Page __ 16 Asheville School Buncombe County, NC

10. Rodgers Memorial Athletic Center, Non-contributing building. 1975.

This reinforced concrete structure with flat and shallow gable roofs replaced the original Perkins Gymnasium, built in 1912, and later converted into the Walker Arts Center (See #4 above). It is a low, horizontally oriented building to the southwest of the main campus. Due to its downgrade setting and low profile, it does not obscure the view to the south.

11. Anderson Hall, Contributing building. 1900.

This building is the oldest one on the school campus, and was built as the main academic building. It was designed by John Milton Dyer of Cleveland. It originally was called "The House", since, like Lawrence Hall, it was built as a dormitory, and also housed some classrooms until Mitchell Hall was completed in 1903. The building currently is used as a dormitory, faculty apartments, and an infirmary. Like Lawrence and Mitchell Halls (#3 and #6), it is a long, linear Tudor Revival style building which runs from north to south, with the main entrance facing to the west and a grand, oval green space and circular drive. It is three stories tall, plus a basement, built primarily of brick, with limestone lintels and sills on the first and second floors. The third floor is halftimbering, and the walls of the two-story bay windows on the second and third floors are also half-timbered. Projecting bays on the northwest and southwest ends of the building have a hip roof, while the center portion of the building has a gable roof punctuated by shed roof dormers. It has a front porch on both the northwest and southwest ends of the building. The northwest porch originally wrapped around the side, but was replaced in 1919 with the current stair tower. The porch on the southwest originally was two stories tall. In 1988, a rear entrance was added. All windows, unless noted otherwise, have been retrofitted to the current one-over-one double hung configuration.

The west or front elevation is sixteen bays wide. Bay 1, on the northwest corner, is the stair tower of brick on the basement, first and second floors, with half-timbering on the third. The basement has a transom window, and the first and second levels have a recessed opening with a low rail. Across Bays 2-4 is the attached porch projecting to the west. Details of the porch include square porch posts on paneled bases with molding at the top and bottom, a simple, 2x2 railing, square cut-work in the spandrels between posts, a low hipped roof, and carved roof brackets. The entire porch is raised up on brick piers with lattice between the piers. Behind the porch, Bay 2 on the first floor is a

National Register of Historic Places Continuation Sheet

Section number7 Page17_	Asheville School	Buncombe	County.	NO
-------------------------	------------------	----------	---------	----

doorway with windows on either side and concrete infill around this. The second and third floors have double windows. Bay 3 has double windows on all three levels. Bay 4 is where the original entrance to the building is located. These are double doors which are a single light over a panel, and a two-light transom window above. The second floor has a double window, and the third has two single windows. Above this is a dormer. Bays 5 and 6 are three stories plus a basement. All levels have single windows. Bays 7, 9, 11, and 13 have double windows at the basement and first floors, and a square bay window at the second and third floors. The window in this and all other bays are double, with dormers above. Bays 8, 10, 12, and 14 are the same, with double windows on all levels, but no projecting bay windows. Across Bays 15 and 16 is the porch at the southwest corner of the building, which projects to the west and southwest at an angle to the main block of the building. The details of this porch are the same as on the other end of the building. Behind the porch, Bay 15 at the first floor level is the entrance to the current infirmary. These are double doors consisting of a single light over a panel on each side with a covered transom above. The second floor has a single window, and is half-timbered, the same as the third floor. Bay 16 has two windows which face towards the northwest on the first and second floors, which are single one-over-one. The third floor faces west, with a single window in a half-timbered wall. The southeast elevation of the porch is two bays wide, with a triple window on the first and second floors of Bay 1, and a single window at the third story. Bay 2 is an enclosed area of the original porch. The south elevation is four bays wide. Bay 1 at the first floor continues the attached porch. The second floor is a solid brick wall, and the third floor has a double window in the half-timbered wall. Bay 2 has double windows on all but the third floor. Bay 3 has bricked-in openings for smaller windows at the first and second levels, with a smaller one-over-one window at the third level. Bay 4 recedes back slightly, and has double windows on all levels. The east or rear elevation is a U-shape configuration. It is twenty bays wide. Bays 1 and 2 project out to the east slightly, with single windows on all three levels. The second and third floors still retain original windows of a four-overone double hung style. Bays 3 and 4 face north in the "U". Bay 3 at the basement level has a hip roof covered entry in to the interior stair tower. The door here is five-panel, and the window on the third floor here is also original. Bay 4 at the basement is a single one-over-one window, but original four-over-one windows are intact on all other floors. Bay 5 again faces to the east in the U-shape, consisting of a small door at the basement, and single windows on all other levels. Bay 6 has single windows on all three levels. Bays 7, 9, 11, and 13 all have dormers above them. Bays 7, 11, and 13 at the basement and first floors have double windows, with projecting two-story bays at the second and

National Register of Historic Places Continuation Sheet

Section number 7 Page 18 Asheville School Buncombe County	Section number	7 Pag	ne 18	Asheville	School	Buncombe	County.	N
---	----------------	-------	-------	-----------	--------	----------	---------	---

third floors, also with double windows. Bay 9 is almost the same, but at the first floor has an added entry stoop, from 1988, with double doors replacing original windows. Bays 8, 10, and 12 have double windows. Bays 14 and 15 at the basement level have three single windows. Bay 16 at the basement has a single window on either side of a double window. The first floor has half-timbering at the bay window, with a quadrangle window, all original. The second floor has a single window on either side of a double, with one of the windows in the double bricked in. The third floor is the same. Bays 17-19 face south in the "U". All bays are the same, with three-light transom windows at the basement level, metal frame three-light transom windows at the first floor, and single windows on the second and third floors. Bay 20 projects out slightly to the east, with a small bricked-in window at the basement, and small four-light transom windows, painted over, at all other levels. The north elevation is seven bays wide. Bays 1 and 2 are the same, with three-light original transom windows at the basement, and in-filled glass block at the other levels. Bays 3 and 4 project to the north as the exterior stair tower. Bay 3 at the basement is solid brick, with original six-light transom windows on other floors. Bay 4 at the basement has a doorway into the stair tower, with openings on all other floors as well. Bays 5-7 recede back to the south. Bay 5 has a single window at the first floor, with double at the second and third. Bay 6 has double windows, and Bay 7 is the same as Bay 5. There is a brick chimney on this elevation. Steps up to the side of the front porch are immediately adjacent to Bay 7.

12. Water tower, Contributing structure. ca. 1925.

This steel tower, located to the northeast of Anderson Hall, is typical in its design with a cylindrical shape topped by a conical cap. It is currently painted black, with the only changes being the removal of a ladder to eliminate access to the top by students. Four angled legs set on pedestals form the structure's anchoring system. The tower is still in use for emergency water supplies.

13. Headmaster's Cottage. Contributing building. 1912, 1919.

The Lawrence family of Cleveland also built this house in 1912 as a place where they could stay when they visited the campus. John Milton Dyer may have designed this building, the sixth structure to be completed on the school campus. (Anderson Hall, the first dining hall, Mitchell Hall, Lawrence Hall, and Perkins Gymnasium were the first five). When Charles Mitchell and his wife moved into the building in 1913 it became known as "The Headmaster's Cottage". It was enlarged in 1919 to accommodate

National Register of Historic Places Continuation Sheet

Section number	7	Page .	19	Asheville	School	Buncombe	County.	NO
----------------	---	--------	----	-----------	--------	----------	---------	----

Newton Anderson and his family, as well as guests on the campus. It was renamed "Fall House" in 1981 in honor of former headmaster David R. Fall. Like so many of the earliest buildings on the campus, this building, too, faces the southwest. The original 1912 section is located on the northwest side of the building, with the 1919 addition to the southeast. This one-story building is primarily a Tudor Revival style in much of its detailing, with many Craftsman elements. The side gable roof is the original terra cotta tile, punctuated by shed roof dormers. Walls are half-timbered. There are two brick chimneys. Some of the original casement windows were replaced in the 1980s with oneover-one double hungs, and a portion of the porch on the southeast elevation was enclosed in the 1920s, but other than these minor changes, the building retains a high degree of integrity. The southwest or front elevation of the house consists of six bays, with an attached porch at the northwest and southeast corners of the building. Beginning at the northwest corner of the building, at the original 1912 section, Bay 1 is a solid expanse of wall. Bay 2 is the original front door, a diamond-pane over panel design, approximately four feet wide. Bay three consists of a triple window. Projecting out in front of these three bays is the attached front porch with a half-gable roof and exposed rafter ends. On the northwest side of the building there is a ramp up to the porch. Porch posts are stained dark with brackets. The balustrade is a 1 x 1 rail, with square posts. The porch ceiling is beaded board. The 1919 addition begins at the end of Bay 3, where the newer concrete patio surrounded by a low brick wall continues around to the current front entrance to the house. Originally, this brick wall had a wooden railing on top of it. There are concrete steps with brick cheek walls with concrete coping which lead to the front door. Bays 4-6 all recede back to the northeast from the original section. Bay 4 is an original diamond-pane small double casement window, with a projecting shed roof and exposed rafter ends. Bay 5 is the current front door, with a shed roof covering projecting out to the southwest. The roof is supported by massive curved brackets, and exposed rafter ends. The door is wide like on the original section, and is multi-light diamond pane. Bay 6 consists of the original picture window with diamond-pane square casement windows above. A dormer is located above this bay. The second attached porch is located adjacent to this bay, receding back slightly to the northeast. Single light French doors open onto the porch here. Heavy square posts and brackets support this half-gable roof. The balustrade here is the same as on the original porch. The southeast elevation is four bays wide, including one bay which recedes back to the northwest on the original section, and three bays on the 1919 addition. The porch at the southeast corner extends across Bays 2-4, with the gable end of the house visible above. Bay 1, on the original section, has the attached porch extending out to the

National Register of Historic Places Continuation Sheet

Section number 7 Page 20 Asheville School Buncombe County,	Section number	7	Page	20	Asheville	School	Buncombe	County	NO
--	----------------	---	------	----	-----------	--------	----------	--------	----

southwest, with half-timbering visible in the half-gable. Next to this is a double window. Bay 2, at the 1919 section, consists of a diamond-pane over panel door onto the porch. Bay 3 projects out slightly, and retains the original single diamond pane over one window adjoining a diamond pane over three window. Bay 4 consists of a quadruple one-over-one window in the gable end above the porch, slightly offset between Bays 3 and 4. The porch at the southeast corner of the building has been partially enclosed, with two triple windows added. The northeast elevation is one-story plus basement, as the topography drops slightly downhill at the rear of the building. It is eight bays wide. Bay continues the enclosed portion of the porch area, with two single windows. Bay 2 has a double window, with a double window at the basement level. Bay 3 at the basement is a single window, and a shed roof dormer above with three single pane casement windows. Bay 4 has a smaller single window at the basement and first floor. Bay 5 recedes back to the southwest, and has a door to the basement, with no windows above. Bays 6-8 form the rear elevation of the original cottage, and recede further to the southwest. a double window, and Bays 7 and 8 have single windows. The northwest elevation is seven bays wide. Bays 1-4 are in the 1919 addition, and Bays 5-7 are in the original section. Bay 1, receding back to the southeast, is one and one-half stories tall, with a single window. Bay 2 on the lower level has a single pane window, and a single oneover-one on the upper level. Bay 3 projects forward to the northwest, and consists of a single pane window on the lower level, and a single window, slightly offset from the one below, on the upper level. Bay 4 at the lower level has a square transom window, and an offset single pane window on the upper floor. In the original section, Bay 5 had a double window, Bay 6 has a single window, and Bay 7 has a double window.

The **interior** of this building continues much of the Tudor Revival style of the outside, but is also an example of some Craftsman detailing. The original section of the building consists of two bedrooms and two additional rooms--a living room and a sitting room or study. A hallway divides the original cottage from the 1919 addition, with stairs to the second floor located in this hallway. A kitchen is located at the end of this central hall. A living room, and two dining rooms are located downstairs, and there are two bedrooms upstairs. The living room of the original cottage, located just inside the front door, has a simple Craftsman brick fireplace, with heavy brackets supporting a plain oak mantel shelf, and a boxed beam ceiling, now painted. Much of the cabinetry in this room is built-in, original to the room. Floors are heart pine, and are wider boards than in the 1919 section. When the 1919 section was added, the sitting room located to the northeast of the living room was enlarged slightly. Bedrooms in the original section are simple in

National Register of Historic Places Continuation Sheet

Section number 7 Page 21 Asheville School Buncombe Count	ty,	County	Buncombe	School	Asheville	21	Page	7	Section number
--	-----	--------	----------	--------	-----------	----	------	---	----------------

detail, with a bath between them. There is an additional bath located in the hallway from the sitting room to the bedrooms. Doors are single panel, many with their original glass knobs. The floors in the 1919 section are also heart pine, but narrower boards. The balustrade of the staircase is simple and Craftsman-like in its detail. The living room, located to the southeast of the front door and hallway, has a boxed beam ceiling, built-in window seats, built-in bookshelves to the northeast of the mantel, and a mantel which is almost identical to the original 1912 one. The kitchen and much of the upstairs was remodeled in 1993, converting the original three bedrooms into two.

14. Carriage House, Contributing building. ca. 1912-1919, 1927.

Arney Anderson, daughter of Newton Anderson, recalls that when she and her family lived in the Headmaster's Cottage, this building was in use as a garage. When Howard Bement became the fourth headmaster of the school in 1926, he converted this into faculty housing for David Fall and his wife. Fall later became headmaster of the school. It was used as a garage by the Anderson family in the 'teens, and remained as a faculty residence until 1990. The building is now vacant. This small, one and one-half story building is a combination of the Tudor Revival and Shingle styles, with half-timbering on the first floor and shingles above. Oriented to the south, it has a side gable roof, now covered in asphalt shingles, but originally tile like the Headmaster's Cottage. Rafter ends and knee braces support the wide overhanging eaves. Windows are a mixture of styles, some placed there in 1927 when the carriage house was converted to a residence.

The south or front elevation is four bays wide. Bay 1, at the westernmost corner, has six-over-one windows on both levels. There is a shallow mansard style roof dormer above the second floor window. Bay 2 has the front door on the first level, which is a replacement of the original. There is a dormer above this bay as well. Bay 3 has a diamond pane over two-light window on the first floor. The front, exterior chimney with a single shoulder is located to the east of this bay. Bay 4 is the same as Bay 1. The east elevation is one bay wide, with a triple diamond-pane-over-one casement window on the first floor, where the original carriage/garage doors were located, and a double six-over-one window above. The north or rear elevation is also four bays wide. Bay 1 on the lower level has a six-over-one window, and the same type of window in the dormer above. Bay 2 projects slightly to the north, with a three-light transom window and a six-over-one window on the first floor, and a six-over-one window in the dormer above. Bay 3 is all shingles, with a six-over-one window in the lower level only. Bay 4 has a

National Register of Historic Places Continuation Sheet

Section number 7 Page 22 Asheville School Buncombe County.	Section number	7	Page	22	Asheville	School	Buncombe	County.	N
--	----------------	---	------	----	-----------	--------	----------	---------	---

six-over-one window on the first level, and a dormer above. The west elevation is one bay wide, consisting of all shingle siding, and double six-over-one windows on both levels.

15. Faculty Duplex 1. Contributing building. 1928.

This building, along with the adjacent faculty duplex, Boyd Chapel, and the renovation of the carriage house all were completed during the time Howard Bement was headmaster of the school. This two-story, vernacular interpretation of the Tudor Revival style building is oriented towards the southeast on what is known as "Faculty Row". It sits up on a hill above this entrance road, and is framed by large hemlock trees. It has a hip roof, with cut rough-face granite with beaded mortar joints on the first floor and halftimbering on the second. Windows, unless noted otherwise, are six-over-one double hung. The southeast or front elevation is seven bays wide. Bay 1, at the southwestern corner, on the first floor is a screened arch into the recessed side porch. Bays 2 and 3 have single windows on both levels. Bay 4 is the front doorway, a nine-light over panel door with sidelights and a fanlight above. Granite steps with granite block cheek walls lead to the door. The second floor of this bay is a double window. Bays 5-7 mirror the other side of the doorway. The southwest elevation is five bays wide, with a dormer above. There is a quadrangle window in the dormer. Bays 1 and 2 are a one-story addition which projects to the northwest, built in the 1950s. Bay 1 is a six-light over panel door, and Bay 2 is aluminum frame transom style windows. The remaining three bays are screened arches into the recessed porch. The northwest elevation is six bays wide. Bay 1 is an arched opening into the recessed porch her, with a door onto the porch. Bay 2 on the first floor is a single window, and a double on the second. Bays 3 and 4 form the rear of the 1950s addition, which has a shallow hip roof, stucco walls, and aluminum frame windows. Bays 5 and 6 are mirror images of the other side of the addition. The northeast elevation is the same as the southwest.

16. Faculty Duplex 2. Contributing building. 1928.

Completed during the Bement years at the school, this building helped to fill a void on the campus of providing quality housing for faculty members. It is currently undergoing extensive interior renovation, still to be kept in use as faculty housing. The two-story brick building is a vernacular style, with a low hip roof, six-over-six double hung windows, central chimney, and a ca. 1970s two-story addition on the southwest side.

National Register of Historic Places Continuation Sheet

Section num	ber 7	Page23	Asheville	School	Buncombe	County	NC
occion num	DC1	i age				4	

Like the duplex next door, it is oriented to the southeast, and sits on the hill above "Faculty Row".

The southeast or front elevation is five bays wide. All of Bay 1, on the southwestern corner, recedes to the northwest, comprising the front of the 1970s addition. addition has half-timbered walls, with double six-over-six windows, and a second story which cantilevers out over the first floor approximately two feet, also with double windows. Bay 2 is a square arch opening with a hip roof, projecting out to the southeast. A row of soldier course brick is set on top of the opening. The second floor has a single window. The floor into this recessed porch/entry area is tile, and the ceiling is stucco. Bay 3 has a triple window on the first floor, and a single and a double window on the second. Bay 4 is the same on the first floor, with second floor windows reversed from the configuration of Bay 3. Bay 5 is the same as Bay 2. The southwest elevation is four bays wide. Bay 1 recedes way back to the northeast, forming the side elevation to the wing of the building which projects to the northwest. It is solid brick on the first floor, with a single window on the second. Bay 2 is stucco on the first floor, and half-timber above, forming the southeast elevation of the addition. Bay 4 is a square arch entry to the porch. The northwest or rear elevation is five bays wide. Bay 1 projects way out to the northwest, and has a clipped gable roof. The first floor has a multi-light over panel door and a triple window. The second floor has a single window in the center of the wall. Bays 2 and 3 recede back to the southeast. They are the same, with double windows on the first and second floors. Bay 4 has a single window on both floors, and Bay 5 is solid stucco on the first, with a single window on the second. The northeast elevation is five bays wide. Bay 1 forms the square opening to the side entry porch. Bay 2 on the first floor has a nine-light over 1 door with glass louver windows on either side. Bays 3-5 have singe windows on both floors.

17. Bement House. Contributing building. 1937.

The Howard Bement Guest House, built as a memorial to Howard Bement, was designed by Anthony Lord, and was completed the same year as the Crawford Music House (#5). It was built with funds from a drive headed by Howard Bement's friend, Philip Clarke of Chicago. It is in keeping with the rest of the campus in its Tudor Revival style on the exterior, but breaks somewhat from this on the inside, and is much more Classic Revival in its detailing. Located at the southeast edge of the main campus, the building, like so many of the others on the campus, is oriented towards the southwestern views across the

National Register of Historic Places Continuation Sheet

Section number _	7	Page	24	Asheville	School	Buncombe	County.	NC
------------------	---	------	----	-----------	--------	----------	---------	----

tields towards Mt. Pisgah. A semi-circular drive leads to the rear entrance of the house, while the front faces the southwest. The brick building is two stories tall, with a habitable attic space, multi-light casement windows, a side gable roof with hip roof dormers, a one-story porch which projects to the southeast, and a one-story addition adjacent to the porch, also projecting to the southeast.

The southwest or front elevation has a row of soldier course brick between the first and second floors. It is four bays wide, plus the porch. Bay 1, at the northwestern corner, on the first floor, is a bay window with a single fixed pane in the center and multi-light casement windows on the sides. A half-hip copper roof covers this bay. On the second floor, offset from this bay window, is a triple casement window, and a dormer above. Bay 2 has a double casement on the first floor, and a triple on the second. Between Bay 2 and 3 is another dormer. Bay 3 has the rear door on the first floor, a multi-light design, and two single casement windows on the second. Bay 4 on the lower level has a double casement in the middle of two single casement windows, with transom lights above, and a triple casement on the second floor. A third dormer window is located above this bay. The porch projecting to the southeast has heavy, dark-stained square posts, and is set on brick piers. It has a side gable roof, and steps with brick cheek walls leading to the porch from the ground level. The steps lead first to a brick patio which extends from the front door to the porch. The southeast elevation three bays wide. Projecting out in front of Bays 1 and 2 is the porch, with lapped siding in the gable end, and a balustrade which has beveled balusters with flat banisters and mid-rail. Heavy posts and brackets support the roof structure, which is exposed. and the floor is herringbone brick. Bay 1, on the first floor, has French doors opening onto the porch. There is a double casement window in the second floor. Bay 2 is two stories plus a basement in height. There is a multi-light door at the basement level, a smaller double casement window on the first floor, and a single casement on the second. In the gable above, at the attic level, is a double casement window. Bay 3 at the basement level is a smaller double casement window, with a single casement on the first, and a double casement on the second floor. Between Bays 2 and 3, at the gable level, is a single casement window. The northeast elevation of the porch is raised on brick arches, with a wall of lapped siding extending approximately two-thirds of the way to the roof. Projecting to the southeast is the addition made to the house ca. 1964. The southwest elevation of this addition is one and one-half stories. The southeast elevation of the addition has a door into a basement at the lowest level, and is one bay wide with a single window set into the lapped, dark brown wood siding. The northeast or rear elevation

National Register of Historic Places Continuation Sheet

Section number 7 Page 25 Asheville School Buncombe Co	ounty.	NC
---	--------	----

of the house is six bays total, with five bays wide in the original section, plus the addition to the southeast which is an additional one bay in width. The addition is separated from the main house by a one-story passageway. Bay 1, the addition, is one story in height, with dark brown lapped wooden siding and a side gable roof, and six-over-six windows. Bays 2 and 3 project forward to the northeast, and have a front gable roof. Bay 2, the first bay of the original section, has double casement windows on both levels, and a soldier course of brick as lintels. There is a large, exterior rear brick chimney between bays 2 and 3. Bay 2 is the rear door, with "Howard Bernent Guest House" carved into the frieze above it. It is a multi-light door with sidelights on the southeast side. On the second floor of this bay there is a single casement window. Bay 4 on the lower level has a smaller double casement window, and a double casement on the second. There is a dormer above this bay. Bay 5 has a single casement window on the upper floor. Bay 6 had triple windows on the upper and lower levels, and a dormer above. The northwest elevation is three bays wide, with Bay 1 receding to the southeast, and having halftimbering in the gable end. On the first and second floors are double casement windows. All of Bays 2 and 3 are brick, and they are slightly lower in height than Bay 1 behind them. There is an exterior end brick chimney in the center of these two bays. Bay 2 has a double casement window on the second floor, and Bay 3 has double casements on the upper and lower floors.

18. Stable. Non-contributing structure. 1995.

Located southeast of the main building complex, this simple, one-story, gable roof wooden horse barn was completed by the school in the summer of 1995 for use by its students. Originally, there was a barn and stable located further down this same road to the southeast of the campus.

19. Camp Hollymont Stable, Non-contributing structure. ca. 1984.

Also a simple gable roof, one-story wooden structure, this building was constructed for the use of Camp Hollymont, a girls' camp which utilizes the Asheville School campus in the summer months.

20. Boathouse. Non-contributing structure. 1960.

This utilitarian, gable roof structure is built of concrete block, and replaces the original boathouse for the lake. It was built by crew alumni as a tribute to A.A. Coffey, the crew coach for Asheville School from 1908-1946. It is currently used for storage.

ame of Property

ane of Property	County and State
Statement of Significance	
pplicable National Register Criteria flark "x" in one or more boxes for the criteria qualifying the property r National Register listing.)	Areas of Significance (Enter categories from instructions) Architecture
A Property is associated with events that have made	Landscape Architecture
a significant contribution to the broad patterns of our history.	Education
B Property is associated with the lives of persons significant in our past.	44
C Property embodies the distinctive characteristics of a type, period, or method of construction or represents the work of a master, or possesses high artistic values, or represents a significant and	Desired of Cignificance
distinguishable entity whose components lack individual distinction.	Period of Significance 1900-1946
D Property has yielded, or is likely to yield, information important in prehistory or history.	
Criteria Considerations Mark "x" in all the boxes that apply.)	Significant Dates 1900
Property is:	
☐ A owned by a religious institution or used for religious purposes.	O:
☐ B removed from its original location.	Significant Person (Complete if Criterion B is marked above)
C a birthplace or grave.	N/A
D a cemetery.	Cultural Affiliation N/A
☐ E a reconstructed building, object, or structure.	
F a commemorative property.	
☐ G less than 50 years of age or achieved significance	Architect/Builder
within the past 50 years.	Dyer, John Milton-Architect Lord, Anthony - Architect
Narrative Statement of Significance Explain the significance of the property on one or more continuation sheets.)	(see continuation sheet)
9. Major Bibliographical References	
Bibilography	
Cite the books, articles, and other sources used in preparing this form on one	
Previous documentation on file (NPS):	Primary location of additional data:
☐ preliminary determination of individual listing (36 CFR 67) has been requested	State Historic Preservation Office Other State agency
previously listed in the National Register	☐ Federal agency
previously determined eligible by the National	☐ Local government
Register	☐ University
 ☐ designated a National Historic Landmark ☐ recorded by Historic American Buildings Survey 	Name of repository: Archives, Asheville School
recorded by Historic American Engineering	

National Register of Historic Places Continuation Sheet

Section number8 Page _1 Ash	eville School Buncombe County, No
-----------------------------	-----------------------------------

Architect/Builder

Hibben, Thomas - Architect Dodge, William - Craftsman Arthur, Frank - Craftsman

Beadle, Chauncey - Landscape Architect

Arthur, George - Craftsman

National Register of Historic Places Continuation Sheet

Section number ___8 Page ___2

Asheville School

Buncombe County, N

Summary

Asheville School was begun in 1900, and appears to be the only boarding school institution of this type in the state of North Carolina founded upon the educational philosophy of educating both the mind and body of the young man. Founded by Newton Anderson and Charles Mitchell, the Asheville School continued the same standards of excellence both of these men were familiar with at the University School in Cleveland, Ohio, in offering classes in both the Classics and in the Manual Training or Vocational Arts. The purpose of the Asheville School was to educate the "whole young man" in the classics, the manual arts, and the physical and spiritual growth of each individual. In order to achieve these goals, the school's founders looked specifically for a site which would have within its boundaries not only land for building the necessary educational and residential facilities, but also be away from the distractions of a city and have a large enough land area for the athletic fields needed to nurture the physical growth and development of the students. A site which met these requirements was found, and a lake was soon developed for various athletic endeavors. Approximately 276 of the original 379 acres is still associated with the property, including the original lakebed. founders originally hired John Milton Dyer of Ohio, a locally and nationally prominent architect from Cleveland to design the first of the campus buildings. Dyer began this trend of top quality architectural design in his rendition of Anderson Hall, in a Tudor Revival style. In keeping with the philosophies of excellence in education and the architectural design to go with it, the school continued through the years to hire architects and landscape designers of local and national prominence. These included Thomas Hibben of Indianapolis, Indiana, who designed the Art Deco style Boyd Chapel, Asheville architect Anthony Lord, who designed the Bement Guest House, the Crawford Music House, and Memorial Hall, all in a Tudor Revival style with Arts & Crafts detailing, and landscape gardener Chauncey Beadle, of the Biltmore Estate, who donated his services to the school in 1934. Beadle developed plans for a more grand, curvilinear approach road to the main campus, lined with native plant material, much of which is In addition, many renowned local craftsmen worked on the construction and architectural detailing of these buildings, including Frank and George Arthur, who carved much of the woodworking in the Crawford Music House and Boyd Chapel, and William Dodge, architect and craftsman, who designed some of the stained glass windows in Boyd Chapel. All of these artisans were associated with the Artisan's Shop in Asheville. This property is eligible under National Register Criteria A and C, and is significant in the areas of architecture, landscape architecture, and education.

National Register of Historic Places Continuation Sheet

Section number 8 Page 3

Asheville School

Buncombe County, NC

Historic Background

The Asheville School was founded in 1900 by two Ohio men, Newton Mitchell Anderson and Charles Andrews Mitchell. Anderson had also founded the University School in Cleveland, in 1890, and had asked Mitchell to join him there as Assistant Headmaster. Previous to this, Anderson had founded a manual training and technical school in 1885, the first of its kind in the country. The University School was also the first "country day" school, although that term was not used until several years later.6 Anderson, a member of the first graduating class of Ohio State University who had done graduate work in physics at M.I.T., had long tried to get recognition of his theory that science, together with its practical application in manual training, should be an important part of every boy's education. He introduced manual training, the forerunner of vocational arts, into the public school system in Cleveland, the University School, and later The Asheville School. Anderson had been strongly influenced by Dr. T. C. Mendenhall, president of Worcester Polytechnic Institute. Dr. Mendenhall's ideas were themselves derived from Herbert Spencer.⁷

The University School was flourishing in 1900, but the founders wanted an all-boarding school, far from the distractions of a large city. They decided to found another school, in a southern location. The founders sought a warmer climate, a location that had a stream running through it, and plenty of acreage for playing fields. It also had to be near a railroad. The first catalog of the school stated: "The school should be situated in the most healthful region east of the Mississippi River, in a climate giving the largest opportunities for outdoor life."8

In 1899, Anderson set out by train, heading for Virginia to search for suitable property when he met J. H. Cutler, a representative of the General Electric railways, who had just taken over operation of Asheville's electric railways. He related glowing accounts about Asheville. Anderson decided to see for himself and was impressed with the beauty and the climate of the area. He and Mitchell immediately set about looking for a suitable site for the school. The founders purchased from M. J. Tennent 87.25 acres of farm land six miles west of Asheville in Sulphur Springs. The land had the Ragsdale Creek flowing through it and bordered the Murphy Branch of Southern Railway. 9 By the end of 1900, Mitchell and Anderson had purchased approximately 310 more acres, making the original acreage of the school close to 400 acres. 10 Upon founding of the school, Ragsdale Creek was dammed to provide for a crew team and other recreational activities. A wooden dam, constructed in 1901 gave way to an earthworks dam in 1904. In 1906, the Faragher Company of Cleveland began construction of a concrete dam, which lasted

NC

United States Department of the Interior National Park Service

National Register of Historic Places Continuation Sheet

Section number Page	Section number 8 Page 4 Asheville Scho	Buncombe County.
---------------------	--	------------------

until 1960 when it gave way and flooded the valley. Burnham S. Colburn of Asheville built the last dam in 1960-61.¹¹ By 1924, the school had acquired additional land to the southeast, including what would soon be developed into the Malvern Hills property, which Anderson hoped to develop with fine homes similar to those in Biltmore Forest. Roads and lots were laid out for this subdivision, and a nine-hole golf course with a club house was built by Anderson as part of the development of the property, but full development of Malvern Hills did not happen until the 1950s and 1960s.¹²

At Asheville School, Anderson was in charge of the sciences, manual training, and the physical plant, while Mitchell, a Harvard graduate in the classics, oversaw the other academic subjects as well as serving as the school's first headmaster along with Newton Anderson. George Jackson taught mathematics and was in charge of athletics. In 1901, the founders were joined by Henry Beardslee, a noted botanist, who was left behind for a year at the University School to ensure a smooth transition for the new headmaster. Beardslee was given the title of Senior Master, a title carried today by that teacher who has the longest tenure with the school.

Once the initial land was purchased, Anderson and Mitchell called in John Milton Dyer, an architect from Cleveland. Dyer had taught mechanical drawing and mathematics at the University School from 1892-94. He left for Europe where he graduated with a degree in architecture from the Ecole des Beaux Arts in Paris. Upon returning to the United States, he opened up an architectural firm in Cleveland in 1900. Among other buildings he designed in the Cleveland area was the Cleveland City Hall, dating from 1916. The plans for Anderson Hall, known then simply as "The House", were completed by Mr. Dyer in 1900. Mrs. Newton Mitchell's brother, J. Wentworth Smith, also of Cleveland, was the contractor. The building, with five floors including an attic and a basement, contained alcoves for younger boys, rooms for older boys and teachers, modest apartments for the headmasters, classrooms and an infirmary. A central oak stairway was located in a large common room, known as "The Hall". This stairway was removed in 1919 and replaced by a fireproof stairwell on the north side of the building. A simple "temporary" structure called the dining hall was built from the scaffolding of "The House". (It lasted for forty-seven years).

Fifty-three students from grades five through twelve enrolled in 1900, the first year the school was in operation. The curriculum for the first four grades, called "forms" according to the British system, were English, Arithmetic, Geography, History, and Latin, with Drawing, Modeling, or Woodcarving being offered at various levels for the

National Register of Historic Places Continuation Sheet

Section number _	8	Page	5	Asheville
Section number _		1 aye		

Buncombe County, NC

manual training classes. While the University School had a much more extensive manual training program, this was unique to the Asheville area, and certainly a program which attracted some of the early students. The last four forms consisted of two courses of study, the classical and the scientific. The classical course prepared boys to enter any college or university, and the scientific course prepared boys for technical schools, and gave a thorough English education to those who would go immediately into business. ¹⁴ The study of English, mathematics, history, science, and manual training was required of all students. Instruction in instrumental music was also provided. This core curriculum, the basis of a liberal arts education, is still offered at Asheville School. However, manual training was dropped in the early 1950s. The fifth and sixth grades were dropped in the early years, the seventh and eighth grades in 1964.

School

In 1903, the second building, known simply as "The School", (now Mitchell Hall) was built adjacent to "The House". It is likely this building was also designed by J. M. Dyer. It contained all of the classrooms and laboratories, administrative offices, a large study hall, and a theater. It, too, had a large central oak stairway, which was replaced in 1968 by two fireproof stairwells on the north and south ends of the building. In 1907, the M. J. Lawrence family erected a second dormitory in memory of their son Millard Percy, who was accidentally killed in a hunting accident. (Dyer may also have designed this building). Lawrence Hall, also known as "Senior House", housed the upper forms. With the addition of this new dormitory, "The House" then came to be known as "Junior House" because the younger boys lived there. Then, in 1912, a new gymnasium replaced a wooden structure used for calisthenics during inclement weather. Named for the family of George Perkins Raymond, the gym, which was state-of-the-art for its time, contained a three-lane swimming pool, basketball court, apparatus room, locker rooms and showers.

Also in 1912, the Lawrence family built the first section of "The Headmaster's Cottage", a home for Mr. and Mrs. Mitchell, and a place for the Lawrence family to stay when they visited the campus. ¹⁶ This building, too, may have been designed by Mr. Dyer. Declining health forced the retirement of Mr. Mitchell in 1919, at which time the large living room and second story bedrooms were added. Mr. and Mrs. Anderson and their only child, Arney, (Mrs. Arney Anderson Henke) moved in. The "Carriage House" in back of this building was built sometime between 1912 and 1919. ¹⁷ In 1927, it was completely renovated as a faculty residence and was used as such until 1990.

NC

United States Department of the Interior National Park Service

National Register of Historic Places Continuation Sheet

Section number8 Page6	Asheville Sch	hool Buncombe	County
-----------------------	---------------	---------------	--------

Mr. Mitchell died in 1921, and Anderson bought out his share of the still for-profit institution. In 1924, Anderson turned over the headmastership to Mr. George Jackson, while he took the title of Director. Anderson wanted to concentrate on developing his Malvern Hills property to generate more funds for the school. It has always been his hope to turn the school over to a board of trustees made up of alumni and, thus, become a non-profit entity. But in 1926, Jackson died suddenly, and the Asheville real estate market was showing signs of collapsing. Anderson was forced to sell the school to Pittsburgh industrialist Walter P. Fraser. Fraser hired Howard Bement, chair of the English department of the Hill School in Pottsdam, Pennsylvania, to run the school. Bement was the fourth headmaster and the first from outside the ranks of the founding fathers. Bement rejuvenated the school; one of his first projects was to provide the first off-dormitory residences for faculty. The stone Faculty Duplex was built in 1928-29 from plans described by Mr. Fraser. The second faculty duplex was also completed in 1928, along with the conversion of the carriage house into a residence.

In November 1928, the William Spencer Boyd Memorial Chapel was completed. A gift of Mary Boyd of Indianapolis in memory of her son, the chapel was designed by Thomas Hibben of Indiana and New York. It was constructed of Salisbury, North Carolina granite and Louisiana pine. The pews, altar, pulpit, and ministers' chairs were hand-crafted by George Arthur, who taught manual training, and Robert Valier, partners in the Artisans' Shop in Biltmore Forest. In 1934, noted local architect and silversmith William Dodge designed and executed the stained glass chancel windows and the altar brassworks.

It soon became apparent to Dr. Bement that Mr. Fraser was not going to carry on the old traditions of the school, preferring to rename it The Asheville School for Training in Christian Leadership and intending it to be a vehicle for his own particular philosophy. In 1930, with the help of his good friend, Philip R. Clarke, president of the Chicago Bank and Trust, Bement was able to float bonds to the alumni to buy back the school from Fraser. Since 1930, the Asheville School has operated as a non-profit institution, fulfilling Anderson's dream. The school continued to have some financial difficulties in the 1930s and 1940s, however, and from 1933-1946 the school was placed in a Deed of Trust with the City National Bank & Trust in Chicago.

Bement died in 1936, while still in office as headmaster, and was succeeded by David R. Fall, his former pupil at the Hill School, who had come to Asheville to teach in 1928.²⁰ Two buildings were dedicated in 1937 in memory of Howard Bement, the Howard

National Register of Historic Places Continuation Sheet

		_		-
Contina	number	8	Page	7
section	number		raye_	

Asheville School

Buncombe County, NC

Bement Guest House and the Crawford Music House. Both were designed by Asheville architect Anthony Lord. George Arthur's son, Frank, co-owner of the Artisans' Workshop, carved the frieze over the fireplace and hand-crafted a large music cabinet in the music house. The Music House was the gift of John M. Crawford of Parkersburg, West Virginia.²¹ It was his intention that it be called the Bement Music House, but the Trustees, in an effort to avoid confusion, did not want two buildings bearing Bement's name, and so named it for the benefactor.

Much of the beauty of the campus is the result of landscaping donated by Chauncey D. Beadle, landscape architect in residence at the Biltmore Estate until 1950s, and trained by Frederick Law Olmsted, designer of the Estate. In 1934, he had enrolled his three stepsons, the Rudolf boys, and was so impressed with the school that he offered his landscaping design and plant materials to the school free of charge. His design included enlarging and relocating the school entrance, and landscaping for the Bement House and the Music House. Much of this design, except for the evergreen trees lining the entrance road into the campus, has been lost to damage or weather over the years.

In 1947, Anthony Lord designed his third building on the campus. Memorial Hall, which honored those Asheville School boys who lost their lives in World War II, replaced the "temporary" dining hall built in 1900. Lord designed the chandeliers in the room, and Charles Rubsamen, master carpenter living on campus, designed and built two cabinets, four large oak tables, and several oak waiters' tables.

The last building to be supervised by headmaster Fall before his retirement in 1964 was the Philip R. Clarke House, which provides five faculty apartments attached to Lawrence Hall. In 1964, John L. Tyrer, an English teacher at the Hill School, became the sixth headmaster. During his 28-year tenure, the school concentrated on offering a four-year college preparatory curriculum. The Tyrer years saw the building of the Rodgers Memorial Athletic Center, made possible through the beneficence of former Texaco president W. Starling Rodgers '04. Replacing the 1912 gym, the new complex has a six-lane Olympic-sized pool, three full-sized basketball/volleyball courts, a weight room, and team rooms. In 1982, one portion of the old Perkins Gym was converted into the Walker Arts Center, which houses a 380-seat theater, an art department, and music rooms. Under Tyrer's guidance, the first African-American students were enrolled in 1968, and in 1972, girls were offered admission as day students. In 1986, six girls were offered housing on campus, and by 1990, the first girls' dormitory, Kehaya House, was

National Register of Historic Places Continuation Sheet

Section number 8 Page 8 Asheville School Buncomb	be County, 1	INC
--	--------------	-----

dedicated. In 1984, also during Tyrer's time at the school, state officials found fault in the lake's concrete spillway. The school was told to repair the dam or breach the lake. Years before, the state had built a road over the dam and had assisted the school in the maintenance of the dam. They refused to honor this earlier agreement, and the school could not afford the cost of a new dam, which was estimated at high as \$3.7 million. In 1987, Lake Ashnoca was breached and the dam removed.²²

Tyrer retired in 1992 and was replaced by William S. Peebles IV. Now in his fourth year as head of the school, Peebles managed the construction of the Sharp Dining Hall/Tyrer Student Center/Crawford Art Gallery, a complex built on the footprint of the old Perkins Gymnasium of 1912.

Being founded by two men from the mid-west, it was natural that in the early years the Asheville School would attract most of its students from the Ohio, Illinois, Michigan, and Indiana areas. They all "prepped" for the Ivy League schools and were accepted almost without question, into Yale, Harvard, Princeton, Cornell, and similar colleges and universities. It was not until the 1950s that more boys from the South began to enroll. Currently, most of the students come from the Southeast, but twenty states are represented, with fourteen foreign countries, completing the diverse enrollment. The academic programs offered at Asheville School has drawn students from across the nation since its founding, and continues this tradition of excellence today.

Asheville School has, through the years, graduated many illustrious alumni. Over three thousand alumni are scattered throughout the country, bringing recognition to their school as well as to Asheville and North Carolina. Some well-known names include James Grove Seely '26, grandson of E.W. Grove; Ashevillians Frank Coxe '17, Tench Coxe '17, Tench Francis Coxe '12, W. F. P. Coxe '21, Julian Woodcock '21, Hiram Cody '33, Baxter Taylor '36, and Reuben Holden '36; George Milburn Studebaker, Jr. '06 of South Bend, Indiana; Edmund Ball '23 of the Ball Bros. Jar Company of Muncie, Indiana; J. C. Penney, Jr. '23; the Firestone boys of Akron, Ohio, Harvey '16, Russell '19, and Roger '31; James Kimberly '26 of the Kimberly-Clark family; the sons of World War I Ace Eddie Rickenbacker, David '44, and Bill '45; H. C. Robbins Landon '43, world authority on Mozart and Haydn; Herbert Fisk Johnson '18 and Samuel Curtis Johnson '46 of Johnson & Sons Wax Company; and Leigh Perkins '46, CEO of the Orvis Company. ²³

National Register of Historic Places Continuation Sheet

Section number8 Page _	9 Asheville	School	Buncombe	County,	No
------------------------	-------------	--------	----------	---------	----

Architecture and Landscape Architecture Context

The Asheville School is the only example of a day and boarding school college preparatory campus in the city of Asheville. It is the only example of this type of campus in Buncombe County, and seemingly in the state of North Carolina which retains a high degree of integrity in terms of the large number of architecturally high style historic academic, residence, and support services buildings on the campus, as well as retaining much of its original wooded acreage. The rolling fields, lakebed to the south, and wooded buffers make it the largest campus of this kind in the city. In addition to the historic land acreage which is still associated with the campus, Asheville School is significant for its association with many locally and nationally prominent architects, craftsmen, and landscape architects. Among these are John Milton Dyer, Thomas Hibben, Anthony Lord, William Dodge, and Chauncey Beadle. The majority of campus buildings retain a high degree of original integrity in terms of architectural style and craftsmanship.

While it appears that J. Milton Dyer did not design any other work in the Asheville area at the turn of the century, he was a prominent architect in the Cleveland, Ohio area in the first two decades of the twentieth century.24 His work at the Asheville School was among his earliest commissions. Dyer was born in Middletown, Pennsylvania in 1870, and moved with his family to Cleveland in 1881. He received his architectural training at the Cleveland Institute of Technology and the Ecole des Beaux Arts in Paris. Dyer died in 1952. During his lifetime, some of the buildings he designed included the Brooklyn Savings & Loan (1904), the Tavern Club (1905), the First Methodist Episcopal Church (1905), the Peerless Motor Car Company (1906), the Cleveland Athletic Club (1911), and Cleveland's City Hall (1916). Dyer was inactive in his architectural practice for many years, but designed the U.S. Coast Guard Station in Cleveland in 1940. In addition to the many commercial and institutional buildings he designed, Dyer also designed many residences in the Cleveland area. As noted in the book Cleveland Architecture 1876-1976 by Eric Johannesen, Dyer was considered to be an extremely versatile architect capable of designing in a wide range of styles. While his most productive years were barely two decades long, he had gained national prominence by 1906, when his work was featured in an article in The Architectural Record. 25 Styles he utilized in his buildings included the Beaux Arts for the Cleveland City Hall, Commercial Classical for the Brooklyn Savings & Loan, Gothic Revival for the First Methodist Episcopal Church, Art Nouveau/Arts & Crafts for the Peerless Motor Car

National Register of Historic Places Continuation Sheet

Section	number	8	Page	10
36611011	Hallinet		1 aye	

Asheville School

Buncombe County, No

Tavern Club with its

Company, and Sullivanesque for the Cleveland Athletic Club.²⁶ The Tavern Club with its Tudoresque and Gothic Revival influences is the closest stylistically to Anderson Hall at the Asheville School. However, Anderson Hall, like many of Dyer's other buildings, appears to be completely unique, and is yet another example of this architect's versatility.

Thomas E. Hibben, architect for Boyd Chapel, was, like Dyer, a prominent architect in the early part of the twentieth century. Born in Indianapolis, Indiana, he attended the Irvington public school in Indianapolis, and later the Manual Training High School. From 1910-11 he attended the Butler preparatory school, and then went on for his undergraduate college training at Princeton University, which he attended for two years. His education was interrupted by the death of his father, and he spent some time in the family's mercantile business and then in World War I. Soon after the war he attended a vocational school in Paris, France, and began his study of architecture. He completed these studies at the University of Pennsylvania. He then returned to Indianapolis where he worked for a time with Herbert Foltz and then Robert Frost Daggett. In 1923, he began traveling to study other university architecture in preparation for his work at Butler University and the design of Jordan Hall. Soon after this he established his own firm in New York, completing the design of Jordan Hall from his new office. At the same time Boyd Chapel at the Asheville School was under construction, Hibben's Jordan Hall at Butler University in Indianapolis was also being built. Identical in many aspects to Boyd Chapel, it too utilized the Art Deco style of the 1920s, including the granite facing and limestone Chevron details at the cornice level. In addition to these buildings, Hibben designed the Phi Delta Theta house on the Butler campus, the Indiana Lincoln Memorial and the Indianapolis Chamber of Commerce. In addition to his work as an architect, Thomas Hibben was an artist involved in the design of memorial windows at Riley Hospital in Indianapolis, and completed many etchings, lithographs, and sculptures in his day.²⁷ He wrote many books on architecture, and served as the technical advisor for many developing countries in his work with the United Nations.²⁸ He was technical advisor to Brazil and an engineering advisor to the United States section of the Caribbean Commission. He also served as an advisor for foreign economic development in the Office of the International Trade.²⁹ Thomas Hibben died on March 19, 1952, in Pakistan, where he was serving as chief technical advisor for the country.

In the later years of the development of the Asheville School, three locally prominent men, Anthony Lord, William Dodge, and Chauncey Beadle, were associated with the school. Anthony Lord, born in Asheville in 1900, received his degree in mechanical engineering from the Georgia Institute of Technology in 1922, and his degree in

National Register of Historic Places Continuation Sheet

Section number ___8 Page __11

Asheville School

Buncombe County, NC

architecture from Yale in 1927. Beginning in 1929, Anthony Lord worked with his father, William Lord, another prominent Asheville architect. This association lasted only four years, as William Lord was killed in a tragic automobile accident in 1933.30 Also beginning in 1929, Anthony Lord ran a blacksmith shop for his ornamental ironwork business. Known as Flint Architectural Forgings, he created metalwork for the National Cathedral in Washington, D.C., the library quad at Yale, and for many homes in Biltmore Forest in Asheville. His skills as a blacksmith led to his being a charter member of the Southern Highland Handicraft Guild, located in Asheville. 31 This business lasted until 1937, but Lord continued to create ironwork for many of his buildings after this time, including those at Asheville School. Lord was one of the founding members in 1942 of the Asheville architectural firm Six Associates, which is still in existence today. An artist, craftsman, and architect who was well versed in the styles of the day, Lord traveled extensively in Europe, creating watercolor sketches of buildings and scenery. Other buildings which Tony Lord designed in the Asheville area include the Dillingham Presbyterian Church (1934), the International style Weizenblatt House (1937, with nationally renowned architect Marcel Breuer), the Asheville Citizen-Times building on O'Henry Avenue in the Art Moderne style (1938), and the Horace Miller House in Biltmore Forest in a Mediterranean style (1925). Lord's work at the Asheville School was purposely designed in the Tudor and Gothic Revival styles to blend these later 1930s and 1940s buildings with the earlier buildings on campus. While immensely different from his work in other parts of town, the quality design of all three of the buildings on the Asheville School campus show clearly the versatility evident in Lord's work (Bement Guest House, #17, Crawford Music House, #5, and Memorial Hall, #9). Anthony Lord died in Asheville on December 9, 1993. Lord was closely associated with William Waldo Dodge, another locally prominent architect who was also well versed in the manual arts, including woodworking and silversmithing. Dodge was born in Washington, D.C. in 1895, and received his architectural training at the Massachusetts Institute of Technology. He came to Asheville in 1918 after being injured in World War I, and stayed at the Veteran's Hospital in Oteen. While at the hospital he learned the craft of silversmithing. Dodge was associated with the Artisan's Shop in Biltmore Forest as well as another shop, Asheville Silvercraft, which was located on Charlotte Street, and later moved to a shop in Biltmore Forest. The Biltmore Forest building, Dodge's architectural studio and silversmith shop, is an example of the Arts & Crafts style, showcasing Dodge's skills as a designer, artist, and craftsman. Built in 1928, it is filled with wood carvings and metalwork. Dodge also designed the Frock Shop and the Artisan's Shop (no longer existing) in Biltmore Forest at this same time, 1927-30. Other work of Dodge includes several houses in Biltmore Forest dating from the 1920s, and

National Register of Historic Places Continuation Sheet

Section number __8 Page __12

Asheville School

Buncombe County,

NC

residences for the Enka Corporation around Enka Lake in Buncombe County in the 1930s. Dodge, like Lord, was a founding member of Six Associates. He returned to private practice in 1950, and retired in 1958. While none of the buildings on the Asheville School campus were designed by Dodge, evidence of his skills as a master craftsman are still visible in the windows and altar brassworks of Boyd Chapel (#8). The last of the three local designers associated with Asheville School is Chauncey Beadle. Beadle had studied at the Ontario Agricultural College and at Cornell University before arriving in Asheville in 1890 with Frederick Law Olmsted, landscape architect for the Biltmore Estate.³² Beadle was trained in the "Olmstedian" style of landscape design which included as design elements curving, tree-lined streets, close attention to the topography, and use of native plant materials. After his work with Olmsted at the Biltmore Estate, Beadle became chief nurseryman for the Olmsted Brothers landscape architectural firm, and then became the head landscape gardener at the Estate until 1950. Beadle was responsible for the layout of two Asheville neighborhoods, Grove Park (1908) and Biltmore Forest (1922). Both of these neighborhoods follow closely the Olmstedian design philosophies noted above. While not nearly as extensive as the work he did in these neighborhoods, Beadle's work at the Asheville School in 1934 involved these same philosophies in the design of the curving approach road lined with native evergreen trees, and the planting of native materials near many of the campus buildings. While much of the detail of Beadle's design of the campus has been lost through the years, the approach road remains as a reminder of his work at Asheville School and the Olmstedian influence there.

The only other comparable private day and boarding school facility in Buncombe County is Christ School, located in the town of Arden. The campus is currently larger than Asheville School, with a total acreage of approximately 500 acres. It features open lawn spaces, forests, and fields. Extensive athletic facilities are part of the campus life, as is a three-acre lake, added to the campus in the 1950s, which is used for canoeing, kayaking, fishing, and swimming. The campus is reached by way of a rural residential road and an approach drive with the original chapel building at the entrance to the main campus area. All of the current buildings are loosely arranged around a central oval green space, ringed in portions by large boxwoods. Some of these current buildings include the original chapel (1906), the dining hall (1915, remodeled in the 1990s into an alumni center), dormitories (1930, 1938, 1948, and 1959), the infirmary (1938), the main classroom building (1940), and the headmaster's house (1968). Set further back from this grouping of buildings are faculty cottages dating from the 1950s and 1960s primarily. The athletic fields and two new dormitories, currently under construction, are

National Register of Historic Places Continuation Sheet

Section number __8 Page __13

Asheville School

Buncombe County, NC

located to the east of the main cluster of buildings, with a view of the mountains beyond. The original chapel building, dating from 1906, is the oldest building which still remains on the campus. The original classroom buildings and the rustic cabins used to house the students are no longer in existence. Also located on the property is the ruins of the Alexander Robertson House, Struan Plantation, dating from 1855, and a stone house which also dates from the 19th century.³³ The chapel building is an intact example of a Gothic Revival structure, built by the founder of the school, Reverend Thomas Wetmore. While utilizing the Gothic Revival in much of its detailing, it is truly a vernacular building, built by Reverend Wetmore and students, using as its main building material a brown mica schist which was quarried locally. This stone is rough cut, and randomly laid, and is used not only on this building, but on all structures built after this time, up to the current day. The repetitious use of this stone on all new buildings around the main green space gives the campus a very cohesive appearance. Many of the later buildings were also built by students as part of their manual training program. In contrast to the Asheville School, Christ School has lost many of its early buildings which served as reminders of the school's beginnings. Just as the educational philosophies of the schools were vastly different, the architecture is also very different at the two schools. Asheville School's buildings were, in almost all cases, designed by prominent architects of the day, in fashionable architectural styles, while those at Christ School were more vernacular buildings, beautifully crafted, but not high style or architect-designed until later years.

Educational Context

The Asheville School is the only example of a boarding school college-preparatory campus in the city of Asheville, and appears to be the only school of this type in the state of North Carolina which was founded upon the idea of educating both the mind and body of the young man. The founding of Asheville School as well as the University School in Cleveland, Ohio, were daring experiments in preparatory education, as it challenged the time-honored system of classical education of British origin. The idea in Newton M. Anderson's mind, in the founding of both of these schools, was an institution where boys could prepare for college, where the body, through organized athletics, would be trained as well as the mind, and where boys could learn constructive work with their hands as well as their heads.³⁴

Prior to coming to Asheville, Newton Anderson founded the University School in Cleveland, in 1890. While certainly not the first college preparatory institution in the country, the University School was the first college preparatory institution to develop

National Register of Historic Places Continuation Sheet

Section number _8 Page _14

Asheville School

Buncombe County,

NC

three essentially radical new philosophies of education. The first new philosophy was the idea that boys could be educated in a college preparatory curriculum, but not have to leave home to attain this goal. Many college preparatory institutions at the time required full-time boarding, but Anderson felt that the "country day" philosophy of providing college-preparatory education, but allowing the boys to go home in the evenings was a much more desirable venture.35 The second philosophy was that boys should be trained in the manual arts and applied technology along with the classical curriculums.³⁶ Third, Anderson felt that training the mind as well as the body were essential for the young man's total education. Previous to his founding of the University School, Anderson had worked within the public school system in Cleveland as a teacher at Central High School. There, he became a staunch proponent of the idea of manual training in the schools, as well as the traditional classical studies. Anderson's ideas were not accepted by the administration of the public schools, so, in 1885, he began to offer evening classes in metal working, woodworking, and related manual arts. He retrofitted a building on East 46th Street in Cleveland, the Harvey Barn, for this purpose. Persuasive even as a young man, Anderson was able to gain the support of prominent men in the Cleveland area to support a true manual arts school, and in 1886, the Cleveland Manual Training School was begun. Soon after this, seeing the success of this venture, the Cleveland School Board purchased the school and included it in its public offerings. Anderson was able to gain the support of the same men who had helped found the Manual Training School to help him begin the University School. As the Industrial Age in America grew in magnitude, there was a growing need for the training of young men in technical skills, and schools, both regionally and nationally, began to develop. Newton Anderson played a key role in the furthering of this educational trend. After ten years at the University School, Anderson began to see the disadvantages of trying to combine the "country day" philosophy with a boarding school, and began to look around for a place to begin another institution which would be solely a boarding facility. When he settled upon Asheville, he brought with him these same educational philosophies that were so prevalent at the University School, minus the "country day" type of organization. Indeed, the founding principles of the University School could have also been used to describe the Asheville School.³⁷ Anderson's prominence in the educational community ensured the immediate success of the Asheville School, drawing students first from the mid-west, but later nationally and internationally.

The only other example of a boarding school in Buncombe County is Christ School, located in the town of Arden. It was founded in 1900, but with a much different educational philosophy than the Asheville School. Founded by the Episcopal Church, its

National Register of Historic Places Continuation Sheet

0.00		8		15
Section	number		Page	

Asheville School

Buncombe County, N

main purpose was to educate indigent boys and girls from the mountains of Western North Carolina in basic subjects, as well as giving them the opportunity to learn selfsufficient farm skills and manual arts in an intensive setting. It was not set up with the intent of educating the "whole young man" for an Ivy League college education as was the Asheville School. Anyone who wanted to attend was admitted to the school, even if they were unable to pay tuition. Due to its charitable status, many students could only afford to attend the school for a year at a time, and some could not afford the modest tuition of fifty dollars per year.38 Special arrangements were worked out for these particular students, allowing them to make furniture in the woodworking shop, which could then be sold to help pay their school expenses.³⁹ While some graduates did continue on to college careers, the school was not intended to be a college preparatory institution, but instead was set up as a charitable organization to take the place of public school instruction and to help the children in the mountain communities. Students lived in simple cabins, with one central building used for classroom instruction.⁴⁰ Religious education was a central focus, with one of the earliest buildings on the campus being the chapel. Founded by Reverend Thomas Cogdill Wetmore in 1900, Christ School did not graduate its first class until 1902, with a total enrollment in its first year of 90 students.⁴¹ In 1928, when public education was more readily accessible, the school evolved into more of a college preparatory boarding campus, which it remains today, along with a strong Christian educational environment.

National Register of Historic Places Continuation Sheet

Section number 8 Page 16

Asheville School

Buncombe County, NC

¹It should be noted that this nomination should be updated in 1997 so this building can be counted as a contributing property.

²See drawings for Memorial Hall by Anthony Lord, 1946. (in archives at Asheville School)

³Ibid.

⁴Ibid.

⁵Ibid.

⁶The US Story, 1965.

Asheville School, An Informal History

⁸Yearbook of Asheville School, 1900-01.

⁹"Sky News", from The Asheville Chamber of Commerce, February 1950.

¹⁰Buncombe County Deed Records, 1899-1947.

¹¹Alumni Magazine, January 1949.

¹²Anderson had always been interested in the affairs of Asheville and was president of the Civitan Club, vice president of the Asheville Real Estate Board, and chairman of the Board of County Commissioners from 1928-30

¹³Conversation in 1991 with George Anderson, nephew of Newton Anderson.

¹⁴Yearbook of Asheville School, 1900-01.

¹⁵The Asheville School Review, 1907.

¹⁶Asheville School Review, 1913.

¹⁷Mrs. Henke remembers it as a garage with servant's quarters on the second floor, in 1919.

¹⁸From correspondence of Judge Junius Adams. Adams was the school's attorney for many years and was made chairman of the first Board of Trustees.

¹⁹Ashnoca, 1952.

²⁰The carriage house was remodeled for David Fall and his wife in 1928 when he came to the school to teach

²¹Crawford was a noted collector of Chinese art and caligraphy, who donated his extensive collection to The Metropolitan Museum of Art. When the Walker Arts Center opened in 1982, Crawford asked the Museum to loan some of the works to the school for an exhibit.

²²Asheville <u>Citizen-Times</u>, 1987.

²³Asheville School Student Directory

²⁴The Encyclopedia of Cleveland History, 1987, p. 352.

²⁵Johannesen, Eric. <u>Cleveland Architecture 1876-1976.</u> Cleveland: The Western Reserve Historical Society, 1976, p. 79.

²⁶Ibid, pp 79-84.

National Register of Historic Places Continuation Sheet

²⁷Brown, Paul V. "Thomas Hibben, Artist and Man," Butler Alumni Quarterly, October 1928, p. 144.

²⁸"Hibben Remembered for Much," Collegian, April 1, 1952.

²⁹Ibid.

³⁰Asheville Citizen-Times, July 28, 1933.

³¹ Johnson, Bruce, "Interview with Tony Lord," Pebbledash, January 1994.

³²Bowers, Sybil A. and Humphries, Carolyn. <u>Grove Park Historic District National Register Nomination</u>, Asheville, North Carolina, 1988.

³³The original eleven acres of the school was purchased from the Robertson family (interview with Ellen Brown, Researcher at Christ School, January 22, 1996).

³⁴Lecture in 1950 by Henry Peters, University School Headmaster, 1908-1947, Asheville School archives.

³⁵The "country day" idea did not actually work as well as Anderson had initially hoped. Later, the University School did change to a boarding school institution.

³⁶"Modern Prep School Born in Cleveland Barn." Cleveland Plain Dealer, 14 April 1940.

³⁷These principles were: "To develop the greatest possible dexterity of mind and body; To impart to him as much useful knowledge as possible; To teach him healthful and manly habits; To aid him in forming an earnest and upright character." (from Hail, University!, p. 11)

³⁸Ibid. In 1916, students from Asheville School raised funds to help pay for two deserving students at Christ School.

³⁹Interview with Ellen Brown, Researcher at Christ School, January 22, 1996.

⁴⁰"Gift to Christ School", The Asheville School Review, 1916, pp. 14-15.

⁴¹Galax Memories. Winter 1995, p. 15.

National Register of Historic Places Continuation Sheet

Section number 9 Page 1 Asheville School Buncombe County, NC

Major Bibliographical References

Alumni Magazine 1949

Architectural drawings by Anthony Lord of Memorial Hall, 1946.

Asheville School archives:

Chauncey Beadle correspondence

Judge Junius Adams correspondence

Howard Bement correspondence

Walter Fraser correspondence

Asheville School photo files

Asheville School "Prospectus" 1898-99

Asheville School Yearbooks, 1900-1924

Buncombe County Deed Records, 1899-1947

Buncombe County Plat Records:

Malvern Hills, Book 7, pp. 48-50

Asheville School Estates, Book 12, p. 48

Hawley, Richard A., Hail, University! A Century of University School Life. Solon,

Ohio: Nestle Enterprises, Inc., 1990.

Ogden, Rosemary, Arbogast, Virginia L. Asheville School: An Informal History

1900-1975. Asheville: Asheville School, 1975.

Sanborn Fire Insurance Maps, 1907-1943

The Asheville School Review, 1907 and 1913.

The Asheville School Review, 1916. "Gift to Christ School", pp. 14-15.

"The Asheville School Student Directory"

heville School me of Property	Buncombe Co., NOrth Carolina County and State	
1	county and county	_
Geographical Data		_
reage of Property <u>approx</u> . 276 <u>acres</u>		
M References ace additional UTM references on a continuation sheet.)		
1 7 3 5 1 7 2 0 3 9 3 6 1 0 0 Zone Easting Northing 1 7 3 5 3 3 0 0 3 9 3 7 5 0 0	3 1 7 3 5 3 4 8 0 3 9 3 7 1 6 Zone Easting Northing 4 1 7 3 5 3 2 4 0 3 9 3 7 0 6 XX See continuation sheet	_
erbal Boundary Description escribe the boundaries of the property on a continuation sheet.)		
coundary Justification Explain why the boundaries were selected on a continuation sheet.)		
1. Form Prepared By	1	
Sybil Argintar Bowers, Preservati ame/title Research assistance provided by I		cho
rganization Bowers Southeastern Preservati	on date _February 1, 1996	
reet & number 166 Pearson Drive	telephone (704) 253-1392	
ty or townAsheville	state NC zip code 28801	
dditional Documentation		
ubmit the following items with the completed form:	*	
Continuation Sheets		
Maps		
A USGS map (7.5 or 15 minute series) indicating the	property's location.	
A Sketch map for historic districts and properties having	ng large acreage or numerous resources.	
Photographs		
Representative black and white photographs of the p	property.	
Additional items Check with the SHPO or FPO for any additional items)		
Property Owner		_
Complete this item at the request of SHPO or FPO.) (See Contin		ty
name The Asheville School, Inc.		
street & number Asheville School Road	telephone(704) 254-6345	

Estimated Burden Statement: Public reporting burden for this form is estimated to average 18.1 hours per response including time for reviewing instructions, gathering and maintaining data, and completing and reviewing the form. Direct comments regarding this burden estimate or any aspect of this form to the Chief, Administrative Services Division, National Park Service, P.O. Box 37127, Washington, DC 20013-7127; and the Office of Management and Budget, Paperwork Reductions Projects (1024-0018), Washington, DC 20503.

OMB Approve No. 102+0018

United States Department of the Interior National Park Service

National Register of Historic Places Continuation Sheet

Section number ____10 __ Page __1 ___ Asheville School Buncombe County, NC

Additional UTM References

17 Easting: 353620 Northing: 3936220

17 Easting: 353400

Northing: 3935700

Verbal Boundary Description

The nominated parcel is comprised of lot numbers four, five, six, fifty-seven, sixty-five, sixty-six, sixty-seven, sixty-eight, sixtynine, seventy, and seventy-one on sheets twenty-nine and thirty, ward five of the Buncombe County tax maps.

Boundary Justification

The boundary includes all of the remaining property historically associated with the Asheville School including the athletic fields, circulation system, and lake bed.

National Register of Historic Places Continuation Sheet

Section number11	Page	1	Asheville	School	Buncombe	County,	NC
------------------	------	---	-----------	--------	----------	---------	----

Additional property owner (cemetery--3 acres)

Acton United Methodist Church c/o William C. Clark Rural Route 2, Box 170 Candler, NC 28715 (704) 667-2477

National Register of Historic Places Continuation Sheet

Section number Photos Page 1 Asheville School Buncombe County, NC

Asheville School Photographs

The following information applies to all of the photographs, except where noted.

Name of Property:

Asheville School

Asheville School Road

Asheville

Buncombe County North Carolina

Photographer:

Sybil Argintar Bowers

Date of photos:

August 1995

Location of

Division of Archives and History

original negatives:

One Village Lane

Asheville, North Carolina 28803

- Aerial photo 1: view of campus, ca. 1960, looking north. (Photographer, copy negative: Nick Lanier; Date: October 1995)
- 2. Aerial photo 2: view of athletic fields, ca. early 1980s, looking north. (Photographer, copy negative: Nick Lanier; Date: October 1995)
- 3. Aerial photo 3: view of campus, prior to 1927, looking northeast. (Photographer, copy negative: Nick Lanier; Date: October 1995)
- 4. Aerial photo 4: view of Lake Ashnoca, ca. 1940s, looking east. (Photographer, copy negative: Nick Lanier; Date: October 1995)
- 5. Main campus, looking southeast.
- 6. View across fields, looking south.
- 7. "Faculty Row" (entrance road), looking north.
- 8. Walker Arts Center/Sharp Hall/Tyrer Center, looking northeast.

National Register of Historic Places Continuation Sheet

Section number Photos Page 2 Asheville School Buncombe County, NC

- 9. Crawford Music House, interior, looking northeast.
- Boyd Chapel, looking west. (Date: October 1995)
- 11. Boyd Chapel, interior, looking west.
- Anderson Hall, looking south. (Date: October 1995)
- 13. Memorial Hall, looking northwest.
- 14. Rodgers Memorial Athletic Center, looking southwest.
- 15. Bement House, looking southeast.

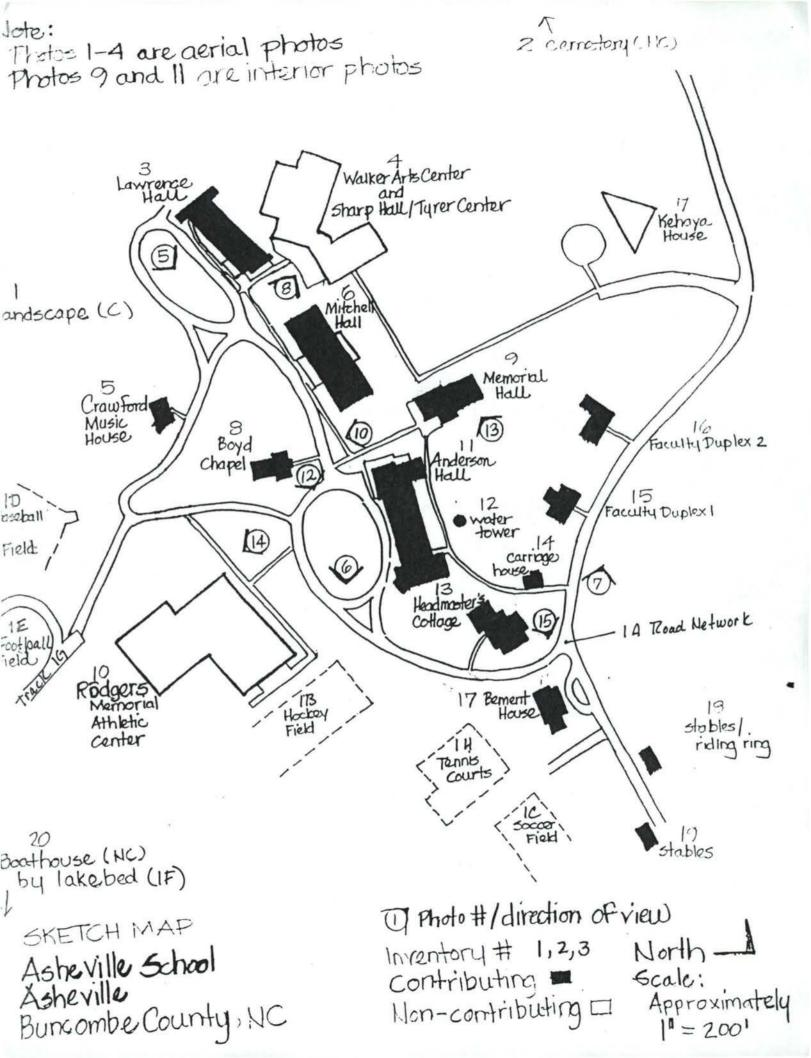




Photo 1 Asheville School Asheville Buncombe County, NC




Photo 2 Asheville School Buncombe County, HC THIS PAREN WARDFACTURED WARUTAGTURE



Photo 3 Asheville School Buncombe County, NC

Barren Comment




Photo 4 As heville school Buncombe Co, NC

Hadra vine




Photo 5 Asheville School Buncombe Co, NC



Photo 6 Asheville School Buncombe Co, LIC




Sheville School Buncombe Co, NC



sherille School Buncombe Co, NC



Photo 9 Asheville School Buncombe Co, NC



neville school duncombe Co, NC



thoto 11
the school
suncombe co, NC



Asheville School Buncombe Co, NC



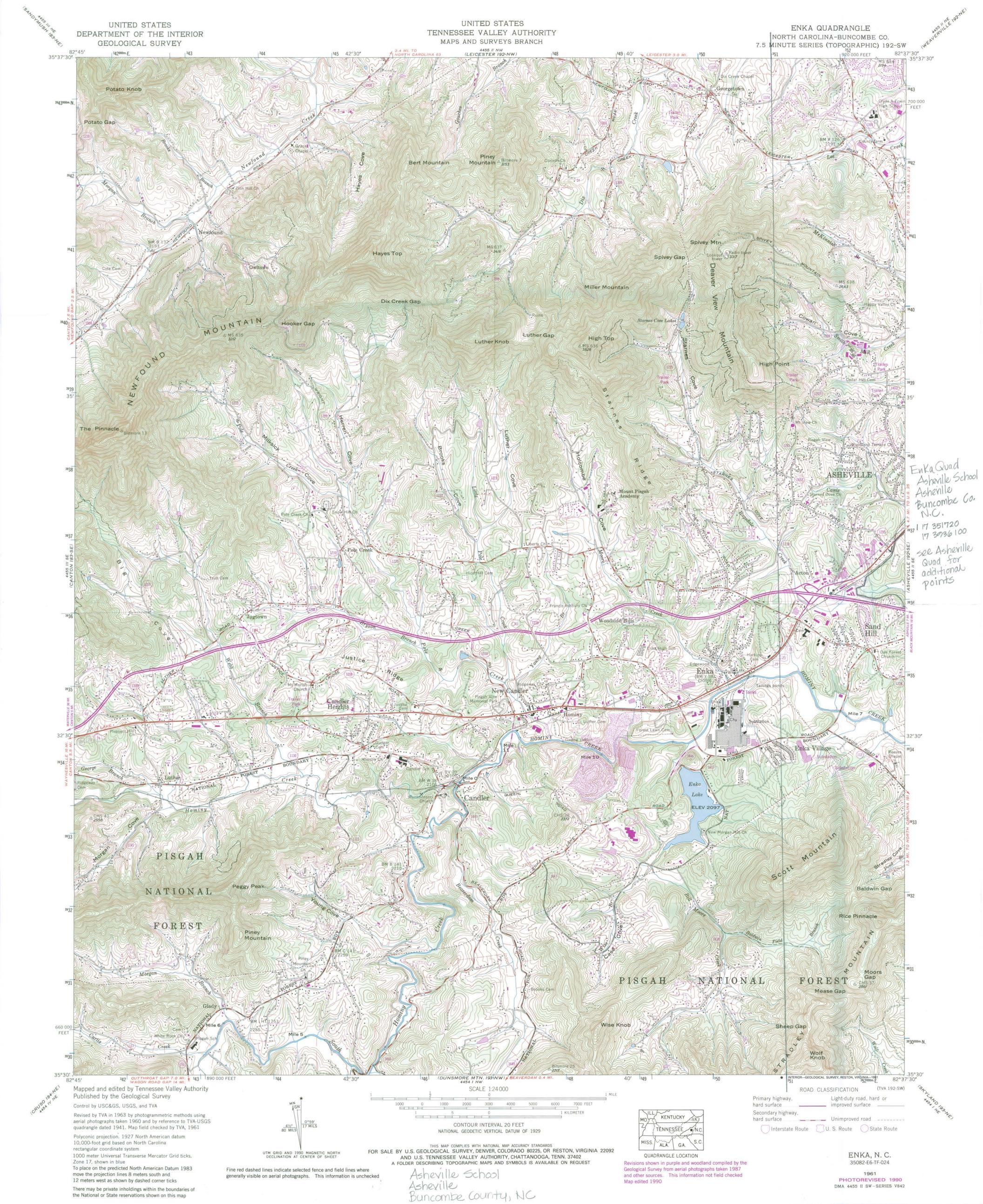
Photo 13 Asheville School Buncombe Co, NC

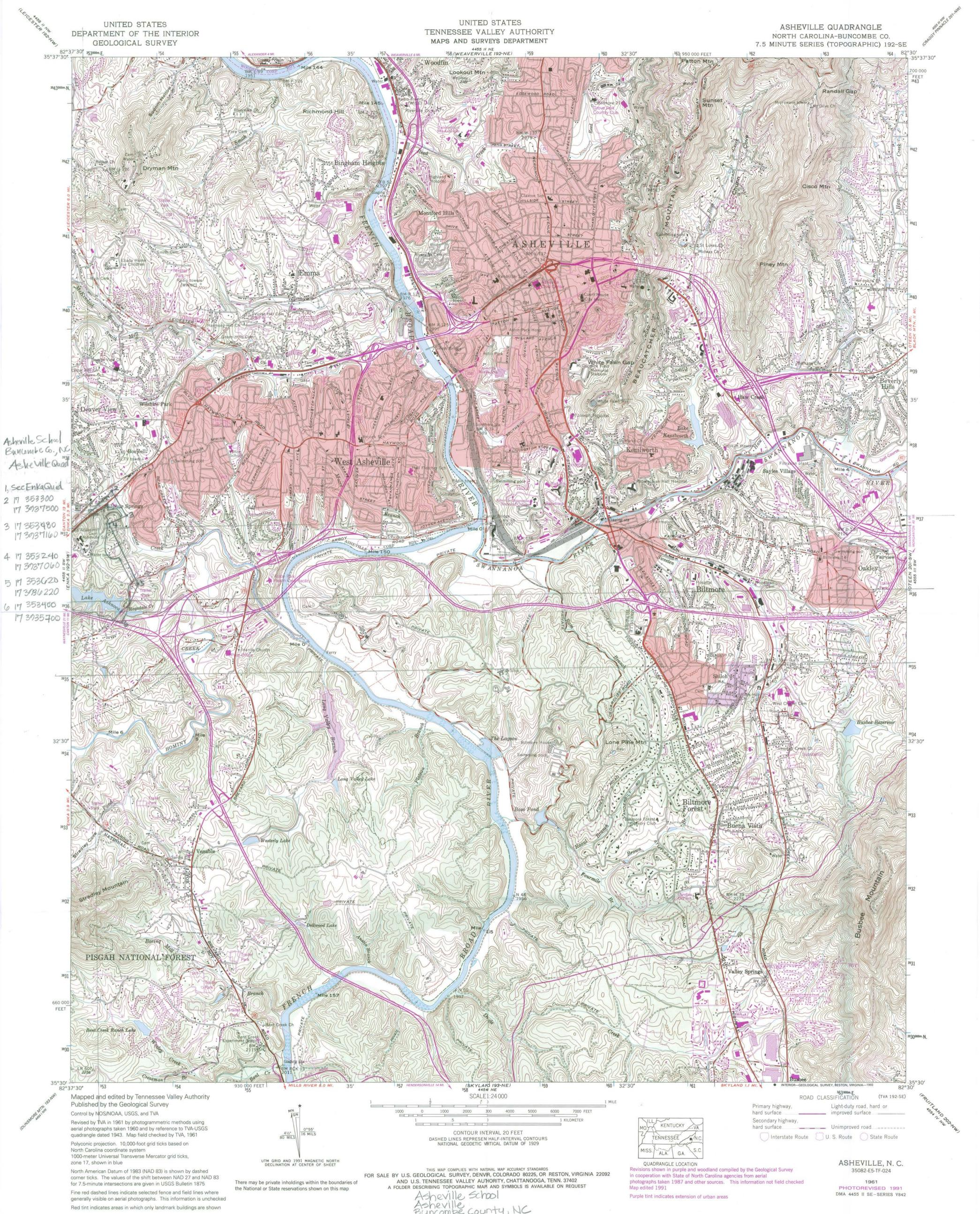


shevilleschool incombe Co, NC



Photo 15 Asheville School Buncombe Co, NC





National Register of Historic Places

Note to the record

Additional Documentation: 2018

National Register of Historic Places Continuation Sheet

Section number 3, 4, 5, 8, 11, 12 Page 1

Asheville School, Additional Doc.	
Name of Property	•
Buncombe County, NC	
County and State	*
96000614	
NR Reference Number	8

_		
3.	State/Federal Agency Certification	
	As the designated authority under the National Historic Preservation Act, as amended, I hereby certify that this _X_ additional documentation move removal name change (additional documentation) other	
	meets the documentation standards for registering properties in the National Register of Historic Places and meets the procedural and professional requirements set forth in 36 CFR Part 60.	
	Ajevin Cherry, 5HPO 11/15/2018	
	Signature of Certifying Official/Title: Date of Action	
	North Carolina Department of Natural and Cultural Resources	
	State or Federal agency and bureau	
4.	National Park Service Certification	
	I hereby certify that this property is:	
	entered in the National Register	
	determined eligible for the National Register	
	determined not eligible for the National Register	
	removed from the National Register	
	additional documentation accepted	
	other (explain:)	
	July 12-19-2018	
	Signature of the Keeper Date of Action	

National Register of Historic Places Continuation Sheet

Asheville School, Additional Doc.

Name of Property
Buncombe County, NC

County and State
96000614

NR Reference Number

Section number 3, 4, 5, 8, 11, 12 Page 2

5. Classification
Number of Resources within Property (Do not include previously listed resources in the count) Contributing Noncontributing 12 15 buildings 1 sites 1 5 structures 0 0 objects 14 21 total
8. Statement of Significance
Period of Significance 1900-1968 11. Form Prepared By name/title_Cynthia de Miranda organization_MdM Historical Consultants date_September 17, 2018 street & number_PO Box 1399 telephone_919.906.3136 city or town_Durham state_NC_zip code_27702
12. Additional Documentation
Property Owner
(Complete this item at the request of the SHPO or FPO.) name _The Asheville School, Inc.
street & number_360 Asheville School Road telephone704-254-6345
city or townAsheville state_NC zip code _28806_

National Register of Historic Places Continuation Sheet

Section number 7 Page 1

Asheville School, Additional Doc.
Name of Property
Buncombe County, NC
County and State
96000614
NR Reference Number

Section 7: NARRATIVE DESCRIPTION

The Asheville School was listed in the National Register of Historic Places in 1996. The nomination included a full description of the campus, as well as a detailed inventory with contributing/noncontributing status for the twenty resources then located on the property. The nomination defined the Period of Significance as 1900-1946, apparently ending the period 50 years before the nomination was written. Activities making the school significant continued to have importance, but not exceptional significance, and no more specific date could be defined to end the historic period.

This additional documentation extends the Period of Significance to 1968, and updates the inventory to change contributing/noncontributing status where needed and to document alterations to the campus since the original nomination. Most buildings documented in 1996 remain unchanged in overall appearance and in contributing/noncontributing status. Thus, the following inventory only updates entries for two buildings from the original inventory: the 1947 Memorial Hall, which was built within the newly defined Period of Significance and considered contributing, and the noncontributing Rodgers Memorial Athletic Center (1975), which had a major addition ca. 1998 and remains noncontributing due to age. This additional documentation also includes one contributing building previously undocumented and adds entries for fourteen noncontributing resources built since the original nomination's completion.

Memorial Hall's status has been changed from noncontributing to contributing because of the extension of the Period of Significance. The building was planned and designed during the original Period of Significance but completed in 1947, one year after the end of the original Period of Significance. Since the nomination was prepared, the building has been renovated as described in the following inventory entry and its use converted from dining hall to library. Those changes are detailed in the updated inventory entry below. The work did not compromise its architectural or historic integrity and only minimally and very sympathetically altered the exterior appearance. The Rodgers Memorial Athletic Center was constructed outside the updated Period of Significance and remains noncontributing. It has, however, been significantly altered with additions that are therefore described in the updated entry. The noncontributing Boathouse, built in 1960 and now within the Period of Significance, has not been altered but remains noncontributing because the draining of the lake resulted in the loss of that building's physical context and associated landscape. The Boathouse stands hidden in woods that have grown up in the former lakebed and is not visible from the historic heart of campus, although it remains on school property. No update to its inventory entry is needed.

¹ In the original 1996 National Register Nomination for Asheville School, the first endnote explains that the nomination should have been updated the following year in 1997 in order for Memorial Hall to be counted as a contributing property. The note reference mark is found within Memorial Hall's inventory entry in Section 7, page 13 and the corresponding end note is in Section 8, page 16. Sybil Argintar Bowers and Donna Lewis. "Asheville School." National Register of Historic Places nomination. 1996. On file at the North Carolina Historic Preservation Office, Raleigh.

National Register of Historic Places Continuation Sheet

Section number 7 Page 2

Asheville School, Additional Doc.
Name of Property
Buncombe County, NC
County and State
96000614
NR Reference Number

The added contributing building is a 1937 brick coal burner shed. It stands in a wooded area north of Bement House and was likely overlooked in the original nomination.

The fourteen new noncontributing buildings and structures are located southeast, east, and north of the group of historic buildings at the heart of campus and are not visible from most of that area. To the southeast are two log cabins (2002) and a pavilion sheltering a climbing wall (2008). The cabins are south of the road that leads east to the stables; the pavilion stands just north of that road. They are visible from Bement House and from one of the original faculty duplexes, but not from the majority of vantage points in the campus core. North of the pavilion and separated by a wooded area are seven faculty houses and duplexes built between 2003 and 2007. They line Faculty Drive, a new street that runs southeast from Faculty Row and is entirely buffered by woods from the historic campus. Finally, north of the Walker Arts Center/Sharp Hall/Tyrer Center stand three maintenance-related structures (1997), all situated on the north side of a service road and visible from the back of that building.

No other buildings or features have been significantly altered or erected and none have been demolished since the 1996 nomination.

According to this updated documentation, there are now twelve contributing buildings, fifteen noncontributing buildings, one contributing site, one noncontributing site, one contributing structure, and five noncontributing structures in the district. There is a total of fourteen contributing resources, including the landscape, and twenty-one noncontributing resources in the district.

Updated Inventory Entries

In the original nomination, inventory entries were numbered 1 through 20. Properties being updated retain their original inventory numbers in this additional documentation. Newly inventoried properties are numbered 21 through 35. Because items in this inventory list are scattered across campus, sometimes in small groups, an italicized note generally describes the location of each building or group.

In the heart of the campus core.

9. Memorial Hall/Skinner Library, Contributing building, 1947, ca. 1960, 1990, 1997, 2016 Anthony Lord, architect; Philip Shive, rehabilitation architect

This history and description updates but does not replace the entry from the 1996 nomination. Memorial Hall was proposed for conversion from a dining facility into a library in Charlotte architect Philip Shive's campus master plan of the late 1980s.² That work was done in 1997 and is described below, but the general appearance of the exterior and the most significant room in the interior—the dining hall—remains unaltered.

² Philip Shive, "Asheville School Master Plan," undated, Asheville School Archives.

National Register of Historic Places Continuation Sheet

Section number 7 Page 3

Asheville School, Additional Doc.
Name of Property
Buncombe County, NC
County and State
96000614
NR Reference Number

The changes in 1997 included replacing the original wood windows with aluminum-clad wood windows throughout the building and converting mechanical space in the basement to programmatic space. The new windows have muntin patterns matching the originals and completely fill the original openings, with the exception of a few openings that were infilled at the northwest elevation, as described below. The original doors at the main entrance and at the front-gabled bay of the facade remain.

Converting the basement to programmatic use required the relocation of HVAC equipment. It is now at the exterior, at the rear of the building, situated immediately east of the loading dock. A new lattice-brick wall shields the equipment from view. At the loading dock, the originally deep recess at the centered entry has been eliminated. A new brick wall has double-leaf metal doors and is only slightly recessed within the original wide opening.

Exterior changes at the northwest elevation, where the basement level is exposed and faces a quadrangle, reflect the shift in use at the basement interior. The nature of the changes are to present a more refined elevation, which reflects its programmatic use rather than its previous utilitarian use, and is in keeping with the appearance of the rest of the building. The eleven-bay northwest elevation originally featured garage and equipment doors as well as the same multilite casement and fixed windows seen elsewhere on the building. The garage and equipment doors in bays four and seven (counting left to right) were replaced with double-leaf wood French doors. The original transom above the door at bay seven was removed and infilled with a cast-concrete panel; a sconce installed at the panel lights the entrance. Likewise, upper halves of the narrow window openings at the lower level in bays eight through ten have been infilled with concrete panels and have sconces installed. A matching French door was added to bay eleven, replacing the original window and set into a widened opening. The new door at bay eleven has a panel with sconce above the door, replicating the new look created at bay seven. Across the elevation at bays seven through eleven, the wall below the level of the lower window sills was originally exposed poured concrete; it has been faced with brick since 1996. Finally, the earthen bank at bays one through six has been removed and replaced with a landing at the door in bay four flanked by stairs paralleling the elevation and edged with a brick wall with sloped top edge with concrete coping. This stair echoes the original double stair that leads from the quad at the west corner of the building up to the façade.

The main dining hall, the functional heart of the building from the students' perspective, is now used as a reading room, a similar communal use. It occupies the front-facing gabled bay, at the large pointed-arched window of the facade. The new function leaves the space open and the exposed trusses of the roof support intact. New carpet covers the concrete floor. The entrance foyer retains the original six-foot-high wainscot. Kitchen areas have been converted into library book stacks, requiring the removal of all kitchen facilities. A small dining room is now used as a conference room with no alterations. Original crawl spaces have been excavated to provide additional interior space.

Some general maintenance completed in 2016 included new slate flooring in the building's lobby

National Register of Historic Places Continuation Sheet

Asheville School, Additional Doc.
Name of Property
Buncombe County, NC
County and State
96000614
NR Reference Number

Section number 7 Page 4

and repair and updates to exterior stairs and to the roof. The original curved wall and two staircases at the west corner of the building were repointed. Original bricks remain and the appearance is unchanged. The slate roof has new snow guards, arranged in triple rows close to the eaves.

To the southwest of the campus core.

10. Rodgers Memorial Athletic Center, Noncontributing building, 1975, ca. 1998

*Note: This inventory entry describes changes to the building since the original nomination. It has not changed contributing/noncontributing status and is not included in the section 5 resource count.

A substantial one-story-on basement addition was constructed in 1998 to the west, north, and east sides of the original single-story concrete building. The addition is flat-roofed with a center barrelarched section. The ground floor has a brick exterior with cast concrete window sills and lintels. Windows are very large, aluminum fixed-sash, and set singly or in pairs across the elevations. The basement level, exposed at the south and southeast ends, is of split-face concrete block punctuated with large vents that mirror the size and placement of widows in the floor above. Part of the original building is visible at the south and west ends and features blind concrete wall with metal coping and a flat roof. A vent and single-leaf personnel door are at the south elevation. The interior was completely remodeled with the addition.

To the southeast of the campus core (21-24).

21. Paulson Outdoor Center, Noncontributing building, 2002

One-and-a-half-story-on-basement, side-gabled, plank-log cabin with dovetail notching; concrete chinking; one-over-one wood windows; gabled dormers; v-crimp metal roofing; shed-roofed front and rear porches with plain wood supports, brackets, and balustrades; stuccoed concrete-block chimney at northeast gabled wall; and stuccoed concrete-block basement exposed at the rear elevation. The Paulson Outdoor Center is southeast of the Bement House, just south of the road leading to the stables.

22. Log Cabin, Noncontributing building, 2002

One-and-a-half-story-on-basement, side-gabled, plank-log cabin with dovetail notching; concrete chinking; one-over-one wood windows, shed dormer; v-crimp metal roofing; shed-roofed front and rear porches with plain wood supports, brackets, and balustrades; stuccoed concrete-block chimney at southwest gabled wall, and stuccoed concrete-block basement exposed at the rear elevation. The log cabin is immediately west/southwest of the Paulson Outdoor Center and is used as part of the outdoor education program.

23. Mary Wall climbing wall, Noncontributing structure, 2008

An octagonal wood pavilion with square columns and metal roof shelters plywood climbing walls

National Register of Historic Places Continuation Sheet

Asheville School, Additional Doc.
Name of Property
Buncombe County, NC
County and State
96000614
NR Reference Number

Section number 7 Page 5

also arranged in an octagon. The pavilion is north of the road leading to the stables, between the Bement House and the Paulson Outdoor Center.

24. Coal burner shed, Contributing building, 1937

Single-story brick building with single-leaf door at the south elevation; its roof appears to be either flat or hipped, but vines covering the roof obscure the shape and roof covering. The building stands in the woods northwest of the Mary Wall climbing wall. The small structure served as the coal burner for the Bement House until the 1950s, when heating for the entire campus was converted to oil.³

To the east of the campus core sit seven noncontributing residential buildings that occupy roughly five heavily wooded acres straddling Faculty Drive (25-31).

25. Everest House, 3 Faculty Drive, Noncontributing building, 2003

Two-story, side-gabled, double-pile house on continuous brick foundation with two front-facing gables; gabled portico at front stoop sheltering half-glazed two-panel wood door with sidelights; faux half-timbering over stucco exterior; double-hung and casement wood windows with simulated divided lights; attached two-car garage at northwest elevation and recessed from façade; and asphalt shingle roofing.

26. Ron Bromley House & Dell Bromley House Duplex, 7-9 Faculty Drive, Noncontributing building, 2006

Two-story, side-gabled duplex with symmetrical façade featuring slightly projecting front-gabled center bay flanked by gabled porticos at front stoops with battered posts on ashlar piers; single-leaf entry doors with metal storm doors under porticos; cement-fiber lap siding; simulated divided-light double-hung vinyl windows arranged in pairs and flanking fixed picture windows; simulated divided-light casement vinyl windows; stuccoed foundation; and asphalt shingle roofing.

27. Laura House and Karen House Duplex, 11-13 Faculty Drive, Noncontributing building, 2006

Two-story, side-gabled duplex with symmetrical façade featuring slightly projecting front-gabled center bay flanked by gabled porticos at front stoops with battered posts on ashlar piers; single-leaf entry doors with metal storm doors under porticos; cement-fiber lap siding; simulated divided-light double-hung vinyl windows arranged in pairs and flanking fixed picture windows; simulated divided-light casement vinyl windows; stuccoed foundation; and asphalt shingle roofing.

³ Tom Bleick, Asheville School Director of Facilities, email correspondence with the author, January 17, 2017.

National Register of Historic Places Continuation Sheet

Section number 7 Page 6

Asheville School, Additional Doc.
Name of Property
Buncombe County, NC
County and State
96000614
NR Reference Number

28. Cincinnati House, 15 Faculty Drive, Noncontributing building, 2003

Two-story, side-gabled, double-pile house with two front-facing gables on continuous brick foundation; gabled portico at front stoop sheltering half-glazed over two-panel wood door; faux half-timbering over stucco exterior; double-hung and casement wood windows with simulated divided lights; attached two-car garage at northeast elevation and recessed from façade; asphalt shingle roofing.

29. Callender House, 12 Faculty Drive, Noncontributing building, 2003

Two-story, side-gabled, double-pile house on continuous brick foundation with two front-facing gables; gabled portico at front stoop sheltering half-glazed, two-panel wood door behind metal storm door and flanked with sidelights; faux half-timbering over stucco exterior; round-arched casement wood window and single and paired double-hung wood windows with simulated divided lights; three-sided bay window with double-hung wood windows with simulated divided lights at first-floor façade to left of front entrance; attached two-car garage at northwest elevation and recessed from façade; asphalt shingle roofing.

30. Johnson House, 6 Faculty Drive, Noncontributing building, 2003

Two-story, side-gabled, double-pile house on continuous brick foundation with two front-facing gables; gabled portico at front stoop sheltering half-glazed, two-panel wood door flanked with sidelights; screened porch extending to the north from portico; faux half-timbering over stucco exterior; round-arched casement wood window and single and paired double-hung wood windows with simulated divided lights; three-sided bay window with double-hung wood windows with simulated divided lights at first-floor façade to right of front entrance; attached two-car garage at southeast elevation and recessed from façade; asphalt shingle roofing.

31. Coleman Duplex, 148 Asheville School Road and 2 Faculty Drive, Noncontributing building, 2007

Two-story, side-gabled, double-pile house, on continuous brick foundation; hipped porticos at front and side stoops sheltering six-panel wood doors; metal storm door at front entrance; faux half-timbering over stucco exterior; paired and single double-hung wood windows with simulated divided lights; shed-roofed wall dormer; and asphalt shingle roofing.

To the north of and at a distance from the campus core and behind/largely obscured from view by Walker Arts Center (32-35).

32. Maintenance Building, Noncontributing building, 1997

Single-story, gable-roofed, brick-veneered L-plan building. Offices in the wing that projects to the south; garage at the wing that extends from the north end to the east. Round vent in south gable end,

National Register of Historic Places

Continuation Sheet

Asheville School, Additional Doc.
Name of Property
Buncombe County, NC
County and State
96000614
NR Reference Number

Section number 7 Page 7

single-leaf personnel door in the east side of the office wing, garage door in the south side of east wing. The maintenance building is north of the service drive that leads from Smokey Park Highway to the parking lot north of the Walker Arts Center/Sharp Hall/Tyrer Center.

33. Maintenance Garage, Noncontributing building, 1997

Gable-front garage with plywood walls and vehicle access opening slightly off-center at front gable wall; open bays on the north side; and single-leaf personnel doors along the south side. The Maintenance Garage is immediately east of the Maintenance Building.

34. Shed, Noncontributing structure, 1997

Three-stall shed with concrete-block partial-height walls; shed-roof supported by wood posts set on concrete-block wall, allowing open space between the walls and roof; asphalt shingle roofing. Stands south of the Maintenance Garage.

To the southwest of the campus core.

35. Prefabricated garage, Noncontributing building, ca. 1974, 1995

Prefabricated, side-gabled, single-story all-metal garage with three overhead doors. Stands at the west end of the parking area between the football and baseball fields, screened from view by a dense row of trees. Moved to this location in 1995; erected in 1974 and previously stood near the Maintenance Building.

Integrity Statement

Despite some changes on campus since 1996, Asheville School retains integrity of location, design, setting, materials, workmanship, feeling, and association. The school remains in its original location, on the wooded hilltops on the west side of the city of Asheville in western North Carolina's Buncombe County. The historic core of campus—centered around Tudor Revival-style buildings on the north-south ridge that look southwest toward Mt. Pisgah—looks as it did in 1996 when originally listed and very much like it did in the Period of Significance, retaining integrity of design and setting.

The three areas of new construction were sited with great respect for both the appearance and function of the historic campus core. The group of new faculty houses are in a heavily wooded area east of the core, on a dead-end street set apart from historically significant construction. The new dwellings are not visible from the previously listed campus buildings and therefore do not detract from their appearance or the overall appearance of the historic core. Similarly, the two new log cabins and climbing wall pavilion that serve the recreational program at the school have been grouped beyond the southeast edge of the core with similar existing properties, the stables and tennis courts. The cabins and climbing wall are easily visible from Bement House, itself situated at the southeast end of the heart of campus. This small group of new structures likewise does not detract

National Register of Historic Places Continuation Sheet

Section number 7 Page 8

Asheville School, Additional Doc.
Name of Property
Buncombe County, NC
County and State
96000614
NR Reference Number

from the appearance of previously listed buildings or from the overall design or setting of campus. The addition of maintenance buildings and sheds follow the same pattern of placement at the periphery of the campus so as not to affect the appearance of or views from the historic core. The careful siting of new buildings ensure that they do not detract from the integrity of design and setting.

Just as the setting and the overall historic campus remain the same, most contributing buildings are entirely unchanged, retaining integrity of materials and workmanship for Asheville School. While Memorial Hall, newly categorized as contributing, has had some changes since the initial listing of the campus, the work was done with great respect for the original design and materials, preserving original doors, exactly replicating window muntin patterns, and carefully repointing associated brick walls and stairs. New stairs and entrances were designed to complement the originals and the building remains in its original location. Changes to Memorial Hall, therefore, do not compromise the integrity of location, setting, design, materials, or workmanship at the building or on campus as a whole. The non-contributing Rogers Memorial Athletic Center's large addition wraps around the original non-contributing building and remains low to the ground so that it does not detract from the view from the historic buildings at the ridge, thereby maintaining the district's integrity of setting.

Finally, the campus continues in its original and intended function, as a residential (and now day) school established in the early twentieth century. This continued use and the school's stewardship of the property preserves the integrity of feeling and association both for the overall campus and the individual buildings. The placement of new buildings in functional nodes at the edges of campus can be seen as reinforcing the property's status as a self-contained school, thus protecting the integrity of feeling and association. Collectively, then, the changes at Asheville School since its original listing in 1996 do not detract from the property's integrity of location, design, setting, materials, workmanship, feeling, or association.

Statement of Archaeological Potential

The school is closely related to the surrounding natural environment and landscape. Archaeological remains, such as trash deposits and structural remains which may be present, can provide information valuable to the understanding and interpretation of the Asheville School. Information concerning institutional culture, as well as the spatial organization of outdoor activities and the character of daily life at the school, can be obtained from the archaeological record. Therefore, archaeological remains may well be an important component of the significance of the school. At this time no investigation has been done to discover these remains, but it is likely that they exist, and this should be considered in any development of the property.

National Register of Historic Places Continuation Sheet

Section number 8 Page 9

Asheville School, Additional Doc.
Name of Property
Buncombe County, NC
County and State
96000614
NR Reference Number

Section 8: NARRATIVE STATEMENT OF SIGNIFICANCE

Summary

Asheville School was listed in the National Register of Historic Places in 1996 with a Period of Significance beginning in 1900 when the school was founded, and ending in 1946, presumably cutting off at 50 years from when it was written. This additional documentation extends the Period of Significance through 1968, cutting off at 50 years from its preparation, as the school continued to reflect its significance in the areas of Architecture, Landscape Architecture, and Education beyond 1946. Although the school continues to function as an educational facility, its post-1968 operations and development are not of exceptional significance and no more specific date could be defined to end the period of significance. The expansion of the Period of Significance allows Memorial Hall, a 1947 building designed by Asheville architect Anthony Lord, to become a contributing resource, further illustrating the school's commitment to hiring architects and landscape designers of local and national prominence to expand the campus. This document also serves to correct oversight in original nomination by including the 1937 coal burner shed, as a contributing building, and accounts for any changes to the campus made since the original nomination.

Section 8 of the original nomination included a narrative through the 1990s, with brief coverage of the years between the late 1940s through 1996. This additional documentation provides additional information about the school's operation in the expanded Period of Significance, now ending in 1968, and a brief summary of events from 1968 to the present.

Asheville School Updated Historical Background, 1947-present

The years following World War II were generally a quiet continuation of the school's operation until social forces on the national level prompted changes on campus. At mid-century, having completed an initial phase of development and growth with some transitions of leadership, the school was established enough that administration and students began reflecting on its history and character, honoring lost graduates with Memorial Hall and throwing a 50th anniversary celebration. Later in the period, the Civil Rights movement pushed the institution to look forward and begin to become more inclusive.

The completion and dedication of Memorial Hall in 1947 came after decades of trying to fund a permanent dining hall. The Depression derailed an early attempt to raise money for a new

⁴ In the original 1996 National Register Nomination for Asheville School, the first endnote explains that the nomination should have been updated the following year in 1997 in order for Memorial Hall to be counted as a contributing property. The note reference mark is found within Memorial Hall's inventory entry in Section 7, page 13 and the corresponding end note is in Section 8, page 16. Bowers and Lewis, "Asheville School."

National Register of Historic Places Continuation Sheet

Section number 8 Page 10

Asheville School, Additional Doc.

Name of Property
Buncombe County, NC

County and State
96000614

NR Reference Number

building, then developments of World War II in Europe stalled a second attempt. Finally, the school could wait no longer and managed to raise funds from alumni in 1944 and 1945. The building, as described in the original nomination, was designed by Anthony Lord. Its dedication honored more than two dozen graduates who had died in war.⁵

Other changes to the campus and in the school's mission in the 1950s and through the early 1960s were few and generally outlined in the original nomination. The school celebrated its fiftieth anniversary in 1950 with a weekend of events involving current students and alumni from nearly every class. In the fall of 1953, Asheville School began to accept day students, a move meant to strengthen and improve ties with the local community. By inviting more local southern students, the institution was shifting away from its identity as a boarding school for northern students in the south. In 1954, a new summer school program helped new boys adjust and let some current students review for and make up missed exams. Students initiated a drive in 1956 to improve the campus library and Headmaster Fall hired a professional librarian. In the early 1960s, James "Pop" Hollandsworth established a program to teach camping and rock climbing, taking advantage of and educating the students about the geography surrounding the school. Hollandsworth's mountaineering program became an important part of school culture. Also in the early 1960s, Headmaster Fall reported to trustees that college acceptance was getting much more competitive and the school could "no longer assure any boy entry into an Ivy League school." Perhaps in response, the school adjusted its curriculum from a broad educational focus to a stronger collegepreparatory program with fewer grade levels.⁷

When Headmaster Fall reported to the board on rebellious behavior in the 1960s, it was perhaps a sign of a coming shift in the school's culture. The sense of change and unrest felt throughout the country, as expressed in the Civil Rights movement, the anti-war movement, and the anti-establishment counterculture, coincided with the aging of long-serving members of the faculty and administration. Southern boarding schools were contemplating integration and headmasters privately discussed the timing, probability, and process among themselves. Founded by northerners, Asheville School never had a policy of excluding black students, but, as Headmaster Tyrer related to another southern boarding school headmaster in September 1966, "Thus far, we have not had the qualified candidates apply."

⁵ Memorial Hall fundraising brochure and typescript of Memorial Hall dedication address, Memorial Hall file, Asheville School Archives, Skinner Library, Asheville School.

⁶ Fall quoted in Ogden and Arborgast, 59.

⁷ On the fiftieth anniversary, evolution into a southern school, and strengthening college-preparatory focus, see Steve Levin, *Amid Rugged Mountains: The Asheville School Centennial History, 1900-2000* (Asheville: The Asheville School, 1999), 79 and 90-92; on day students, summer school, and the library expansion and hiring librarian, see Rosemary Ogden and Virginia L. Arbogast, *Asheville School: An Informal History, 1900-1975* (N.p., n.d), 54 and 55-57; on mountaineering program history, see "Mountaineering" page of Asheville School website, at www.ashevilleschool.org, viewed March 8, 2016.

⁸ On campus mood, Tom Margerger, "The End of the Old Order," *Achievement* (Spring 2016), 26-36; on

National Register of Historic Places Continuation Sheet

Section number 8 Page 11

Asheville School, Additional Doc.
Name of Property
Buncombe County, NC
County and State
96000614
NR Reference Number

The following spring, highly qualified black students did apply and were accepted to Asheville School, thanks to the involvement of the Stouffer Foundation of Winston-Salem. Textile and tobacco heiress Ann Cannon Forsyth established the foundation in 1967 with the express purpose of integrating southern prep schools. The foundation recruited male and eventually female African American and other minority students, helped them select and apply to boarding schools across the south, and paid their tuition. Between 1967 and 1975, the foundation assisted 142 students in gaining admission to and attending 22 southern prep schools in North Carolina, Virginia, Alabama, Florida, and Mississippi. Ebony magazine published an article in 1975 about the program, quoting Mrs. Forsyth as saying "I don't know how I came by the idea, but I remember remarking to a friend that it seemed as though the only thing in this country not yet integrated was the Southern, white prep schools and that I'd sure like to take a crack at it." 9 Her son had attended a Northern boarding school with students of both races and Mrs. Forsyth felt strongly that integrating the southern prep schools could begin to equalize opportunity beyond the white elite and would help chip away ingrained bigotry. The Stouffer Foundation placed students at roughly ten schools in the first year of the program, performing a much-needed service by connecting black students with the formerly all-white schools. 10

The board of Asheville School was initially reluctant to accept students recruited by an outside group, but by 1967, it had decided to work with the foundation. That spring, anticipating the fall enrollment of Stouffer scholars, the board directed Headmaster Tyrer to remind parents of the school's nondiscrimination policy "in order to avoid any possible disappointments or misunderstandings." Three Stouffer scholars, Oliver Gilbert (Gil) Prince of Atlanta and James Alfred (Al) McDonald and John F. Dupree of Fayetteville, entered Asheville School in the third form, or ninth grade, in the fall of 1967. Prince and McDonald graduated in 1971; Prince earned honors as valedictorian. In his valedictory address, he alluded to both the sheltered nature and the exclusivity of campus life in his own personal experience with the school's character. "I am leaving a world at Asheville School that is confusing: it is ridiculously unreal, but at the same time it is so poignantly realistic that it is frightening." ¹²

By this time, there was a distinct feeling that the school was blossoming into a new version of itself. Tom Daley, that year's salutatorian, expressed the student body's desire to be of the world

report to trustees, Ogden and Arborgast, 70; John L. Tyrer to Spencer McCallie, Headmaster, McCallie School, Chattanooga, September 2, 1966, in Stouffer Foundation Correspondence 1966 folder. No information was located outlining admissions standards of the period.

⁹ Forsyth quoted in "Southerner Aids 140 Black Students," *Ebony*, December 1975, clipping in the Stouffer Files, Asheville School Archives.

¹⁰ Ibid.

¹¹ Minutes of the Asheville School Board Meeting of April 22, 1967, in the bound volume of Board Minutes October 1964 through October 1972, Asheville School Archives.

¹² Tom Marberger, "The End of the Old Order," *Achievement* (Spring 2016), 26-36.

National Register of Historic Places Continuation Sheet

Section number 8 Page 12

Asheville School, Additional Doc.
Name of Property
Buncombe County, NC
County and State
96000614
NR Reference Number

and not separated from it in the bubble of campus. His speech is quoted in alumnus Tom Marberger's 2016 article "The End of the Old Order," published in Achievement, the school's magazine.

"I believe that one of the most important accomplishments of our class is that we have helped bring about the demise of the old Asheville School and have initiated the work of the new school. We are the turning point at which the bitter negativism of the past three classes at the failure of the school to catch up with the present fades, and at which a new optimism, born of hope and understanding, has begun to pervade the school." ¹³

Tyrer agreed that the school was changing, stating in a letter to Ann Forsyth in 1970 that "Asheville School, happily, is a much different school as a result of the inclusion in our student body of these outstanding young black boys."14

Minority students, however, had more candid assessments of the program, many of which were expressed years later. Tyrer issued a questionnaire in 1994 to the school's Stouffer Foundation students, perhaps in anticipation of the twentieth anniversary of the school's integration. While grateful for the opportunity and the financial support, minority students recalled incidents of abuse, stereotyping, and ridicule from white classmates, parents, and some of the faculty. One of the first three African American students, Frank Dupree, did not return after his ninth-grade year; he experienced physical abuse during his year at Asheville School. Given Tyrer's sunny assessment of integration at Asheville School, many of these transgressions must have gone on without his knowledge. 15

The transformation of Asheville School from an exclusive enclave for the sons of the established and the wealthy into a school that accepts boys and girls, boarders and day students, and students of diverse backgrounds took time. Tyrer's overseeing of integration in 1967 was a significant step, but the process continued with the acceptance of girls in the fall of 1972. Girls initially attended as day students only; female boarders were first accepted in 1986 and a girl's dormitory, Kehaya House, built in 1990. Tyrer also oversaw a campus master planning process and subsequent significant upgrade of facilities, adding the athletic center that enhanced the sports program and turning the old gym and pool building into a theater, art department, and music rooms. Tyrer remained headmaster until 1992.

The school has seen two more headmasters since Tyrer's tenure, William Peebles, headmaster from 1992 until 2002 and Archibald Montgomery since 2002. Since 2000 and under a new campus

¹³ Ibid.

¹⁴ John L. Tyrer to Ann Forsyth, September 29, 1970, Stouffer Foundation Files, Asheville School

¹⁵ On minority student assessments of their time at the school, see responses to "A Questionnaire for Stouffer Scholars," Stouffer Foundation Files, Asheville School Archives; Levin, 112.

National Register of Historic Places

Continuation Sheet

Asheville School, Additional Doc.
Name of Property
Buncombe County, NC
County and State
96000614
NR Reference Number

Section number 8 Page 13

master plan, a focus to house more faculty resulted in construction of a new street lined with duplexes and single-family dwellings. The Paulson Outdoor Center, which includes a log cabin and sheltered climbing wall, represents the continued importance of the mountaineering program started in the 1960s.16

 $^{^{16}}$ Billy Peebles, "Campus News: Two New Faculty Homes Built (Two More in the Works)," *Achievement* (Spring 2001), 6; "Mountaineering" page www.ashevilleschool.org.

National Register of Historic Places Continuation Sheet

Section number 9 Page 14

Asheville School, Additional Doc.
Name of Property
Buncombe County, NC
County and State
96000614
NR Reference Number

Section 9: BIBLIOGRAPHY

Secondary Sources

Levin, Steve. *Amid Rugged Mountains: The Asheville School Centennial History*, 1900-2000. Asheville: The Asheville School, 1999.

"Campus News: Two New Faculty Homes Built (Two More in the Works)." Achievement (Spring 2001), 6.

Bowers, Sybil Argintar and Donna Lewis. "Asheville School." National Register of Historic Places nomination. 1996. On file at the North Carolina Historic Preservation Office, Raleigh.

"Bromley House dedicated in honor of Ron and Dell Bromley." Achievement (Winter 2006-2007), 24.

Marberger, Tom. "The End of the Old Order." *Achievement* (Spring 2016), 26-37.

-----. "Troubled Times Amid Rugged Mountains." *Achievement* (Spring 2014), 26-36.

Ogden, Rosemary, and Virginia L. Arbogast. Asheville School: An Informal History, 1900-1975. N.p., n.d.

Peebles, Billy. "Campus News: Two New Faculty Homes Built (Two More in the Works)." *Achievement* (Spring 2001).

Primary Sources

Trustees Reports. Archives, Skinner Library, Asheville School.

Stouffer Foundation Correspondence, Box RG-1. Archives, Skinner Library, Asheville School.

Library Conversion from Memorial Dining Hall. Skinner Library Renovation, Box RG-34. Archives, Skinner Library, Asheville School.

National Register of Historic Places Continuation Sheet

Section number Photographs Page 15

Asheville School, Additional Doc.
Name of Property
Buncombe County, NC
County and State
96000614
NP Peference Number

Photographs

The following information applies to all nomination photographs.

Name of Property: Asheville School (Additional Documentation)

City: Asheville

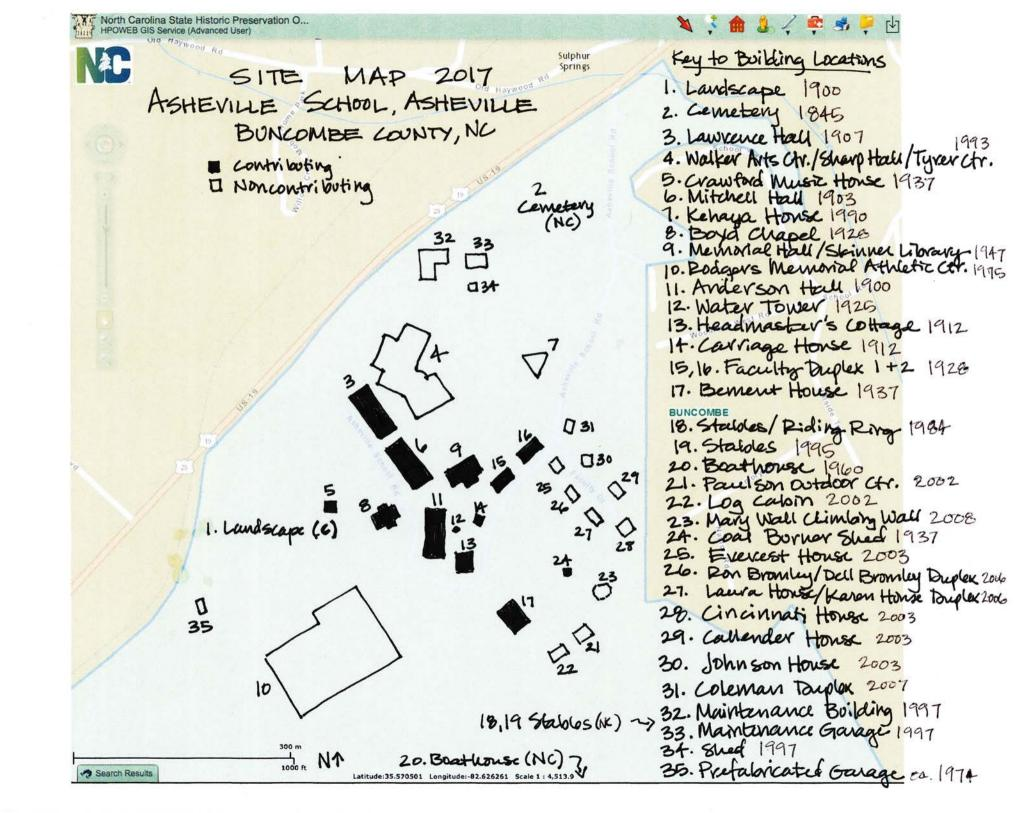
County: Buncombe County State: North Carolina

Photographer: Cynthia de Miranda Date Photographed: December 13, 2016

Location of digital images on CD: NC HPO, Raleigh, NC

- 1. Memorial Hall façade, view to NE
- 2. Memorial Hall rear elevation, view to SW
- 3. Memorial Hall northwest elevation, view to SW
- 4. Memorial Hall reading room interior, view to NW
- 5. Rogers Memorial Athletic Center, southeast side and rear elevations, view to N
- 6. Paulson Outdoor Center and Log Cabin, view to SW
- 7. Mary Wall Climbing Wall, view to NE
- 8. Coal burner shed, view NE
- 9. Laura House and Karen House Duplex and Ron Bromley and Dell Bromley Duplex, view to NW
- 10. Johnson House, view to E
- 11. Maintenance Building and Maintenance Garage, view to NE
- 12. Shed, view to E
- 13. Prefabricated Garage, view to N































National Register of Historic Places Memo to File

Correspondence

The Correspondence consists of communications from (and possibly to) the nominating authority, notes from the staff of the National Register of Historic Places, and/or other material the National Register of Historic Places received associated with the property.

Correspondence may also include information from other sources, drafts of the nomination, letters of support or objection, memorandums, and ephemera which document the efforts to recognize the property.

UNITED STATES DEPARTMENT OF THE INTERIOR NATIONAL PARK SERVICE

NATIONAL REGISTER OF HISTORIC PLACES EVALUATION/RETURN SHEET

REQUESTED ACTION: NOMINATION			
PROPERTY Asheville School NAME:			
MULTIPLE NAME:			
STATE & COUNTY: NORTH CAROLINA, B	uncombe		
DATE RECEIVED: 4/29/96 DATE OF 16TH DAY: 5/30/96 DATE OF WEEKLY LIST:	DATE OF PENDING LIST: 5/14/96 DATE OF 45TH DAY: 6/13/96		
REFERENCE NUMBER: 96000614			
NOMINATOR: STATE			
REASONS FOR REVIEW:			
COMMENT WAIVER: N	DD: N PROGRAM UNAPPROVED: N NATIONAL: N		
RETURNREJECT	T 6/3/96 DATE		
ABSTRACT/SUMMARY COMMENTS: Entered in National			
RECOM./CRITERIA			
REVIEWERD	DISCIPLINE		
TELEPHONED	DATE		
DOCIMENTATION see attached comment	s V/N see attached SLR V/N		



North Carolina Department of Cultural Resources

James B. Hunt Jr., Governor Betty Ray McCain, Secretary Division of Archives and History Jeffrey J. Crow, Director

April 9, 1996

Carol Shull, Keeper
National Register of Historic Places
National Park Service
U.S. Department of the Interior
Post Office Box 37127
Washington, D.C. 20013-7127



Re: Asheville School, Asheville, Buncombe County

Dear Ms. Shull:

Enclosed is the nomination for the above-referenced property to be listed in the National Register of Historic Places.

We trust you will find the nomination to be in order. If you have any questions, please contact Linda Harris Edmisten at 919/733-6545.

Sincerely,

Jeffrey J. Crow

State Historic Preservation Officer

JJC/ant

Enclosures



UNITED STATES DEPARTMENT OF THE INTERIOR NATIONAL PARK SERVICE

NATIONAL REGISTER OF HISTORIC PLACES EVALUATION/RETURN SHEET

Requested Action:	Additional Documentation				
Property Name:	Asheville School				
Multiple Name:			and an analysis of the state of		
State & County:	NORTH CAROLINA, Buncombe				
Date Rece 11/26/20		List: Date of 16th Day: 12/26/2018	Date of 45th Day: 1/10/2019	Date of Weekly List:	
Reference number:	AD96000614	,	THE STATE WHITE WAS A STATE OF THE STATE OF	A CONTRACTOR OF THE PROPERTY O	
Nominator:		han	A COLOUR STATES TOWNSHITTING CONTROL AND INCOME.	27/27/10	
Reason For Review	:				
X Accept	Return	Reject 12/	19/2018 Date		
Abstract/Summary Comments:	Updates the resource count to reflect changes since he original nomination; changes period of significance to reflect the continuing significance of the school.				
Recommendation/ Criteria	Accept additional documen	tation			
Reviewer _ Jim Ga	bbert	Discipline	Historian		
Telephone (202)3	54-2275	Date	No. 4		
DOCUMENTATION: see attached comments : No see attached SLR : No					

If a nomination is returned to the nomination authority, the nomination is no longer under consideration by the National Park Service.





North Carolina Department of Natural and Cultural Resources

State Historic Preservation Office

Ramona M. Bartos, Administrator

Governor Roy Cooper Secretary Susi H. Hamilton Office of Archives and History Deputy Secretary Kevin Cherry

November 19, 2018

Joy Beasley, Keeper National Register of Historic Places National Park Service U.S. Department of the Interior 1849 C Street NW, Mail Stop 7228 Washington, DC 20240

Re: Bethlehem Baptist Church – Hertford County

Cleveland School - Rowan County

College Heights Historic District – Durham County

Madison-Derr Iron Furnace – Lincoln County Stamey Company Store – Cleveland County

West Fork Pigeon River Pratt Truss Bridge - Haywood County

Asheville School (Additional Documentation) - Buncombe County

Clinton Commercial Historic District (Additional Documentation) - Sampson County

The Meadows (Boundary Decrease) – Henderson County

Dear Ms. Beasley:

Enclosed are the nominations for the above-referenced properties to be listed in the National Register of Historic Places. All of the nominations are full digital submissions. The enclosed disks each contain the true and correct copy of their above-referenced nomination. The North Carolina State Historic Preservation Office received only one notarized owner objection for the College Heights Historic District (Durham County, NC) nomination. We included a digitized copy of that correspondence on the disk with the PDF of the College Heights nomination.

We trust you will find the nominations to be in order. If you have any questions, please contact our National Register Coordinator, Jenn Brosz, at (919) 814-6587, or jenn.brosz@ncdcr.gov.

Sincerely,

Dr. Kevin Cherry

State Historic Preservation Officer

KC/jrb: enclosures