


Form No. 10-301a (Pev. 10-7.)

> UNITED STATES DEPARTMENT OF THE INTERIOR NATIONAL PARK SERVICE

NATIONAL REGISTER OF HISTORIC PLACES PROPERTY PHOTOGRAPH FORM



SEE INSTRUCTIONS IN HOW TO COMPLETE NATIONAL REGISTER FORMS TYPE ALL ENTRIES ENCLOSE WITH PHOTOGRAPH

1	NAME				
	HISTORIC				
	AND/OR COMMON Hadland Fishing Camp				
2	LOCATION				
	CITY.TOWN Town of La Pointe	VICINITY OF	соилтү Ashland	STATE Wisconsin	
3	PHOTO REFERENCE			×.	
	PHOTO CREDIT Herschel L. D. Parnes		date of рното 1975		
	NEGATIVE FILED AT State Historical Society	of Wisconsin,	Madison	-	
4	IDENTIFICATION				

DESCRIBE VIEW, DIRECTION, ETC. IF DISTRICT, GIVE BUILDING NAME & STREET

PHOTO NO. 1 of 5

View from South of gill net winders



Form No. 10-301a (Pev. 10-7 +)

> UNITED STATES DEPARTMENT OF THE INTERIOR NATIONAL PARK SERVICE

NATIONAL REGISTER OF HISTORIC PLACES **PROPERTY PHOTOGRAPH FORM**

FOR NPS I	JSE ON	ILY		
Strage to				
RECEIVED		JAN	15	1977
DATE ENT	COCD	AL	IG 18	1977

SEE INSTRUCTIONS IN HOW TO COMPLETE NATIONAL REGISTER FORMS TYPE ALL ENTRIES ENCLOSE WITH PHOTOGRAPH

1 NAME		
HISTORIC		
AND/OR COMMON Hadland Fishing Camp		
2 LOCATION		
CITY, TOWNVICINITY OF Town of La Pointe	соиту Ashland	STATE Wisconsin
3 PHOTO REFERENCE		
PHOTO CREDIT Herschel L. D. Parnes	DATE OF РНОТО 1975	
NEGATIVE FILED AT State Historical Society of Wisconsin,	Madison	
4 IDENTIFICATION		
DESCRIBE VIEW DIRECTION ETC. IE DISTRICT GIVE BUILDING NAME	& STREET	PHOTO NO. 2 of 5

View of Storage Shed from the South

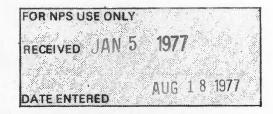
Ildg. T



Form No. 10-301a (Pev. 10-7'+)

UNITED STATES DEPARTMENT OF THE INTERIOR NATIONAL PARK SERVICE

NATIONAL REGISTER OF HISTORIC PLACES PROPERTY PHOTOGRAPH FORM



SEE INSTRUCTIONS IN HOW TO COMPLETE NATIONAL REGISTER FORMS TYPE ALL ENTRIES ENCLOSE WITH PHOTOGRAPH

1	NAME			
	HISTORIC			
	AND/OR COMMON Hadland Fishing Camp			
2	LOCATION			
	CITY.TOWNVICINITY C Town of La Pointe		COUNTY shland	STATE Wisconsin
3	PHOTO REFERENCE			
	PHOTO CREDIT Herschel L. D. Parnes		date of photo 1975	
	NEGATIVE FILED AT State Historical Society of Wisconsin	n, Madison		
4	IDENTIFICATION		A. J	
	DESCRIBE VIEW, DIRECTION, ETC. IF DISTRICT, GIVE BUILDING NA	ME & STREET		PHOTO NO. 3 of 5

View from East of former main cabin of the camp



Form No. 10-301a (Pev. 10-7'+) P. 12.29.16

UNITED STATES DEPARTMENT OF THE INTERIOR NATIONAL PARK SERVICE

NATIONAL REGISTER OF HISTORIC PLACES PROPERTY PHOTOGRAPH FORM

FOR NPS USE ONLY		
RECEIVED JAN 5	1977	
DATE ENTERED	AUG 18	1977

SEE INSTRUCTIONS IN HOW TO COMPLETE NATIONAL REGISTER FORMS TYPE ALL ENTRIES ENCLOSE WITH PHOTOGRAPH

1	NAME
---	------

HISTORIC

AND/OR COMMON Hadland Fishing Camp

LOCATION			
CITY.TOWN	VICINITY OF	COUNTY	STATE
Town of La Pointe		Ashland	Wisconsin

PHOTO REFERENCE

Herschel L. D. Parnes

DATE OF PHOTO 1975

NEGATIVE FILED AT

State Historical Society of Wisconsin, Madison


IDENTIFICATION

DESCRIBE VIEW, DIRECTION, ETC. IF DISTRICT, GIVE BUILDING NAME & STREET

View from S.E. of cabin with vertical log front and back.

PHOTO NO.4 of 5

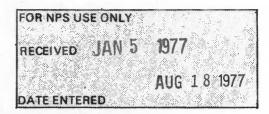
Ruildens A



Form No. 10-301a (Pev. 10-7'+)

> UNITED STATES DEPARTMENT OF THE INTERIOR NATIONAL PARK SERVICE

NATIONAL REGISTER OF HISTORIC PLACES PROPERTY PHOTOGRAPH FORM



SEE INSTRUCTIONS IN HOW TO COMPLETE NATIONAL REGISTER FORMS TYPE ALL ENTRIES ENCLOSE WITH PHOTOGRAPH

HISTORIC

AND/OR COMMON Hadland Fishing (amp		
2 LOCATION			
CITY, TOWN Town of La Pointe	VICINITY OF	COUNTY Ashland	STATE Wisconsin
3 PHOTO REFER	ENCE		
PHOTO CREDIT Herschel L. D. Pa	rnes	DATE OF РНОТО 1975	
NEGATIVE FILED AT State Historical	Society of Wisconsin, Mad	ison	

4 IDENTIFICATION

DESCRIBE VIEW, DIRECTION, ETC. IF DISTRICT, GIVE BUILDING NAME & STREET

View from S.E. of Log Cabin

PHOTO NO. 5 of 5

Alds.