

Photo #4: C.J.Howe Bldg., Brownsville, OR. Earliest known photo of Brownsville, ca. 1870. Negative at Linn County Museum, Brownsville. iew looks southwest down Main What is today Spaulding Ave. in front of barn and now site of Howe bldg. Moyer House in upper right hand corner.

APR 1 1980 JAN 2 9 1980

Howe (C.J.) Building
104 Spaulding
Brownsville, Linn County, Oregon
1 of 8 - earliest known photo of
Brownsville, c. 1870

Photographer unknown, 1870

Linn County Historical Museum Brownsville, OR 97327



Building, Brownsville, OR.
Negative available Linn
County Museum, Brownsville.
Date unknown. View of what
is today Spaulding Ave.,
looking east. These bldgs.
burned, 1919. Howe bldg.
to be built on lot at lower
right hand corner.


Photograph #3: C.J. Howe

JAN 2 9 1980

Howe (C.J.) Building
104 Spaulding
Brownsville, Linn Co, Oregon
2 of 8 - historic view of Spauld
ing Avenue before 1919 fire

Photographer Unknown, c. 1909

Linn County Historical Museum Brownsville, OR 97327



Photograph #1: C.J. Howe
Building, Brownsville,
Oregon. ca, 1909.
Negative available at Linn
County Museum, Brownsville.
View looks south and southeast. Main St. runs S;
Spaulding East.

JAN 23 1980

Howe (C.J.) Building
104 Spaulding
Brownsville, Linn Co, Oregon
3 of 8 - historic view, c. 1909
from southeast
APR | 1980

Photographer unknown, c. 1909

Linn County Historical Museum Brownsville, OR 97327



Photograph #2: C.J.Howe
Building, Brownsville,
Oregon, 1915.
Negative available at Linn
County Museum, Brownsville.

View looks east on Main St. Howe Bldg. just right of center. Wooden structures

center. Wooden structures behind (i.e.garage) burned 1919.

APR | 1980

JAN 2 9 1980

-19/5-

BULLDING

Howe (C.J.) Building

IUE,

104 Spaulding Brownsville, Linn County, Oregon 4 of 8 - historic view, c. 1915

from northeast

Photographer unknown, c. 1915

Linn County Historical Museum Brownsville, OR 97327



Photo #5: C.J.Howe Bldg., Brownsville, OR. Davenport photographer and owner. . View ĺooks southeast towards building, 1979. Intersection Main runs south; Spaulding uns east.

JAN 2 9 1980

Howe (C.J.) Building 104 Spaulding Brownsville, Linn Co, Oregon 5 of 8 - building from southeast APR | 1980 Davenhousen Associates photo, 1979


104 Spaulding

Brownsville, OR 97327 SPAULDING AT MAIN BROWNSVILLE ONEGON

BULL & GENNY DAGENPORT

OWNERS = DAVENHOUSER ASSOCIATES PROPERTY INVESTMENTS 104 SPAULDING P.O. BOX 1441

BROWNSVILLE, OREGON




Howe (C.J.) Building
104 Spaulding
Brownsville, Linn Co, Oregon
6 of 8 - east elevation

Davenhousen Assoc. photo, 1979

104 Spaulding
Brownsville, OR 97327

JAN 2 9 1980

503/747-41



HISTORIC
C.J. HOWE BUILDING
BROWNSVILLE, OR

Howe (C.J.) Building
104 Spaulding
Brownsville, Linn Co, Oregon
7 of 8 - north (rear) elevation
APR 1 1980

Davenhousen Assoc. photo, 1979 _ 104 Spaulding Brownsville, OR 97327

JAN 2 9 1980



Photo #6: C.J.Howe Bldg., Brownsville, OR. Davenport photographer and owner. 1979 view looks northwest and across street to reveal

1979 view looks northwest and across street to reveal nature of district. Street is Main St.

. APR 1 1980 JAN 2 9 1980

Howe (C.J.) Building
104 Spaulding
Brownsville, Linn Co, Oregon
8 of 8 - view of site, building
on the right

Davenhousen Assoc, photo, 1979 104 Spaulding Brownsville, OR 97327

VIEW OF DOWNTOWN BROWNSVILLE
FROM SIDE OF C.J. HOWE
BUILDING __ MAIN STREET.

P.O. BOX 441 BROWNSVILLE, OR.