

UNITED STATES DEPARTMENT OF THE INTERIOR NATIONAL PARK SERVICE

NATIONAL REGISTER OF HISTORIC PLACES PROPERTY PHOTOGRAPH FORM

FOR NPS USE ONLY RECEIVED APR 3 0 1975 JUN 2 0 1975 DATE ENTERED	FOR NPS U	SE ONI	Y.			
	RECEIVED	APR :	30	1975		. •
				UN 2	0 1975	5

SEE INSTRUCTIONS IN HOW TO COMPLETE NATIONAL REGISTER FORMS TYPE ALL ENTRIES ENCLOSE WITH PHOTOGRAPH

1	NAME
	HISTORIC

Clay County Courthouse

AND/OR COMMON

2 LOCATION

CITY, TOWN Green Cove Springs__VICINITY OF

COUNTY Clay

Clav

STATE Florida

3 PHOTO REFERENCE

PHOTO CREDIT Clay County Historical Society DATE OF PHOTO January, 1975

NEGATIVE FILED AT Clay County Historical Society, P.O.Box 892, Green Cove Springs, Florida

IDENTIFICATION

DESCRIBE VIEW, DIRECTION, ETC. IF DISTRICT, GIVE BUILDING NAME & STREET

PHOTO NO. 1


main facade, north elevation

56



UNITED STATES DEPARTMENT OF THE INTERIOR NATIONAL PARK SERVICE

NATIONAL REGISTER OF HISTORIC PLACES PROPERTY PHOTOGRAPH FORM



SEE INSTRUCTIONS IN HOW TO COMPLETE NATIONAL REGISTER FORMS TYPE ALL ENTRIES -- ENCLOSE WITH PHOTOGRAPH

1 NAME

HISTORIC Clay County Courthouse

AND/OR COMMON

2 LOCATION

PHOTO REFERENCE

PHOTO CREDIT Clay County Historical Society DATE OF PHOTO April, 1975

NEGATIVE FILED AT Clay County Historical Society

IDENTIFICATION

DESCRIBE VIEW, DIRECTION, ETC. IF DISTRICT, GIVE BUILDING NAME & STREET

РНОТО NO. 2

South side of courthouse showing additions on east and west


#2006

INT: 2983-75



UNITED STATES DEPARTMENT OF THE INTERIOR NATIONAL PARK SERVICE

NATIONAL REGISTER OF HISTORIC PLACES PROPERTY PHOTOGRAPH FORM



SEE INSTRUCTIONS IN HOW TO COMPLETE NATIONAL REGISTER FORMS TYPE ALL ENTRIES -- ENCLOSE WITH PHOTOGRAPH

1 NAME

HISTORIC Clay County Courthouse

AND/OR COMMON

2 LOCATION

CITY.TOWN Green Cove Springs-VICINITY OF Clay COUNTY Florida STATE

PHOTO REFERENCE

PHOTO CREDIT Clay County Historical Society DATE OF PHOTO April, 1975

NEGATIVE FILED AT Clay County Historical Society

IDENTIFICATION

DESCRIBE VIEW, DIRECTION, ETC. IF DISTRICT, GIVE BUILDING NAME & STREET


PHOTO NO.

3

One-story addition made to courthouse in 1959

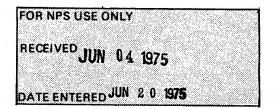
View from west

INT: 2983-75



> UNITED STATES DEPARTMENT OF THE INTERIOR NATIONAL PARK SERVICE

NATIONAL REGISTER OF HISTORIC PLACES PROPERTY PHOTOGRAPH FORM



SEE INSTRUCTIONS IN HOW TO COMPLETE NATIONAL REGISTER FORMS TYPE ALL ENTRIES -- IENCLOSE WITH PHOTOGRAPH

1 NAME

HISTORIC Clay County Courthouse

AND/OR COMMON

2 LOCATION

CITY, TOWN Green Cove Springs_VICINITY OF Clay COUNTY Florida STATE

3 PHOTO REFERENCE

PHOTO CREDIT Clay County Historical Society DATE OF PHOTO April, 1975

NEGATIVE FILED AT Clay County Historical Society

IDENTIFICATION

DESCRIBE VIEW, DIRECTION, ETC. IF DISTRICT, GIVE BUILDING NAME & STREET

Main entrance to 1928 east addition

#4066

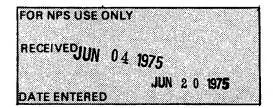
PHOTO NO.

4



> UNITED STATES DEPARTMENT OF THE INTERIOR NATIONAL PARK SERVICE

NATIONAL REGISTER OF HISTORIC PLACES PROPERTY PHOTOGRAPH FORM



SEE INSTRUCTIONS IN HOW TO COMPLETE NATIONAL REGISTER FORMS TYPE ALL ENTRIES -- ENCLOSE WITH PHOTOGRAPH

1 NAME

HISTORIC Clay County Courthouse

AND/OR COMMON

2 LOCATION

CITY TOWN Green Cove Springs, VICINITY OF Clay COUNTY Florida STATE

PHOTO REFERENCE

PHOTO CREDIT Clay County Historical Society DATE OF PHOTO April, 1975

NEGATIVE FILED AT Clay County Historical Society

IDENTIFICATION

DESCRIBE VIEW, DIRECTION, ETC. IF DISTRICT, GIVE BUILDING NAME & STREET PHOTO NO.

Main stairhall showing double stairs which rise to the 5 ^{CO}urtroom

5026

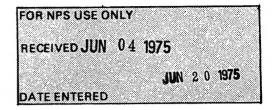
INT: 2983-75



UNITED STATES DEPARTMENT OF THE INTERIOR NATIONAL PARK SERVICE

NATIONAL REGISTER OF HISTORIC PLACES **PROPERTY PHOTOGRAPH FORM**

0.40



SEE INSTRUCTIONS IN HOW TO COMPLETE NATIONAL REGISTER FORMS TYPE ALL ENTRIES -- ENCLOSE WITH PHOTOGRAPH

1 NAM	E		
HISTORIC	Clay County Courthouse		
AND/OR C	OMMON '		
2 LOCA	ATION		
CITY, TOW	N Green Cove Springs VICINITY OF Clay	COUNTY Florida STATE	
3 PHO	TO REFERENCE		
PHOTO CR	EDIT Clay County Historical Society	DATE OF PHOTO April, 1975	
NEGATIVE	FILED AT Clay County Historical Society		
4 IDEN	TIFICATION		
DESCRIBE	VIEW, DIRECTION, ETC. IF DISTRICT, GIVE BUILDING NAME & STREET	ΡΗΟΤΟ ΝΟ.	
М	lain entrance, north elevation	6	
-1	F6026	INT: 2983-75	