

Fort Dilts

Bowman County, North Dakota

Photo credit: Kurt P. Schweigert

Date of photo: October, 1979

Location of negative: State Historical Society of North Dakota

Liberty Memorial Building

Bismarck, ND 58505

Interpretive marker on site

Photo 1 of 6

SEP 1 0 1980



Photo credit: Kurt Schweigert Date of photo: October, 1979

Location of negative: State Historical Society of North Dakota

Liberty Memorial Building

Bismarck, ND 58505

Remains of sod breastwork in southwestern part of enclosure, from NE

Photo 2 of 6



NOV 1 0 1980




Photo credit: Kurt P. Schweigert

Date of photo: October, 1979

Location of negative: State Historical Society of North Dakota

Liberty Memorial Building

Bismarck, ND 58505

Military gravestone of Corporal Jefferson Dilts on supposed grave in western portion of breastwork.

Photo 3 of 5



Photo credit: Kurt P. Schweigert Date of photo: October, 1979

Location of negative: State Historical Society of North Dakota Liberty Memorial Building

Bismarck, ND 58505

Fort Dilts Site from the north

Photo 4 of 6

SEP 1 0 1980

Alone 1 o




Photo credit: Anonymous, U.S. Agriculture Stabilization and Conservation Service

Date of photo: Unknown, ca. 1965
Location of negative: State Historical Society of North Dakota Liberty Memorial Building

SEP 1 0 1980

Bismarck, ND 58505

Aerial photo of site and surrounding area.

Photo 5 of 6

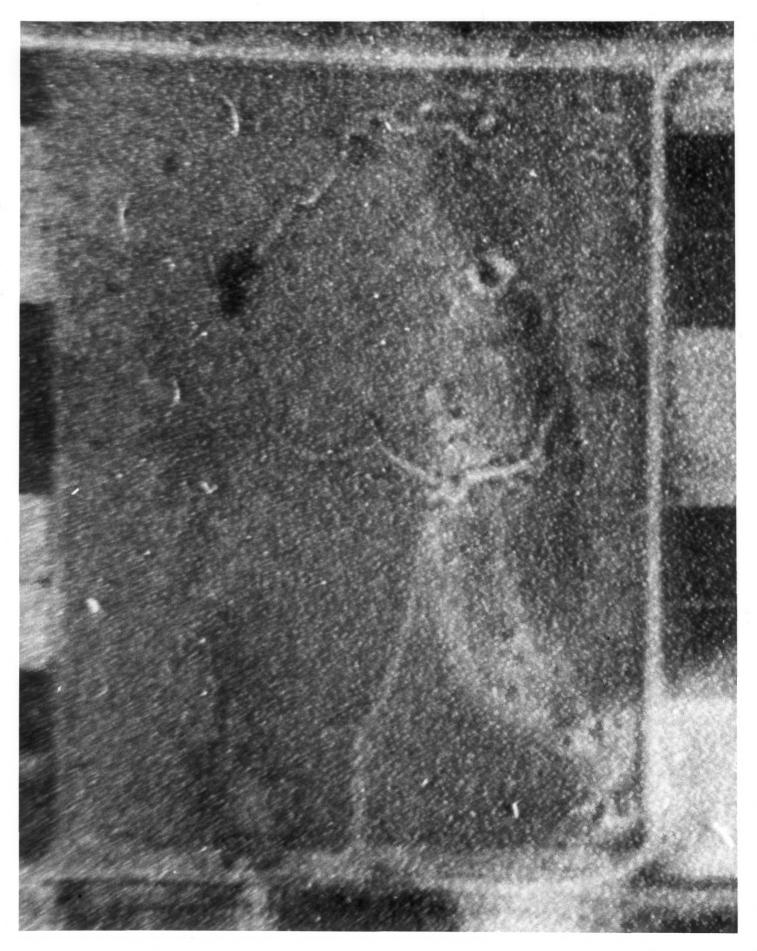


Photo credit: Anonymous, U.S. Agriculture Stabilization and Conservation Service

Date of photo: Unknown, 1965

Location of negative: State Historical Society of North Dakota Liberty Memorial Building Bismarck, ND 58505

SEP 1 0 1980

Aerial photo of site, enlarged, showing defensive breastwork, interpretive marker, and trail of wagon ruts into the enclosure.

Photo 6 of 6