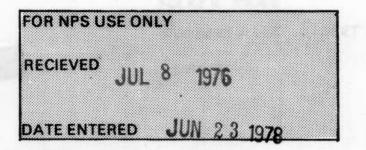


#### UNITED STATES DEPARTMENT OF THE INTERIOR NATIONAL PARK SERVICE

#### NATIONAL REGISTER OF HISTORIC PLACES PROPERTY PHOTOGRAPH FORM



SEE INSTRUCTIONS IN HOW TO COMPLETE NATIONAL REGISTER FORMS TYPE ALL ENTRIES ENCLOSE WITH PHOTOGRAPH					
1 NAME HISTORIC	Rucker House			Ø	
AND/OR COM	MON Cedar Grove				
2 LOCAT	ION				
CITY, TOWN	Ruckersville		STATE Georgia	COUNTY Elbert	
3 РНОТС	DREFERENCE David J. Kam:	insky	DATE OF PHOTO	March, 1975	
NEGATIVE FILE	EDAT Department	of Natural Resourc	es		

## **IDENTIFICATION**

DESCRIBE VIEW, DIRECTION, ETC. IF DISTRICT, GIVE BUILDING NAME & STREET PHOTO NO. 19 Wallpaper fragments above fireplace in south bedroom, second floor. Co



UNITED STATES DEPARTMENT OF THE INTERIOR NATIONAL PARK SERVICE

# NATIONAL REGISTER OF HISTORIC PLACES PROPERTY PHOTOGRAPH FORM

FOR NPS US	EONLY			
RECEIVED	m 8-	1976		
DATE ENTER	ED		23.15	


SEE INSTRUCTIONS IN HOW TO COMPLETE NATIONAL REGISTER FORMS TYPE ALL ENTRIES -- ENCLOSE WITH PHOTOGRAPH

1	NAME			
	HISTORIC RuckersHouse			1
	AND/OR COMMON Cedar Grove	-		
2	CITY. TOWN Ruckersville	VICINITY OF	COUNTY Elberta	state Georgia
3	PHOTO CREDIT David J. Kam NEGATIVE FILED AT Department	insky of Natural Reso		ғрното March, 1975
4	<b>IDENTIFICATION</b> DESCRIBE VIEW, DIRECTION, ETC. IF DISTRI Wallpaper fragments, ha			PHOTO NO. 2 96



> UNITED STATES DEPARTMENT OF THE INTERIOR NATIONAL PARK SERVICE

## NATIONAL REGISTER OF HISTORIC PLACES PROPERTY PHOTOGRAPH FORM



NAME			
HISTORIC Rucker House	15		1
AND/OR COMMON Cedar Grove	· · · · · · · · · · · · · · · · · · ·		
LOCATION			
CITY, TOWN RuckersvilleVICINITY OF	Georgia	STATE	Elbertounty
PHOTO REFERENCE	A magnet part Acado		
PHOTO CREDIT David J. Kaminsky	5 . C	DATE OF PHOTO	March, 1975
NEGATIVE FILED AT Department of Natural Re	sources		


South side elevation, showing patterning in end chimney.



UNITED STATES DEPARTMENT OF THE INTERIOR NATIONAL PARK SERVICE

#### NATIONAL REGISTER OF HISTORIC PLACES PROPERTY PHOTOGRAPH FORM

JENTIFICATION



SEE INSTRUCTIONS IN HOW TO COMPLETE NATIONAL REGISTER FORMS TYPE ALL ENTRIES -- ENCLOSE WITH PHOTOGRAPH


1 NAME				
HISTORIC Rucker House				
AND/OR COMMON Cedar Grove	-15-			
2 LOCATION	X			
CITY, TOWN Ruckersville	VICINITY OF	Georgia	STATE	COUNTY Elbert
3 PHOTO REFERENCE PHOTO CREDIT David J. Kamin	sky		DATE OF PHOTO	March, 1975
NEGATIVE FILED AT Department o	f Natural Resou	irces		
IDENITIEICATION				

DESCRIBE VIEW, DIRECTION, ETC. IF DISTRICT. GIVE BUILDING NAME & STREET PHOTO NO. East front facade and south side elevation, showing projecting wing addition at northeast corner.



> UNITED STATES DEPARTMENT OF THE INTERIOR NATIONAL PARK SERVICE

#### NATIONAL REGISTER OF HISTORIC PLACES PROPERTY PHOTOGRAPH FORM



SEE INSTRUCTIONS IN HOW TO COMPLETE NATIONAL REGISTER FORMS TYPE ALL ENTRIES -- ENCLOSE WITH PHOTOGRAPH

HISTORIC	Rucker House		
AND/OR COMM	ON Cedar Grove		4
LOCAT	ION	· · · · ·	
CITY, TOWN	RuckersvilleVICINITY OF	Georgia	Elbert COUNTY
РНОТО	REFERENCE		
PHOTO CREDIT	David J. Kaminsky	DATE OF PHOTO	March, 1975
NEGATIVE FILE	DAT Department of Natural Resou	irces	

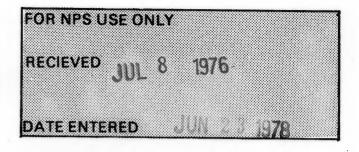
Interior first story, south room looking south at mantel

J96



> UNITED STATES DEPARTMENT OF THE INTERIOR NATIONAL PARK SERVICE

## NATIONAL REGISTER OF HISTORIC PLACES PROPERTY PHOTOGRAPH FORM



SEE INSTRUCTIONS IN HOW TO COMPLETE NATIONAL REGISTER FORMS TYPE ALL ENTRIES -- ENCLOSE WITH PHOTOGRAPH

1	NAME HISTORIC Rucker House	<u>a</u>				ġ
	AND/OR COMMON Cedar Grove	, seller				
2	LOCATION CITY. TOWN Ruckersville	VICINITY OF	Georgia	STATE	COUNTY Elbert	
3	PHOTO CREDIT David J. Kaminsky NEGATIVE FILED AT Department of Nat	tural Resour	ces	DATE OF PHOTO	March, 1975	

# **IDENTIFICATION**

DESCRIBE VIEW, DIRECTION, ETC. IF DISTRICT, GIVE BUILDING NAME & STREET

Interior of projecting wing addition at northeast corner.

PHOTO NO. 646