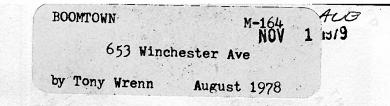




BOOMTOWN M-164 NOV 1 1979 653 Winchester Ave by Tony Wrenn August 1978 9990







KA164 1300M TOWN HIS DIC 4125 RALFIGH ST by try Strenn nyost 1978 0 CO 152 On



EN MILLY BOOM TOWN HIS DIS. CRAWFORD WOOLEN MILL by trong Evrenn angust 1978 959B




XA164 BOOMATOWAI HISTORIC Dist Chawford Cashmen mill by tony When argunt 1978



M 164 BOOM TOWN HIS DIS CRAWFORD WOOLEN MILL by tony were august 19.78



BOOMTOWN M-164 535 W King St (CVRR Station) NOV 1 1979 by Tony Wrenn August 1978 0 5 0 8

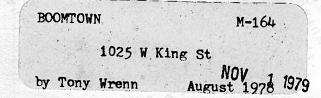


C. V. & M. RAILROAD DEPOT. [From a Photograph by C. C. Bennet, Martinsburg.] BOOMTOWN M-164 535 W King St (CVRR Station) NOV 1 1979 by Tony Wrenn August 1978 G ! S L



BOOMTOWN M-164 1007 W King St NOV 1 1979 by Tony Wrenn August 1978









209 Porter Ave NOV 1 1979

M-164

by Tony Wrenn August 1978



BOOMTOWN

M-164

Co. d

Power Station/Generators (along Porter Ave) NOV 1 1979

by Tony Wrenn August 1978

NOTE: Four levels of multipaned sash, panelled and corbeled brickwork and smokestack.




NOV 1 1979

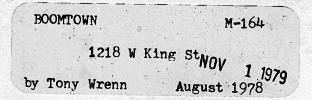
BOOMTOWN M-164 American Horticultural Distributor (Miller Avenue)

by Emory Kemp August 1978












BOOMTOWN M-164 1201 W King St NOV 1 1979

by Tony Wrenn August 1978





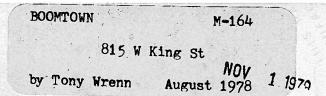


BOOMTOWN M-164 1101 W King St NOV 1 1979 by Tony Wrenn August 1978



BOOMTOWN M-164 816 W King St (Commanding View) -side:south NOV 1 1979 by Tony Wrenn August 1978



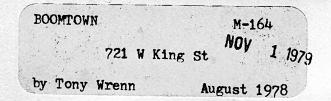




BOOMTOWN M-164 805 W King St NOV 1 1979 by Tony Wrenn August 1978

804B







BOOMTOWN M-164 719 W King St by Tony Wrenn August 1978 1979



L

M-164

717 W King St NOV 1 1970 by Tony Wrenn August 1978



BOOMTOWN M-164 703-705 W King St NOV 1 1979 by Tony Wrenn August 1978



BOOMTOWN NOV-164 1 1979 709-711 W King St by Tony Wrenn August 1978



604 W King SNOV

M-164

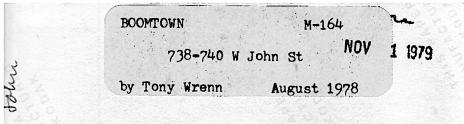
by Tony Wrenn August 1978

NOTE: Closed pediment portico with paired posts, neck moldings & stepped capitals; sidelights over panels and full transom.



BOOMTOWN NOV 1 19791-164 516-520 W King St by Tony Wrenn August 1978







BOOMTOWN NUV 1 1979 729 W John St

by Tony Wrenn August 1978

I

0 5-0 0

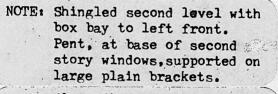
to cu. John



NUV 1 1979-164

706 W John St

by Tony Wrenn August 1978



Above the second story window is a gabled hood with lancet arched soffit, support; ed on large plain brackets.



130003 2 0. 00

NOV 1 1979

BOOMTOWN

M-164

Kilbourne Knitting Machine Co

by Tony Wrenn August 1978



M-164

Intersection of West Virginia Av and Faulkner Ave-looking northeast

by Don C Wood June 1979

NOV 1 1979



NOV 1 1979

BOOMTOWNM-164Kilbourne Knitting Machine Co
(West John St & CVRR)by Emory KempAugust 1978



BOOMTOWNM-164400 block of Faulkner Ave(looking northwest from the inter-
section of W South St-west side)by Don C WoodJune 1979June 19791979

NOTE: 431-433 Faulkner Ave is the brick structure (one window and white porch railing is showing) on the far left.



BOOMTOWN

M-164

400 block of Faulkner Ave (looking north from the 2nd Ave intersection-western side) by Don C Wood June 1979

NOV 1 1979

NOTE: 431-433 Faulkner Ave is the dark two-story structure on the far right.



BOOMTOWN M-164 400 block of Faulkner Ave (looking north from the 2nd Ave intersection-eastern side) by Don C Wood June 1979

NOV 1 1979



BOOMTOWN

M-164

400 block of Faulkner Ave (looking north from the 2nd Ave) intersection-western side by Don C Wood June 1979

NOV 1 1979



BOOMTOWN

M-164

400 block of Faulkner Ave (looking west from the intersection of W South Street-western side) by Don C Wood June 1979

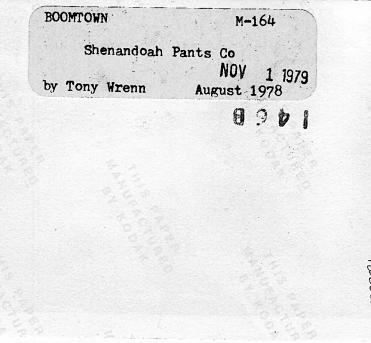
NOV 1 1979

NOTE: 435 Faulkner Ave is the twostory, white frame house on the far right; 431-433 is barely visible on the margin.



BOOMTOWN M-164 Garages along NOV 1 1979 Shenandoah Place by Tony Wrenn August 1978





John at CURR



BOOMTOWN M-164 Sheandoah Pants Co NOV 1 1979 (from an old print) by Tony Wrenn August 1978

0

252

we

CURR trae



MIGY BOIM TOWN HIS DIS CRAWFORD WOOLEN MILL by tony when august 1978

NOTE: Indicative of early construction; stone first level and paneled brick second level.



DUDAL TOWN MARTINSBURG HISTORIC DISTRICT. 310-312 S. RALeich St. MILY Nov 1980 FRANOS Ruth 5018



FOOM TOWN MARTINSBUR 6. HISTORIC DISTRICT. 304-306 S. RALEIGH. St. MIG \$ NOV 1980 FRANCes Ruth 5018



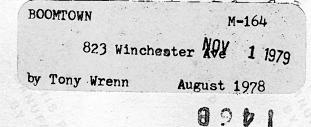
BOOMTOWN M-164 1020 Winchester Ave NOV 1 1979 by Tony Wrenn August 1978

990

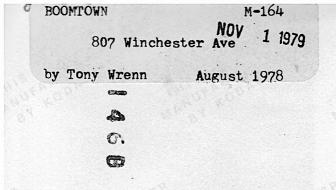


BOOMTOWN M-164 NOV 1 1979 904 Winchester Ave by Tony Wrenn August 1978











BOOMTOWN NOV^{M-164}1979 806 Winchester Ave by Tony Wrenn August 1978

8961

VE



BOOMTOWN 750 Winchester Avenue (Wellers' Tavern) by Tony Wrenn August 1978

NOTE: Porch ceiling coffered with patterned tin and hanging chain fixture.



(BOOMI			NUV	¥-1979
(4)	750 Winchester Avenue (Wellers' Tavern) by Tony Wrenn August 1978				
2040					
whiches ter	NOTE:	stone	e pedest	pping.	Cast elec-
0 000	PAPEN PACTOR PACTOR PACTOR		*		

.



791-W

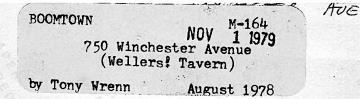
BOOMTOWN

750 Winchester WOund 1979 (Wellers' Taven)

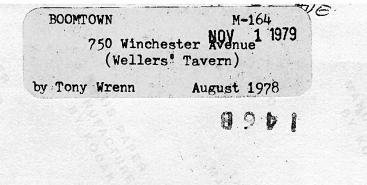
by Tony Wrenn August 1978

NOTE: Surviving lamp fixture to side of ceiling.












BOOMTOWN 750 Winchester Avenue (Wellers' Tavern)

by Tony Wrenn August 1978

NOTE: Gambrel roofed patent stone house (right) on Berry St.







BOOMTOWN

733-733¹/₂-735 Winchester Ave

A ABUT

by Tony Wrenn

•••• •••

50

August 1978

M-164



BOOMTOWN

NOV M-164979

711 Winchester Ave

by Tony Wrenn

August 1978



BOOMTOWN M-164 606 Winchester NOV 1 1979 by Tony Wrenn August 1978



BOOMTOWN NUV M-164 500 Winchester Ave (left) 504-506 Winchester Ave (right) by Tony Wrenn August 1978



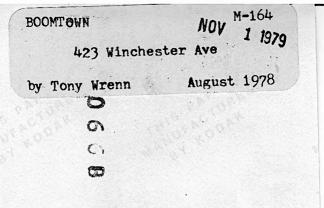
BOOMTOWN NOV 1 1979 M-164 442 Winchester Ave by Tony Wrenn August 1978

STURE

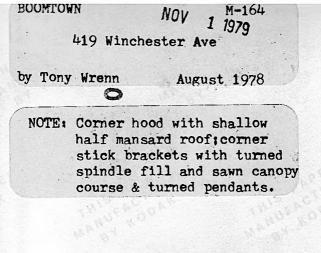


BOOMTOWN 436-438 Winchester Ave 1 1979 by Tony Wrenn August 1978

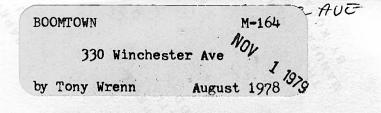






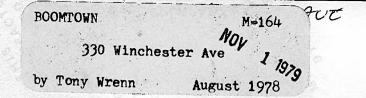




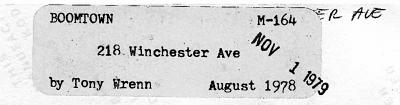


NOTE: Brick 1¹/₂ story,gable roofed outbuilding with interior end chimney. Appears to be older than the house.

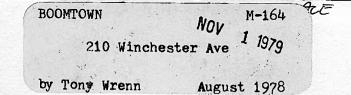














BOOMTOWN NGW164 1979 ARCO Gasoline Station (Winchester at Wilson)

by Tony Wrenn August 1978

99



BOOMTOWN M-164 500 block of Virginia Ave (looking northwest from intersection with W Addition Street) by Don C Wood June 1979 NOV 1 1979

NOTE: 523 Virginia Ave is obscured by the trees on the far-left.



BOOMTOWN M-164 500 block of Virginia Ave (looking south from near intersection of W South St-eastern side) by Don C Wood June 1979

NOV 1 1979

NOTE: 514 Virginia Ave is the 5th house from the left; gable ornament that is full from returns to peak is visible.



BOOMTOWN M-164 400 block of Virginia Ave (looking east from mid-block of W South Street-eastern side) by Don C Wood June 1979

NOV 1 1979



BOOMTOWN

M-164

400 block of Virginia Ave (looking south from mid-block; eastern side-W South St crosses near trees at right) NOV 1 1979 by Don C Wood June 1979

NOTE: 422 Virginia Ave is the 2nd house from the left; 424 is the 3rd-behind picket fence.



BOOMTOWN

400 block of Virginia Ave (looking south from mid-block; eastern side-W South St crosses near trees at right) NOV 1 1979 by Don C Wood June 1979

M-164

NOTE: 422 Virginia Ave is the 4th house from the left; 424 is the 5th one.



Boomtown Martinsburg HistoRic District O 5-31 5. Raleigh St. MI64 Nov 1980 FRANCES Ruth



5010 Borntown martinsbung Histolic District 531 5. RALEigh St. 101164 Nor1980 Francis Ruth



Broom town Martinelung Histolic DistRict 505-507 5. PAleigh M16 4 Nov 1980 Froman Rath



50 Bountown MARtiNsburg HistoRie District 501 3. RAleigh MILE NOV 1.980 SPEANCES RUTH



Boom town Martinsburg. HistoRic DistRict 5-01 S. RAleigh M16\$ Nov-1980 Frances Ruth



Brantown MARTINSburg Historic District 413 S. RALEigh MILIS Nov 1980 FRANCES Ruth



Borrantown Martinsburg Historie District HIS S. RAlsigh 7×16\$ Nov 1980 France Rath




Boomtown Martinsburg Historic District HI2 5. Raligle FRANCES MILL Nov 1980 Ruth



2 Test Doomtown MARHINSburg Historic District 410 S. RAlsigh St. M 16 3 Nov 1980 Mana Rath



Boomtown MARTINSburg Historic District 410 5. RAIEigh 5t M 16 % Nor 1980 FRance Ruth



BOOM TOWN MARTINSBURG HISTORIC DISTRICT 327 S. RALEIGH ST DETAIL OF PORCH MIGH Nov 1980 FRANces Ruth 5018



BOOMTOWN MARTINSBURG HISTORIC PISTRICT 327 S. RALEIGH ST MIBH NOV 1850 FRANCES RUTH



PO ON TOWN. MORTINSBURG HISTORIC BISTRICT 314-316 S. RALEIGH St MIGH NOV 1980 FRANCES RUTH



5010 BOWNS. TOWN MARTINSBURD HISTORIC DISTRICT 314- S. RALEIGH St 3/6 FRANCES RUTH. m164 NOV 1980



POWM TOWN MARTINSBURE HISTORIC PISTRICT. 311-313 S, RHLEIGH St

MI6 NOV 1980 FRANCES RUTH