


> UNITED STATES DEPARTMENT OF THE INTERIOR NATIONAL PARK SERVICE

NATIONAL REGISTER OF HISTORIC PLACES PROPERTY PHOTOGRAPH FORM



SEE INSTRUCTIONS IN HOW TO COMPLETE NATIONAL REGISTER FORMS TYPE ALL ENTRIES -- ENCLOSE WITH PHOTOGRAPH

HISTORIC

NAME

Tippecanoe Battlefield State Memorial

AND/OR COMMON

Tippecanoe Battlefield

2 LOCATION

	CITY, TOWN	VICINITY OF	COUNTY	STATE
		Battle Ground	Tippecanoe	Indiana
3	PHOTO REFI	ERENCE		
	PHOTO CREDIT	Joseph Scott Mendinghall	DATE OF PHOTO January	, 1975
	NEGATIVE FILED AT	Historic Sites Survey, National Par Washington, D.C. 20240	k Service, 1100 L S	treet NW.,
	IDENITICA	TIONI		

IDENTIFICATION

DESCRIBE VIEW, DIRECTION, ETC. IF DISTRICT, GIVE BUILDING NAME & STREET


PHOTO NO.

The Harrison Monument, southwest view, looking northeast.



> UNITED STATES DEPARTMENT OF THE INTERIOR NATIONAL PARK SERVICE

NATIONAL REGISTER OF HISTORIC PLACES PROPERTY PHOTOGRAPH FORM



SEE INSTRUCTIONS IN HOW TO COMPLETE NATIONAL REGISTER FORMS TYPE ALL ENTRIES ENCLOSE WITH PHOTOGRAPH				
NAME				
IISTORIC	Tippecanoe Battlefield State	Memorial		
ND/OR COMMON	Tippecanoe Battlefield State	Memorial		
LOCATION				
TTY, TOWN	VICINITY OF Battle Ground	соимту Tippecanoe	STATE Indiana	
PHOTO REFE	RENCE			
HOTO CREDIT	Joseph Scott Mendinghall	DATE OF PHOTO	January, 1975	
EGATIVE FILED AT	Historic Sites Survey, Nation Washington, D.C. 20240	al Park Service, 1	100 L Street NW.,	
	ISTORIC ND/OR COMMON LOCATION ITY, TOWN PHOTO REFE HOTO CREDIT	NAME ISTORIC Tippecanoe Battlefield State ND/OR COMMON Tippecanoe Battlefield State LOCATION ITY. TOWN DESCRIPTION PHOTO REFERENCE HOTO CREDIT Joseph Scott Mendinghall Historic Sites Survey, Nation	NAME ISTORIC Tippecanoe Battlefield State Memorial ND/OR COMMON Tippecanoe Battlefield State Memorial .OCATION Tippecanoe Battlefield State Memorial .OCATION	

IDENTIFICATION

DESCRIBE VIEW, DIRECTION, ETC. IF DISTRICT, GIVE BUILDING NAME & STREET


PHOTO NO.

The Harrison Monument, viewed from the Tippecanoe Museum, looking south.



> UNITED STATES DEPARTMENT OF THE INTERIOR NATIONAL PARK SERVICE

NATIONAL REGISTER OF HISTORIC PLACES PROPERTY PHOTOGRAPH FORM



SEE INSTRUCTIONS IN HOW TO COMPLETE NATIONAL REGISTER FORMS TYPE ALL ENTRIES -- IENCLOSE WITH PHOTOGRAPH

1	NAME				
	HISTORIC	Tippecanoe Battlefield State Mer	norial		
	AND/OR COMMON	Tippecanoe Battlefield			
2	LOCATION				
	CITY, TOWN	VICINITY OF Battle_Ground	county Tippecanoe	STATE Indiana	
3 :	PHOTO REFI	ERENCE			
	PHOTO CREDIT	Joseph Scott Mendinghall	DATE OF PHOTO Ja	anuary, 1975	
	NEGATIVE FILED AT	Historic Sites Survey, National Washington, D.C. 20240	Park Service, 110	0 L Street NW.,	
4	IDENTIFICA	TION			

DESCRIBE VIEW, DIRECTION, ETC. IF DISTRICT, GIVE BUILDING NAME & STREET


PHOTO NO.

Panoramic view of the battlefield, looking west.



> UNITED STATES DEPARTMENT OF THE INTERIOR NATIONAL PARK SERVICE

NATIONAL REGISTER OF HISTORIC PLACES PROPERTY PHOTOGRAPH FORM



-	SEE INSTRUCTIONS IN HOW TO COMPLETE NATIONAL REGISTER FORMS TYPE ALL ENTRIES IENCLOSE WITH PHOTOGRAPH					
1	NAME					
	HISTORIC	Tippecanoe Battlefield State M	emorial			
	AND/OR COMMON	Tippecanoe Battlefield				
2	LOCATION					
	CITY, TOWN	VICINITY OF Battle Ground	COUNTY Tippecanoe	STATE Indiana		
3	PHOTO REF	ERENCE				
PHOTO CREDIT Joseph Scott Mendinghall DATE OF PHOTO January, 1975				uary, 1975		
	NEGATIVE FILED AT	Historic Sites Survey, Nationa Washington, D.C. 20240	l Park Service, 1100) L Street NW.,		

IDENTIFICATION DESCRIBE VIEW, DIRECTION, ETC. IF DISTRICT, GIVE BUILDING NAME & STREET


PHOTO NO.

View of the marshlands, looking northeast.



> UNITED STATES DEPARTMENT OF THE INTERIOR NATIONAL PARK SERVICE

NATIONAL REGISTER OF HISTORIC PLACES PROPERTY PHOTOGRAPH FORM



SEE INSTRUCTIONS IN HOW TO COMPLETE NATIONAL REGISTER FORMS	
TYPE ALL ENTRIES IENCLOSE WITH PHOTOGRAPH	

1.1	101	2	01	0
- 17	IST	U	n I	L

NAME

Tippecanoe Battlefield State Memorial

AND/OR COMMON

Tippecanoe Battlefield

2 LOCATION

	CITY, TOWN	VICINITY OF Battle Ground	COUNTY Tippecanoe	STATE Indiana
3 :	PHOTO REFI			
	PHOTO CREDIT	Joseph Scott Mendinghall	DATE OF PHOTO	January, 1975
-	NEGATIVE FILED AT	Historic Sites Survey, National Par Washington, D.C. 20240	ck Service, 110	00 L Street NW.,

IDENTIFICATION

DESCRIBE VIEW, DIRECTION, ETC. IF DISTRICT, GIVE BUILDING NAME & STREET


PHOTO NO.

Prophet's Rock, looking northwest.



> UNITED STATES DEPARTMENT OF THE INTERIOR NATIONAL PARK SERVICE

NATIONAL REGISTER OF HISTORIC PLACES PROPERTY PHOTOGRAPH FORM



SEE INSTRUCTIONS IN HOW TO COMPLETE NATIONAL REGISTER FORMS TYPE ALL ENTRIES -- IENCLOSE WITH PHOTOGRAPH


1. NAME			
HISTORIC	Tippecanoe Battlefield State Me	emorial	
AND/OR COMMON			
	Tippecanoe Battlefield		
2 LOCATION	J		
CITY, TOWN	VICINITY OF	COUNTY	STATE
	Battle Ground	Tippecanoe	Indiana
B. PHOTORE	FERENCE		
PHOTO CREDIT	Joseph Scott Mendinghall	DATE OF PHOTO Ja	nuary, 1975
NEGATIVE FILED AT	Historic Sites Survey, National Washington, D.C. 20240	Park Service, 1100	L Street NW.,
IDENTIFIC	ATION		
IDENTIFIC	ATION		
DESCRIBE VIEW, DIRE	CTION, ETC. IF DISTRICT, GIVE BUILDING NAME & STREET		PHOTO NO.

Guest Center, looking east.



> UNITED STATES DEPARTMENT OF THE INTERIOR NATIONAL PARK SERVICE

NATIONAL REGISTER OF HISTORIC PLACES PROPERTY PHOTOGRAPH FORM



	SEE IN	NSTRUCTIONS IN HOW TO COMPLETE TYPE ALL ENTRIES ENCLO		
-1	NAME HISTORIC	Tippecanoe Battlefield State Me	emorial	
	AND/OR COMMON	Tippecanoe Battlefield		
2	LOCATION			
	CITY, TOWN	VICINITY OF Battle Ground	COUNTY Tippecanoe	state Indiana
3 -	PHOTO REFI	ERENCE		
	PHOTO CREDIT	Joseph Scott Mendinghall	DATE OF PHOTO	January, 1975
	NEGATIVE FILED AT	Historic Sites Survey, Nationa Washington, D.C. 20240	l Park Service, 1	100 L Street NW.,

4 IDENTIFICATION

DESCRIBE VIEW, DIRECTION, ETC. IF DISTRICT, GIVE BUILDING NAME & STREET


PHOTO NO.

The museum building, looking south.



> UNITED STATES DEPARTMENT OF THE INTERIOR NATIONAL PARK SERVICE

NATIONAL REGISTER OF HISTORIC PLACES PROPERTY PHOTOGRAPH FORM




SEE	INSTRUCTIONS IN HOW TO COMPLETE TYPE ALL ENTRIES IENCLO	NATIONAL REGISTER SE WITH PHOTOGRAP	FORMS
1 NAME			
HISTORIC	Tippecanoe Battlefield State Me	emorial	
AND/OR COMMON	Tippecanoe Battlefield		
2 LOCATION			
CITY, TOWN	VICINITY OF Battle Ground	county Tippecanoe	STATE Indiana
3 PHOTO REF	ERENCE		
PHOTO CREDIT	Joseph Scott Mendinghall	ДАТЕ ОГ РНОТО Јал	nuary, 1975
NEGATIVE FILED AT	Historic Sites Survey, National Washington, D.C. 20240	Park Service, 110) L Street NW.,
4 IDENTIFICA	ATION		
DESCRIBE VIEW, DIRECT	TION, ETC. IF DISTRICT, GIVE BUILDING NAME & STREET		PHOTO NO.

Former boys residence, visitors accommodations, building looking east.



> UNITED STATES DEPARTMENT OF THE INTERIOR NATIONAL PARK SERVICE

NATIONAL REGISTER OF HISTORIC PLACES **PROPERTY PHOTOGRAPH FORM**



SEE INSTRUCTIONS IN HOW TO COMPLETE NATIONAL REGISTER FORMS TYPE ALL ENTRIES -- ENCLOSE WITH PHOTOGRAPH

NAME

HISTORIC

Tippecanoe Battlefield State Memorial

AND/OR COMMON

Tippecanoe Battlefield

LOCATION

CITY, TOWN

VICINITY OF

Battle Ground

PHOTO REFERENCE

January, 1975 Joseph Scott Mendinghall DATE OF PHOTO PHOTO CREDIT

Historic Sites Survey, National Park Service, 1100 L Street NW., NEGATIVE FILED AT Washington, D.C. 20240

IDENTIFICATION

DESCRIBE VIEW, DIRECTION, ETC. IF DISTRICT, GIVE BUILDING NAME & STREET

PHOTO NO.

STATE

Indiana

Former residence of the summer camp director, looking northwest.


COUNTY

Tippecanoe



> UNITED STATES DEPARTMENT OF THE INTERIOR NATIONAL PARK SERVICE

NATIONAL REGISTER OF HISTORIC PLACES PROPERTY PHOTOGRAPH FORM



SEE INSTRUCTIONS IN HOW TO COMPLETE NATIONAL REGISTER FORMS TYPE ALL ENTRIES -- IENCLOSE WITH PHOTOGRAPH

1	NAME HISTORIC	Tippecanoe Battlefield State Memorial				
	AND/OR COMMON	Tippecanoe Battlefield				
2	LOCATION					
	CITY, TOWN	VICINITY OF Battle .Ground	county Tippecanoe	STATE Indiana		
3	PHOTO REF	ERENCE				
	PHOTO CREDIT	Joseph Scott Mendinghall	DATE OF PHOTO Ja	anuary, 1975		
	NEGATIVE FILED AT	Historic Sites Survey, National H Washington, D.C. 20240	Park Service, 1100) L Street NW.,		
A	IDENTIFICA	TION				

DESCRIBE VIEW, DIRECTION, ETC. IF DISTRICT, GIVE BUILDING NAME & STREET

PHOTO NO.

View of unclutivated farmlands, looking southeast.