

Ft. SNOLLING, MINN.

# From Round Hower facing West : The articlery Backacks (1904)

Photo: Minn. Historical Society



Ft. SNELLING, Minn. OFFICERS QUARTERS. BLDG. 160 (1880) NPS PHOTO: MARILYNN LAREW, 1977



Ft. SNELLING, Minn.

OFFICERS' QUARTERS, BLDG. 157, C. 1905 FRONT (WEST) ELEVATION

NPS PILOTO: MARILYNN LAREW, 1977



Ft. SNELLING, MINN. OFFILEDS QUARTERS BLDG. 154 (1879) NPS PHOTO: MARILYNN LAREW, 1977



Ft. SNELLING, MINN. OFFICERS QUARTERS, BLDG. 153 (1892) NPS PHOTO: MARILYNN LAREW, 1977



F4. SNELLING, MINN. QUARTEE MASTER STORES, BLDG. 22 (1878) NPS PHOTO: MARILYNN LAREW, 1977



FA. SNELLING, MIND.

HORSE BARNS, L TOR, BLDGS 30, 29, 28, 27 (19047 NPS PHOTO: MARILY NN LAREW, 1977



Ft. SNELLING, Minn.

PX + Gym, BLD6. 53 (1903)

NPS PHOTO: MARILYNIN LAREW, 1977



F. SNELLING, Minn. NCO QUARTERS, BLDG. 63, 1879 NPS PHOTO: MARILYNN LAREW, 1977



Ft. SNELLING, MINN. BACHELOR OFFICERS QUARTERS, BLDG.63 C. 1879 NPS PHOTO: MARILYNN LAREN, 1977



Ft. SNELLING, Minn. Firchouse, BLDG. 64 NPS PHOTO: MARILYNN LAREW, 1977




FJ. SNELLING, Minn. PRESENT FIRE DEpt., FORMER (1891) GUAR DHOUSE BLDG.65 NPS PHOTO: MARILY UN LAREW, 1977



FI. SNELLING, MINN.

### BARRACKS, BLDG. 102, FRONT (WEST) ELEVATION

NPS PHOTO: MARILYNN LAREW, 1977



Ft. SNELLING, MIMM. BARRACKS, BLDG. 102, REAR (EAST) ELENA TION

NPS PHOTO: MARILYNN LAREW, 1917



#### UNITED STATES DEPARTMENT OF THE INTERIOR NATIONAL PARK SERVICE

## NATIONAL REGISTER OF HISTORIC PLACES PROPERTY PHOTOGRAPH FORM

FORN	IPS USE	ONLY		
RECIE	VED			
DATE	ENTERE	D		

### SEE INSTRUCTIONS IN HOW TO COMPLETE NATIONAL REGISTER FORMS TYPE ALL ENTRIES -- ENCLOSE WITH PHOTOGRAPH

FORT SNELLING		
on Fort Snelling		
ON		- Sala
St. Paul	state Minnesota	COUNTY
REFERENCE		
Minnesota Historical Society AT St. Paul, Minnesota	<b>DATE OF PHOTO</b> Confirmed	May 1975
	Fort Snelling ION ION St. Paul REFERENCE Minnesota Historical Society DAT	Fort Snelling ION ION St. Paul REFERENCE Minnesota Historical Society DATE OF PHOTO Confirmed DATE

DESCRIBE VIEW, DIRECTION, ETC. IF DISTRICT. GIVE BUILDING NAME & STREET Vicinity of Old Camp COldwater to possible archeological depression. Subject is six feet tall. Facing south.



> UNITED STATES DEPARTMENT OF THE INTERIOR NATIONAL PARK SERVICE

# NATIONAL REGISTER OF HISTORIC PLACES PROPERTY PHOTOGRAPH FORM

Facing east to Steamboat Landing, Fort Snelling.

FOR NF	'S USE	ONLY		
RECIEV				
MECIEV	ED			
DATE E	NTERE	D		

#### SEE INSTRUCTIONS IN HOW TO COMPLETE NATIONAL REGISTER FORMS TYPE ALL ENTRIES -- ENCLOSE WITH PHOTOGRAPH

1	NAME			5	100
	HISTORIC FORT	SNELLING		at at	
	AND/OR COMM	on Fort Snelling			
2	LOCATI	ION			2
	CITY, TOWN	St. Paul	VICINITY OF	state Minnesota	COUNTY
3	РНОТО	REFERENCE			
	PHOTO CREDIT	Minnesota Historio AT St. Paul, Minneso		<b>DATE OF PHOTO</b> Confirmed May	1975
4		FICATION	GIVE BUILDING NAME & STREET		ΡΗΟΤΟ ΝΟ.

GPO 892-454



UNITED STATES DEPARTMENT OF THE INTERIOR NATIONAL PARK SERVICE


# NATIONAL REGISTER OF HISTORIC PLACES PROPERTY PHOTOGRAPH FORM

FOR NPS L	ISE O	NLY		
RECIEVED				
DATE ENT				

### SEE INSTRUCTIONS IN HOW TO COMPLETE NATIONAL REGISTER FORMS TYPE ALL ENTRIES -- ENCLOSE WITH PHOTOGRAPH

NAME			
HISTORIC	FORT SNELLING		
AND/OR COMM			
	Fort Snelling		
LOCAT	ION		
CITY, TOWN	St. Paul	VICINITY OF	STATE Minnesota COUNTY
РНОТС	REFERENCE		
	Minnesota Histor	ical Society	DATE OF PHOTO Confirmed May 1975
NEGATIVE FILE	DAT St. Paul, Minn	esota	

DESCRIBE VIEW, DIRECTION, ETC. IF DISTRICT. GIVE BUILDING NAME & STREET Facing south across Mississippi to Fort Snelling. PHOTO NO.



> UNITED STATES DEPARTMENT OF THE INTERIOR NATIONAL PARK SERVICE

## NATIONAL REGISTER OF HISTORIC PLACES PROPERTY PHOTOGRAPH FORM

FOR NPS	USE C	NLY		
RECIEVE	n'			
ILCILVL	~			
DATE EN	TERED			

### SEE INSTRUCTIONS IN HOW TO COMPLETE NATIONAL REGISTER FORMS TYPE ALL ENTRIES -- ENCLOSE WITH PHOTOGRAPH

1	NAME	
	HISTORIFORT SNELLING	
	AND/OR COMMON Fort Snelling	
2	LOCATION	
	CITY. TOWN St. PaulVICINITY OF STATE Minnesota COUNTY	
3	PHOTO REFERENCE	
	PHOTO CREDIT Minnesota Historical Society DATE OF PHOTO Confirmed May 19	975
	NEGATIVE FILED AT St. Paul, Minnesota	
4	IDENTIFICATION	
	DESCRIBE VIEW, DIRECTION, ETC. IF DISTRICT, GIVE BUILDING NAME & STREET PHOTO NO.	
	Facing northwest to Commissary Warehouse, Fort Snelling. Officer's Quarters a	ibove.

GPO 892-454



> UNITED STATES DEPARTMENT OF THE INTERIOR NATIONAL PARK SERVICE


## NATIONAL REGISTER OF HISTORIC PLACES PROPERTY PHOTOGRAPH FORM

FOR NPS USE	ONLY
RECIEVED	
DATE ENTERE	D

#### SEE INSTRUCTIONS IN HOW TO COMPLETE NATIONAL REGISTER FORMS TYPE ALL ENTRIES -- ENCLOSE WITH PHOTOGRAPH

1 NAME			
HISTORIC	FORT SNELLING		
AND/OR COM	MON Fort Snelling		
2 LOCAT	ION		·
CITY, TOWN	St. Paul	state Minnesota	COUNTY
3 PHOTO	REFERENCE		
PHOTO CREDIT	Minnesota Historical Society	DATE OF PHOTO Confirmed May	1975
NEGATIVE FILE	DAT St. Paul, Minnesota		
4 IDENTI	FICATION		1
DESCRIBE VIEW	N. DIRECTION, ETC. IF DISTRICT, GIVE BUILDING NAME & STREET		PHOTO NO.

Facing north to Hexagonal Tower, Fort Snelling. Officer's Quarters to right.



> UNITED STATES DEPARTMENT OF THE INTERIOR NATIONAL PARK SERVICE


### NATIONAL REGISTER OF HISTORIC PLACES PROPERTY PHOTOGRAPH FORM

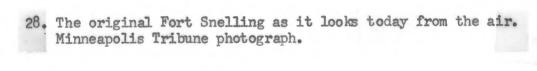
School/Chapel.

FOR NPS L	JSE ONLY	
RECIEVED		
DATE ENTI	PED	


SEE INSTRUCTIONS IN HOW TO COMPLETE NATIONAL REGISTER FORMS TYPE ALL ENTRIES -- ENCLOSE WITH PHOTOGRAPH

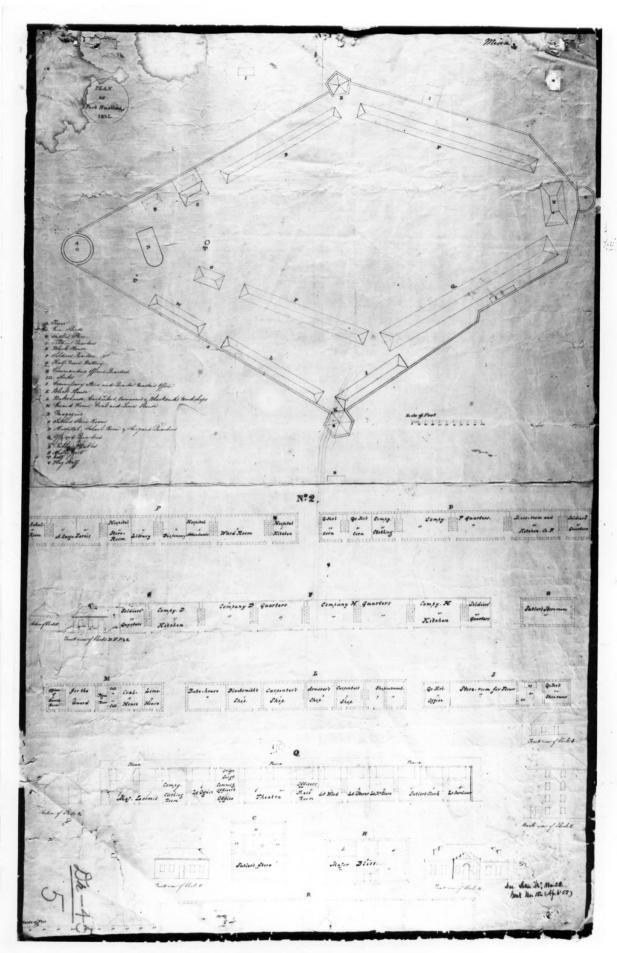
NAME		
HISTORIC	FORT SNELLING	
AND/OR COMM		
	Fort Snelling	
LOCAT	ION	
CITY, TOWN	St. PaulVICINITY OF	STATE Minnesota COUNTY
РНОТО	REFERENCE	
PHOTO CREDIT		DATE OF PHOTO
	Minnesota Historical Society	Confirmed May 1975
NEGATIVE FILE	St. Paul, Minnesota	





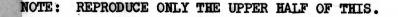






#### Plan of Fort Snelling, Minnesota, in 1835. Army and

Air Force Collections, National Archives.






750-1 1-83 1 -FOS martin an



#### Round Tower from Powder Magazine

Fort Snellin



Fort Snelling, Minnesota, at the junction of the Mississippi and Minnesota Rivers. Photograph taken in 1880's by W. H. Illingworth of St. Paul, Minnesota. Collections of the Library of Congress.



> UNITED STATES DEPARTMENT OF THE INTERIOR NATIONAL PARK SERVICE

## NATIONAL REGISTER OF HISTORIC PLACES PROPERTY PHOTOGRAPH FORM

FOR NPS	USE ON	LY	
RECIEVE	)		
DATE EN	FRED		

SEE INSTRUCTIONS IN HOW TO COMPLETE NATIONAL REGISTER FORMS TYPE ALL ENTRIES -- ENCLOSE WITH PHOTOGRAPH

NAME		
HISTORIC FORT SNELLING		
AND/OR COMMON Fort Snelling		
LOCATION		
CITY. TOWNVICINITY OFVICINITY OF	STATE Minnesota	COUNTY
PHOTO REFERENCE		
PHOTO CREDIT Minnesota Historical Society	DATE OF PHOTO CO	nfirmed May 1975
NEGATIVE FILED AT St. Paul, Minnesota		

DESCRIBE VIEW, DIRECTION, ETC. IF DISTRICT, GIVE BUILDING NAME & STREET PHOTO NO. Facing northwest across Taylor Avenue to one section of Officer's Row



UNITED STATES DEPARTMENT OF THE INTERIOR NATIONAL PARK SERVICE


# NATIONAL REGISTER OF HISTORIC PLACES PROPERTY PHOTOGRAPH FORM

FOR NPS U	SE ON	Y.		
RECIEVED				
(indexes)				
DATE ENTE				

### SEE INSTRUCTIONS IN HOW TO COMPLETE NATIONAL REGISTER FORMS TYPE ALL ENTRIES -- ENCLOSE WITH PHOTOGRAPH

HISTORIC FORT	SNELLING			
AND/OR COMM	Fort Snelling			
LOCAT	ION			
CITY, TOWN	St. Paul	VICINITY OF	STATE Minnesota	COUNTY
рното	REFERENCE	8		
PHOTO CREDIT	Minnesota Hist	torical Society	DATE OF PHOTO conf	irmed May, 1975
NEGATIVE FILE	DAT St. Paul, Mini	nesota		

DESCRIBE VIEW, DIRECTION, ETC. IF DISTRICT, GIVE BUILDING NAME & STREET PHOT Facing east to front entrance, 1884, Department of Dakota Headquarters



Painting by J.C. Wild showing Fort Snelling in Minnesota as it appeared in 1844.

River coming in from left was then St. Peter's, now the Minnesota River, with the Mississippi River at right. Fike's Island (foreground) was named for Zebulon Pike, better known for Pike's Peak in Colorado.

Fort Snelling, situated near Minneapolis, is currently (1967) undergoing reconstruction to restore it to its original appearance. 67-3553