

Photo #1 of 4

Redick Tower (D009: 2-23) 1504 Harney Omaha, Douglas Co., Nebr.

Photo by Lynn Meyer Omaha City Planning Dept. Summer, 1980.

View of the south front facade, looking northeast

Property RE	DICK TOWER
Location 150	4 HARNEY STREET
Photographer	LYNN METER
Location of Negative	Planning Department
View LOOK	ING N.E.
Photo No	Taken SLIMMER 1980




Photo #2 of 4

in.

Redick Tower (D009: 2-25) 1504 Harney Omaha, Douglas, Co., Nebr.

Photo by Lynn Meyer Omaha City Planning Dept. Summer, 1980

Detail view of the upper floors, looking northeast

Bronartu KEL	DICK TOWER
Location 150	FHARNEY STREET
	TNN MEYER
of Negative	Planning Department
View DETAIL	OF UPPER FLOORS
Photo No.	Taken SUMMER 1980






Photo #3 of 4

Redick Tower (D009: 2-25) 1504 Harney Omaha, Douglas Co., Nebr.

Photo by Lynn Meyer Omaha City Planning Dept. Summer, 1980.

Detail view at the south entrance surround, looking north.






Photo # 4 of 4

Redick Tower (D009: 2-25) 1504 Harney Omaha, Douglas Co., Nebr.

Photo by Lynn Meyer Omaha City Planning Dept. Summer, 1980.

Terra Cotta detail at the cornice of the storefront level, looing north above parking entrance.