1507

United States Department of the Interior National Park Service

National Register of Historic Places Registration Form

RECEIVED 2280)	
DEC 17 2007		

This form is for use in nominating or requesting determinations for individual properties and district ALS BECKET Structure in How to complete the National Register of Historic Places Registration Form (National Register Bulletin 16A). Complete each item by marking the information requested. If an item does not apply to the property being documented, enter "NA" for the second SERVICE includes and areas of significance, enter only categories and subcategories from the instructions. Place additional entries and narrative items on continuation sheets (NPS Form 10-900a). Use a typewriter, word processor, or computer, to complete all items.

1. Name of Property	
historic name <u>Christian, Daniel and Catherine, House</u>	
other names/site number	
2. Location	
street & number 170 E. 12 th Avenue	not for publication
city or town <u>Eugene</u>	vicinity
state <u>Oregon</u> code <u>OR</u> county <u>Lane</u> code <u>039</u> zip code	97401
3. State/Federal Agency Certification	
nomination request for determination of eligibility meets the documentation standards for in the National Register of Historic Places and meets the procedural and professional requirement Part 60. In my opinion, the property _X meets does not meet the National Register or that this property be considered significant nationally statewide _X_locally.	nts set forth in 36 CFR iteria. I recommend
Signature of certifying official/Title - Deputy SHPO Date Oregon State Historic Preservation Office State or Federal agency and bureau	
4. National Park Service Certification	No
and	
I hereby certify that the property is: Action entered in the National Register See continuation sheet.	Date of
determined eligible for the National RegisterSee continuation sheet.	
determined not eligible for the National Register	
removed from the National Register	
other (explain):	

Lane Co., OR County and State

5. Classification

Ownership of Property (check as many as apply)

- X private ____ public - local ____ public - state public - Federal
- X____building(s) _____ district ____ site structure object

(check only one box)

Name of related multiple property listing (enter "N/A" if property is not part of a multiple property listing)

> _____

> > _____

Residential Architecture of Eugene, Ore. 1850-1950

6. Function or Use

Historic Functions (enter categories from instructions)

DOMESTIC: single dwelling

7. Description

Architectural Classification (Enter categories from instructions)

Classical Revival

Materials (Enter categories from instructions)

foundation: CONCRETE, WOOD walls: WOOD

roof: ASPHALT Other: _____

Narrative Description

(Describe the historic and current condition of the property on one or more continuation sheets)

Category of Property Number of Resources within Property (Do not include previously listed resources in the count) Contributing Noncontributing _____1 buildings 1 _____ sites _____structures _____ objects 1 1 Total Number of contributing resources previously listed in the National Register None **Current Functions** (Enter categories from instructions) DOMESTIC: multiple dwelling -----

8. Statement of Significance

Applicable National Register Criteria (Mark "x" in one or more boxes for the criteria qualifying the property for National Register listing).

- X A Property is associated with events that have made a significant contribution to the broad patterns of our history.
- _____ B Property is associated with the lives of persons significant in our past.
- X C Property embodies the distinctive characteristics of a type, period, or method of construction or represents the work of a master, or possesses high artistic values, or represents a significant and distinguishable entity whose components lack individual distinction.
- _____ D Property has yielded, or is likely to yield, information important in prehistory or history.

Criteria Considerations

(Mark "x" in all the boxes that apply)

Property is:

- _____A owned by a religious institution or used for religious purposes
- <u>X</u> B removed from its original location
- _____C a birthplace or grave
- _____D a cemetery
- _____E a reconstructed building, object, or structure
- _____F a commemorative property
 - G less than 50 years of age or achieved significance Within the past 50 years

Narrative Statement of Significance

(Explain the significance of the property on one or more continuation sheets)

9. Major Bibliographical References

Bibliography (Cite books, articles, and other sources used in preparing the form on one or more continuation sheets) See continuation sheets

Previous documentation on file (NPS):

- ____ preliminary determination of individual listing (36CFR67)
- has been requested
- ____ previously listed in the National Register
- ____ previously determined eligible by the National Register
- designated a National Historic Landmark
- ____ recorded by Historic American Buildings Survey
- recorded by Historic American Engineering Record

Primary location of additional data:

- X State Historic Preservation Office
- ____ Other State agency
- ____ Federal agency
- X Local government
- ____ University
- ____ Other

Name of repository: ____

Areas of Significance (Enter categories from instructions)

COMMUNITY PLANNING AND DEVELOPMENT SETTLEMENT ARCHITECTURE

Period of Significance c. 1855

Significant Dates c. 1855, estimated date of construction

c. 1908, estimated date of relocation

Significant Person (Complete if Criterion B is marked above) N/A

Cultural Affiliation

N/A

Architect/Builder Daniel Christian III, builder (attributed)

Lane Co., OR

County and State

OMB No. 10024-0018

Lane Co., OR	
County and State	

Christian, Daniel and Catherine, House Name of Property

10. Geo	ographical Da	ita		
Acreage	e of Property _	Less than one acre		
	eferences ditional UTM refer	rences on a continuation sheet)		
		4876821	3	
Zone	Easting	Northing	Zone Easting N	lorthing
2			4	
	oundary Descrip the boundaries of	otion f the property on a continuation sheet)		
	y Justification hy the boundaries	s were selected on a continuation sheet)		
<u>11. For</u>	m Prepared E			
name/tit	le <u>Liz Carter,</u>	Historic Preservation Consulting		
organiza	ation		date _July 1, 2007	
street &	number 137	5 E. 22 nd Avenue	telephone <u>(541) 343-649</u>	9
city or to	wn Eugene		state <u>Oregon</u> z	zip code <u>97403</u>
	nal Document	tation vith the completed form:		
	ation sheets			
		(7.5 or 15 minute series) indicati for historic districts and propertie	ng the property's location. s having large acreage or numerous r	esources.
Photogra	aphs: Repres	entative black and white photog	aphs of the property.	
Addition	al items (chec	k with the SHPO or FPO for any	additional items)	
Property	y Owner			
<u>-</u>	**************************************			
name <u>F</u>	Richard Grosso	cup		
street &	number <u>2540</u>	Lincoln Street	telephone <u>(541)</u>	342-8594
city or to	wn <u>Eugene</u>		state <u>OR</u> zi	p code _ 97405

Paperwork Reduction Act Statement: This information is being collected for applications to the National Register of Historic Places to nominate properties for listing or determine eligibility for listing, to list properties, and to amend existing listings. Response to this request is required to obtain a benefit in accordance with the National Historic Preservation Act, as amended (16 U.S.C.460 et seq.).

Estimated Burden Statement: Public reporting burden for this form is estimated to average 18.1 hours per response including time for reviewing instructions, gathering and maintaining data, and completing and reviewing the form. Direct comments regarding this burden estimate or any aspect of this form to the Chief, Administrative Services Division, National Park Service, PO Box 37127, Washington, DC 20013-7127; and the Office of Management and Budget, Paperwork Reductions Project (1024-0018), Washington, DC 20503.

Lane Co., OR County and State

OMB Approval No. 1024-0018

United States Department of the Interior National Park Service

National Register of Historic Places Continuation Sheet

Section number ____ Page __1

INTRODUCTION

The Daniel and Catherine Christian House is located at 170 E. 12th Avenue in Eugene, Lane County, Oregon. The Classical Revival pioneer house was built in 1855 by Daniel Christian III, an 1853 pioneer who crossed the Oregon Trail from Illinois with his wife Catherine Entyre Christian and five children. The Classical Revival style was commonly employed on domestic architecture in the Willamette Valley until about 1860, and the Christian house is one of very few local resources of this type remaining from Oregon's territorial period. Originally part of a farmstead that included several outbuildings, the setting of the Christian house has gradually changed from agrarian to urban through the natural progression of development in the Downtown Neighborhood. The house is now located in the southern part of Eugene's downtown core. In the 150 years of its existence, the house has undergone some change, including a slight relocation to the south of its original site, but retains sufficient integrity to effectively convey its style and period of significance.

SETTING

The Christian House is located on a flat lot on the south of side of E. 12th Avenue between Pearl and Oak Streets in Eugene, Lane County, Oregon. The house fronts north on a 41' x 80' lot – the entirety of the nominated area - and is located in the Downtown Neighborhood. (Figs. 1, 2) This mixed residential-commercial neighborhood is comprised of a variety of building types, including residences, residences converted to office space, apartment buildings, commercial buildings and churches, and includes the earliest areas of development in Eugene. The Christian House is located on the original Daniel Christian Donation Land Claim, which was south of and adjacent to the first platted sections of the city.

In the 1850s the immediate environs consisted of open farmland dotted with agricultural buildings, orchards and very few houses; the newly-platted commercial area was located several blocks to the north of the house, centering on the intersections of 8th and 9th Avenues and Willamette Street. (Figs. 3, 4) As the city of Eugene developed outward from this city center, the surrounding large claims were eventually divided into smaller parcels; segments of the Christian claim were eventually platted as Christian's Addition (1884), Christian's Second Addition (1885) and John Christian's Addition to Eugene (1902). Over time the agricultural character of the building's surrounds shifted to the paved, urbanized environment seen today.

EXTERIOR DESCRIPTION

This one-and-a-half story side-gable house is irregular in plan, and has a continuous poured concrete perimeter foundation. Originally nearly square in plan, the current irregular footprint is due to two rear additions, both dating to the early years of the 20^{th} century. (Fig. 15) The substructure of the original portion of the building, which measures 29' wide x 26'6" deep, consists of hand-hewn perimeter sills and two central support beams. Around the exterior of the house at foundation level is a 12" water table board with a narrow $1\frac{1}{2}$ " projecting dripcap. (Photo 17)

Lane Co., OR County and State

OMB Approval No. 1024-0018

United States Department of the Interior National Park Service

National Register of Historic Places **Continuation Sheet**

Section number 7 Page 2

As is commonly found in settlement-era buildings, the walls are balloon-framed with studs that extend from sill to roofline, covered on the exterior with 18-19"-wide horizontal planks and finished with double-course lap siding and 5³/₄" cornerboards. The siding dates to the early 20th century; originally, the house was clad in weatherboard siding measuring $\frac{1}{2}$ " x 5³/4" with a 4¹/4" exposure. The house was originally painted white ¹

The front (north) elevation is dominated by a full-width front porch. Under the porch are a large picture window and an off-centered half-light entrance door flanked by a square fixed window. (Photos 6, 7 & 18) The porch itself has a closed rail clad in cedar shingles, and three large, equally spaced square posts support the shallow hipped roof. This is not the original construction, but the dimensions, design and massing of this porch are compatible with the house.² Other buildings of this period display porches with similar characteristics, particularly the regularly-spaced square posts with simple molding, suggesting that this porch may be similar to the original design.³

The short wall above the porch roof is blank, rising approximately 24" to the eave. The wide entablature extends fully across the facade, with no other architectural or decorative features embellishing this elevation. A patch in the center of the eave molding and frieze board above the porch may indicate an early dormer or other projecting element on this facade; no other visible or documentary evidence of such a feature on this building has been found. (Photo 20) A red brick chimney rises from the ridge at the east end of the house; the fireplace has been removed.

The low-pitched side-gable roof has a longer rear, double-pitch slope, giving a lean-to or saltbox appearance in profile from the east and west side elevations. (Photos 4, 8, 12) The boxed eaves are detailed with wide frieze boards and simple bed molding. The house displays the full entablature - albeit simplified - that is typical of the Classical Revival style, complete with the substantial eave returns wrapping approximately 32" around the corners of the building. The fenestration pattern on the east elevation consists of two windows each on the first floor and attic levels. The placement of all windows but one on this elevation appears to be original; the southern lower opening has been moved about 6" to the north and slightly enlarged.⁴ The west elevation window pattern appears to have been altered from what was likely similar to that on the east elevation. (Photo 13, 14) Fenestration is now irregular, including single and paired one-over-one windows and a single, six-pane sash that may be the only remaining original sash in the house.

¹ Pieces of the original exterior siding were discovered while refinishing one of the interior partition walls that had been patched with a variety of old wood. While the replacement of the original cladding is regrettable, the condition of these remaining fragments was extremely worn, displaying raised grain and chalky paint.

² The porch does not appear in this form on an undated historic photograph, which indicates a smaller, centered porch with Gothic Revival or perhaps Queen Anne details. See Photo 4. ³ Other examples include the Forbes Barclay House (1849) in Clackamas Co. and the McManus House (c 1855) in Jackson

County.

⁴ Wall patches made visible during interior rehabilitation work indicate the opening was moved. Measurements extrapolated from historic photographs were compared to measurements of the current opening. See Photo 4.

NPS Form 10-900-a

Lane Co., OR County and State

OMB Approval No. 1024-0018

United States Department of the Interior National Park Service

National Register of Historic Places Continuation Sheet

Section number 7 Page 3

The rear (south) elevation of the house has been subject to alterations made between 1912 and 1925.⁵ The most recent is the gabled two-story addition to the southeast corner, extending to the south perpendicular to the original roof ridge. (Photos 8, 9) It has a concrete foundation, double-course horizontal siding, and banks of multi-pane casement, sliding and fixed windows. The overall stylistic tone suggests the Craftsman influence, with the broad overhanging eaves, decorative brackets, and exposed rafter tails typical of that period and style. This addition is not readily visible from the front of the building.

To the west of the two-story addition is a one-story gabled wing, also running perpendicular to the ridge of the original house. (Photos 10-12) It is possible that a portion of the wing is historic; Sanborn maps and a historic photograph show a similar section of the building extending from the back of the house. This section appears in varying iterations on Sanborn maps in 1890, 1895, and 1902, and in abbreviated form in 1912 and 1925. One historic photograph labeled "circa 1906" provides a detail view of the east elevation of the wing displaying details similar to those originally found on the main building (i.e. six-over-six double hung windows, weatherboard siding, low-pitched roof), as well as two chimneys, suggesting its use as a kitchen.⁶ (Photo 5) These details imply that the wing may have been original or at least constructed very early, though no written or photographic evidence has been found from the earliest years of the building's existence to verify a date of construction for this feature. The existing external and sub-structural features do not clearly indicate its age.

Despite the additions and the lack of early photographic evidence, the original slope of the rear roofline, the eave returns and portions of the frieze detail remain intact on the south facade, still clearly indicating the early configuration of the house.

Typical of the Classical Revival mode, the detailing on the Christian House is simple, depending heavily on the restraint and sense of proportion so elemental to the style. The original nine-over-six and six-over-six double hung wood sash windows were replaced with one-over-one sash sometime prior to 1947, and likely much earlier. The window openings have 5¼" flat board trim with a narrow dripcap. (Photos 15, 21) While the sash are not original, many of the opening locations and sizes are, and trim dimensions seem to be universal throughout the original portion of the building. Other surface treatments are limited to corner boards, water table and dripcap, and the broad frieze boards.

In terms of detail, none of the original decorative elements of the building is curved. Jamieson Parker, District Officer of the 1930s Historic American Buildings Survey effort in the Pacific northwest, observed that

The moldings in these early buildings are always interesting, when judged with the understanding of the effects desired and the laborious hand work of producing them. For

⁵ As indicated on Sanborn Fire Insurance maps.

⁶ The 1906 date given on this photograph is suspect. Eugene Christian, the child identified in the photograph, was born in 1889, and appears to be less than one year old in the picture. This suggests either that the date or the identification of the child is in error. Based on the style of the baby carriage, and the known period of occupation of the house by Daniel and Catherine Christian, the correct date is more likely circa 1890.

NPS Form 10-900-a

Lane Co., OR County and State

OMB Approval No. 1024-0018

United States Department of the Interior National Park Service

National Register of Historic Places Continuation Sheet

Section number ____ Page ___4

obvious reasons, plane surfaces were often used to approximate the effect of curved moldings, and the results were frequently original, strong and altogether admirable. These are perfect illustrations of the power and significance of their design under physical limitations.⁷

This lack of curvilinear detail appears to be somewhat unusual in the remaining examples of this type in Eugene and Lane County, but clearly the desired effect is achieved using only planed moldings. (Photos 4, 14 & 16)

INTERIOR DESCRIPTION

The interior of the Christian House has been altered in several ways, though all changes occurred during the historic period. Built as a single-family residence, the house had been remodeled and converted to apartments (two units on the ground level, and two in the former attic space) by 1947.

The original main footprint was nearly square, the plan likely divided into four rooms on the main floor (two rooms deep and two rooms wide) plus an attic. (Fig. 18) The aforementioned one-story wing extended back from the present-day kitchen, accessed by a door that remains in place today. Assumptions about the original floorplan are based on a 1950s analysis of another building of similar age and style (now demolished) by Professor Philip Dole, as well as remaining physical evidence in the Christian House including the configuration of the original substructure, structural details in the first floor walls and ceilings, and the location of walls in the attic.⁸ A fireplace was located in the northeast room but was removed, probably when the house was relocated. The red brick chimney remains in place, and patches in the floor and sill mark the location of the fireplace.

Modifications to this original plan occurred with the early 20th century addition that added an extension to the southeast corner of the house; at approximately the same time it appears that the kitchen wing was lengthened. (Figs. 8-11) Further modifications provided accommodation for a bathroom (adjacent to the kitchen) and converted the front bedroom to an entrance vestibule, adding a staircase to provide the attic apartments. (Fig. 16; Photos 33-36) No indication of the original attic access has yet been found. It is possible that access was gained from either an interior pull-down ladder, or perhaps an outside ladder or stair.⁹

There are 8" baseboards and wood floors of varying ages throughout the house. The original interior walls are clad in 17-19" wide horizontal planks that were historically finished with muslin and wallpaper, evidence of which remains beneath the later application of drywall. All windows and doors are trimmed with flat boards and a fillet detail, typical of turn-of-the-century interior trim work. (Photo 31) Smooth-finished board ceilings remain under the drywall. The kitchen cabinetry and sink appear to date to circa 1920. (Photo 27) The half-light kitchen door leading to the rear wing consists of four lights above two smaller raised panels,

⁷ Jamieson Parker, "Historic American Buildings Survey," Oregon Historical Quarterly (March 1934), 40.

⁸ Philip Dole, "Farmhouse and Barn in Early Lane County," Lane County Historian (August 1965) 26.

⁹ There is some supporting historical evidence for this possibility. According to Philip Dole, other buildings of this type had no internal attic access. External ladders or stairs were used instead. See Dole, "Farmhouse and Barn in Early Lane County," 26.

NPS Form 10-900-a

Lane Co., OR County and State

OMB Approval No. 1024-0018

United States Department of the Interior National Park Service

National Register of Historic Places Continuation Sheet

Section number 7 Page 5

with simple hardware. One other historic and possibly original door remains in the house; this has a three-panel pattern – one horizontal above two elongated vertical panels. (Figures 28, 30)

The entry and stairway to the upper floor display the same early twentieth century detailing that is found in the rest of the house. The stair is a three-run split stair with wood treads and risers and a railing with simple square balusters and molded handrail. (Photos 34, 35) The upstairs space, probably originally one large attic room, has been divided into two small apartments, a stair landing/hallway, and a common bathroom. (Fig. 17)

The apartments are virtually unchanged from the time of their creation. Spatial arrangements appear to be original. Floors are secondary narrow fir, laid over the original wide board floors. Trim consists of 8" baseboards, and flat board window and door trim. The five-panel doors have newer hardware. Kitchen cabinets appear to date to the 1950s.

Unit #2 (south side of attic) consists of a living room/bedroom, kitchen and closet/storage room. The kitchen was originally a sleeping porch, with horizonally-applied beadboard interior wall and ceiling finish, and banks of sliding multi-paned windows on the upper half of all walls. Wall and ceiling finish in the remainder of the apartment is drywall or plaster. The small, closet-like room contains the only original window left in the building. This single six-pane wood sash is installed as a hopper window. (Photos 37-41)

At this writing upstairs Unit #1 and the first floor kitchen wing apartment were occupied by tenants and not accessible for further analysis or photography.

ALTERATIONS

Over its lifespan, the Christian House has seen many changes as is evident with the study of Sanborn maps from 1890 to 1962, historic photographs, personal recollections of owners and residents, and analysis of the building itself. As the primary residence of a working farm for approximately 50 years – during the earliest years of European settlement in the Willamette Valley – upgrades, improvements, repairs and alterations are inevitable. The fact that the building has survived at all is probably due to these changes, rather than in spite of them.

The earliest drawing available (1890 Sanborn map) indicates a main square-ish footprint with a full-width front porch and a rectangular wing extending from the back. This basic configuration appears to remain relatively unchanged for many years. Later maps (1895-1902) show the appearance (and subsequent disappearance a decade later) of a small addition on the west side of the main portion of the house. The addition and subtraction of this appendage likely account, at least in part, for the now-jumbled fenestration pattern on the west elevation. (Photo 13; Figs. 6-9)

Around 1908 (between 1902 and 1908) the Christian House was re-positioned, being moved about 100 feet to the south, presumably to make way for the extension of 12th Avenue between Pearl and Oak

United States Department of the Interior National Park Service

National Register of Historic Places Continuation Sheet

Section number _____ Page ___6____

Streets.¹⁰ The house retains its original aspect (facing north), and appears to have been slightly altered at that time by the truncation or replacement of the rear wing.

Other alterations, previously mentioned and thus far undated, include the Craftsman-era rear gable addition, window replacement, replacement of siding, and porch alterations. In addition there is a central section of the front eave that has been cut and/or replaced.

Known changes to the interior include addition of a bathroom, creation of an entry vestibule downstairs, and division of the upstairs into apartments. Interior detail during the 1850s would have been relatively simple, particularly in a house as modest as the Christian House. Probably a simple fireplace surround was the only overtly decorative feature other than the windows and doors, door and window trim and baseboards.¹¹

While not true to its 1850s origins, the current interior character of the house does date to the historic period. In its current state, the interior clearly reflects the early 20th century interior sensibility. The wide doorways and relatively open floor plan, window and door trim with fillet detailing, and in the addition areas, broad expanses of windows are all typical features of that period. The relative simplicity of the current interior is not a significant deviation from the modest interiors of the 1850s.

LANDSCAPE FEATURES AND OUTBUILDINGS

A newer metal storage shed is located to the south of the kitchen wing, and is a non-historic, noncontributing feature.

Originally a large barn and several outbuildings were associated with the Christian House. Landscape features would have included farm fields, orchards, fences and a garden area. Sanborn maps suggest that the barn stood until the early 1910s, and possibly in altered form until after 1912. The only possible remnant of this rural landscape may be the very large cherry tree at the south end of the tax lot. No other settlement-era feature – built or natural – remains in the immediate vicinity of the Christian house.

¹⁰ This date bracket is based on the 1902 Sanborn map in which the house is located at its original site, and the 1908 construction date of the building next door. The sewer line for the Christian House runs underneath this neighboring house implying that the Christian house was there first.

¹¹ Observation of the interiors of other buildings in Lane County of this period and style confirm the simplicity of interior styling, as well as the tendency for upgrades. The 1853 Lane County Clerk's Office shows no molded interior features, making use of only flat sawn boards for trim. The c 1857 Henderson House displays similar detailing. Coburg's Diamond House, built in 1854 also retains some of its simple flat board interior and exterior window and door trim. The 1857 Masterson House has been extensively remodeled, and retains little or no interior integrity. See Section 8 for comparative analysis of these resources.

NPS Form 10-900-a

Lane Co., OR County and State

OMB Approval No. 1024-0018

United States Department of the Interior National Park Service

National Register of Historic Places Continuation Sheet

Section number 8 Page 1

SUMMARY

Located on the south side of E. 12th Avenue between Oak and Pearl Streets, the circa 1855 Daniel and Catherine Christian House is the oldest house remaining in Eugene that is directly linked to the community's settlement past. The house was listed in 1975 as a City of Eugene Historic Landmark, and was later identified as a property of "Primary" significance in the 1989 Downtown Survey. The building is in good condition, and retains a sufficient degree of integrity to convey its original style and period of significance. The changes that are evident today were made during the historic period, and reflect early 20th century stylistic tastes. These alterations do not significantly hinder the building's ability to convey its historical style, design, function, or associations.

The Christian House is being nominated for listing in the National Register under the Multiple Properties Submission (MPS) "Residential Architecture in Eugene, Oregon, 1850 to 1950." The house is eligible under this MPS and National Register Criterion A for its representation as the oldest remaining residential building in Eugene, and for its associations with the early years of Eugene's settlement and community development. As one of only a handful of remaining resources from the settlement period, the Christian House is an important and rare representative of that era, displaying the physical characteristics of the Classical Revival style. It is therefore also eligible under National Register Criterion C for its architectural merit. As it has been moved approximately 100' from its original location, the Christian House also meets Criteria Consideration B for moved properties. This slight relocation to another site on the original land claim does not affect the property's significance or associations.

EARLY EUGENE SETTLEMENT

The Christian House is located in the southern portion of the current Downtown Neighborhood. Originally sited well outside the central business area of Eugene, the subject property is now surrounded by a mix of commercial and residential development, with little hint of its agricultural beginnings remaining visible in today's landscape.

European settlement of the southern Willamette Valley began with the arrival of Elijiah Bristow, Felix Scott, William Dodson, and Eugene Skinner in 1846. Bristow, Scott and Dodson took claims in Pleasant Hill, but Skinner opted slightly further west and proceeded to built a cabin on the shoulder of what is known today as Skinner's Butte in Eugene. The earliest vestiges of development appeared on the east side of the Butte, but after earning the nickname "Skinner's Mud Hole" the fledgling settlement soon moved to the higher ground along the southern edge of the Butte.

Arriving at Eugene City in 1853 (the same year as the Christians), Harrison R. Kincaid later described the settlement:

Lane Co., OR County and State

OMB Approval No. 1024-0018

United States Department of the Interior **National Park Service**

National Register of Historic Places **Continuation Sheet**

Section number 8 Page 2

We landed at the site of the present town of Eugene October 11, 1853. There was not a house on the town site then, only stakes in the grass to mark the owners of lots and blocks which had been platted the year before. There were a few houses outside of the town lots; a little store at the ferry; Eugene Skinner's residence on the west; Hilyard Shaw's home where the University of Oregon is now; and two or three other homes where the town now is, but they were outside of the lots then laid out.¹

The key components contributing to the economic success of the community soon appeared: the millrace and sawmill 1851, which resulted in the construction of the first frame house by 1852, and a flour mill in 1855.² Other commercial and industrial developments soon followed. After the establishment of the county of Lane in 1851, Eugene City became the County seat in 1853. Adjacent parcels of 40 acres each were accepted from Skinner and Charnel Mulligan, and a new townsite was surveyed and platted, centering on present day 8th Avenue and Oak Street. (Fig. 3) Future additions to the City were derived from the land claims to the west, south and east of this early plat. The Christians arrived in Eugene this same year, taking their claim south of the new plat and settling in to the community of less than 500 souls.³ Eugene City was incorporated as a city in 1864.

The first five plats in Eugene City were all added by Eugene Skinner or Charnel Mulligan between 1851 and 1856. Hilyard Shaw made his first addition in 1856 in the heart of what is now the West University neighborhood [an area immediately adjacent to the Christian House]. Near the commercial areas the large land claims were subdivided into smaller farms, which were subsequently divided again into smaller sections or individual home sites. Although much of this progress occurred from the 1880s on, urban development as it is recognized today began in the late 1860s and 1870s. The region surrounding the core area ... consisted of farmland, as indicated in a lithograph printed around 1859.⁴ (Fig. 4)

The initial and primary endeavor of most early settlers was subsistence farming, followed by farming for market (often wheat), which resulted in a predominantly agricultural environment in the areas surrounding the commercial core. Through the 1870s there were no city streets south of 11th Avenue or west of Lawrence Street, only farmland. With the growth of commerce and industry came the infill of larger parcels and more definitive street grid patterns.

31.

^{64.}

¹ Leonore Gale Barette, Thumbpapers: Sketches of Pioneer Days (Eugene, Oregon: Lane County Historical Society, 2001),

² Eugene Planning Department, "Millrace Historic District Justification for Nomination - Draft" (City of Eugene Planning Department Files, July 1990): np; Jonathan Pincus, "Eugene Downtown Core Area Historic Context Statement" (Eugene: City of Eugene Planning and Development Department, 1991), 5-7. ³ Irena Dunn Williams, *Reminiscences of Early Eugene and Lane County, Oregon*, (Eugene: Shelton-Turnbull-Fuller, 1941),

^{17.} From George Belshaw letter written in 1858. ⁴ Michelle Dennis and Liz Carter "City of Eugene Historic Context Statement" (City of Eugene Planning Department, 1994),

Lane Co., OR County and State

OMB Approval No. 1024-0018

United States Department of the Interior **National Park Service**

National Register of Historic Places Continuation Sheet

Section number 8 Page 3

One of the significant early developments in Eugene was the establishment of a university. When the location of such an institution was being discussed, it was initially "...agreed to select a site for the university on the D.R. Christian land just south of Eleventh Street, and between High and Oak Streets. containing some ten acres, that being a central point between the factions [debating the location]..." This decision was overridden because of the flatness of the lot, lack of drainage, and the fact that the property would soon be the center of town.⁵

By the 1880s the area between the new University, ultimately located on part of Hilyard Shaw's claim to the east of the Christian land, and the commercial core had been mostly filled in. The early houses of the 1850s through the 1870s remained, dispersed throughout the early plats.⁶ In 1884 and 1885 the 209-acre Christian land claim began to be divided with the creation of Christian's 1st and 2nd Additions to Eugene. respectively; John Christian's Addition was platted in 1902. (Fig. 14) Deed records indicate that starting with the 1884 platting of the 1st Christian's Addition, through about 1927, two to three lots per year were sold, contributing significantly to the steady urbanization of this area south of downtown. With the extension of 12th Avenue by 1912, any remaining agricultural character of the immediate surrounds of the Christian House virtually disappeared.⁷

Throughout its growth period the immediate neighborhood around the Christian House was home to a wide variety of residents. Its early agricultural character, its proximity to the downtown core, the University and later Sacred Heart Hospital, led to a mixture of residents and tenants that included working and merchant class families and young professionals.

Today commercial development dominates the Downtown Neighborhood, but pockets of residential buildings do remain. Because the neighborhood grew over a long span of time, the broadest range of ages and styles is represented, from the Classical and Gothic Revivals to all types of single- and multiple-family 20th century construction, though the older buildings are slowly being lost as downtown development continues. The Christian House stands as the oldest residence in Eugene that was built by a settler and is still located on its original land claim, making it a significant reminder of Eugene's early community development.

THE CHRISTIAN FAMILY HOUSE

Daniel Christian III, his wife Catherine Entyre Christian and their five children departed their home in Mt. Carroll Illinois in the spring of 1852. (Photos 1-3) The wagon train arrived in Oregon that fall, and the Christians' "... first actual home in Oregon was in Washington County, on a squatter's cabin in the hills, five miles from Hillsboro..." where they spent the winter of 1852-53.⁸

⁵ J.J. Walton, "A Brief History of the Establishment and Location of the University of Oregon at Eugene," Oregon Historical *Quarterly* VII (1906): 149. ⁶ Pincus, 12. ⁷ As seen in corr

As seen in comparison of 1902, 1912 and 1925 Sanborn maps.

⁸ Irena Dunn Williams, "Brief History of the Christians and Entyres: Paternal and Maternal Ancestors of Christianne Cecila Christian Dunn" (Private manuscript in collection of property owner), 11.

Lane Co., OR County and State

OMB Approval No. 1024-0018

United States Department of the Interior **National Park Service**

National Register of Historic Places Continuation Sheet

Section number 8 Page 4

It had been the original intention of the Christians to make California their destination, but their plans were changed before reaching the divide and Oregon was decided upon. It is thought that a chance meeting with a man named [David] Masters had some influence in making this alteration in the plans. Masters was a former resident of Mt. Carroll and was returning for a second trip to the coast ... and seems to have persuaded the Christians to come with him into Oregon...

Mr. Masters ... had preceded them during that first fall to Eugene at the head of the Willamette Valley and had taken up a Donation Clain [sic] of one hundred and sixty acres. He also had established a lumber mill. Daniel now came to Eugene. Shortly after his arrival, Masters had an altercation with some desperate characters living west of Eugene, and was brutally attacked and maltreated. Fearing for his life ... he finally decided to leave the country, stipulating with D.R. Christian to exchange his donation claim in Eugene for Catherine Christian's share in the Entyre estate in Adeline, Illinois. 9

The land that the Christians acquired comprised claims #72 and #47, consisting of 209 acres, apparently none of which had been "proved up" by Masters. As was customary, the northern half of the claim was legally in Catherine's name, and the southern half went to Daniel.¹⁰ (Fig. 5) Family sources indicate that Christian, a carpenter by trade, built a log cabin near what is now the northwest corner of 12th and Pearl Streets, and within two years had erected the frame house that stands today.¹¹ 1854 survey notes indicate that a "house" was located on the claim at the time of the survey, but it is unclear whether this refers to the log cabin or the frame house.

Once shelter was established, settlers typically built a barn and eventually other agricultural outbuildings as needed. Such buildings appear on the earliest Sanborn maps available for the Christian site, dated 1890. Orchard trees including a variety of apples grew to the south and west of the house.¹²

Irena Dunn Williams, one of the Christian grandchildren who was born in 1856, reminisced about her grandparents' house and farm life in various writings. When traveling from her childhood home in Springfield (Oregon) to visit her grandparents, she recalled that:

⁹ Ibid, 11; Barette, 67.

¹⁰ Donation Land Claim certificate, 1866, on microfilm at Lane County Deeds and Records. This claim was bounded roughly by 11th and 24th Avenues on the north and south, and by the alleys between Willamette and Oak Streets, and between High and Pearl Streets on the west and east, respectively. ¹¹ Williams, "Brief History...,", 6 and 11; Daniel Christian is listed in 1850 and 1860 census records as a farmer, and in 1870 as

a carpenter. ¹² Ibid 12.

OMB Approval No. 1024-0018

United States Department of the Interior National Park Service

National Register of Historic Places **Continuation Sheet**

Section number 8 Page 5

There were no streets south of Eleventh, but what is now Alder Street extended as a County Road south into the hills and over to pioneer farms, as did Willamette Street. Here we neared Grandfather's home and only three or four houses on either side intervened. My two young uncles could easily spy the carriage several blocks away, and they always came running to meet us... [as we] turned up the lane on what is now Pearl Street to Grandpa's picket gate...¹³

Once the family moved to Eugene, to a house near the Christian's, visits to their grandparent's house were much easier.

When we were young we love to run through the orchard to Grandma's house... We did help stir the apple butter in season, sitting on a high stool and pulling backward and forward a long handle to which...passed to and fro through the mushy mass to keep it from sticking to the bottom of the huge brass kettle.¹⁴

The Christians' contributions to the development of Eugene were likely similar to many of the early settlers to an area – all efforts were crucial to the growth and success of the pioneer community. Both Daniel and Catherine were founding members of the Methodist Church in Eugene, and Daniel is said to have cut and hand-hewed the lumber for the First Methodist Church building, constructed in 1858.¹⁵ He was one of the first Deacons of the church, and she "...had the care of the Communion Service for many years...¹⁶ Little else is known of the couple's social or civic involvements.

Daniel and Catherine Christian had eight children in all, and several remained in the Eugene-Springfield area as adults. Catherine died in 1889. Daniel continued to live in the original farmhouse (along with his daughter Etha, and his son John W. and John's wife Mary) until his death in 1891. At that time all of his personal and real property was left to his daughter Etha, with sons Samuel and John W. appointed executors.¹⁷ John W. and Mary moved into a new house around the corner (1238 Pearl) in 1893; Mary died in 1896.¹⁸ On Etha's death in 1905, the ownership of the original house and remaining property appears to have transferred to John W. Christian.

¹³ Williams, *Reminiscences...*, 19. See Photo 4 for view of "picket gate."

¹⁴ Williams, "Brief History...," 12. This house, known as the Dunn House, is extant but significantly altered. It has been relocated about one block to the southeast of its original location.

¹⁵ Harpham, "The Daniel Christian House..." 14-19; Mrs. E.L. Christian, private manuscript in Christian Family Papers (Eugene: Lane County Museum holdings); Lee H. Nelson, "Survey of Eugene Church Buildings 1857-1938," developed from a listing of church buildings for the course History of American Architecture III, taught by Marion Dean Ross, University of Oregon, 1955. Apparently Christian had also built the house he and his family left behind in Mt. Carroll, Illinois. Paul Fay Christian, email message to author, December 30, 2006.

 ¹⁶ Williams, "Brief History...," 12.
 ¹⁷ The whole of Christian's property was left to Etha because she was confined to a wheelchair, and "...unable to make her own living and I wish to make her comfortable during her natural life or as much so as I possibly can." Will of D. R. Christian, December 13, 1890. Located in Lane County Courthouse, Probate Archives. ¹⁸ John continued to maintain a listed address at the Pearl Street house until his death in 1925, though in 1909 he purchased a

farm in the small town of Noti, west of Eugene, from Tyron Brackett.

Lane Co., OR County and State

OMB Approval No. 1024-0018

United States Department of the Interior National Park Service

National Register of Historic Places Continuation Sheet

Section number 8 Page 6

Circa 1908 the house was re-positioned about 100 feet south onto lot 1 of block 3 of Christian's First Addition. (Figs. 8, 9) The land on which the farmhouse sits today remained in the Christian family until 1908, when it was sold to Tyron Brackett for the sum of \$1600.00.¹⁹ By 1912 it seems the house was used as a rental, as none of the owners' names appear at this address during that span of time. After several changes of ownership, it was purchased by Lewis and Ella Meisel in 1947 and converted to apartments. They sold the property in 1975. The current owner purchased the house in 1995.

Although slightly re-positioned, the Christian house meets National Register Criteria Consideration B, since its architectural and associative significance remain strong. While moving properties from their original location can result in destruction of the relationship between the resource and its surroundings, the Christian House was moved only about 100 feet and retains its original aspect (facing north), remains on its original land claim and in its original environs. Urbanization was taking place around the building before the move and continued after the relocation, and this development caused greater detachment of the building from its historic setting than the move itself. The relocation did result in the loss of historic fabric such as the original foundation, though the hand-hewn sills remain intact. Historical archaeological remains may be present on the original site, but were likely destroyed during subsequent construction and modern development.

THE CLASSICAL REVIVAL STYLE

The Classical Revival style has its roots in the classical architecture of Greece. With the rediscovery of the antiquities of Greece and Rome in the 17th and early 18th centuries and subsequent publication of drawings of these findings, architects and designers in Europe and America had the benefit of published pictures of real Greek and Roman designs for guidance.

Greek Revival architecture first appeared in Europe in the mid-1700s...and crossed the Atlantic some fifty years later. The first representations – America's high style phase – were, for the most part, created by professional architects who used the materials and sourcebooks of European designers... Close behind the high style period of Greek Revival architecture, the vernacular phase exploded onto the American landscape and spread from coast to coast. Using pattern books and other buildings for guidance, and making use of the handiest or least expensive materials available, designers and builders crafted a remarkable collection of edifices.²⁰

¹⁹ The exact date of the move is not known. Sanborn maps of 1902 show the building in its original location. Deed records of 1907 indicate the original site was sold for the sum of \$800, and in 1908 the current lot was sold for \$1600. The sewer line for the Christian house is located underneath the neighboring building, which was constructed in 1908. This, along with the 1908 sales price of \$1600, suggests that the Christian house was already in place on its new lot by 1908.

²⁰ Robert K. Sutton, Americans Interpret the Parthenon: The Progression of Greek Revival Architecture from the East Coast to Oregon 1800-1860 (Niwot, ,Colorado: University Press of Colorado, 1992), 9.

Lane Co., OR County and State

OMB Approval No. 1024-0018

United States Department of the Interior National Park Service

National Register of Historic Places Continuation Sheet

Section number 8 Page 7

Intensely popular in the east in the early years of the 1800s, the style was soon appearing in Ohio, Kentucky, Indiana and Illinois with westward migration. Large numbers of early settlers came from these states to the west coast, and the Classical Revival appeared in a variety of forms in Oregon through about 1860.

The first frontier houses in Oregon were usually log cabins or hewn log houses, constructed to provide temporary shelter until a frame house could be built. With the introduction of sawmills, buildings of identifiable style began to appear, the earliest being those in the Classical Revival vein. Characteristics common to most varieties include the use of often modest, but classically-inspired details in the low roof pitch, full entablature, eave returns, suggestion of base and capital on porch posts, multi-paned double hung windows, entrance doors accented with sidelights and transom, and horizontal weatherboard siding most often painted white. The overall impression of restraint and balanced proportion was evident in all Classical Revival buildings. "For the first decade, pioneer house cost, size and character must have felt restrictions due more to circumstance, location, available materials then to personal standards."²¹

Interpretations of the Classical Revival in Oregon depended on the origin of the builder; building forms derived from both northeastern and southern traditions were found throughout the Willamette Valley. According to Jamieson Parker, the District Officer for the Civil Works Administration's Historic American Buildings Survey (HABS) of the mid-1930s, a large number of early Oregon settlers had come from or been exposed to the southern building types, based on the dominant settlement-era building types that were encountered during his work.²² He further stated that "...the heaviness and bombast seen so often in southern Greek revival buildings..." was seldom suggested in the Oregon versions, which seemed to adopt a more refined interpretation of their predecessors.²³ By the mid-1860s the Gothic Revival style had begun to dominate new residential construction, and the use of the Classical Revival was all but abandoned.

In University of Oregon Professor Philip Dole's article "Farmhouse and Barn in Early Lane County" published in 1965 in the *Lane County Historian*, the author states that "Examination of the farmhouses between 1850 and 1865 reveals that in terms of size, height, basic plan and general proportions there were a half dozen types, found in other counties too." The article dilates on three of these types, labeled "Type One," "Type Two" and "Type Three;" the Christian House is categorized as a Type One building.

Few houses of the Type One group now survive. But one rare example must be the Daniel Christian III farmhouse built on 160 acres in 1855, now slightly relocated at 170 East 12th Avenue, Eugene. Its type characteristics are only slightly disguised across the front through newer windows and door. Judging from the farms illustrated by Walling, Lane County a century ago must have had many such houses... [and] characteristics of common to Type One houses distinguish them from all others.

²¹ Philip Dole, "Farmhouse and Barn in Early Lane County," Lane County Historian 10 no. 2 (August 1965): 24.

 ²² Jamieson Parker, "Historic American Buildings Survey," Oregon Historical Quarterly 35 vol 1 (March 1934): 38.
 ²³ Ibid, 39.

Lane Co., OR County and State

OMB Approval No. 1024-0018

United States Department of the Interior National Park Service

National Register of Historic Places Continuation Sheet

Section number 8_ Page 8

These one and a half story houses were built with the eaves and ridge parallel to the road, or to face the main approach. The short, rather flat gable roof across the front of the house was in contrast to the long even flatter roof that covered the back two thirds of the building... Under the ridge across the front of the house was a loft, usually unfinished. Other important characteristics are the end chimney and the absence of halls.²

In regards to the detailing typical of this period and of the Classical Revival style, Professor Dole states:

Many houses clearly indicate the 1850s as their date from the use of large rake and architrave boards and in the heavy boxed returns which carried the eave form around, three or four feet, onto the gable ends. This modest indication of a classical pediment is illustrated on the Daniel Christian house... Not all old houses built in the 1850s had this classic detail; in the following decades it disappeared from construction altogether.²⁵

The characteristics of the Classical Revival are, therefore, present and identifiable on the Christian House and the building is not only a rare survivor of its era, but rare within its particular classification as defined by Professor Dole.

Comparative Analysis

Other than cemeteries, few resources from the early settlement period (1846-1860) remain in Eugene or Lane County, and fewer still are residences of the Classical Revival style. While the number of total buildings in existence statewide in the 1850s was relatively small, a large percentage of those early houses were built with a clear reference to the classical tradition. It is interesting to note that a large majority of the buildings surveyed in Oregon by HABS in the 1930s were of the pre-1860 vintage, with many of these predating 1850. This came as some surprise to the initial investigators who had anticipated surveying resources dating from 1860-1870.²⁶ That many of these – as well as others that were not investigated at that time - have been lost there can be no doubt.

There are currently two other settlement-era buildings in Eugene listed in the National Register, and one listed as a local landmark. The Henderson House (c 1860) is listed as a contributing resource in the East Skinner Butte National Register Historic District, and is currently being used as a residence. The Lane County Clerk's Building (1853) is individually listed in the National Register, and is currently located at the Lane County Historical Museum. Both of these buildings have been moved from their original sites. The William Masterson House (1857) is a recently-listed City of Eugene Landmark that continues to be used as a single-family residence.

²⁴ Dole, "Farmhouse and Barn in Early Lane County," 26. The Walling mentioned here is A.G. Walling, author of the 1884 publication *Illustrated History of Lane County, Oregon.* ²⁵ Dole, "Farmhouse and Barn in Early Lane County," 27.

²⁶ Parker (March 1934), 34.

United States Department of the Interior National Park Service

National Register of Historic Places Continuation Sheet

Section number <u>8</u> Page <u>9</u>

Of the other "Type One" houses identified by Professor Dole and mentioned in A.G. Walling's *Illustrated History of Lane County* – the Joel Inman, Isaac Vanduyn, Vince McClure and Jacob Gillespie houses – none remains.

OREGON STATEWIDE INVENTORY – CITY OF EUGENE

Name	Address	Date	Condition/Description
Daniel Christian III House 170 E. 12 th , Eugene	Classical Revival	c 1855	Extant; altered, moved
Lane County Clerks Building Lane County Fairgrounds	Classical Revival	1853	Extant; moved, minor modifications
William Masterson House 2050 Madison, Eugene	Classical Revival	1857	Extant; major modifications
E.P. Henderson House E. Skinner Butte NR Hist. Dist.	Classical Revival	c 1860	Extant; moved 1909, major modifications

- The Lane County Clerk's Building (1853) is individually listed in the National Register and is the oldest building remaining in the City of Eugene, possibly in Lane County. This diminutive building has been moved several times, but retains a high degree of architectural integrity and is an excellent example of the Classical Revival style in the city and the county. Originally built as a public building, it was later converted for use as a residence.
- The William and Eliza Masterson House (1857) is located at 2050 Madison Street. The house was recently listed as a Eugene City Landmark for its association with the settlement era in Eugene. Although the house has been heavily remodeled, it retains enough of the original exterior Classical Revival details to convey its period of significance.
- The Henderson House (c 1860) is located at 260 High Street and is part of the East Skinner Butte National Register Historic District. The Classical Revival building is thought to have originally been part of the Red Top Tavern, and has been moved to its current site. Alterations include window replacement, secondary or replacement siding, probable removal of part of the original building (presumably when it was moved) and a side kitchen addition.

Expanding the context to include all of Lane County yields several additional properties identified in the Statewide Inventory as dating from the 1840s through 1860, including several Classical Revival houses. All have minor to major modifications.

United States Department of the Interior National Park Service

National Register of Historic Places Continuation Sheet

Section number 8 Page 10

OREGON STATEWIDE INVENTORY – LANE COUNTY

Name	Style/Type	Date	Condition/Description
George Armitage House Coburg/Eugene vicinity	Classical Revival	1855	Extant; moved 1917, major modifications
Diamond-Pollard House Coburg NR Historic District	Classical Revival	1854	Extant; major modifications
Abraham Landes House Old Coburg Road, Eugene vic.	Classical Revival	c 1850	Demolished
David Mosby House Cottage Grove vicinity	Classical Revival	c 1860	Extant; integrity not known
William Stevens House Springfield vicinity	Federal	c 1851	Demolished
David Zumwalt House Territorial Road, Eugene vic.	Federal	c 1859	Extant; major modifications

To further emphasize the relative rarity of this building style, one source states that in 1992 only 32 remaining Classical Revival buildings had been identified throughout Oregon, the data taken from the Historic American Buildings Survey, the National Register and the Oregon Statewide Inventory.²⁷

Other resources remaining from these early years of Eugene and Oregon's development are few, not only in Eugene but throughout the Willamette Valley and Oregon. In Eugene, other than cemeteries, these include the Millrace (1851), the street grid system (1853), "Courthouse Square" or what is now known as the Park Blocks in downtown Eugene (1853), and perhaps a half dozen buildings dating from the decade 1860-1870 which would fall into the stylistic category of Gothic Revival rather than Classical Revival. Most, if not all of these have been altered to varying degrees. None, including those already listed in the National Register, remains as-built.

NPS Form 10-900-a

Lane Co., OR County and State

OMB Approval No. 1024-0018

United States Department of the Interior National Park Service

National Register of Historic Places Continuation Sheet

Section number <u>8</u> Page <u>11</u>

MPS Nomination Criteria: Residential Architecture in Eugene, Oregon, 1850 to 1950

The following general registration requirements apply to all property types nominated under this Multiple Property Submission (more detailed information can be found in the MPS Form):

1. The house must have been constructed between 1850 and 1950.

The Christian House was built circa 1855.

2. The house must meet one or more of the National Register criteria.

The Christian House is being nominated under National Register Criterion A for its association with early settlement and residential development in Eugene, Oregon, and under Criterion C for its architectural merit.

3. Character-defining features should be intact and sufficient integrity retained.

The house retains the key character-defining features of this style which include the horizontal emphasis in its massing, the asymmetrical side-gable roof, and the pronounced entablature detail at the eaves.

4. Resources constructed as part of a larger complex must be evaluated in terms of the broader contexts associated with the complex

None of the resources historically associated with the Christian House (barns, outbuildings or fences) remains.

5. Resources built in great numbers of which many still exist, should be considered eligible as contributing resources in a larger context such as a district or cultural landscape. A single resource of which there are many examples remaining may not be considered eligible as a single resource unless the resource represents a significant example of an architectural style, an engineering or construction method, or the work of a master OR it alone best represents a significant person's productive life.

The Christian House is one of very few of its type and age remaining, and according to family tradition was constructed by Daniel Christian III. Therefore this General Registration Requirement does not apply.

6. Associated outbuildings should be included as contributing resources when appropriate.

No associated contributing outbuildings remain on or near the property.

NPS Form 10-900-a

Lane Co., OR County and State

OMB Approval No. 1024-0018

United States Department of the Interior National Park Service

National Register of Historic Places Continuation Sheet

Section number 8 Page 12

7. Intentionally developed landscapes should be evaluated for significance and included as contributing resources when appropriate.

None of the original or historic landscape features remain on or near the property, therefore this General Registration Requirement does not apply.

8. Additions to or renovations of resources constructed prior to 1950 must be considered in the context of the entire property and its history.

Many of the alterations to the house were made during the historic period (between c 1908 and the 1940s) and are not immediately evident to the casual observer. These changes help to convey the building's development and functional history. The alterations have taken into account the scale of the building, and in themselves reflect a continuum of development. Overall, they do not detract from its overall style, architectural merit or historical associations.

In addition, the following criteria must be met in order to list a single family dwelling on the National Register of Historic Places in the context of this multiple property listing:

1. The house must have been constructed between 1850 and 1950.

The Daniel & Catherine Christian House was constructed circa 1855, and is the oldest remaining residential building in Eugene making it eligible under this criterion.

2. The house must be eligible under one or more of the National Register criteria.

The Daniel & Catherine Christian House is being nominated under Criterion A for its association with the early settlement and residential development of Eugene, and Criterion C for its architectural merit as one of the last remaining buildings of the Classical Revival style in Eugene.

3. Character defining features should be intact and sufficient integrity retained. Regardless of current use, the house should retain key features, including design, plan and spatial organization, materials, and workmanship. Ideally, the building should be in its original location.

The Daniel & Catherine Christian House was moved approximately 100 feet from its original location, presumably to accommodate construction of East 12th Avenue as a through street. The building retains elements of the Classical Revival design, plan, spatial organization, materials and unique workmanship of the original construction. Most of the major alterations were completed in the early 20th century and are now considered to be historic.

Lane Co., OR County and State

OMB Approval No. 1024-0018

United States Department of the Interior National Park Service

National Register of Historic Places Continuation Sheet

Section number <u>8</u> Page <u>13</u>

5. Due to the scarcity of single-family dwellings dating from the settlement period, the standards pertaining to architectural integrity may be somewhat less restrictive than those applicable to more recent contexts. Minimal physical integrity may be acceptable if the house still reflects the design features usually associated with settlement period houses.

Despite some changes over the last 150 years, the Christian House remains a good example of early settlement domestic architecture. After the log cabin, the Classical Revival was the earliest architectural style employed during the 1840s-1860s in Oregon, but nearly all examples in the current Eugene city limits and throughout Lane County have been either lost or significantly altered. While the Christian House has experienced some changes, most of these occurred during the historic period (over fifty years ago), and the house continues to clearly convey its style, period of construction and significance through the remaining character-defining features.

7. Intentionally developed landscapes should be evaluated for significance and included as contributing resources when appropriate.

The Daniel & Catherine Christian House was originally constructed as the primary dwelling for a settlement era farm. By 1885, the southern limits of Eugene were expanding and the 209 acre Christian family donation land claim began to be divided and subdivided. By 1912, the agricultural character had disappeared. Today the house is located on a small lot with no evidence of an intentionally designed landscape.

CONCLUSION

As a rare survivor from Oregon's Territorial period and Eugene and Lane County's infancy, the Christian House is an important community marker both socially and architecturally. It continues to convey its original period, function and style clearly though modestly.

Under Criterion A, the Christian House meets the criteria set forth in the Multiple Property Submittal "Residential Architecture in Eugene, Oregon 1850 to 1950" as one of a handful of local examples of midnineteenth century residential architecture that was being constructed during the early settlement period throughout Oregon. It is the oldest remaining building constructed by a settler as a residence, still located on its original land claim, in the city of Eugene.

Although slightly re-positioned, the Christian house meets National Register Criteria Consideration B, since its architectural and associative significance remain strong.

Additionally, the house meets National Register Criterion C as a good local example of the Classical Revival style employed by early settlers in the 1850s so rarely seen today. Subsequent changes made 50 to 75 years after the initial construction do not detract from the building's significance, as they reflect the owners' desire to "update" at the turn of the 20th century using the stylistic influences of that period. It is

Lane Co., OR County and State

OMB Approval No. 1024-0018

United States Department of the Interior National Park Service

National Register of Historic Places Continuation Sheet

Section number 8 Page 14

one of only three known Classical Revival buildings to remain in Eugene and one of six known in Lane County. Its ability to convey its architectural significance and its importance to the residential growth of Eugene is evident. Perhaps more importantly it stands as a last reminder of the pioneer period.

...architectures of all times and places give the interpreter a seemingly infallible insight into the lives of their creators...but its truth is never more enlightening than in studying the buildings of pioneer settlers, who, having outlived the days of struggle for mere existence, were able to give fuller expression to their ideals, and incidentally to many of the traditions and influences which combined to produce these ideals.²⁸

²⁸ Parker (March 1934), 38.

NPS Form 10-900-a

Lane Co., OR County and State

OMB Approval No. 1024-0018

United States Department of the Interior National Park Service

National Register of Historic Places Continuation Sheet

Section number ____9 Page ___1

BIBLIOGRAPHY

- Barette, Leonore Gale. *Thumbpapers: Sketches of Pioneer Days.* Eugene, Oregon: Lane County Historical Society, 2001.
- Bowen, William A. The Willamette Valley: Migration and Settlement on the Oregon Frontier. Seattle: University of Washington Press, c1978.
- Burtner, David. "House of Time: It's memory is Eugene's past." *Eugene Register Guard Emerald Empire*, 5 August 1973, pp 3-6.
- Christian, D. R. Probate records, 1891. Lane County Courthouse Probate Archives, Eugene, Oregon.
- Christian, Mrs. E.L. private manuscript in Christian Family papers. Lane County Museum, Eugene, Oregon.

Christian Family papers. Photocopies in collection of property owner Rick Grosscup.

Christian, Paul Fay. Personal communication, December 2006-April 2007.

Lane County, Oregon, Online Services http://www.co.lane.or.us/online (Accessed January-April, 2007) Donation Land Claim Survey notes, Daniel Christian DLC #72, 1854.Assessment and Taxation records, Eugene, Lane County, Oregon

Lane County, Oregon. County Deeds & Records, Eugene, Oregon.

Lane County Historical Museum archives, Eugene, Oregon.

Dennis, Michelle and Liz Carter. "City of Eugene Historic Context Statement." Eugene: City of Eugene Planning Department, 1994.

Dole, Philip. "Farmhouse and Barn in Early Lane County." Lane County Historian X no. 2 (Aug. 1965).

. "Farmhouses and Barns of the Willamete Valley," in Space Style and Structure, Thomas Vaughan, editor. Portland, Oregon: Oregon Historical Society, 1974.

------. "The Greek Revival House and Hamilton Campbell, Architect," in *Festschrift: A Collection of Essays on Architectural History*. Prepared by the Northern Pacific Coast Chapter, Society of Architectural Historians. Salem, Oregon: Your Town Press, 1978.

Eugene Guard, 1925.

NPS Form 10-900-a

Lane Co., OR County and State

OMB Approval No. 1024-0018

United States Department of the Interior National Park Service

National Register of Historic Places Continuation Sheet

Section number ____9 Page ___2

Eugene City Register, 1889.

Eugene Register, 1891.

Finch, Sheila Ann. The Bybee Houses and the Appearance of the Greek Revival in Oregon. Master's Thesis, University of Oregon, 1970.

Eugene, City of. Planning and Development Department files.

Hall, Marjory Williams. "The Francis Berrian Dunn Story." Lane County Historian III, no. 3 (June 1963).

Hamlin, Talbot. Greek Revival Architecture in America. New York: Dover Publications, 1944, 1964.

Harpham, Josephine Evans "The Daniel Christian House and Its Builder." Lane County Historian VII, no. 1 (March 1962): 15-19.

———. Doorways into History. Eugene, Oregon 1966.

------. "House About 107 Years Old," Eugene Register Guard, March 25, 1965.

- Historic American Buildings Survey. "Historic American Buildings Survey, Oregon." Washington D.C.: U.S. Government Printing Office, 1934-1937. Available at University of Oregon Library of Architecture and Allied Arts.
- Nelson, Lee H. "Survey of Eugene Church Buildings 1857-1938," developed from a listing of church buildings for the course History of American Architecture III, taught by Marion Dean Ross, University of Oregon, 1955.
- Parker, Jamieson. "Historic American Buildings Survey." Oregon Historical Quarterly 35, no. 1 (March 1934): 32-41.
- ———. "Historic American Building Survey Final Results." Oregon Historical Quarterly 35 no. 2 (June 1934): 176-179.
- Ross, Marion D. "Architecture in Oregon 1845-1895." Oregon Historical Quarterly 55 no. 1 (March 1956), 4-64.
- Sanborn Fire Insurance Maps, City of Eugene, Oregon. 1890, 1895, 1902, 1912, 1925, 1962. http://osanborn.umi.com.janus.uoregon.edu:80/. (Accessed via University of Oregon Libraries, October 2006-April, 2007.)

NPS Form 10-900-a

Lane Co., OR County and State

OMB Approval No. 1024-0018

United States Department of the Interior National Park Service

National Register of Historic Places Continuation Sheet

Section number ____9 Page ___3

- Sutton, Robert K. Americans Interpret the Parthenon: The Progression of Greek Revival Architecture from the East Coast to Oregon, 1800-1860. Niwot, Colorado: University Press of Colorado, 1992.
- United States Census Records, Eugene, Lane County, Oregon, 1880-1930. http://www.ancestry.com. (Accessed January 2007.)
- United States General Land Office Maps. Washington D.C.: General Land Office, 1853 and 1860. http://libweb.uoregon.edu/map/GIS/Data/Oregon/GLO/index.htm. (Accessed January-April, 2007.)
- United States Library of Congress. "Historic American Buildings Survey/Historic American Engineering Record, 1933-Present" http://memory.loc.gov/ammem/collections/habs_haer/ (Accessed January 2007.)
- Walling, A.G. Illustrated History of Lane County, Oregon. Portland, Oregon: A.G. Walling, 1884.
- Walton, J.J. "A Brief History of the Establishment and Location of the University of Oregon at Eugene." Oregon Historical Quarterly VII no. 2 (June 1906), 145-150.
- Williams, Irena Dunn. "Brief History of the Christians and Entyres: Paternal and Maternal Ancestors of Christianne Cecila Christian Dunn." Private manuscript. Lane County Museum, Eugene, Oregon.
- -----. Reminiscences of Early Eugene and Lane County, Oregon. Eugene: Shelton-Fulton-Turnbull Co., 1941.

OMB Approval No. 1024-0018

United States Department of the Interior National Park Service

National Register of Historic Places Continuation Sheet

Section number <u>10</u> Page <u>1</u>

VERBAL BOUNDARY DESCRIPTION

The nominated area consists of all of tax lot #9800 in Lot 1, Block 3 of Christian's First Addition to Eugene, in Section 31, Township 17S, Range 3W of Lane County, Oregon. The lot measures 41 feet by 80 feet.

VERBAL BOUNDARY JUSTIFICATION

The boundaries of the nominated area are the legal bounds of the tax lot on which the house is located, as described in the Verbal Boundary Description.

National Register of Historic Places Continuation Sheet

Section number <u>Supplemental Document</u>. Page <u>1</u> Christian House, Lane County, Oregon

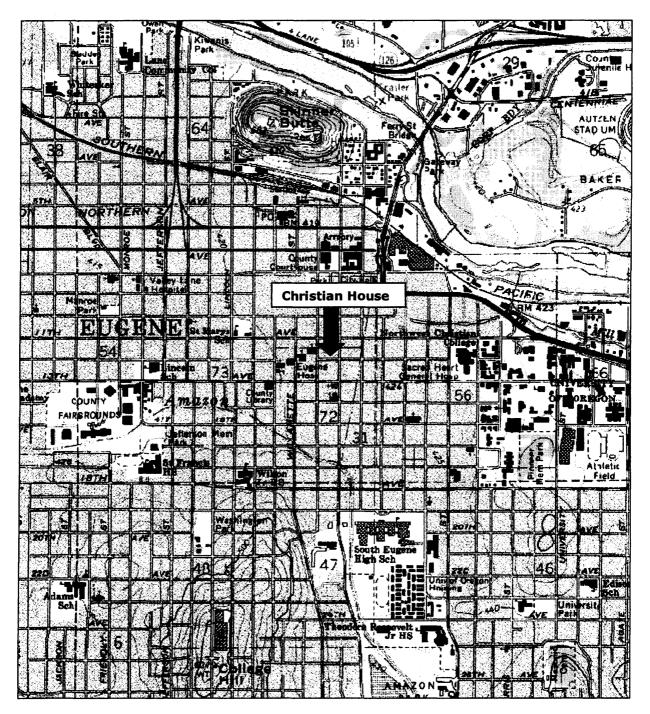


Figure 1. USGS map showing location of Christian House.

National Register of Historic Places Continuation Sheet

Section number <u>Supplemental Document.</u> Page 2 Christian House, Lane County, Oregon

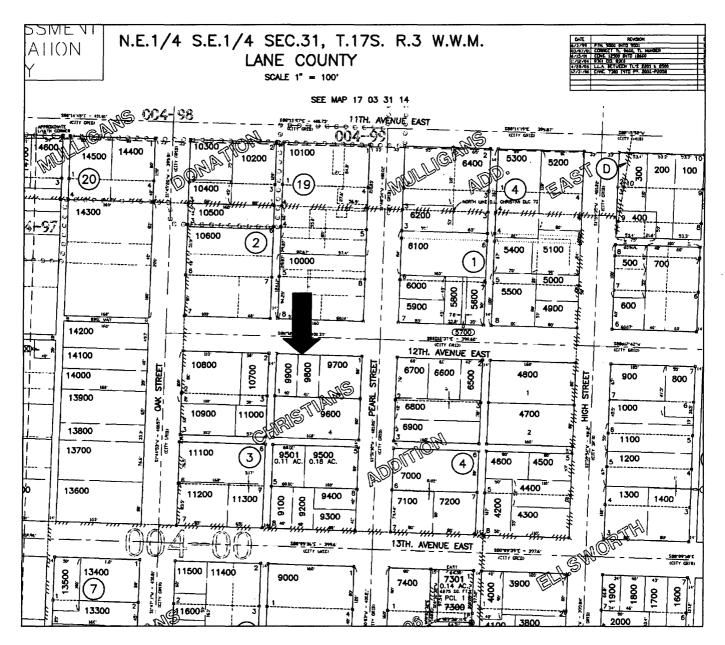


Figure 2. Eugene Tax Lot map #17033141, NE ¼, SE ¼, Section 31, Township 17 S Range 3 W. The Christian house is located on tax lot #9800.

United States Department of the Interior

National Park Service

National Register of Historic Places Continuation Sheet

Section number ______ Supplemental Document.__ Page _____ Christian House, Lane County, Oregon

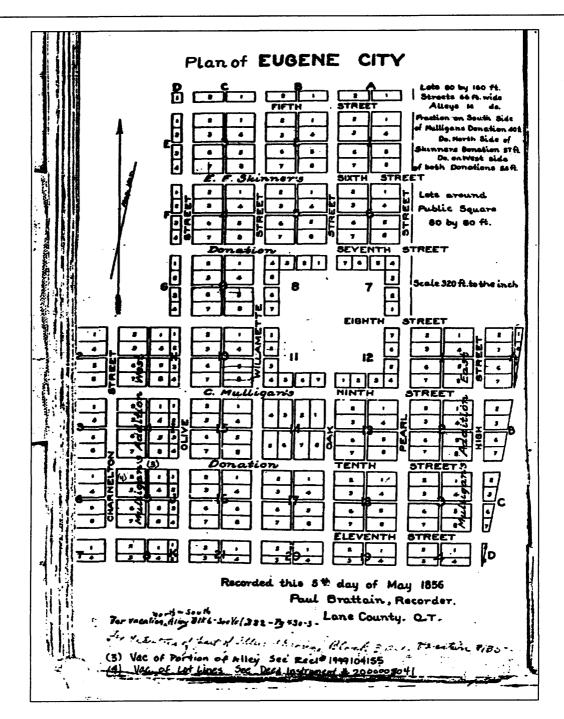


Figure 3. 1856 Plat of Eugene City. The Christian house is $\frac{1}{2}$ block south of block 19 of this map.

National Register of Historic Places Continuation Sheet

Section number <u>Supplemental Document</u>. Page <u>4</u> Christian House, Lane County, Oregon




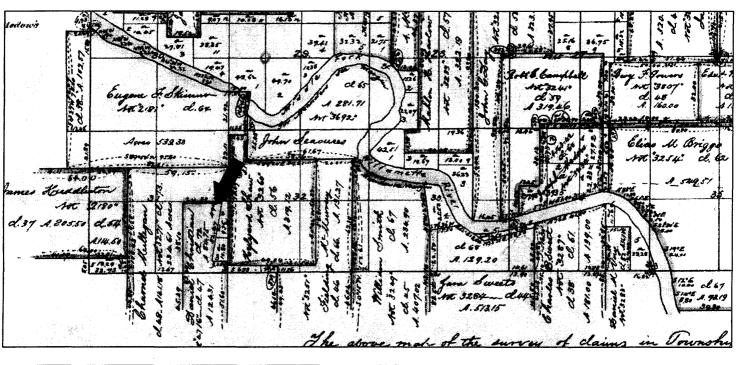
Figure 4. Kuchel & Dresel lithograph of Eugene City, 1859. (Courtesy Bancroft Library. http://content.cdlib.org/ark:/13030/tf409nb5n8/?layout=metadata&brand=oac)

United States Department of the interior

National Park Service

National Register of Historic Places Continuation Sheet

Section number <u>Supplemental Document</u>. Page <u>5</u> Christian House, Lane County, Oregon



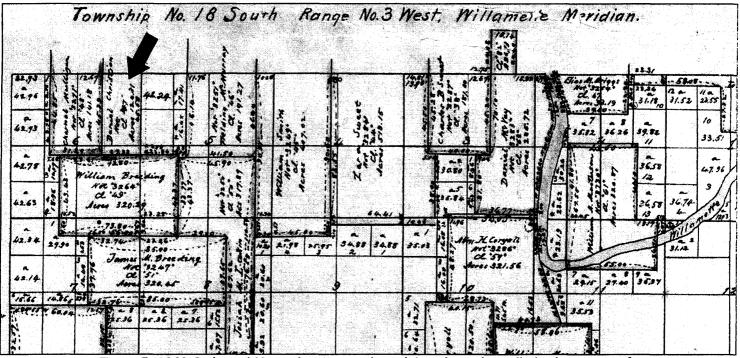
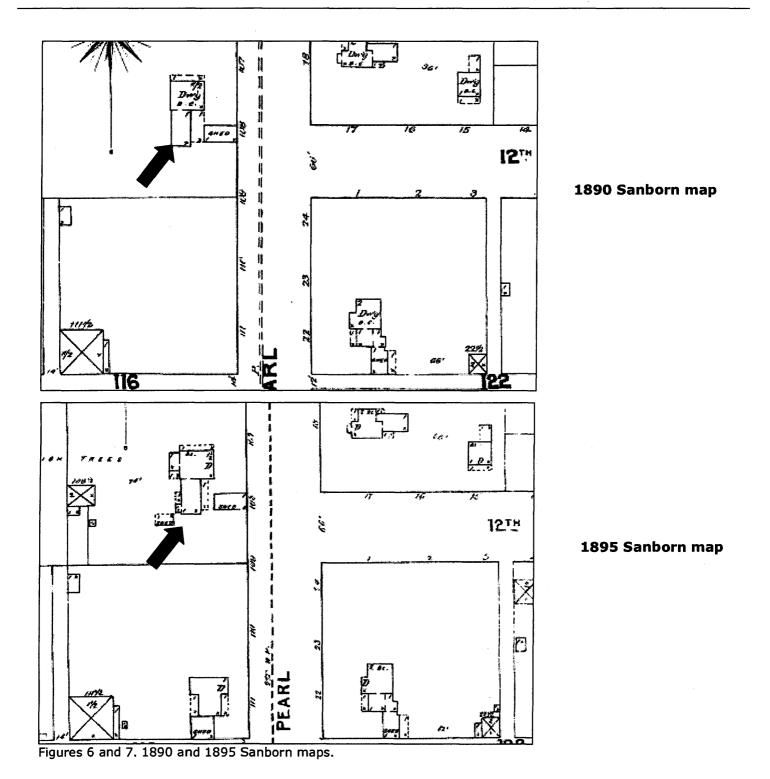


Figure 5. 1860 Cadastral Maps showing northern (above) southern (below) portions of Daniel Christian Donation Land Claim.

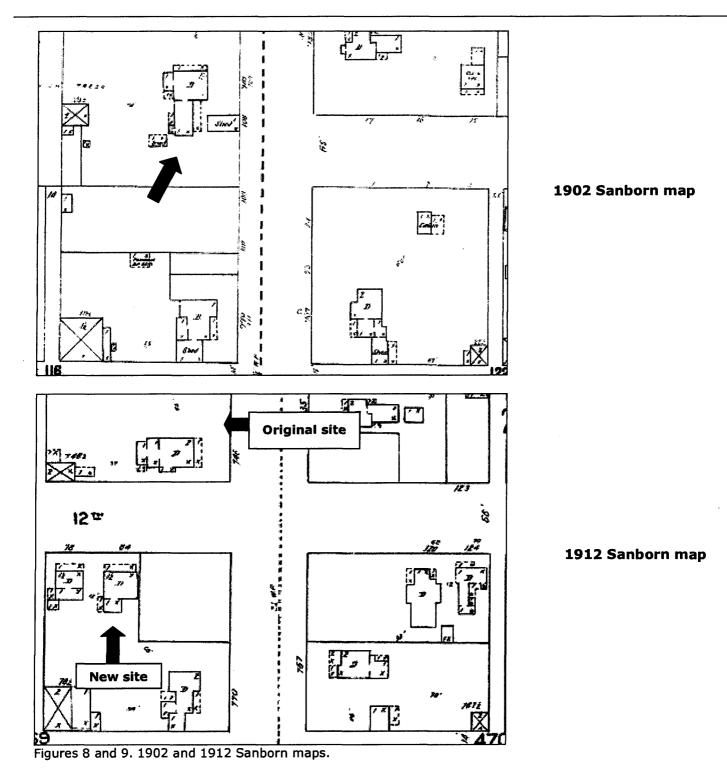
National Register of Historic Places Continuation Sheet

Section number <u>Supplemental Document.</u> Page <u>6</u> Christian House, Lane County, Oregon



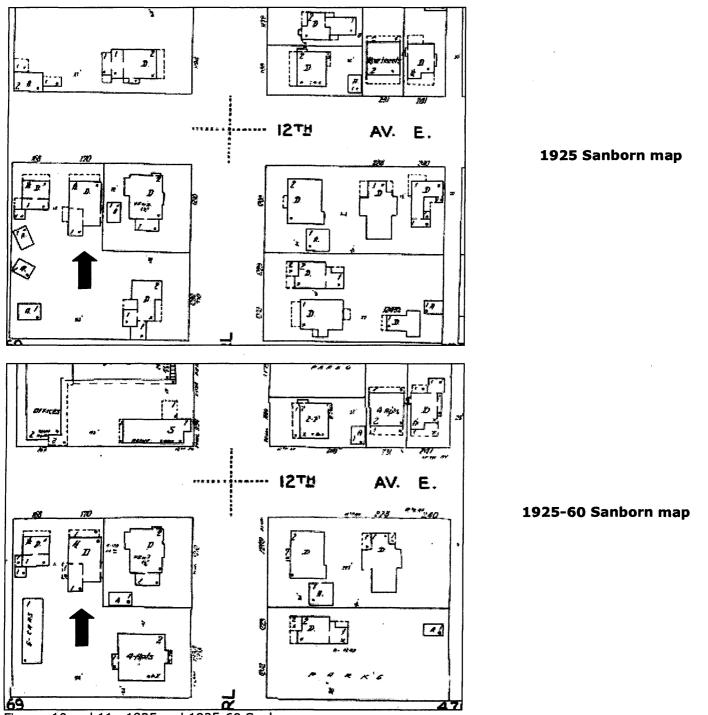
National Register of Historic Places Continuation Sheet

Section number <u>Supplemental Document</u>. Page 7 Christian House, Lane County, Oregon



National Register of Historic Places Continuation Sheet

Section number <u>Supplemental Document.</u> Page <u>8</u> Christian House, Lane County, Oregon



Figures 10 and 11. 1925 and 1925-60 Sanborn maps.

United States Department of the Interior

National Park Service

National Register of Historic Places Continuation Sheet

Section number <u>Supplemental Document.</u> Page <u>9</u> Christian House, Lane County, Oregon

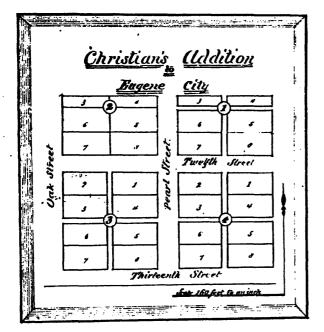


Figure 12. Christian's Addition to Eugene, 1884.

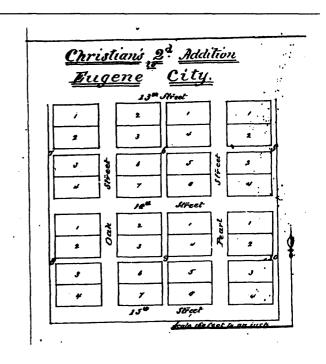


Figure 13. Christian's Second Addition to Eugene, 1885.

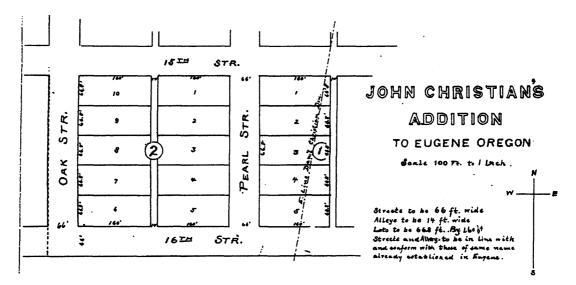
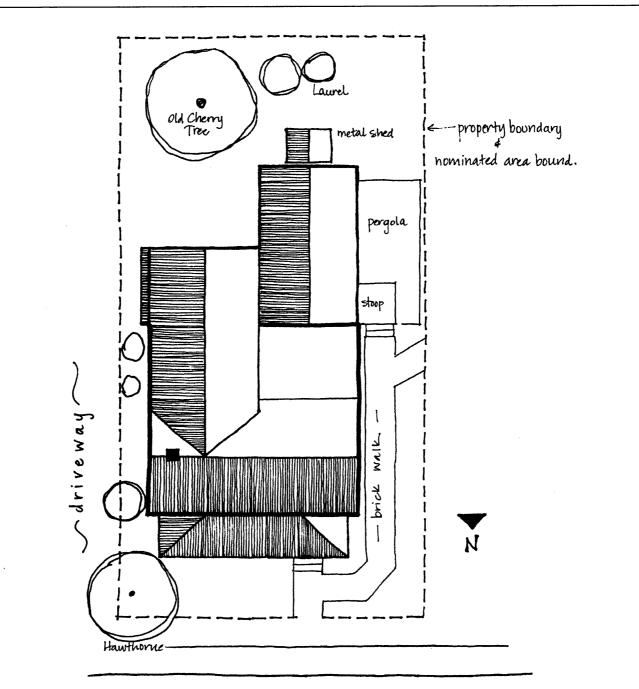


Figure 14. John Christian's Addition to Eugene, 1902.

National Register of Historic Places Continuation Sheet

Section number <u>Supplemental Document.</u> Page <u>10</u> Christian House, Lane County, Oregon



E. 12th Avenue

Figure 15. Christian House site plan.

National Register of Historic Places Continuation Sheet

Section number <u>Supplemental Document</u>. Page <u>11</u> Christian House, Lane County, Oregon

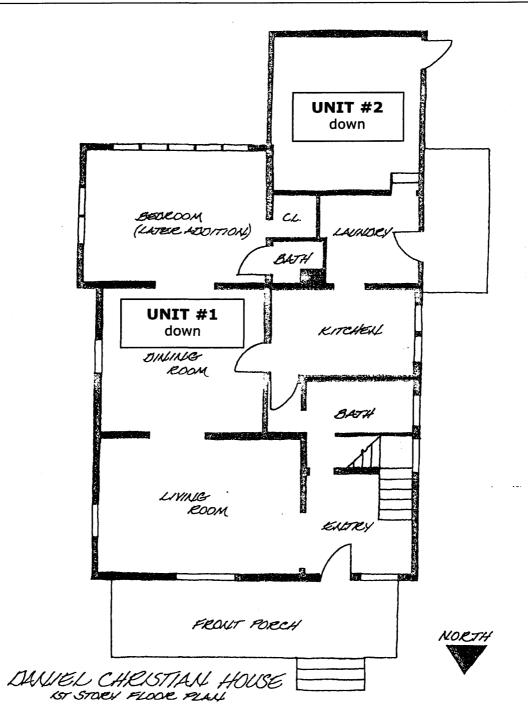


Figure 16. First floor plan (courtesy City of Eugene)

National Register of Historic Places Continuation Sheet

Section number ______Supplemental Document.__ Page ____12___ Christian House, Lane County, Oregon

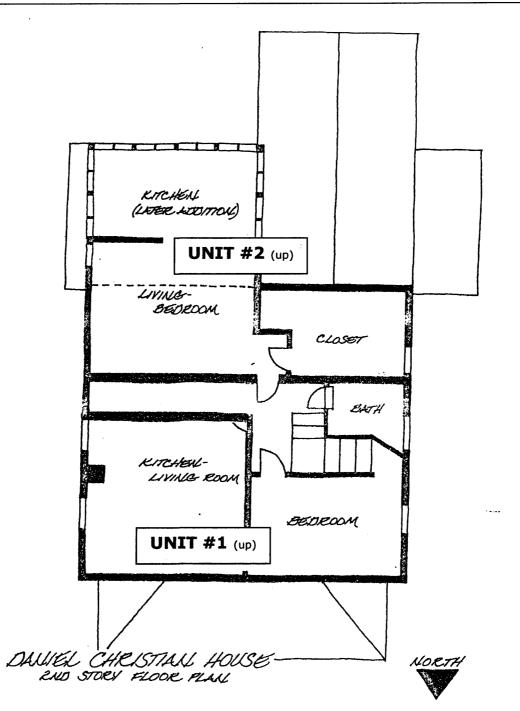


Figure 17. Second floor plan (Courtesy City of Eugene; revised by author)

National Register of Historic Places Continuation Sheet

Section number <u>Supplemental Document</u>. Page <u>13</u> Christian House, Lane County, Oregon

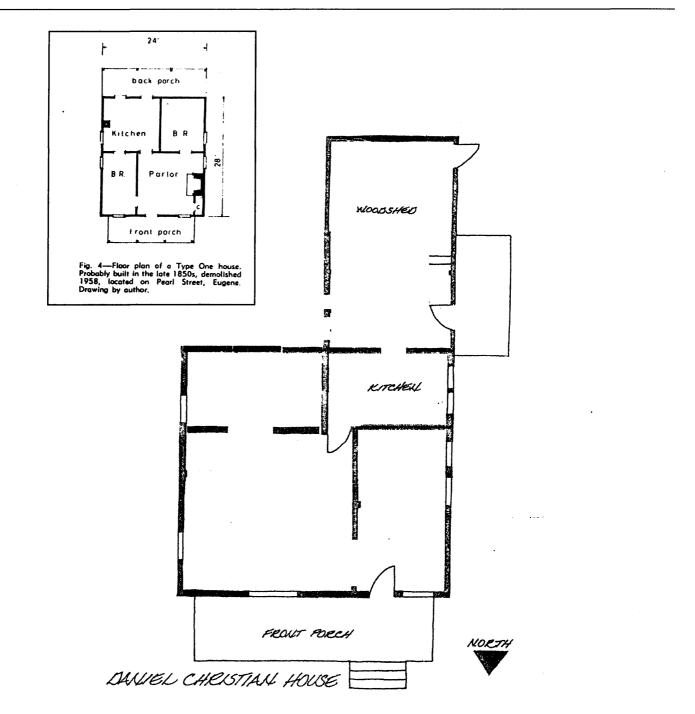


Figure. 18. Possible original configuration of first floor plan based on substructure arrangement and comparison to similar house described by Dole.

Inset: Drawing from Dole's article "Farmhouse & Barn in Early Lane County" showing Type 1 house floor plan.

NPS Form 10-900-a

Lane Co., OR County and State

OMB Approval No. 1024-0018

United States Department of the Interior National Park Service

National Register of Historic Places Continuation Sheet

Section number Photographs Page ____1

PHOTOS (Historic)

All historic photographs printed on Epson paper with Epson PictureMate ink.

- 1 of 41 Daniel and Catherine Christian House Lane County, Oregon Photographer unknown Date of photo unknown Original held at Lane County Historical Museum, number GN5017 Portrait of Daniel R. Christian III
- 2 of 41 Daniel and Catherine Christian House Lane County, Oregon Photographer unknown Date of photo unknown Original held at Lane County Historical Museum, number WR60 Portrait of Catherine Entyre Christian
- 3 of 41 Daniel and Catherine Christian House Lane County, Oregon Photographer unknown Date of photo unknown Original held by Paul Fay Christian, Carroll County, Illinois View of first frame house in Carroll County Illinois, built by Daniel Christian's father c. 1840.
- 4 of 41 Daniel and Catherine Christian House Lane County, Oregon Photographer unknown Date of photo: c 1890 Original held at Lane County Historical Museum, number GN1800 View of east elevation of Christian House while still at original location.
- 5 of 41 Daniel and Catherine Christian House Lane County, Oregon Photographer unknown Date of photo unknown. (Probably 1880-1890) Original held at Lane County Historical Museum, number GN1801 Detail view of west side of rear one-story kitchen wing.
- 6 of 41 Daniel and Catherine Christian House Lane County, Oregon Photographer unknown Date of photo: 1956

Lane Co., OR County and State

OMB Approval No. 1024-0018

United States Department of the Interior National Park Service

National Register of Historic Places Continuation Sheet

Section number <u>Photographs</u> Page <u>2</u>

Original held at Lane County Historical Museum, number GN1680 Front (north) elevation of Christian House taken from E. 12th Avenue looking south/southwest.

EXTERIOR PHOTOS (Current)

The following information is common to all current exterior photographs:

Daniel and Catherine Christian House Lane County, Oregon Photographer: Liz Carter Date of Photos: April-June 2007 Digital files held by Liz Carter, Eugene, Oregon Photographs printed on Epson paper with Epson PictureMate ink.

- 7 of 41 Christian House, front (north) elevation. Facing southeast.
- 8 of 41 Christian House, east side elevation. Facing west/northwest.
- 9 of 41 Christian House, south (rear) elevation, addition. Facing north.
- 10 of 41 Christian House, south (rear) elevation, kitchen wing. Facing northwest.
- 11 of 41 Christian House, south (rear) elevation. Facing north.
- 12 of 41 Christian House, west and south view. Facing northeast.
- 13 of 41 Christian House, west elevation partial. Facing northeast.
- 14 of 41 Christian House, west elevation. Facing south.
- 15 of 41 Christian House, east elevation detail.
- 16 of 41 Christian House, east elevation eave detail.
- 17 of 41 Christian House, northwest corner, foundation and siding treatment detail.
- 18 of 41 Christian House, west elevation, porch and entrance detail.
- 19 of 41 Christian House, west elevation, porch detail.
- 20 of 41 Christian House, west elevation, eave detail.

NPS Form 10-900-a

Lane Co., OR County and State

OMB Approval No. 1024-0018

United States Department of the Interior National Park Service

National Register of Historic Places Continuation Sheet

Section number <u>Photographs</u> Page <u>3</u>

21 of 41 Christian House, east elevation, window detail.

INTERIOR PHOTOS (Current)

The following information is common to all current interior photographs:

Daniel and Catherine Christian House Lane County, Oregon Photographer: Liz Carter Date of Photos: July 2007 Digital files held by Liz Carter, Eugene, Oregon Photographs printed on Epson paper with Epson PictureMate ink.

- 22 of 41 Christian House, living room. Facing east.
- 23 of 41 Christian House, living room. Facing west.
- 24 of 41 Christian House, view from living room through to back of house; second doorway is original exterior wall. Facing south.
- 25 of 41 Christian House, view from kitchen to dining room; exposed post & beam indicate location of original interior wall. Facing east.
- 26 of 41 Christian House, kitchen. Facing west.
- 27 of 41 Christian House, kitchen cabinets detail. Facing west.
- 28 of 41 Christian House, door on south wall of current kitchen to kitchen wing. Facing southwest.
- 29 of 41 Christian House, living room window detail. Facing east.
- 30 of 41 Christian House, interior door.
- 31 of 41 Christian House, interior trim detail.
- 32 of 41 Christian House, original exterior siding used to patch interior wall.
- 33 of 41 Christian House, entry with fixed window and front door. Facing north.
- 34 of 41 Christian House, entry staircase detail. Facing southwest.

United States Department of the Interior National Park Service

National Register of Historic Places Continuation Sheet

Section number Photographs Page 4

- 35 of 41 Christian House, staircase. Facing east.
- 36 of 41 Christian House, upstairs hallway. Facing east.
- 37 of 41 Christian House, upstairs apartment Unit 2. Facing southeast
- 38 of 41 Christian House, upstairs apartment Unit 2. Facing southwest.
- 39 of 41 Christian House, upstairs apartment Unit 2, kitchen. Facing west.
- 40 of 41 Christian House, upstairs apartment Unit 2, kitchen. Facing southeast.
- 41 of 41 Christian House, upstairs apartment Unit 2, closet with last original sash. Facing west.