

## **United States Department of the Interior**

NATIONAL PARK SERVICE 1849 C Street, N.W. Washington, D.C. 20240

The attached property, Short Bridge in Linn County, OREGON, reference number 79002113, and part of the Oregon Covered Bridges Thematic Resource, was listed in the National Register of Historic Places by the Keeper of the National Register on 11/29/1979, as evidenced by the FEDERAL REGISTER/WEEKLY LIST Vol. 45 number 54, notice of Tuesday, March 18, 1980, page 17475. The attached nomination form is a copy of the original documentation provided to the Keeper at the time of listing.

Keeper of the National Register of Historic Places

2-2-2vl

Date

## THE TIC GROUP NOMINATION ORLGON COVERED BRIDGES

Bridge Name and	l Number	Short Bridge, Index No. 44	
County Linn			
Stream or River	South	Santiam River	
Location High	Deck Road,	off Highway 20, at Cascadia, ca.13	miles East of Sweet Home
NW <sub>4</sub> .	SE¼ Sec. 36,	T.13S., R.2E., W.M.	
Zone	10 E539145	N4915270 Sweet Home Quadrang	le .
Acreage and Bou	ndary Descri	ption Full width of road right-of	-way
for t	he distance	between abutments and ten feet add	itional
at ei	ther end, co	ntaining in all approximately 7500	square feet.
Present Owner Li		ounty Board of Commissioners	
	Linn C	ounty Courthouse	
:	Albaný	, OR 97321	
Date of Constru	ction	1945	
Description of	Bridge		
Leng	th of span	105 feet	t e
Trus	s type	Howe truss	
Cladding Roofing		Board and batten, central sections open, rafters to deck, with flam	s of side walls
		Shingled gable roof	ou our oung do base.
Deck	ing	Wood	
tions of side w		nclosed.Beams exposed at gable ends	Central sec- Railings and


Originally named for the nearby topographic feature, Whisky Butte, the bridge was later renamed for long-time area resident Gordon Short.

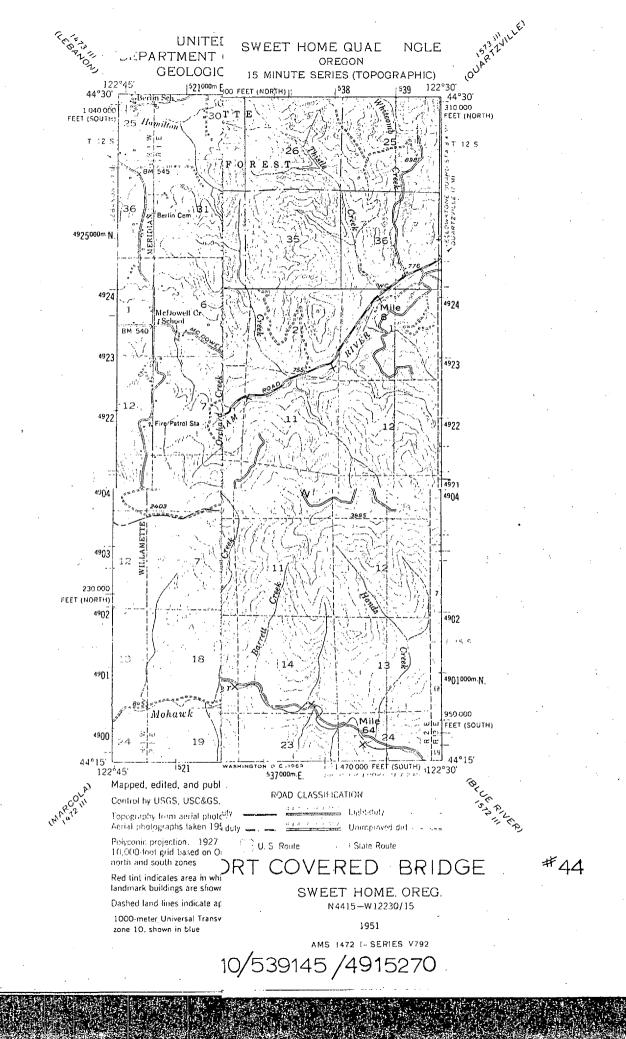
Legal description is included in the appropriate County Road Department right-of-way files and County Deed Records.

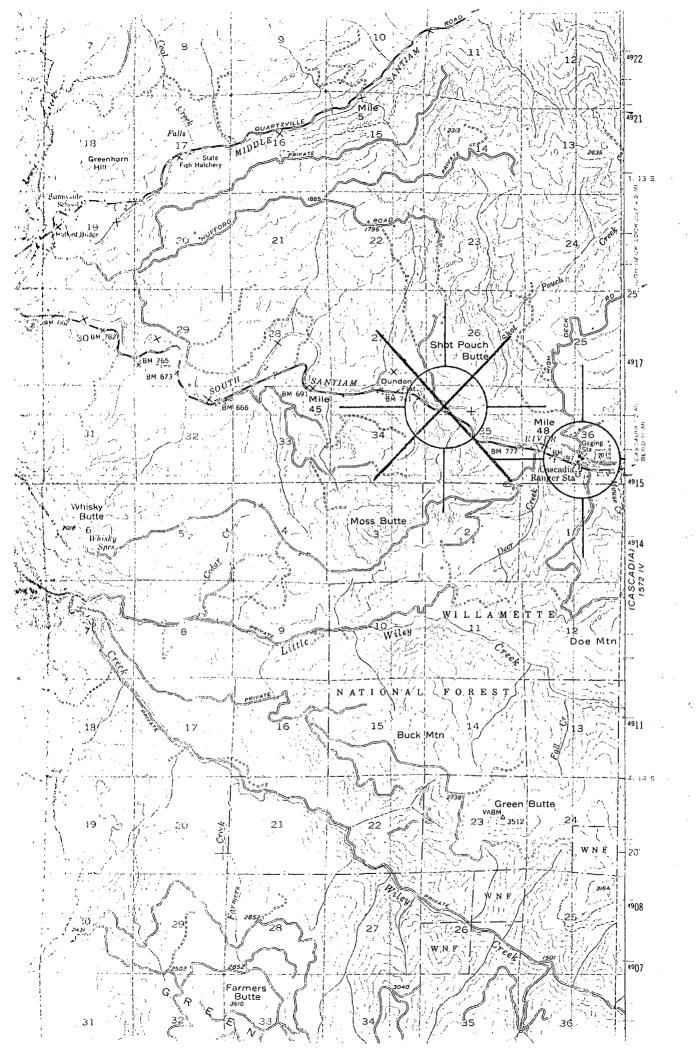
Information based on following sources: Statewide Inventory Form prepared by Stephen Dow Beckham, 1976. Typescript on Oregon Covered Bridges by Nick and Bill Cockrell, 1977.

Bridge Index No. 44 Short Covered Bridge Vicinityof Cascadia Linn County, Oregon South Elevation

Nick and Bill Cockrell Photo, 1976 751 Piedmont NW Salem, OR 97304







Short Bridge Stream: South For the Santiam River Built: 1945

World Guide No.: 37-22-09

T S E S36 Truss: Howe Length: 105 feet

#44

The Short Bridge is the sole survivor of the South Fork of the Santiam River covered bridges, and is one of the few remaining to have a wooden shingle roof, and not a metal one. Although the peeling paint makes the bridge appear older than its age, the railings and approaches were recently renovated.

when the wooden housed structure was built, the bridge was known more commonly as the Whiskey Butte Bridge, but was renamed for a long-time area resident, Gordon Short. The bridge is not planned to be replaced and will serve the logging interests in the area.

The drive along the South Santiam River from Sweet Home to Cascadia truly makes the trip to Short Bridge an enjoyable one. Foster Reservior, Green Peter Dam, and the ghost town of Cuartzville sourround the bridge site.

To get there: Take Highway # 20 to Sweethome and continue east past Foster Dam toward Cascadia. Near the city limits of Cascadia, turn off of Highway 20 at High Deck Road. The bridge is just off the highway on High Deck Road.