

> UNITED STATES DEPARTMENT OF THE INTERIOR NATIONAL PARK SERVICE

NATIONAL REGISTER OF HISTORIC PLACES PROPERTY PHOTOGRAPH FORM

FOR NPS USE ONLY RECIEVED DEC 3 0 1975 JUN 2 9 1976 DATE ENTERED

SEE INSTRUCTIONS IN HOW TO COMPLETE NATIONAL REGISTER FORMS TYPE ALL ENTRIES -- ENCLOSE WITH PHOTOGRAPH

NAME

HISTORIC Waycross Historic District

AND/OR COMMON

LOCATION

CITY, TOWN Waycross

___VICINITY OF Ware

STATE

Georgia COUNTY

PHOTO REFERENCE

PHOTO CREDIT David J. Kaminsky

July, 1975 DATE OF PHOTO

NEGATIVE FILED AT Department of Natural Resources

IDENTIFICATION

DESCRIBE VIEW, DIRECTION, ETC. IF DISTRICT. GIVE BUILDING NAME & STREET

Lee Street, photographer facing southwest



UNITED STATES DEPARTMENT OF THE INTERIOR NATIONAL PARK SERVICE

NATIONAL REGISTER OF HISTORIC PLACES PROPERTY PHOTOGRAPH FORM

FOR NPS LISE ONLY RECIEVED DEC 3 0 1975

SEE INSTRUCTIONS IN HOW TO COMPLETE NATIONAL REGISTER FORMS TYPE ALL ENTRIES -- ENCLOSE WITH PHOTOGRAPH

| | | ١ |
|---|------|---|
| 1 | NAME | |

Waycross Historic District HISTORIC

AND/OR COMMON

LOCATION

CITY, TOWN Waveross VICINITY OF

Ware

STATE

Georgia

COUNTY

PHOTO REFERENCE

David J. Kaminsky PHOTO CREDIT

July, 1975 DATE OF PHOTO

Department of Natural Resources NEGATIVE FILED AT

IDENTIFICATION

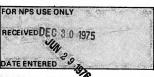
DESCRIBE VIEW, DIRECTION, ETC. IF DISTRICT. GIVE BUILDING NAME & STREET

W. W. Beach Residence, 405 Lee Street, Photographer facing east

GPO 892-454



NATIONAL REGISTER OF HISTORIC PLACES PROPERTY PHOTOGRAPH FORM



SEE INSTRUCTIONS IN HOW TO COMPLETE NATIONAL REGISTER FORMS
TYPE ALL ENTRIES -- LENGLOSE WITH PHOTOGRAPH

1 NAME

HISTORIC Waycross Historic District

AND/OR COMMON

2 LOCATION

CITY, TOWN Waycross

____VICINITY OF

Ware

COUNTY

Georgia

STATE

1 PHOTO REFERENCE

PHOTO CREDIT David J. Kaminsky

DATE OF PHOTO July, 1975

NEGATIVE FILED AT

Department of Natural Resources

4 IDENTIFICATION

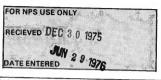
DESCRIBE VIEW, DIRECTION, ETC. IF DISTRICT, GIVE BUILDING NAME & STREET

PHOTO NO. 307/3

Blackshear House, 705 Gilmore Street, photographer facing east



NATIONAL REGISTER OF HISTORIC PLACES PROPERTY PHOTOGRAPH FORM



SEE INSTRUCTIONS IN HOW TO COMPLETE NATIONAL REGISTER FORMS TYPE ALL ENTRIES -- ENCLOSE WITH PHOTOGRAPH

1 NAME

HISTORIC

Waycross Historic District

AND/OR COMMON

2 LOCATION

CITY. TOWN Waycross

____VICINITY OF

Ware

STATE Georgia

COUNTY

3 PHOTO REFERENCE

PHOTO CREDIT David J. Kaminsky

DATE OF PHOTO July, 1975

NEGATIVE FILED AT Department of Natural Resources

4 IDENTIFICATION

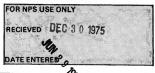
DESCRIBE VIEW, DIRECTION, ETC. IF DISTRICT, GIVE BUILDING NAME & STREET

PHOTO NO. 4 H/B

Thornton Residence, Gilmore Street, photographer facing east.



NATIONAL REGISTER OF HISTORIC PLACES PROPERTY PHOTOGRAPH FORM



SEE INSTRUCTIONS IN HOW TO COMPLETE NATIONAL REGISTER FORMS

TYPE ALL ENTRIES -- ENCLOSE WITH PHOTOGRAPH

| 4 | NAME |
|---|----------|
| | TAUTAINE |

HISTORIC Waveros

Waycross Historic District

AND/OR COMMON

2 LOCATION

CITY, TOWN

Waycross

___VICINITY OF

Ware

STATE Georgia

COUNTY

3 PHOTO REFERENCE

PHOTO CREDIT

David J. Kaminsky

DATE OF PHOTO

July, 1975

NEGATIVE FILED AT

Department of Natural Resources

4 IDENTIFICATION

DESCRIBE VIEW, DIRECTION, ETC. IF DISTRICT, GIVE BUILDING NAME & STREET

ното но. 5 07.13

Livingstone Residence, 407 Gilmore Street, Photographer facing east

GPO 892-454



UNITED STATES DEPARTMENT OF THE INTERIOR
NATIONAL PARK SERVICE

NATIONAL REGISTER OF HISTORIC PLACES PROPERTY PHOTOGRAPH FORM

FOR NPS USE ONLY

RECEIVED DEC 3 0 1975

DATE ENTERED JUN 2 9 1976

SEE INSTRUCTIONS IN HOW TO COMPLETE NATIONAL REGISTER FORMS
TYPE ALL ENTRIES - ENCLOSE WITH PHOTOGRAPH

Ware

| 1 N. | AME |
|------|-----|
|------|-----|

HISTORIC Waycross Historic District

AND/OR COMMON

2 LOCATION

CITY, TOWN

_VICINITY OF

COUNTY

STATE

Georgia

1 PHOTO REFERENCE

PHOTO CREDIT David J. Kaminsky

Waycross

DATE OF PHOTO July, 1975

NEGATIVE FILED AT Department of Natural Resources

4 IDENTIFICATION

DESCRIBE VIEW, DIRECTION, ETC. IF DISTRICT, GIVE BUILDING NAME & STREET

10TO NO. 6 0 13

Hamilton House (foreground) and Serenity House (background), Gilmore at Drane Streets, photographer facing southwest



NATIONAL REGISTER OF HISTORIC PLACES PROPERTY PHOTOGRAPH FORM

FOR NPS USE ONLY DEC 3 0 1975 RECIEVED

SEE INSTRUCTIONS IN HOW TO COMPLETE NATIONAL REGISTER FORMS TYPE ALL ENTRIES -- ENCLOSE WITH PHOTOGRAPH

| 1 | NAME |
|---|------|
| | |

Waycross Historic District HISTORIC

AND/OR COMMON

LOCATION

CITY, TOWN Waveross VICINITY OF

Ware

Georgia STATE

COUNTY

PHOTO REFERENCE

PHOTO CREDIT David J. Kaminsky

July, 1975 DATE OF PHOTO

NEGATIVE FILED AT Department of Natural Resources

IDENTIFICATION

DESCRIBE VIEW, DIRECTION FTC, IF DISTRICT, GIVE BUILDING NAME & STREET

PHOTO NO.

Niemer Residence, photographer facing south



> UNITED STATES DEPARTMENT OF THE INTERIOR NATIONAL PARK SERVICE

NATIONAL REGISTER OF HISTORIC PLACES PROPERTY PHOTOGRAPH FORM

FOR NPS USE ONLY RECIEVED DEB 3 0 1975 JUN 2 9 1976 DATE ENTERED

SEE INSTRUCTIONS IN HOW TO COMPLETE NATIONAL REGISTER FORMS TYPE ALL ENTRIES -- ENCLOSE WITH PHOTOGRAPH

NAME

HISTORIC Wavcross Historic District

AND/OR COMMON

LOCATION

CITY, TOWN

Waycross

_VICINITY OF

Ware

STATE

COUNTY

PHOTO REFERENCE

PHOTO CREDIT David J. Kaminsky DATE OF PHOTO July, 1975

Georgia

NEGATIVE FILED AT

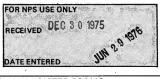
Department of Natural Resources

IDENTIFICATION

DESCRIBE VIEW, DIRECTION, ETC. IF DISTRICT, GIVE BUILDING NAME & STREET Bailey Residence, Howe Street, photographer facing west



NATIONAL REGISTER OF HISTORIC PLACES PROPERTY PHOTOGRAPH FORM



SEE INSTRUCTIONS IN HOW TO COMPLETE NATIONAL REGISTER FORMS TYPE ALL ENTRIES -- ENCLOSE WITH PHOTOGRAPH

NAME

HISTORIC

Waycross Historic District

AND/OR COMMON

LOCATION CITY, TOWN

Waycross

VICINITY OF

COLLNTY Ware

STATE Georgia

PHOTO REFERENCE

PHOTO CREDIT David J. Kaminsky DATE OF PHOTO

July, 1975

NEGATIVE FILED AT

Department of Natural Resources

IDENTIFICATION

DESCRIBE VIEW, DIRECTION, ETC. IF DISTRICT, GIVE BUILDING NAME & STREET

Bungalows, Eads Street, photographer facing southeast



UNITED STATES DEPARTMENT OF THE INTERIOR
NATIONAL PARK SERVICE

NATIONAL REGISTER OF HISTORIC PLACES PROPERTY PHOTOGRAPH FORM

RECEIVED DEC 3 0 1975
JUN 2 9 1976

SEE INSTRUCTIONS IN HOW TO COMPLETE NATIONAL REGISTER FORMS

TYPE ALL ENTRIES - ENCLOSE WITH PHOTOGRAPH

1 NAME

HISTORIC Waycross Historic District

AND/OR COMMON

2 LOCATION

CITY, TOWN

Waycross

___VICINITY OF

Ware

COUNTY

Georgia ST.

STATE

3 PHOTO REFERENCE

PHOTO CREDIT David J. Kaminsky

DATE OF PHOTO July, 1975

NEGATIVE FILED AT Department of Natural Resources

4 IDENTIFICATION

DESCRIBE VIEW, DIRECTION, ETC. IF DISTRICT, GIVE BUILDING NAME & STREET

HOTO NO. 10 0 13

Alcoholic Treatment Center, Screven Avenue, photographer facing southeast



Form No. 10-301a

UNITED STATES DEPARTMENT OF THE INTERIOR
NATIONAL PARK SERVICE

NATIONAL REGISTER OF HISTORIC PLACES PROPERTY PHOTOGRAPH FORM

RECEIVED DEC 3 0 1975

JUN 2 9 1976

SEE INSTRUCTIONS IN HOW TO COMPLETE NATIONAL REGISTER FORMS
TYPE ALL ENTRIES -- ENCLOSE WITH PHOTOGRAPH

| _ | | |
|---|----|----|
| 1 | NA | ME |

HISTORIC Waycross Historic District

AND/OR COMMON

2 LOCATION

CITY TOWN Waycross

_VICINITY OF

Ware

county Georgia

STATE

3 PHOTO REFERENCE

PHOTO CREDIT David J. Kaminsky

DATE OF PHOTO July, 1975

NEGATIVE FILED AT Department of Natural Resources

4 IDENTIFICATION

DESCRIBE VIEW, DIRECTION, ETC. IF DISTRICT, GIVE BUILDING NAME & STREET

PHOTO NO. 11 0x /3

Residences, Gilmore at Kellock Streets, photographer facing northwest



UNITED STATES DEPARTMENT OF THE INTERIOR
NATIONAL PARK SERVICE

NATIONAL REGISTER OF HISTORIC PLACES PROPERTY PHOTOGRAPH FORM

RECEIVED DEC 3 0 1975

SEE INSTRUCTIONS IN HOW TO COMPLETE NATIONAL REGISTER FORMS
TYPE ALL ENTRIES - LENCLOSE WITH PHOTOGRAPH

1 NAME

HISTORIC Waycross Historic District

AND/OR COMMON

2 LOCATION

CITY, TOWN Waver

Waycross -___VICINITY OF

Ware COUNTY

Georgia

STATE

3 PHOTO REFERENCE

PHOTO CREDIT David J. Kaminsky

DATE OF PHOTO July, 1975

NEGATIVE FILED AT

Department of Natural Resources

4 IDENTIFICATION

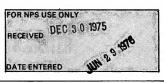
DESCRIBE VIEW, DIRECTION, ETC. IF DISTRICT, GIVE BUILDING NAME & STREET

PHOTO NO. 12 08/3

Funeral Home, Drane at Brunel, Railroad Depot in background photographer facing northwest



NATIONAL REGISTER OF HISTORIC PLACES PROPERTY PHOTOGRAPH FORM



SEE INSTRUCTIONS IN HOW TO COMPLETE NATIONAL REGISTER FORMS TYPE ALL ENTRIES -- ENCLOSE WITH PHOTOGRAPH

| 1 | NAME |
|---|------|
| | |

HISTORIC Waycross Historic District

AND/OR COMMON

2 LOCATION

CITY, TOWN

Waycross

___VICINITY OF

Ware

COUNTY

STATE

3 PHOTO REFERENCE

PHOTO CREDIT David J. Kaminsky

DATE OF PHOTO July, 1975

Georgia

NEGATIVE FILED AT

Department of Natural Resources

4 IDENTIFICATION

DESCRIBE VIEW, DIRECTION, ETC. IF DISTRICT, GIVE BUILDING NAME & STREET

Reynolds Street, photographer facing west

PHOTO NO. 13 0/ /3