NPS Form 10-900 (Oct. 1990)

United States Department of the Interior National Park Service

National Register of Historic Places Registration Form

かる

This form is for use in nominating or requesting determinations for individual properties and districts. See instructions in *How to Complete the National Register of Historic Places Registration Form* (National Register Bulletin 16A). Complete each item be marking "x" in the appropriate box or by entering the information requested. If an item does not apply to the property being documented, enter "N/A" for "not applicable". For functions, architectural classification, materials, and areas of significance, enter only categories and subcategories from the instructions. Place additional entries and narrative items on continuation sheets (NPS Form 10-900a). Use a typewriter, word processor, or computer to complete all items.

istoric name March Route of Rochambeau's Army: Ridgebury	Road
ther names/site number <u>N/A</u>	
. Location	
Ridgebury Road, from intersection with Old Stagecoach Road 1,600 feet south	
ty or townRidgefield	_ □ vicinity
tate <u>Connecticut</u> code <u>CT</u> county <u>Litchfield</u> code <u>005</u>	zip code06877
State/Federal Agency Certification	
does not meet the National Register criteria. I recommend that this property be considered significant continuationally in statewide continuation sheet for additional comments.) March 17, 2003 Signature of certifying official/Title Date John W. Shannahan, Director, Connecticut Historical Commission State or Federal agency and bureau In my opinion, the property meets does not meet the National Register criteria. (See continuation comments.)	n sheet for additional
Signature of certifying official/Title Date	
State or Federal agency and bureau	

Name of Property	roperty County and State					
5. Classification						
Ownership of Property (Check as many boxes as apply)	Category of Property (Check only one box)	Number of Resources within Property (Do not include previously listed resources in the count)				
☐ private	☐ building(s)	Contributing	Noncontributing			
■ public-local	■ district			buildings		
☐ public-State	□ site	1		sites		
☐ public-Federal	☐ structure			structures		
	☐ object			objects		
		1	0	Total		
Name of related multiple (Enter "N/A" if property is not part of Rochambeau's Army in C	of a multiple property listing.)	Number of cont the National Re	tributing resources p gister 	oreviously listed in		
6. Function or Use Historic Functions		Current F	unctions			
(Enter categories from instructions)		(Enter categories from instructions)				
TRANSPORTATION: road-related		TRANSPO	ORTATION: road-rela	nted		
7. Description						
Architectural Classification (Enter categories from instructions)		Materials (Enter categories from instructions)				
N/A		foundation	1 <u>N/A</u>			
		walls	N/A			
		 roof	N/A			
		other	····			

Litchfield County, CT

Narrative Description

(Describe the historic and current condition of the property on one or more continuation sheets.)

March Route of Rochambeau's Army: Ridgebury Road

National Register of Historic Places Continuation Sheet

Page 1

March Route of Rochambeau's Army:
Ridgebury Road
Ridgefield, Litchfield County, CT
(Rochambeau's Army in Connecticut, 1780-1782
Multiple Property Listing)

Description:

Section number

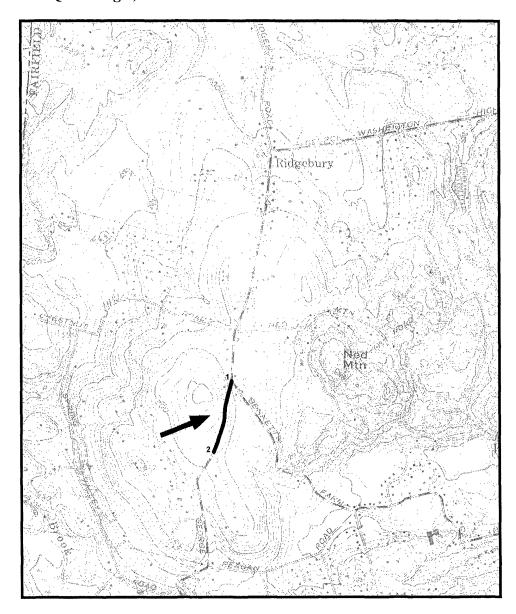
Ridgebury Road is the main road through the village of Ridgebury, located within the town of Ridgefield, Connecticut. The nominated portion is oriented in a north-south direction, beginning at the intersection with Old Stage Coach Road and running approximately 1,600 feet south, just past Hussar's Camp Place on the west, to a private road on the east side. The road is paved, approximately 24 feet wide, with a set of utility poles along the west side (Photograph 1). On the east side, the road offers long vistas of gently sloped open fields, separated by stone walls and tree lines (Photograph 2). At the north end there is a small apple orchard, with the remainder used for hay production.

The roadway is bordered by grassy shoulders, with stone walls on both sides, creating a total roadway width of approximately 50 feet. The stone wall on the east side is the more continuous and intact (Photograph 3). The west side stone wall, while more tumbled down and interrupted for driveways, is nevertheless discernible for nearly the entire length of the nominated portion (Photograph 4). There is modern residential development on the west side, but the houses are set so far back that they do not interrupt the perception of this portion of Ridgebury Road as a country road.

National Register of Historic Places Continuation Sheet

Section number 7 Page 2

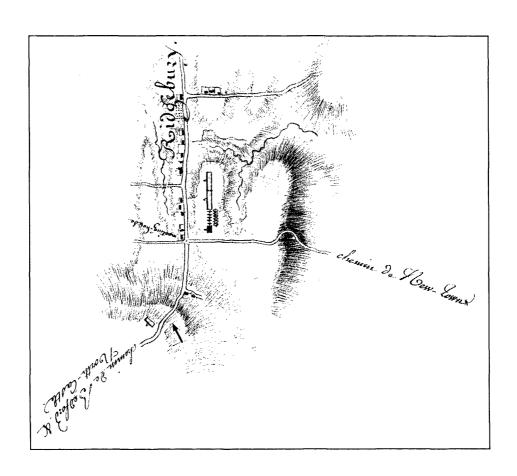
Figure 1: March route along Ridgebury Road, as shown on U.S.G.S. Peach Lake Quadrangle, 1:24000



National Register of Historic Places Continuation Sheet

Section number 7 Page 3

Excerpt from the Ridgebury camp map, as drawn by Louis-Alexandre Berthier, military engineer for the French army, with the portion represented by Ridgebury Road indicated by an arrow (from Rice and Brown 1972). The building indicated as the "meeting house" is an earlier Congregational church building, then in use by the Episcopalians. The contingent shown at the lower left is a group of chasseurs and grenadiers posted to guard the main camp.



National Register of Historic Places Continuation Sheet

Page 4

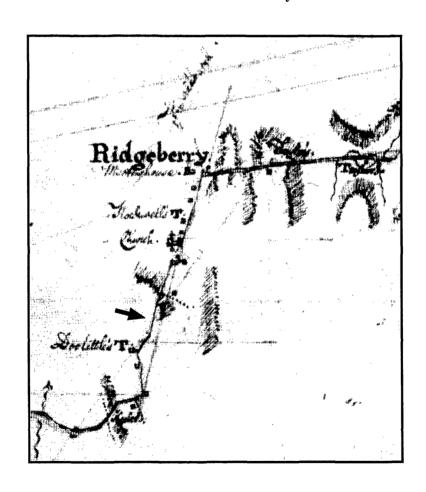
Figure 3: Ridgebury as shown on the Library of Congress's map of Tryon's expedition to Danbury, 1777, with the nominated portion of Ridgebury Road indicated by an arrow.



National Register of Historic Places Continuation Sheet

Section number 7 Page 5

Ridgebury as drawn for Washington's army, with the nominated portion of Ridgebury Road indicated by an arrow. The road from Danbury taken by the French is not shown on this map. However, the row of houses along the west side of the road, between the [Episcopal] Church and the Congregational meetinghouse, corresponds closely to those shown on the Berthier map. Erskine-DeWitt No. 44, "Contraction of the Road from Danbury to Crompond," Collection of the New-York Historical Society.



Record #

59 South Prospect Street, Hartford, CT 06106

National Register of Historic Places Continuation Sheet

Section number 8 Page 1

March Route of Rochambeau's Army:
Ridgebury Road
Ridgefield, Litchfield County, CT
(Rochambeau's Army in Connecticut, 1780-1782
Multiple Property Listing)

Significance:

Ridgebury Road in Ridgefield is significant because it recalls the appearance of the Connecticut countryside as it was seen by the passing French army in the Revolutionary War (Criterion A). The gently rolling fields visible to the east, defined by stone walls and tree lines, are undoubtedly similar to the vista seen by the French troops as they broke camp in Ridgebury and began their march into New York State, where they met up with the Continental troops under the command of George Washington. Pierre-Francois Beville, Rochambeau's quartermaster, noted that the country in the vicinity of Ridgebury was "quite open and well-cultivated," and George Flohr, a soldier in the Royal Deux-Ponts regiment, compared Ridgebury to "a beautiful gentleman's manor" (Rice and Brown 1971: II, 14; Flohr, 1787). The nominated portion is the only positively identified segment in the western half of the state to retain its open and undeveloped character.

The French infantry camped at Ridgebury the first week of July in 1781, following strict military protocol because of the proximity of British forces. Advance sentries were placed at all the roads leading in from New York, and a contingent of grenadiers and chausseurs was stationed a mile ahead of the main encampment as further protection. Marching as two brigades, the French forces joined the American army at Phillipsburg, New York, where they remained for a month. This circumstance caused British authorities to presume their intention was to attack or at least threaten New York, their true purpose becoming evident only at the very end of August, when the combined army set off for Virginia and the decisive battle at Yorktown.

The authenticity of the nominated section of road as part of the Rochambeau route is indisputable. The scattered houses on the broad ridge top and the surrounding topography are very distinctive and were shown in detail on maps prepared by all three belligerents involved in the conflict (see Figures 2-4). In addition to the settlement of Ridgebury itself, the steep, winding course of Ridgebury Road south of the nominated portion is evident both on the maps and as a landmark in the written itinerary used by the French army.

United States Department of the Interior

National Park Service

National Register of Historic Places Continuation Sheet

Section number 9 Page 1

March Route of Rochambeau's Army:
Ridgebury Road
Ridgefield, Litchfield County, CT
(Rochambeau's Army in Connecticut, 1780-1782
Multiple Property Listing)

Bibliography:

Erskine, Robert

c.1779 "Contraction of Road from Danbury to Crompond." Manuscript map, Erskine-DeWitt Map Collection, No. 44, New-York Historical Society, New York.

Flohr, Georg Daniel

1787 Excerpts from an unpublished journal. Manuscript. Translated by Robert Selig.

Harper, M., B. Clouette, and R. Harper

1999 The Rochambeau Project: Historical and Archaeological Documentation of the French Army's Marches through Connecticut in 1781 and 1782. Storrs, CT: PAST, Inc. and Keegans Associates. Prepared for the Connecticut Historical Commission.

Hurd, D. Hamilton

1881 History of Fairfield County, Connecticut. Philadelphia: J. W. Lewis & Co.

Rice, Howard C., Jr. and Anne S. K. Brown, eds.

1972 *The American Campaigns of Rochambeau's Army 1780, 1781, 1782, 1783.* Princeton, N.J. and Providence, R.I.: Jointly published by Princeton University Press and Brown University Press. Two volumes. Includes the maps prepared by the French army and the journals of Berthier, Béville, Clermont-Crèvecoeur, and Verger.

Ridgefield Connecticut Tercentenary Committee

1935 Ridgefield, Connecticut, 1708-1935. Map of march routes and historic buildings and sites.

Tryon, William

1777 Map of the Route of General William Tryon's Expedition. Manuscript, Library of Congress; photostat, Connecticut State Library.

March Route of R Name of Property	ochambeau's Army: Ridgebury Road	_	County and State			
10. Geographica	I Data		•			
iv. Geographica	ii Data					
Acreage of Prope	erty approx. 2 acres					
I I mark mark						
UTM References (Place additional UTM r	references on a continuation sheet.)					
	4578 160	3	Zono Egoting	Northing		
Zone Easting 2 18 623 010	Northing 4577 710	4	Zone Easting	Northing		
Verbal Boundary	Description		☐ See continuation sheet			
	es of the property on a continuation sheet.)					
Boundary Justifi (Explain why the bound	cation aries were selected on a continuation sheet.)					
11. Form Prepar	ed By					
441-	M II	CI.				
name/title	Mary Harper, Archaeologist, and Bruc	e Cloue	te, Historian			
organization]	Public Archaeology Survey Team, Inc.			date <u>December 5, 2002</u>		
street & number <u>J</u>	P.O. Box 209			telephone 860-429-1723		
city or town	Storrs			state <u>CT</u> zip code <u>06268</u>		
Additional Docur	nentation					
Submit the following iter	ms with the completed form:					
Continuation She	eets					
A Sketch ma	o (7.5 or 15 minute series) indicating the properties has to properties have black and white photographs of the properties of the properties of the properties are the properties of the propert	aving la	irge acreage o			
Additional Items	or black and write photographs of	по ргор	orty.			
	PO for any additional items.)					
Property Owner						
(Complete this item at the	ne request of SHPO or FPO.)					
name	Town of Ridgefield, Connecticut					
street & number _	400 Main Street			telephone <u>203-431-2783</u>		
city or town	Ridgefield	_ state	CT	zip code <u>06877</u>		
properties for listing or o	Act Statement: This information is being collect determine eligibility for listing, to list properties, and ith the National Historic Preservation Act, as ame	d to amen	d existing listings.	Response to this request is required to obtain a		

Estimated Burden Statement: Public reporting burden for this form is estimated to average 18.1 hours per response including time for reviewing instructions, gathering and maintaining data, and completing and reviewing the form. Direct comments regarding this burden estimate or any aspect of this form to the Chief, Administrative Services Division, National Park Service, P.O. Box 37127, Washington, DC 20013-7127; and the Office of Management and Budget, Paperwork Reductions Projects (1024-0018), Washington, DC 20503.

National Register of Historic Places Continuation Sheet

Section number <u>10</u> Page <u>1</u>

March Route of Rochambeau's Army: Ridgebury Road Ridgefield, Litchfield County, CT (Rochambeau's Army in Connecticut, 1780-1782 Multiple Property Listing)

Verbal Boundary Description:

The nominated property consists of the Ridgebury Road from its intersection with Stagecoach Road southward approximately 1,600 feet, past Hussars Camp Drive on the west, to a long private road on the east side, shown as dotted lines on the U.S.G.S. Peach Lake Quadrangle. The nominated property includes the entire public road right-of-way.

Boundary Justification:

The boundary includes the portion of the Ridgebury Road that retains the visual qualities that convey its historical significance as a portion of the route traversed by the French Army in 1781-1782. Farther north, the stone walls are no longer in place and the land is not as open, and farther south, the density of modern residential development increases on both sides of the road.

UTM References:

1: 18.737020.4620130 2: 18.737520.4620280 United States Department of the Interior

National Park Service

National Register of Historic Places Continuation Sheet March Route of Rochambeau's Army:

Ridgebury Road

Ridgefield, Litchfield County, CT

(Rochambeau's Army in Connecticut, 1780-1782

Multiple Property Listing)

Section number Photographs

Page_1_

All Photographs:

- 1. March Route of Rochambeau's Army: Ridgebury Road
- 2. Ridgefield, Litchfield County, CT
- 3. PAST, Inc. Photo
- 4. April, 2001
- 5. Negative filed with PAST, Inc., Storrs, CT

Captions:

View of road at north end, with orchard and field visible beyond fence, camera facing southeast Photograph 1 of 4

Typical view of fields east side of road, approximate midpoint, camera facing southeast Photograph 2 of 4

Typical section of stone wall along west side of road, camera facing north Photograph 3 of 4

Typical section of stone wall along east side of road, camera facing southeast Photograph 4 of 4