


Negative No .: S- 42

THIS PHOTOGRAPH NOT TO BE REPRODUCED IN ANY FORM WITHOUT WRITTEN PERMISSION OF OLD SALEM, INC. SHOULD RIGHTS BE GIVEN IT IS UNDERSTOOD THAT REPRODUCTION WILL BE ACCOMPANIED BY THE CREDIT LINE:

Courtesy, Old Salem Restoration, Winston-Salem, N. C.



Vegative No.: S - 1434

WIS PNOTOCRAPH MOT TO BE REPRODUCED IN ANY FORM WITHOUT WRITTEN PLRAUSSICH OF OLD SALEM, INC. SHOULD RIGHTS BE GIVEN IT IS UNDERSTOOD THAT REPRODUCTION WILL BE ACCOMPANIED BY THE CREDIT LINE:

Courtesy, Old Salem Restoration, Winston-Salem, N. C.



Old Salem Historic District, North Carolina - Miksch Tobacco Shop

NPS Photo 1969



Old Salem Historic District, North Carolina, - Lick-Bonner House



OLD SALEM - Winston-Salem, N. C.

A street scene in Old Salem shows (from left) the house and shop of

CHRISTOPH VOGLER (1797), gunsmith; the house of JOHN VOGLER

(1819), master craftsman, which is one of Old Salem's exhibit build-

ings; and the COMMUNITY STORE (1775).



OLD SALEM - Winston-Salem, N. C.

As many as forty persons could be served at each meal prepared here in the

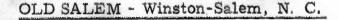
kitchen of SALEM TAVERN (1784), during the one hundred years that it served

as one of the best known inns in the South. Visitors to the TAVERN, now an

OLD SALEM exhibit building, are always interested in the variety of kitchen

utensils to be seen near the twin fireplaces of its kitchen.






North Carolina's first two fire engines were housed on Salem Square in 1803. The MARKET-FIREHOUSE today is one of Old Salem's exhibit buildings.










Old Salem Historic District, North Carolina, - Community Store

NPS Photo 1969



> UNITED STATES DEPARTMENT OF THE INTERIOR NATIONAL PARK SERVICE

NATIONAL REGISTER OF HISTORIC PLACES PROPERTY PHOTOGRAPH FORM



SEE INSTRUCTIONS IN HOW TO COMPLETE NATIONAL REGISTER FORMS TYPE ALL ENTRIES -- ENCLOSE WITH PHOTOGRAPH

1 NAME

HISTORIC

Old Salem Historic District

AND/OR COMMON Old Salem Historic District

2 LOCATION

CITY, TOWN	VICINITY OF	STATE	COUNTY
Winston-Salem		North Carolina	Forsyth

PHOTO REFERENCE

PHOTO CREDIT Polly M. Rettig, Landmark Review Project DATE OF PHOTO February 1975

NEGATIVE FILED AT Historic Sites Survey, National Park Service, Washington, D.C.

IDENTIFICATION

DESCRIBE VIEW DIRECTION ETC IF DISTRICT. GIVE BUILDING NAME & STREET View south along Main Street - portion of Bagge House (reconstructed) at left (east) - John Vogler House and Community Center at right.




UNITED STATES DEPARTMENT OF THE INTERIOR NATIONAL PARK SERVICE

NATIONAL REGISTER OF HISTORIC PLACES PROPERTY PHOTOGRAPH FORM

FOR NP	S USE C	NLY		
DECIENT				
RECIEVI	:D			
DATE EN	ITERED			


	SEE INSTRUCTIONS IN HOW TO COMPLETE NATIONAL REGISTER FORMS					
-	TYPE ALL ENTRIES ENCLOSE WITH PHOTOGRAPH					
1	NAME					
	HISTORIC	Old Salem	Historic Distric			
	AND/OR COMMON	Old Salem	Historic District	-		
2	LOCATION					
	CITY.TOWN Winston-Salem		VICINITY OF	STATE North Carolina	COUNTY Forsyth	
3 PHOTO REFERENCE PHOTO CREDIT Polly M. Rettig, Landmark Review Project DATE OF PHOTO February 1975						
	NEGATIVE FILED AT Historic Sites Su	rvey, Nati	onal Park Service	e, Washington, D.C.		
4	IDENTIFICATIO	ON				
	DESCRIBE VIEW, DIRECTION, E			ET	РНОТО NO. 2	

View north along Main Street - First, Third, and Fourth Houses at left, west elevation of Belo House at right.



> UNITED STATES DEPARTMENT OF THE INTERIOR NATIONAL PARK SERVICE


NATIONAL REGISTER OF HISTORIC PLACES PROPERTY PHOTOGRAPH FORM



SEE INSTRUCTIONS IN HOW TO COMPLETE NATIONAL REGISTER FORMS TYPE ALL ENTRIES -- ENCLOSE WITH PHOTOGRAPH

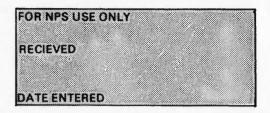
1 NAME	Same markers		
HISTORIC Old Salem Histor	ic District		
AND/OR COMMON Old Salem Histor	ric District		
2 LOCATION			
CITY.TOWN Winston-Salem	VICINITY OF	STATE North Carolina	COUNTY Forsyth
3 PHOTO REFERENCE PHOTO CREDIT Polly M. Rettig NEGATIVE FILED AT Historic Sites Survey, Nat:			
4 IDENTIFICATION DESCRIBE VIEW, DIRECTION, ETC. IF DISTRIC	T, GIVE BUILDING NAME & STREET		РНОТО NO. 3

View northeast at intersection of **M**ain and Bank Streets - south elevation of Belo House - Vierling House at head of Bank Street.



> UNITED STATES DEPARTMENT OF THE INTERIOR NATIONAL PARK SERVICE

NATIONAL REGISTER OF HISTORIC PLACES PROPERTY PHOTOGRAPH FORM



SEE INSTRUCTIONS IN HOW TO COMPLETE NATIONAL REGISTER FORMS TYPE ALL ENTRIES -- ENCLOSE WITH PHOTOGRAPH

1 NAME

Old Salem Historic District

AND/OR COMMON Old Salem Historic District

2 LOCATION

Winston-Salem

____VICINITY OF

STATE North Carolina

Forsyth

PHOTO REFERENCE

PHOTO CREDIT Polly M. Rettig, Landmark Review Project DATE OF PHOTO February 1975

NEGATIVE FILED AT

Historic Sites Survey, National Park Service, Washington, D.C. 20240


IDENTIFICATION

DESCRIBE VIEW. DIRECTION. ETC. IF DISTRICT. GIVE BUILDING NAME & STREET View north on Church Street at eastern edge of Salem Square - Inspector's house left - Home Church, Main Hall of Salem College, Girls Boarding School, and Single Sisters House at right. GPO 892-454



> UNITED STATES DEPARTMENT OF THE INTERIOR NATIONAL PARK SERVICE

NATIONAL REGISTER OF HISTORIC PLACES **PROPERTY PHOTOGRAPH FORM**



SEE INSTRUCTIONS IN HOW TO COMPLETE NATIONAL REGISTER FORMS **TYPE ALL ENTRIES -- ENCLOSE WITH PHOTOGRAPH**

VICINITY OF

Historic Sites Survey, National Park Service, Washington, D.C. 20240

PHOTO CREDIT Polly M. Rettig, Landmark Review Project DATE OF PHOTO February 1975

View north on Salt Street - foreground to back: Lick House, Hagen House, Lick-Boner

NAME

HISTORIC Old Salem Historic District

AND/OR COMMON Old Salem Historic District

LOCATION

NEGATIVE FILED AT

CITY, TOWN	
Winston-Salem	

PHOTO REFERENCE

DENTIFICATION

DESCRIBE VIEW, DIRECTION, ETC. IF DISTRICT, GIVE BUILDING NAME & STREET

House, Christman House, Denke House.

STATE

Forsyth

COUNTY

PHOTO NO.

5

GPO 892-454

North Carolina