


Form No. 10-301a (Rev. 10-74)

UNITED STATES DEPARTMENT OF THE INTERIOR NATIONAL PARK SERVICE

NATIONAL REGISTER OF HISTORIC PLACES **PROPERTY PHOTOGRAPH FORM**



SEE INSTRUCTIONS IN HOW TO COMPLETE NATIONAL REGISTER FORMS TYPE ALL ENTRIES -- ENCLOSE WITH PHOTOGRAPH

NAME			
HISTORIC Voorlezer's House			
AND/OR COMMON Voorlezer's	House		
LOCATION			
CITY, TOWN Richmondtown	VICINITY OF	COUNTY Richmondtown	state New York
PHOTO REFERENCE			
PHOTO CREDIT R. E. Greenwood		DATE OF PHOTO 19	975
NEGATIVE FILED AT HISTORIC SITES	s Survey, Washington	, D.C. 20240	
IDENTIFICATION			

DESCRIBE VIEW, DIRECTION, ETC. IF DISTRICT, GIVE BUILDING NAME & STREET South side and front (east) elevations.


PHOTO NO



Form No. 10-301a (Rev. 10-74)

> UNITED STATES DEPARTMENT OF THE INTERIOR NATIONAL PARK SERVICE

NATIONAL REGISTER OF HISTORIC PLACES PROPERTY PHOTOGRAPH FORM



SEE INSTRUCTIONS IN HOW TO COMPLETE NATIONAL REGISTER FORMS TYPE ALL ENTRIES -- ENCLOSE WITH PHOTOGRAPH

1 NAME HISTORIC Voorlezer's House			
Voorlezer's H	ouse		
2 JUCATION			
CITY, TOWN Richmondtown	VICINITY OF	COUNTY Richmondtown	state New York
3 PHOTO REFERENCE			
PHOTO CREDIT R.E. Greenwood		DATE OF PHOTO 1975	
NEGATIVE FILED AT Historic Sites	Survey, Washingt	on, D.C. 20240	
4. IDENTIFICATION			

DESCRIBE VIEW, DIRECTION, ETC. IF DISTRICT, GIVE BUILDING NAME & STREET Front (east) and north side elevations.

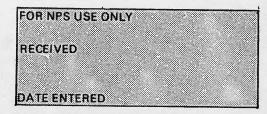
PHOTO NO



Form No. 10-301a (Rev. 10-74)

UNITED STATES DEPARTMENT OF THE INTERIOR NATIONAL PARK SERVICE

NATIONAL REGISTER OF HISTORIC PLACES PROPERTY PHOTOGRAPH FORM



SEE INSTRUCTIONS IN HOW TO COMPLETE NATIONAL REGISTER FORMS TYPE ALL ENTRIES -- ENCLOSE WITH PHOTOGRAPH

1	NAME				
	HISTORIC Voorlezer's House	2			
	AND/OR COMMON Voorlezer's H	louse	· · · · · · · · · · · · · · · · · · ·		
2;	LOCATION				
	CITY. TOWN Richmondtown	VICINITY OF	COUNTY Richmondtown	state New York	
3	PHOTO REFERENCE				
	PHOTO CREDIT R. E. Greenwood		DATE OF PHOTO	1975	
NEGATIVE FILED AT Historic Sites Survey, Washington, D.C. 20240					

4 IDENTIFICATION

DESCRIBE VIEW, DIRECTION, ETC. IF DISTRICT, GIVE BUILDING NAME & STREET North side and rear (west) elevations.

PHOTO NO

INT: 2983-75