
## National Register of Historic Places Inventory—Nomination Form



Continuation sheet

Item number 7

Page B

MARSH HEIGHTS HISTORIC RESIDENTIAL DISTRICT - NOGALES MRA

The Marsh Heights district is situated on Courthouse Hill, above the Santa Cruz County Courthouse. Focused around a landscaped public square, the district consists of 23 properties, including 17 contributing residences and the Santa Cruz County Courthouse. There are 5 noncontributing buildings (2 residences and 3 outbuildings). The predominant development occurred between 1909 and 1917, with later infill occurring through 1930. Its period of significance is defined as 1909-1930.

Architecturally, the district is dominated by variations of the Neo-Colonial, Mediterranean, and Bungalow styles typical of its early twentieth century development. Due to its hilltop site, it is geographically distinct from other areas of Nogales. George B. Marsh, who subdivided the property in 1909, recognized the value of the hilltop setting and intended the area to become an upper class neighborhood, which it has remained.

A full description of the origins, architecture, and residents is provided in the main body of the MRA text.

CONTRIBUTING PROPERTIES BY INVENTORY FORM NUMBER

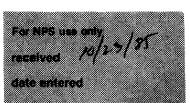
NONCONTRIBUTING PROPERTIES

19-27 19-28 2 outbuildings on site 19-15 1 outbuilding behind Courthouse

#### DISTRICT BOUNDARIES

Boundaries are delineated on the acompanying map and include all of each property as identified by its tax parcel number on the survey forms.

## National Register of Historic Places Inventory—Nomination Form



Continuation sheet

Item number 7

Page B-1

MARSH HEIGHTS HISTORIC RESIDENTIAL DISTRICT, NOGALES MRA

AREA OF SIGNIFICANCE - ARCHITECTURE


The Marsh Heights Historic Residential District is an architecturally significant ensemble of early twentieth century residential styles ranging from Western Colonial to Bungalow and Mission Revival. The diversity and stylistic mix within the district convey several southwestern regional variations of prominent residential styles of the period.

Within the context of Nogales, the Marsh Heights district is also significant for its rectilinear layout, distinguished from other areas of the city where topography dictated street alignment. The Marsh Heights subdivision was purposely platted to capitalize on its hilltop setting with residences facing a formal central square. The district also includes the Neo Classic style Santa Cruz Courthouse.

Historically, the Marsh Heights district is associated with prominent Nogales businessman and land developer George F. Marsh. The Marsh Heights subdivision was platted in 1905 and developed in 1909 by Marsh, whose intention was to create an exclusive upper class neighborhood. This quality also distinguishes it from other Nogales neighborhoods which are more heterogeneous in their economic and social mix.

### National Register of Historic Places Inventory—Nomination Form





Continuation sheet

Item number 7

Page B-2

MARSH HEIGHTS HISTORIC RESIDENTIAL DISTRICT, NOGALES MRA

BOUNDARY JUSTIFICATION

The boundaries of the Marsh Heights district were drawn to encompass the property lines of houses surrounding the central park square and those houses adjacent to the central square which share the hilltop setting. Except for the eastern boundary, which is drawn to include the Santa Cruz County Courthouse (listed individually on NR), the boundaries follow the topography. To the south, in particular, the properties are not visually related to the district.

### **National Register of Historic Places Inventory**—Nomination Form

Continuation sheet Item number

10

Page

Nogales MRA

UTM Coordinates


Marsh Heights Historic Residential District - Acreage 7

A 12 504940 3466900 B 12 505760 3466900 C 12 505760 3466400 D 12 504940 3466400

Crawford Hill Historic Residential District - Acreage 63

A 12 505965 3466750 B 12 506215 3466580 C 12 506115 3466420 D 12 505845 3466580

UTM's for Individual Properties are provided on each Inventory Form.



OMB No. 1024-0018 Exp. 10-31-84

NOGALES MRA INVENTORY FORMS MARSH HEIGHTS HISTORIC RESIDENTIAL DISTRICT (INCLUDES NONCONTRIBUTING PROPERTIES)

.

"HISTORIC BUILDING FORM"	SHPO INVENTORY NO.
ARIZONA STATE HISTORIC	PROPERTY INVENTO
IDENTIFICATION Nogales Architectural/	COUNTY: Santa CruzSURVEY_SITE:
SURVEY AREA NAME: Historical Resource Survey	USGS QUAD: Nogales
HISTORIC NAME:	T <sup>24S</sup> R <sup>14E</sup> S <sup>1</sup> GF THE
ADDRESS/LOCATION: 405 Morley	UTM
CITY/TOWN: Nogales, Arizona	Description (contd.)
TAX PARCEL NUMBER: 101-49-37 Santa Cruz County Courthouse and JP Office OWNER: Santa Cruz County Board of Supervisors	ROOF SHEATHING: standing seam meta
OWNER ADDRESS: P.O. Box 1150	
Nogales, AZ 85621	EAVES TREATMENT: ornamental cornic
HISTORIC USE: court house	
PRESENT USE: court house	WINDOWS: round arch or flat arch d
BUILDING TYPE: public	hung (1/1) wood
STYLE: Neo-Classical Revival	ENTRY: central portico entry, doub
CONSTRUCTION DATE: 1904	door (not original)
ARCHITECT/BUILDER: Trost & Rust, architects	PORCHES: portico
INTEGRITY: altered minor original site	
CONDITION: fair	STOREFRONTS: N/A
DESCRIPTION	
STORIES: 2 <sup>1</sup> / <sub>2</sub> DIMENSIONS: (1) 100 (w) 100	NOTABLE INTERIOR: pressed metal cei
STRUCTURAL MATERIAL: tufa stone, quarry	
faced coursed ashlar	
	site
	ALTERATIONS: jail addition 1917-193
WALL SHEATHING: stone	
	PHOTOGRAPH
APPLIED ORNAMENT:	PHOTOGRAPHER: Jim Woodward
urns at attic; metal statue, plaster staff orn.	DATE April 108/ MERL
SKETCH MAP: ment at window par	
See Accompanying Map	
	·
 •	Fride WILL Manager

ADDITIONAL DESCRIPTION/ANALYSIS (annotated form):
SIGNIFICANCE:
AREAS OF SIGNIFICANCE: COMMERCE COMMUNITY PLANNING ECONOMICS
EXPLORATION/SETTLEMENT GOVERNMENTAL_X_MILITARY RELIGION SCIENCE
THEATRE TRANSPORTATION TOURISM OTHER(specify)_Architecture/Law/Sculpture
HISTORIC ASSOCIATIONS (be concise):
PROMINENT OCCUPANT/HISTORIC ASSOCIATION(S) First county courthouse for Santa Cruz County.
RELATIONSHIP TO LOCAL DEVELOPMENT
CULTURAL AFFILIATIONS
ARCHITECTURAL STYLE Oldest building continuously used for county governmental offices In state. The work of master architect, H.C. Trost. MAJOR ARCH. FORM/MATERIAL Extensive use of ornamental metals including statue.
ENGINEERING/STRUCTURAL
DISTRICT/STREETSCAPE CONTRIBUTION Defines corner of major intersection and primary
DISCUSSION AS REQUIRED: entrance to historic district.
CONTEXT: ISOLATED/RURALRESIDENTIAL STREETCOMMERCIALCENTRAL SQUAREX CBD:OTHER:
BIBL IOGRAPHY/SOURCES:       Sanborn Maps (1899-1904         Sorder Vidette       Arizona State Library, Archives         Border Vidette       Biography files         Tucson Citizen       City Directory         Santa Cruz County       County Recorders Records         Courthouse, HSR, 1984
LISTING IN OTHER SURVEYS:
NATIONAL REGISTER STATUS:
LISTED <u>x</u> DETERMINED ELIGIBLE DETERMINED NOT ELIGIBLE NOT EVALUATED
COMMENTS/DEVELOPMENT PLANS/THREATS:
SURVEYOR Jim Woodward SURVEY DATE April 1984 DATE FORM COMPLETED July 1984

"HISTORIC	BUILDING	FORM"
-----------	----------	-------

SHPO INVENTORY NO.\_\_\_\_

## ARIZONA STATE HISTORIC PROPERTY INVENTORY

IDENTIFICATIONNogales Architectural/SURVEY AREA NAME:Historical Resource Survey	COUNTY: <u>Santa Cruz</u> SURVEY SITE: <u>19-14</u> USGS QUAD: <u>Nogales</u>
HISTORIC NAME: George B. Marsh/Marsteller House	$T_{24S}^{24S} R_{14E}^{14E} S_{4} / \frac{1}{4} \text{ OF THE} \frac{1}{4}$
ADDRESS/LOCATION: 223 Court	UTM
CITY/TOWN: Nogales, Arizona	Description (contd.)
TAX PARCEL NUMBER: 101-49-27	ROOF TYPE: hip
OWNER: Raymond C. Speck	ROOF SHEATHING: asphalt shingle
OWNER ADDRESS: P.O. Box 2745	
Nogales, AZ 85621	EAVES TREATMENT: exposed rafters
HISTORIC USE: residence	
PRESENT USE: residence	WINDOWS: double hung (1/1) wood
BUILDING TYPE: house	
STYLE: Neo-Colonial	ENTRY: central entry, wood door with glass
CONSTRUCTION DATE: 1909-1917	pane, side and top light
ARCHITECT/BUILDER:	PORCHES: veranda supported by stone
INTEGRITY: unaltered original site	piers, wood entry steps.
CONDITION: excellent	STOREFRONTS:N/A
DESCRIPTION	
STORIES: 1 <sup>1</sup> / <sub>2</sub> DIMENSIONS: (1) 50 (w) 40	NOTABLE INTERIOR:unknown
STRUCTURAL MATERIAL: tufa stone, random coursed	
ashlar	OUTBUILDINGS: garage
FOUNDATION MATERIAL: stone	
	ALTERATIONS:
WALL SHEATHING: stone	
	PHOTOGRAPH
APPLIED ORNAMENT: turned wood ballustrade	PHOTOGRAPHER: Jim Woodward
at porch	DATE: April 1984 VIEW: Southwest
SKETCH MAP:	NEGATIVE NUMBER:
See Accompanying Map	

RELATIONSHIP TO LO CULTURAL AFFILIATI ARCHITECTURAL STYL MAJOR ARCH. FORM/M ENGINEERING/STRUCT DISTRICT/STREETSCA DISCUSSION AS REQU	(be concise):         T/HISTORIC ASSOCIATION(S)
CULTURAL AFFILIAT ARCHITECTURAL STYL MAJOR ARCH. FORM/M ENGINEERING/STRUCT DISTRICT/STREETSCA DISCUSSION AS REQU	IONS       Hill.         LE       Well designed example of Neo Colonial style residential designed         MATERIAL
	RAL RESIDENTIAL STREET COMMERCIAL CENTRAL SQUARE X
BIBLIOGRAPHY/SOURCES: The Oasis Border Vidette Tucson Citizen	Arizona State Library, Archive Biography files
LISTING IN OTHER SURVE NATIONAL REGISTER STAT LISTED DETERMINED	

"HISTORIC BUILDING FORM"	SHPO INVENTORY NO.
ARIZONA STATE HISTORIC	PROPERTY INVENTORY
IDENTIFICATION Nogales Architectural/	COUNTY: Santa Cruz SURVEY SITE: 19-
SURVEY AREA NAME: Historical Resource Survey	USGS QUAD:Nogales
HISTORIC NAME: Otto Herold House	$T_{24S}^{24S} R_{14E}^{14E} S_{14} I_4 OF THE_{14}$
ADDRESS/LOCATION: 231 Court	UTM
CITY/TOWN: Nogales, Arizona	Description (contd.)
TAX PARCEL NUMBER: 101-49-52	ROOF TYPE: hip
OWNER: Doris McGuire	ROOF SHEATHING:
OWNER ADDRESS: P.O. Box 1844	
Nogales, AZ 85621	EAVES TREATMENT: boxed cornice with
HISTORIC USE: residence	simplified wood modillions
PRESENT USE: residence	WINDOWS: double hung (1/1) wood
BUILDING TYPE: house	
STYLE: Neo-Colonial	ENTRY: corner entry, wood door wit
CONSTRUCTION DATE: 1910	oval glass
	PORCHES: wraparound porch at corner
ARCHITECT/BUILDER: Omstead & Omstead, architects and builders INTEGRITY: altered minor original site	2
CONDITION: excellent	STOREFRONTS: N/A
DESCRIPTION	
STORIES: 1 DIMENSIONS: (1) 50 (w) 50	NOTABLE INTERIOR: unknown
STRUCTURAL MATERIAL: tufa stone, quarry faced	
coursed ashlar	OUTBUILDINGS: compatible west and sout
FOUNDATION MATERIAL: stone	extensions added 1917-1930
	ALTERATIONS: brick dwelling
WALL SHEATHING: stone	
	PHOTOGRAPH
APPLIED ORNAMENT: stone porch ballustrade,	PHOTOGRAPHER: Jim Woodward
stone classical porch columns	DATE: April 1984 VIEW: West
SKETCH MAP: See Accompanying Map	NEGATIVE NUMBER: NMRA-6-5/6/36

.

ADDITIONAL DESCRIPTION/ANALYSIS (annotated form):
SIGNIFICANCE:
AREAS OF SIGNIFICANCE: COMMERCE COMMUNITY PLANNING ECONOMICS
EXPLORATION/SETTLEMENT GOVERNMENTAL MILITARY RELIGION SCIENCE
THEATRE TRANSPORTATION TOURISM OTHER(specify) Architecture
HISTORIC ASSOCIATIONS (be concise):
PROMINENT OCCUPANT/HISTORIC ASSOCIATION(S) Built as residence for Otto Herold,
prominent banker, one of the founders of the First National Bank of Nogales, (con
RELATIONSHIP TO LOCAL DEVELOPMENT <u>Reflects early 20th Century development of Marsh</u> CULTURAL AFFILIATIONS Heights.
ARCHITECTURAL STYLE Excellent example of Neo-Colonial style residential construction.
MAJOR ARCH. FORM/MATERIAL Unique use of stone classical columns.
ENGINEERING/STRUCTURAL
DISTRICT/STREETSCAPE CONTRIBUTION One of four well preserved examples of stone
DISCUSSION AS REQUIRED: residential construction in District.
and member of the Town Council during the second decade of the
twentieth century.
v
CONTEXT: ISOLATED/RURAL RESIDENTIAL STREET COMMERCIAL CENTRAL SQUARE
CBD: OTHER:
BIBLIOGRAPHY/SOURCES:       XX Sanborn Maps (XXXXXXXXXXXXXXXXXXXXXXXXXXXXXXXXXXXX
Border Vidette Biography files
Tucson Citizen City Directory County Assessors Records
County Recorders Records
LISTING IN OTHER SURVEYS:
NATIONAL REGISTER STATUS:
LISTED DETERMINED ELIGIBLE DETERMINED NOT ELIGIBLE NOT EVALUATED
COMMENTS/DEVELOPMENT PLANS/THREATS:
SURVEYOR <u>Jim Woodward</u> SURVEY DATE <u>April 1984</u> DATE FORM COMPLETED <u>July 1984</u>

"HISTORIC BUILDING FORM"		SHPO INVENTORY NO
ARIZONA STATE H	ISTORIC	PROPERTY INVENTORY
IDENTIFICATION Nogales Archite	ctural/	COUNTY: Santa Cruz SURVEY SITE: 19-16
SURVEY AREA NAME: Historical Resource Survey		USGS QUAD:Nogales
HISTORIC NAME: Theron Richardson House		$T_{24S}^{24S} R_{14E}^{14E} S_{14E} / 4 OF THE_{34}$
ADDRESS/LOCATION: 238 Court Street		UTM
CITY/TOWN: Nogales, Arizona		Description (contd.)
TAX PARCEL NUMBER: 101-49-38		ROOF TYPE: hip
OWNER: Jessie K. Adair		ROOF SHEATHING: <u>asphalt shingles</u>
OWNER ADDRESS: 238 Court Stree	2 <b>t</b>	
Nogales, AZ 85	5621	EAVES TREATMENT: <u>exposed rafters with</u>
HISTORIC USE: <u>residence</u>		purlins, knee braces and bellcast eaves
PRESENT USE: residence		WINDOWS: <u>double hung (1/1) wood</u>
BUILDING TYPE: <u>house</u>		
STYLE: Bungalow		ENTRY: central recessed entry, wood door
CONSTRUCTION DATE:		
ARCHITECT/BUILDER:		PORCHES: offset entry porch with gable
INTEGRITY: <u>unaltered</u>	original site	
CONDITION: excellent		STOREFRONTS: N/A
DESCRIPTION		•
STORIES: 11/2 DIMENSIONS: (1	) 40 (w) 32	NOTABLE INTERIOR: unknown
STRUCTURAL MATERIAL: brick		
		OUTBUILDINGS: garage
FOUNDATION MATERIAL:	oursed	
cobble stone	·	ALTERATIONS: <u>porch modified to Bungalow</u>
WALL SHEATHING: <u>stucco</u>		style 1917-1930
		PHOTOGRAPH
APPLIED ORNAMENT: wood shingles	at gable	PHOTOGRAPHER: Jim Woodward
		DATE: <u>April 1984</u> VIEW: <u>Northeast</u>
SKETCH MAP: See Accompanying Map		NEGATIVE NUMBER: NMRA-6-7/8

SIGNIFICANCE:	
AREAS OF SIGNIFICANCE	E: COMMERCE COMMUNITY PLANNING ECONOMICS
EXPLORATION/SETTL	EMENT GOVERNMENTAL MILITARY RELIGION SCIENCE
THEATRE TRANS	SPORTATION TOURISM OTHER(specify) Architecture
HISTORIC ASSOCIATIONS	
PROMINENT OCCUPAN	T/HISTORIC ASSOCIATION(S) Built as residence for Theron Richardson
	t cashier for the First National Bank of Nogales.
	OCAL DEVELOPMENT Reflects early 20th Century development of Marsh
	TIONS Heights.
	LE Good example of Bungalow style residential construction.
	MATERIAL <u>Cobblestone foundation and retaining walls</u> .
ENGINEER ING/STRUC	
DISCUSSION AS REQ	CAPE CONTRIBUTION <u>One of three well preserved Bungalow style</u> houses in district.
	RAL RESIDENTIAL STREET COMMERCIAL CENTRAL SQUAREX
CONTEXT: ISOLATED/RU CBD: OT	
CBD: OT	HER :
CBD: OT BIBLIOGRAPHY/SOURCES:	
CBD:OT BIBLIOGRAPHY/SOURCES: The Oasis <u>1913-</u> Border Vidette	HER: XXISanborn Maps (XXXXXXXXXXXXXXXXXXXXXXXXXXXXXXXXXXXX
CBD: OT BIBLIOGRAPHY/SOURCES:	HER: XISanborn Maps (XXXXXXXXXXXXXXXXXXXXXXXXXXXXXXXXXXXX
CBD:OT BIBLIOGRAPHY/SOURCES: The Oasis <u>1913-</u> Border Vidette	HER: XXISanborn Maps (XXXXXXXXXXXXXXXXXXXXXXXXXXXXXXXXXXXX
CBD:OT BIBLIOGRAPHY/SOURCES: The Oasis <u>1913-</u> Border Vidette Tucson Citizen <u></u>	HER: XISanborn Maps (XXXXXXXXXXXXXXXXXXXXXXXXXXXXXXXXXXXX
CBD:OT BIBLIOGRAPHY/SOURCES: The Oasis <u>1913-</u> Border Vidette Tucson Citizen <u></u> LISTING IN OTHER SURV	HER: <u>X</u> Sanborn Maps ( <b>IESEXISEXXEDX</b> ,1909,1917,1930) <u>1916</u> City Directory City Directory County Assessors Records County Recorders Records EYS:
CBD:OT BIBLIOGRAPHY/SOURCES: The Oasis <u>1913-</u> Border Vidette Tucson Citizen LISTING IN OTHER SURV NATIONAL REGISTER STAT	HER: XISanborn Maps (XESOXXESXXEOX,1909,1917,1930) 1916 Arizona State Library, Archives Biography files City Directory County Assessors Records County Recorders Records EYS: TUS:
CBD:OT BIBLIOGRAPHY/SOURCES: The Oasis <u>1913-</u> Border Vidette Tucson Citizen LISTING IN OTHER SURV NATIONAL REGISTER STA	HER: <u>X</u> Sanborn Maps ( <b>IESEXISEXXEDX</b> ,1909,1917,1930) <u>1916</u> City Directory City Directory County Assessors Records County Recorders Records EYS:
CBD:OT BIBLIOGRAPHY/SOURCES: The Oasis <u>1913-</u> Border Vidette Tucson Citizen <u></u> LISTING IN OTHER SURV NATIONAL REGISTER STAT LISTED DETERMINE	HER: XISanborn Maps (XESEXISEXXIOX,1909,1917,1930) 1916 Arizona State Library, Archives Biography files City Directory County Assessors Records County Recorders Records EYS: TUS: D ELIGIBLE DETERMINED NOT ELIGIBLE NOT EVALUATED
CBD:OT BIBLIOGRAPHY/SOURCES: The Oasis <u>1913-</u> Border Vidette Tucson Citizen <u></u> LISTING IN OTHER SURV NATIONAL REGISTER STAT LISTEDDETERMINE	HER: XISanborn Maps (XESEXISEXXIOX,1909,1917,1930) 1916 Arizona State Library, Archives Biography files City Directory County Assessors Records County Recorders Records EYS: TUS: D ELIGIBLE DETERMINED NOT ELIGIBLE NOT EVALUATED
CBD:OT BIBLIOGRAPHY/SOURCES: The Oasis <u>1913-</u> Border Vidette Tucson Citizen <u></u> LISTING IN OTHER SURV NATIONAL REGISTER STAT LISTED DETERMINE	HER: XISanborn Maps (XESEXISEXXIOX,1909,1917,1930) 1916 Arizona State Library, Archives Biography files City Directory County Assessors Records County Recorders Records EYS: TUS: D ELIGIBLE DETERMINED NOT ELIGIBLE NOT EVALUATED
CBD:OT BIBLIOGRAPHY/SOURCES: The Oasis <u>1913-</u> Border Vidette Tucson Citizen <u></u> LISTING IN OTHER SURV NATIONAL REGISTER STAT LISTEDDETERMINE	HER: XISanborn Maps (XESEXISEXXIOX,1909,1917,1930) 1916 Arizona State Library, Archives Biography files City Directory County Assessors Records County Recorders Records EYS: TUS: D ELIGIBLE DETERMINED NOT ELIGIBLE NOT EVALUATED
CBD:OT BIBLIOGRAPHY/SOURCES: The Oasis <u>1913-</u> Border Vidette Tucson Citizen LISTING IN OTHER SURV NATIONAL REGISTER STA LISTEDDETERMINE COMMENTS/DEVELOPMENT	HER: XISanborn Maps (XESEXISEXXIOX,1909,1917,1930) 1916 Arizona State Library, Archives Biography files City Directory County Assessors Records County Recorders Records EYS: TUS: D ELIGIBLE DETERMINED NOT ELIGIBLE NOT EVALUATED

"HISTORIC BUILDING FORM"	SHPO INVENTORY NO
ARIZONA STATE HISTORIC	PROPERTY INVENTORY
IDENTIFICATION Nogales Architectural/	COUNTY: Santa Cruz SURVEY SITE: 19-17
SURVEY AREA NAME: Historical Resource Survey	USGS QUAD: Nogales
HISTORIC NAME: E.M. Mather House	$T_{24S}^{24S} R_{14E}^{14E} S_{4} OF THE_{4}$
ADDRESS/LOCATION: 246 Court	UTM
CITY/TOWN: Nogales, Arizona	Description (contd.)
TAX PARCEL NUMBER: 101-49-39	ROOF TYPE: gable (high pitch)
OWNER: Pedro Condes de la Torre	ROOF SHEATHING:
OWNER ADDRESS: 246 Court Street	·
Nogales, AZ 85621	EAVES TREATMENT: exposed rafters with
HISTORIC USE: residence	knee braced gable
PRESENT USE: residence	WINDOWS: double hung (1/1) wood
BUILDING TYPE: house	
STYLE: Bungalow	ENTRY: central entry, wood door; 2
CONSTRUCTION DATE: 1915	pairs French doors to 2nd story balcony
ARCHITECT/BUILDER: Mr. Mather (Sr.), architect	PORCHES: recessed verands supported
INTEGRITY: unaltered original site	by masonry piers, balcony at shed roof
CONDITION: excellent	dormer STOREFRONTS: N/A
DESCRIPTION	
STORIES: $1\frac{1}{2}$ DIMENSIONS: (1) 35 (w) 35	NOTABLE INTERIOR: unknown
STRUCTURAL MATERIAL: concrete brick	
	OUTBUILDINGS: garage
FOUNDATION MATERIAL: unknown	
	ALTERATIONS:
WALL SHEATHING: fired brick	
	PHOTOGRAPH
APPLIED ORNAMENT: wood shingles on	PHOTOGRAPHER: Jim Woodward
gables and dormer cheeks, corbelled chimney	DATE: April 1984 VIEW: East
SKETCH MAP: See Accompanying Map	NEGATIVE NUMBER:

ADDITIONAL DESCRIPTION/ANALYSIS (annotated form):
STONTETCANCE.
SIGNIFICANCE: AREAS OF SIGNIFICANCE: COMMERCE COMMUNITY PLANNING ECONOMICS
EXPLORATION/SETTLEMENTGOVERNMENTALMILITARYRELIGIONSCIENCE
THEATRE TRANSPORTATION TOURISM OTHER(specify) Architecture
HISTORIC ASSOCIATIONS (be concise):
PROMINENT OCCUPANT/HISTORIC ASSOCIATION(S) Built for E.M. Mather, prominent Nogales jeweler.
RELATIONSHIP TO LOCAL DEVELOPMENT Reflects early 20th Century development of Marsh Heights
CULTURAL AFFILIATIONS
ARCHITECTURAL STYLE Excellent example of large Bungalow style construction.
MAJOR ARCH. FORM/MATERIAL Early use of concrete brick in Nogales. ENGINEERING/STRUCTURAL
DISTRICT/STREETSCAPE CONTRIBUTION One of three well preserved examples of Bungalow
DISCUSSION AS REQUIRED: style construction in district.
CONTEXT: ISOLATED/RURALRESIDENTIAL STREETCOMMERCIALCENTRAL SQUAREX CBD:OTHER:
BIBLIOGRAPHY/SOURCES: KX Sanborn Maps (1990, 1909, 1917, 1930)
The Oasis Archives
Border Vidette       Image: City Directory       Biography files         Image: Tucson Citizen       Image: City Directory       Image: County Assessors Records         Image: City Directory       Image: County Recorders Records         Image: County Recorders Records       Image: County Recorders Records
LISTING IN OTHER SURVEYS:
NATIONAL REGISTER STATUS:
LISTED DETERMINED ELIGIBLE DETERMINED NOT ELIGIBLE NOT EVALUATED
COMMENTS/DEVELOPMENT PLANS/THREATS:
SURVEYOR Jim Woodward SURVEY DATE April 1984 DATE FORM COMPLETED July 1984

#### "HISTORIC BUILDING FORM"

SHPO INVENTORY NO.\_\_\_

## ARIZONA STATE HISTORIC PROPERTY INVENTORY

IDENTIFICATION Nogales Architectural/	COUNTY: Santa Cruz SURVEY SITE: 19-18	
SURVEY AREA NAME:Historical Resource Survey	USGS QUAD: Nogales	
HISTORIC NAME:	$T_{}^{24S} R_{}^{14E} S_{} / _{4}^{1} OF THE _{4}^{1}$	
ADDRESS/LOCATION: 250 Court	UTM	
CITY/TOWN:	Description (contd.)	
TAX PARCEL NUMBER: 101-49-40	ROOF TYPE:flat	
OWNER: Alejandro and Hermalinda Lopez	ROOF SHEATHING: built up roofing	
OWNER ADDRESS: 225 Loma Street		
Nogales, AZ 85621	EAVES TREATMENT: <u>curved</u> stepped parapet	
HISTORIC USE: residence		
PRESENT USE: residence	WINDOWS: double hung (1/1) wood	
BUILDING TYPE: house		
STYLE: Mission Revival	ENTRY: corner recessed entry, wood door	
CONSTRUCTION DATE: 1917-1930		
ARCHITECT/BUILDER:	PORCHES: recessed entry porch with	
INTEGRITY: altered minor original site	round arches	
CONDITION: excellent	STOREFRONTS: N/A	
DESCRIPTION		
STORIES: 1 DIMENSIONS: (1) 40 (w) 40	NOTABLE INTERIOR: unknown	
STRUCTURAL MATERIAL: wood		
	OUTBUILDINGS: garage	
FOUNDATION MATERIAL: unknown		
	ALTERATIONS:	
WALL SHEATHING:		
	PHOTOGRAPH	
APPLIED ORNAMENT:	PHOTOGRAPHER: Jim Woodward	
	DATE: April 1984 VIEW: East	
SKETCH MAP:	NFGATIVE NUMBER: NMRA-6-10/11	
See Accompanying Map		
	Autor //	

COMMUNITY VERNMENTAL TOURISM ): SSOCIATION(S) MENTReflects Levival_Style_v re_local_use_construct	MILITARY OTHER(spec s historic with influe of wood fra mple of Mis	RELIGION ify) Archit development ence of Inter me and stucc	SCIENCE tecture of Marsh He rnational St co construct	ights. yle. ion.
TOURISM ): SSOCIATION(S) MENTReflects Levival Style v re local use o TION Only exam	OTHER(spec of with influe of wood fra	development development ence of Inter ume and stucc	of Marsh He rnational St	ights. yle. ion.
): SSOCIATION(S)_ MENT <u>Reflects</u> evival Style v re local use o TION Only exam	s historic with influe of wood fra	development ence of Inter ume and stucc	of Marsh He rnational St co construct	yle. ion.
SSOCIATION(S)_ MENT_Reflects evival Style v re local use o TION Only exam	s historic with influe of wood fra	development ence of Inter me and stucc	rnational St	yle. ion.
MENT Reflects evival Style v re local use o TION Only exam	s historic with influe of wood fra	development ence of Inter me and stucc	rnational St	yle. ion.
evival Style v re local use c TION Only exam	with influe of wood fra	ence of Inter me and stucc	rnational St	yle. ion.
re local use o	of wood fra	me and stuce	co construct	ion.
TION Only exam	mple of Mis	sion Revival		
TION Only exam	mple of Mis tion in dis	sion Revival trict.	l style resi	dential
TION <u>Only exa</u> construct	<u>mple of Mis</u> tion in dis	sion Revival trict.	<u>l style resi</u>	dential
CONSELSE.	LIUN IN GI-	SUFICE.		
OFNITIAL STREET				v
		(UIAL UL)		X
	ory 🗖	Arizona Stat Biography fi County Asses	te Library, iles ssors Record	Archive s
				h <u>ainn an tha an 1</u> 9 an t-19 an
DETERMINED	) NOT ELIGIE	BLENOT	EVALUATED	
S:				
	City Direct	City Directory	Sanborn Maps (XXXXXXXXXXXXXXXXXXXXXXXXXXXXXXXXXXXX	DENTIAL STREET COMMERCIAL CENTRAL SQUARE

HISTORIC BUILDING FORM" ARIZONA STATE HISTORIC	SHPO INVENTORY NO
Nogales Architectural/	
SURVEY AREA NAME:	COUNTY: Santa Cruz SURVEY SITE: 19-1 USGS QUAD: Nogales
HISTORIC NAME:	$T_{24S}^{24S} R_{14E}^{14E} S_{14}^{14E} J_{4}^{14} OF THE_{14}^{14}$
	UTM
Nogales, Arizona	Description (contd.)
TAX PARCEL NUMBER: 101-49-50	ROOF TYPE: truncated hip
DWNER: Barbara P. Wager	ROOF SHEATHING: asphalt shingle
DWNER ADDRESS: P.O. Box 728	
Nogales, AZ 85621	EAVES TREATMENT: boxed cornice
HISTORIC USE: residence	with simplified wood modillions
PRESENT USE: residence	WINDOWS: double hung (1/1) wood with
BUILDING TYPE: house	leaded glass top sash
STYLE: Neo-Colonial	ENTRY: central entry wood door with
CONSTRUCTION DATE: 1909–1917	multiple panes
ARCHITECT/BUILDER:	PORCHES: veranda supported by paired
INTEGRITY: unaltered original sit	te classical columns
INILURIII. <u>unaitereu</u>	STOREFRONTS: N/A
CONDITION: <u>excellent</u> DESCRIPTION	STORETRONTSN/A
STORIES: 1 DIMENSIONS: (1) 45 (w)35	NOTABLE INTERIOR:INRHOWN
STRUCTURAL MATERIAL: tufa stone	
	OUTBUILDINGS: garage to match
FOUNDATION MATERIAL:	
	ALTERATIONS:
WALL SHEATHING:	
	PHOTOGRAPHJim Woodward
APPLIED ORNAMENT:	April 1984
SKETCH MAP: See Accompanying Map	NEGATIVE NUMBER: NMRA-6-13/14
the second s	

ADDITIONAL DESCRIPTION/ANALYSIS (annotated form):
SIGNIFICANCE:         AREAS OF SIGNIFICANCE:       COMMUNITY PLANNINGECONOMICS         EXPLORATION/SETTLEMENTGOVERNMENTALMILITARYRELIGIONSCIENCE         THEATRETRANSPORTATIONTOURISMOTHER(specify)_Architecture
HISTORIC ASSOCIATIONS (be concise): PROMINENT OCCUPANT/HISTORIC ASSOCIATION(S)
RELATIONSHIP TO LOCAL DEVELOPMENT <u>Reflects early 20th Century development of Court-</u> CULTURAL AFFILIATIONS house Hill.
ARCHITECTURAL STYLE <u>Excellent example of Neo-Colonial style residential construction</u> . MAJOR ARCH. FORM/MATERIAL
ENGINEERING/STRUCTURAL
CONTEXT: ISOLATED/RURAL RESIDENTIAL STREET COMMERCIAL CENTRAL SQUAREX CBD: OTHER:
BIBLIOGRAPHY/SOURCES:       XX Sanborn Maps (D89XXX89XXX89XXX89XXX89XXX89XXX89XXX89X
LISTING IN OTHER SURVEYS:
COMMENTS/DEVELOPMENT PLANS/THREATS:
SURVEYOR <u>Jim Woodward</u> SURVEY DATE <u>April 1984</u> DATE FORM COMPLETED <u>July 1984</u>

### "HISTORIC BUILDING FORM"

SHPO INVENTORY NO.\_\_\_\_

## ARIZONA STATE HISTORIC PROPERTY INVENTORY

IDENTIFICATION Nogales Architectural/	COUNTY: <sup>Santa Cruz</sup> SURVEY SITE: 19-20 USGS QUAD:	
SURVEY AREA NAME:	USGS QUAD:	
HISTORIC NAME:	$T_{\underline{24S}}^{\underline{24S}} R_{\underline{14E}}^{\underline{14E}} S_{\underline{14E}} / \underline{3}_{\underline{4}} \text{ OF THE } \underline{3}_{\underline{4}}$	
ADDRESS/LOCATION: 105 E. Court	UTM	
ADDRESS/LOCATION: 105 E. Court Nogales, Arizona CITY/TOWN:	Description (contd.)	
TAX PARCEL NUMBER: 101-44-51	ROOF TYPE: truncated hip with intersection	
OWNER: <u>Joseph &amp; Virginia Cuen</u>	ROOF SHEATHING: asphalt_shingle	
OWNER ADDRESS: P.O. Box 1951		
Nogales, AZ 85621	EAVES TREATMENT: boxed cornice with plain-	
HISTORIC USE: residence	board frieze	
PRESENT USE: residence	WINDOWS: <u>steel casement; glass block</u>	
BUILDING TYPE: house		
STYLE: Neo-Colonial	ENTRY: central entry, wood door with side	
CONSTRUCTION DATE: 1909-1917	and top lights	
ARCHITECT/BUILDER: INTEGRITY: altered major original site	PORCHES: recessed entry porch	
INTEGRITY: altered major original site		
CONDITION: excellent	STOREFRONTS: N/A	
DESCRIPTION		
STORIES: 1 DIMENSIONS: (1) 50 (w) 35	NOTABLE INTERIOR: unknown	
STRUCTURAL MATERIAL: stone/coursed ashlar,		
tufa/brick	OUTBUILDINGS: garage	
FOUNDATION MATERIAL: stone		
	ALTERATIONS: sensitive design of post 1930	
WALL SHEATHING: fired brick	additions of wing to front facade.	
	PHOTOGRAPH	
APPLIED ORNAMENT:	PHOTOGRAPHER: Jim Woodward	
	DATE: VIEW:	
SKETCH MAP: See Accompanying Map	NEGATIVE NUMBER: NMRA-6-15/16	
·		

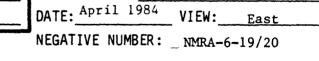
ADDITIONAL DESCRIPTION/ANALYSIS (annotated form):
SIGNIFICANCE: AREAS OF SIGNIFICANCE: COMMERCECOMMUNITY PLANNINGECONOMICS EXPLORATION/SETTLEMENTGOVERNMENTALMILITARYRELIGIONSCIENCE THEATRETRANSPORTATIONTOURISMOTHER(specify)_Architecture
HISTORIC ASSOCIATIONS (be concise): PROMINENT OCCUPANT/HISTORIC ASSOCIATION(S)
RELATIONSHIP TO LOCAL DEVELOPMENT       Reflects early 20th Century Development of Courthou         CULTURAL AFFILIATIONS       Hill.         ARCHITECTURAL STYLE
CONTEXT: ISOLATED/RURALRESIDENTIAL STREETCOMMERCIALCENTRAL SQUARE_X CBD:OTHER:
BIBL IOGRAPHY/SOURCES:       XX Sanborn Maps (X895,X895,X1964,X1969,1917,1930)         The Oasis       Arizona State Library, Archives         Border Vidette       Biography files         Tucson Citizen       City Directory       County Assessors Records         County Recorders Records       County Recorders Records
LISTING IN OTHER SURVEYS:
COMMENTS/DEVELOPMENT PLANS/THREATS:
SURVEYOR <u>Jim Woodward</u> SURVEY DATE <u>April 1984</u> DATE FORM COMPLETED <u>July 1984</u>

#### "HISTORIC BUILDING FORM" SHPO INVENTORY NO. ARIZONA STATE HISTORIC PROPERTY INVENTORY COUNTY: Santa Cruz SURVEY SITE: 19-23 IDENTIFICATION Nogales Architectural/ SURVEY AREA NAME: Historical Resource Survey USGS QUAD: Nogales $T^{24S} R^{14E} S / \frac{1}{4} OF THE \frac{1}{4}$ HISTORIC NAME: ADDRESS/LOCATION: 309 Summit UTM CITY/TOWN: Nogales, Arizona Description (contd.) TAX PARCEL NUMBER: 101-49-47 ROOF TYPE: gable (low pitch) OWNER: Guiseppe Prestini ROOF SHEATHING: asphalt shingles OWNER ADDRESS: 309 Court Street Nogales, AZ 85621 EAVES TREATMENT: exposed rafters HISTORIC USE: residence PRESENT USE: residence WINDOWS: casement (6 light) wood BUILDING TYPE: house ENTRY: recessed corner entry, wood STYLE: Period Revival CONSTRUCTION DATE: 1917-1930 door ARCHITECT/BUILDER: PORCHES: recessed entry porch with INTEGRITY: unaltered original site elliptical arches STOREFRONTS: N/A CONDITION: excellent DESCRIPTION STORIES: 1 DIMENSIONS: (1) 70 (w) 30 NOTABLE INTERIOR: unknown STRUCTURAL MATERIAL: brick OUTBUILDINGS: FOUNDATION MATERIAL: unknown ALTERATIONS: unobtrusive addition of

APPLIED ORNAMENT:\_\_\_\_

SKETCH MAP:

See Accompanying Map



PHOTOGRAPHER: Jim Woodward

PHOTOGRAPH



ADDITIONAL DESCRIPTION/ANALYSIS (annotated form):
SIGNIFICANCE:         AREAS OF SIGNIFICANCE:       COMMERCE         COMMUNITY PLANNING       ECONOMICS         EXPLORATION/SETTLEMENT       GOVERNMENTAL       MILITARY       RELIGION       SCIENCE         THEATRE       TRANSPORTATION       TOURISM       OTHER(specify)       Architecture
HISTORIC ASSOCIATIONS (be concise): PROMINENT OCCUPANT/HISTORIC ASSOCIATION(S)
RELATIONSHIP TO LOCAL DEVELOPMENT Reflects historic development of Courthouse Hill. CULTURAL AFFILIATIONS
ARCHITECTURAL STYLE <u>Well preserved modest example of Period Revival style</u> . MAJOR ARCH. FORM/MATERIAL
ENGINEERING/STRUCTURAL         DISTRICT/STREETSCAPE CONTRIBUTION       One of two well-preserved Period Revival         DISCUSSION AS REQUIRED:       Style residential construction in District.
CONTEXT: ISOLATED/RURALRESIDENTIAL STREETCOMMERCIALCENTRAL SQUARE_X CBD:OTHER:
BIBL IOGRAPHY/SOURCES:       XX Sanborn Maps (XX90XXX898XX898XX898XX898XX898XX898XX89
LISTING IN OTHER SURVEYS:
COMMENTS/DEVELOPMENT PLANS/THREATS:
SURVEYOR <u>Jim Woodward</u> SURVEY DATE <u>April 1984</u> DATE FORM COMPLETED <u>July 1984</u>

SHPO INVENTORY NO
PROPERTY INVENTORY
COUNTY: Santa Cruz SURVEY SITE: 19-24
USGS QUAD:Nogales
$T_{24S}^{24S} R_{14E}^{14E} S_{4} / \frac{1}{4} \text{ OF THE} \frac{1}{4}$
UTM
Description (contd.)
ROOF TYPE: flat
ROOF SHEATHING: built up roofing
EAVES TREATMENT: parapet with canales
WINDOWS: double hung (4/4) wood
ENTRY:
PORCHES: shed roof entry porch with Spani
clay tile
STOREFRONTS: N/A
NOTABLE INTERIOR: unknown
OUTBUILDINGS:
001001201100.
ALTERATIONS:
PHOTOGRAPH
PHOTOGRAPHER: Jim Woodward
NEGATIVE NUMBER: NMRA-6-21/22

ADDITIONAL DESCRIPTION/ANALYSIS (annotated form):
SIGNIFICANCE: AREAS OF SIGNIFICANCE: COMMERCECOMMUNITY PLANNINGECONOMICS EXPLORATION/SETTLEMENTGOVERNMENTALMILITARYRELIGIONSCIENCE THEATRETRANSPORTATIONTOURISMOTHER(specify)Architecture
HISTORIC ASSOCIATIONS (be concise): PROMINENT OCCUPANT/HISTORIC ASSOCIATION(S)
RELATIONSHIP TO LOCAL DEVELOPMENT Reflects historic development of Courthouse Hill.         CULTURAL AFFILIATIONS         ARCHITECTURAL STYLE Well preserved modest example of Mediterranean style.         MAJOR ARCH. FORM/MATERIAL         ENGINEERING/STRUCTURAL         DISTRICT/STREETSCAPE CONTRIBUTION One of three examples of Mediterranean style         DISCUSSION AS REQUIRED:
CONTEXT: ISOLATED/RURALRESIDENTIAL STREETCOMMERCIALCENTRAL SQUARE CBD:OTHER:
BIBLIOGRAPHY/SOURCES:       xxx Sanborn Maps (XX89X,XX908X,XX908X,XX909X,1917,1930)         The Oasis       Image: Constraint of the co
LISTING IN OTHER SURVEYS:
COMMENTS/DEVELOPMENT PLANS/THREATS:
SURVEYOR Jim Woodward SURVEY DATE April 1984 DATE FORM COMPLETED July 1984

"HISTORIC BUILDING FORM"	SHPO INVENTORY NO
ARIZONA STATE HISTORIC	PROPERTY INVENTORY
IDENTIFICATION Nogales Architectural/	COUNTY: Santa Cruz SURVEY SITE: 19-25
SURVEY AREA NAME: Historical Resource Survey	USGS QUAD:
HISTORIC NAME:	$T_{24S}^{24S} R_{14E}^{14E} S_{4} / J_4 OF THE_{4}$
ADDRESS/LOCATION: 163 S. Court	UTM
CITY/TOWN: Nogales, Arizona	Description (contd.)
TAX PARCEL NUMBER: 101-49-36	ROOF TYPE:
OWNER: Valley National Bank of Arizona, Trustee	ROOF SHEATHING: built up roofing
OWNER ADDRESS: Trustee Dept., P.O. Box 311	
Tucson, AZ 85702	EAVES TREATMENT: Spanish clay tile at
HISTORIC USE: residence	parapet
PRESENT USE: residence	WINDOWS: double hung (1/1) wood; french
BUILDING TYPE: house	(4 lights each leaf) wood
STYLE: Period Revival	ENTRY: recessed, offset entry wood Missio
CONSTRUCTION DATE: 1917-1930	style door with sidelights
ARCHITECT/BUILDER:	PORCHES: veranda supported by adobe
INTEGRITY: altered minor original site	piers with balcony
CONDITION: fair	STOREFRONTS: N/A
DESCRIPTION	
STORIES: 2 DIMENSIONS: (1) 40 (w) 30	NOTABLE INTERIOR: unknown
STRUCTURAL MATERIAL: adobe/wood	
	OUTBUILDINGS:
FOUNDATION MATERIAL:	
	ALTERATIONS: second floor wall sheathing
WALL SHEATHING: stucco	not original
	PHOTOGRAPH
APPLIED ORNAMENT:	PHOTOGRAPHER: Jim Woodward
	DATE: April 1984 VIEW: South
SKETCH MAP: See Accompanying Map	NEGATIVE NUMBER: <u>NMRA-6-24/25</u>

ذ

÷.

1.

Track Western

**.** 

AREAS OF SIGNIFICANCE: COMMUNITY PLANNING	tec
THEATRETRANSPORTATIONTOURISMOTHER(specify)_Architecture         HISTORIC ASSOCIATIONS (be concise):         PROMINENT OCCUPANT/HISTORIC ASSOCIATION(S)         RELATIONSHIP TO LOCAL DEVELOPMENTReflects historic development of Courthouse H         CULTURAL AFFILIATIONS	
HISTORIC ASSOCIATIONS (be concise): PROMINENT OCCUPANT/HISTORIC ASSOCIATION(S) RELATIONSHIP TO LOCAL DEVELOPMENT_Reflects historic development of Courthouse H CULTURAL AFFILIATIONS ARCHITECTURAL STYLE_Good example of adobe Period Revival architecture. MAJOR ARCH. FORM/MATERIAL ENGINEERING/STRUCTURAL DISTRICT/STREETSCAPE CONTRIBUTION_One of three examples of Period Revival archi DISCUSSION AS REQUIRED: in District.  CONTEXT: ISOLATED/RURALRESIDENTIAL STREETCOMMERCIALCENTRAL SQUARE BIBLIOGRAPHY/SOURCES: Sanborn Maps (%£%%%%%%%%%%%%%%%%%%%%%%%%%%%%%%%%%%%	tec
PROMINENT OCCUPANT/HISTORIC ASSOCIATION(S)	tec
RELATIONSHIP TO LOCAL DEVELOPMENTReflects historic development of Courthouse H         CULTURAL AFFILIATIONS	tec
CULTURAL AFFILIATIONSARCHITECTURAL STYLE <u>Good example of adobe Period Revival architecture.</u> MAJOR ARCH. FORM/MATERIAL ENGINEERING/STRUCTURAL DISTRICT/STREETSCAPE CONTRIBUTION <u>One of three examples of Period Revival archi</u> DISCUSSION AS REQUIRED: in District. CONTEXT: ISOLATED/RURAL RESIDENTIAL STREET COMMERCIAL CENTRAL SQUARE CBD: OTHER: BIBL10GRAPHY/SOURCES:	tec
ARCHITECTURAL STYLE <u>Good example of adobe Period Revival architecture.</u> MAJOR ARCH. FORM/MATERIAL ENGINEERING/STRUCTURAL DISTRICT/STREETSCAPE CONTRIBUTION <u>One of three examples of Period Revival archi</u> DISCUSSION AS REQUIRED: in District. CONTEXT: ISOLATED/RURAL RESIDENTIAL STREET COMMERCIAL CENTRAL SQUARE CBD: OTHER: BIBL10GRAPHY/SOURCES: Samborn Maps (*E800x1898x1898x1898x1898x1898x1898x1898x1	tec
MAJOR ARCH. FORM/MATERIAL ENGINEERING/STRUCTURAL DISTRICT/STREETSCAPE CONTRIBUTION_ <u>One of three examples of Period Revival archi</u> DISCUSSION AS REQUIRED: in District. CONTEXT: ISOLATED/RURAL RESIDENTIAL STREET COMMERCIAL CENTRAL SQUARE CBD:OTHER: BIBLIOGRAPHY/SOURCES: Samborn Maps (************************************	tec
ENGINEERING/STRUCTURAL	
DISTRICT/STREETSCAPE CONTRIBUTION <u>One of three examples of Period Revival archi</u> DISCUSSION AS REQUIRED: in District. CONTEXT: ISOLATED/RURAL RESIDENTIAL STREET COMMERCIAL CENTRAL SQUARE CBD: OTHER: BIBLIOGRAPHY/SOURCES: X Sanborn Maps (************************************	
DISCUSSION AS REQUIRED: in District.  CONTEXT: ISOLATED/RURAL RESIDENTIAL STREET COMMERCIAL CENTRAL SQUARE CBD: OTHER: BIBLIOGRAPHY/SOURCES: X Samborn Maps (************************************	
CONTEXT: ISOLATED/RURAL RESIDENTIAL STREET COMMERCIAL CENTRAL SQUARE CBD: OTHER: BIBLIOGRAPHY/SOURCES: X3000000000000000000000000000000000000	x
BIBLIOGRAPHY/SOURCES: XSanborn Maps (XE90XXE98XXE98XXE98XXE98,1917,1930)	
(III)	
The Uasis Arch Arizona State Library, Arch	
Border Vidette	nive
Tucson Citizen City Directory County Assessors Records	
County Recorders Records	
LISTING IN OTHER SURVEYS:	
NATIONAL REGISTER STATUS:	
LISTED DETERMINED ELIGIBLE DETERMINED NOT ELIGIBLE NOT EVALUATED	
COMMENTS/DEVELOPMENT PLANS/THREATS:	
SURVEYOR Jim Woodward SURVEY DATE April 1984 DATE FORM COMPLETED July	

.

"HISTORIC	BUILDING	FORM"
1120101120		

SHPO INVENTORY NO.\_\_\_\_

# ARIZONA STATE HISTORIC PROPERTY INVENTORY

IDENTIFICATIONNogales Architectural/ Historical Resource SurveySURVEY AREA NAME:Historical Resource SurveyHISTORIC NAME:	COUNTY: Santa Cruz SURVEY SITE: 19-26 USGS QUAD: Nogales $T_{24S}^{24S} R_{14E}^{14E} S_{14E} / \frac{1}{2} OF THE \frac{1}{2}$ UTM
	Description (contd.)
TAX PARCEL NUMBER: 101-49-35	ROOF TYPE: gable (low pitch)
OWNER: Alex & Ana Kory Jr.	ROOF SHEATHING:
OWNER ADDRESS: 153 Court Street	
Nogales, AZ 85621	EAVES TREATMENT: exposed rafters
HISTORIC USE: residence	
PRESENT USE: residence	WINDOWS: <u>double hung (4/4) wood;</u>
BUILDING TYPE: house	casement (3 lt.) wood; fixed sash
STYLE: Mediterranean	ENTRY: offset recessed entry, wood door
CONSTRUCTION DATE: 1917-1930	
ARCHITECT/BUILDER:	PORCHES:
INTEGRITY: <u>altered minor</u> original site	
CONDITION:fair	STOREFRONTS:N/A
DESCRIPTION	
STORIES: 1 DIMENSIONS: (1) 50 (w)35	NOTABLE INTERIOR: unknown
STRUCTURAL MATERIAL: brick	
	OUTBUILDINGS: garage
FOUNDATION MATERIAL: <u>unknown</u>	
	ALTERATIONS:
WALL SHEATHING:	
	PHOTOGRAPH
APPLIED ORNAMENT:	PHOTOGRAPHER: Jim Woodward
	DATE: April 1984 VIEW: South
SKETCH MAP:	NEGATIVE NUMBER: NMRA-6-26/27
See Accompanying Map	

ADDITIONAL DESCRIPTION/ANALYSIS (annotated form):
SIGNIFICANCE: AREAS OF SIGNIFICANCE: COMMERCECOMMUNITY PLANNINGECONOMICS EXPLORATION/SETTLEMENTGOVERNMENTALMILITARYRELIGIONSCIENCE THEATRETRANSPORTATIONTOURISMOTHER(specify)_architecture
HISTORIC ASSOCIATIONS (be concise): PROMINENT OCCUPANT/HISTORIC ASSOCIATION(S)
RELATIONSHIP TO LOCAL DEVELOPMENT_ <u>Reflects historic development of Courthouse Hill.</u> CULTURAL AFFILIATIONS
CONTEXT: ISOLATED/RURALRESIDENTIAL STREETCOMMERCIALCENTRAL SQUAREX CBD:OTHER:
BIBL IOGRAPHY/SOURCES:       Image: Constraint of the state of the st
LISTING IN OTHER SURVEYS: NATIONAL REGISTER STATUS: LISTEDDETERMINED ELIGIBLEDETERMINED NOT ELIGIBLENOT EVALUATED
COMMENTS/DEVELOPMENT PLANS/THREATS:
SURVEYOR Jim Woodward SURVEY DATE April 1984 DATE FORM COMPLETED July 1984

#### "HISTORIC BUILDING FORM"

SHPO INVENTORY NO.\_\_\_\_

## ARIZONA STATE HISTORIC PROPERTY INVENTORY

IDENTIFICATION Nogales Architectural/	COUNTY: Santa Cruz SURVEY SITE: 19-29
SURVEY AREA NAME:	USGS QUAD: Nogales
HISTORIC NAME:	$T_{24S}^{24S} R_{14E}^{14E} S_{14E} / _ 4 OF THE _ 4$
ADDRESS/LOCATION: 230 S. Court	UTM
CITY/TOWN:	Description (contd.)
TAX PARCEL NUMBER: 101-49-32	ROOF TYPE: gambre1
OWNER:Ray L. Sotelo	ROOF SHEATHING: asphalt shingle
OWNER ADDRESS: 147 Court Street	
Nogales, AZ 85621	EAVES TREATMENT: exposed rafters
HISTORIC USE: residence	knee braces
PRESENT USE: residence	WINDOWS: double hung (1/1) wood
BUILDING TYPE: house	
STYLE: <u>Neo-Colonial</u>	ENTRY: offset entry, wood door with sid
CONSTRUCTION DATE: 1909-1917	and top lights
ARCHITECT/BUILDER:	PORCHES: veranda supported by pairs of
INTEGRITY: original site	a nota condumno on ocone pacto chochang of
CONDITION: excellent	porte cochere STOREFRONTS: N/A
DESCRIPTION	
STORIES: $1\frac{1}{2}$ DIMENSIONS: (1) 40 (w) 30	NOTABLE INTERIOR: unknown
STRUCTURAL MATERIAL: tufa stone, random	
coursed ashlar	OUTBUILDINGS:
FOUNDATION MATERIAL: stone	
	ALTERATIONS: gable addition/post 1930
WALL SHEATHING: stone	
	PHOTOGRAPH
APPLIED ORNAMENT: half timbering on gable	PHOTOGRAPHER: Jim Woodward
	DATE: April 1984 VIEW: South
SKETCH MAP:	NEGATIVE NUMBER: NMRA-6-30/31
See Accompanying Map	

EXPL	ANCE: SIGNIFICANCE: COMMERCECOMMUNITY PLANNINGECONOMICS DRATION/SETTLEMENTGOVERNMENTALMILITARYRELIGIONSCIENCE
	<pre>TRANSPORTATION TOURISM OTHER(specify) Architecture</pre>
	ASSOCIATIONS (be concise): INENT OCCUPANT/HISTORIC ASSOCIATION(S)
CULT	IIONSHIP TO LOCAL DEVELOPMENT <u>Reflects early 20th Century development of Cou</u> Hill.
MAJO	TECTURAL STYLE R ARCH. FORM/MATERIALRare local use of Gambrel roof form. HEERING/STRUCTURAL
	RICT/STREETSCAPE CONTRIBUTION One of four well preserved examples of stone residential construction in district.
CONTEXT:	ISOLATED/RURALRESIDENTIAL_STREETCOMMERCIALCENTRAL_SQUAREX
	CBD: OTHER:
BIBL IOGR	CBD:       OTHER:         APHY/SOURCES:       XX Sanborn Maps (XX890X,X898X,X280X,1909,1917,1930)         asis       Image: Construction of the second
BIBL IOGR The C Borde Tucso LISTING	NPHY/SOURCES:       XX Sanborn Maps (XX890, XX896, XX801, 1909, 1917, 1930)         asis       Image: Constraint of the second sec
BIBL IOGR The C Borde Tucso LISTING NATIONAL	APHY/SOURCES:       XX Sanborn Maps (XX890X,X898X,XX90X,1909,1917,1930)         asis
BIBLIOGR The C Borde Tucso LISTING NATIONAL LISTED	APHY/SOURCES:       XX Sanborn Maps (XX890X,X898X,X800X,1909,1917,1930)         asis       Image: Construction of the second secon
BIBLIOGRA The C Borde Tucso LISTING NATIONAL LISTED	APHY/SOURCES:       Sanborn Maps (D890, D893, D896, M201, 1909, 1917, 1930)         asis

#### SHPO INVENTORY NO. "HISTORIC BUILDING FORM" ARIZONA STATE HISTORIC PROPERTY INVENTORY COUNTY: Santa Cruz SURVEY SITE: 19-30 Nogales Architectural/ IDENTIFICATION SURVEY AREA NAME: Historical Resource Survey USGS QUAD: Nogales $T^{24S} R^{14E} S_{4} / I_{4} OF THE_{4}$ HISTORIC NAME: ADDRESS/LOCATION: 143 S. Court UTM CITY/TOWN: Nogales, Arizona Description (contd.) TAX PARCEL NUMBER: 101-49-31 ROOF TYPE: flat OWNER: C.J. Prettyman, Inc. ROOF SHEATHING: built up roofing OWNER ADDRESS: Produce Broker Exmore, VA 24450 EAVES TREATMENT: corbelled parapet with HISTORIC USE: residence Mexican clay tile PRESENT USE: residence WINDOWS: double hung (6/1) wood BUILDING TYPE: house ENTRY: central, wood door STYLE: Mediterranean CONSTRUCTION DATE: 1909-1917 ARCHITECT/BUILDER: PORCHES: hip roof veranda; wrought iron INTEGRITY: <u>unaltered</u> original site balcony rail CONDITION: excellent STOREFRONTS: N/A DESCRIPTION STORIES: 2 DIMENSIONS: (1) 35 (w) 35 NOTABLE INTERIOR: unknown STRUCTURAL MATERIAL: brick OUTBUILDINGS: garage FOUNDATION MATERIAL: unknown ALTERATIONS: second story added and stylis WALL SHEATHING: stucco tic modifications made 1918-1930 PHOTOGRAPH PHOTOGRAPHER: Jim Woodward APPLIED ORNAMENT: DATE: April 1984 VIEW: South NEGATIVE NUMBER: NMRA-6-32/33 SKETCH MAP: See Accompanying Map

SIGNIFICANCE:         AREAS OF SIGNIFICANCE:       COMMERCECOMMUNITY PLANNINGECONOMICS         EXPLORATION/SETTLEMENTGOVERNMENTALMILITARYRELIGIONSCIENCE         THEATRETRANSPORTATIONTOURISMOTHER(specify)Architecture         HISTORIC ASSOCIATIONS (be concise):         PROMINENT OCCUPANT/HISTORIC ASSOCIATION(S)	ADDITIONAL DESCRIPTION/ANALYSIS (annotated form):
AREAS OF SIGNIFICANCE: COMMERCEOWMUNITY PLANNINGECONOMICS         EXPLORATION/SETTLEMENTGOVERNMENTALMILITARYRELIGIONSCIENCE         THEATRETRANSPORTATIONTOURISMOTHER(specify)Architecture         HISTORIC ASSOCIATIONS (be concise):         PROMINENT OCCUPANT/HISTORIC ASSOCIATION(S)	
AREAS OF SIGNIFICANCE: COMMERCEOWMUNITY PLANNINGECONOMICS       EXPLORATION/SETTLEMENTGOVERNMENTALMILITARYRELIGIONSCIENCE         THEATRETRANSPORTATIONTOURISMOTHER(specify)Architecture       Architecture         HISTORIC ASSOCIATIONS (be concise):	
AREAS OF SIGNIFICANCE: COMMERCEOWMUNITY PLANNINGECONOMICS       EXPLORATION/SETTLEMENTGOVERNMENTALMILITARYRELIGIONSCIENCE         THEATRETRANSPORTATIONTOURISMOTHER(specify)Architecture       Architecture         HISTORIC ASSOCIATIONS (be concise):	
AREAS OF SIGNIFICANCE: COMMERCEOWMUNITY PLANNINGECONOMICS       EXPLORATION/SETTLEMENTGOVERNMENTALMILITARYRELIGIONSCIENCE         THEATRETRANSPORTATIONTOURISMOTHER(specify)Architecture	
EXPLORATION/SETTLEMENTGOVERNMENTALMILITARYRELIGIONSCIENCE         THEATRETRANSPORTATIONTOURISMOTHER(specify)Architecture         HISTORIC ASSOCIATIONS (be concise):         PROMINENT OCCUPANT/HISTORIC ASSOCIATION(S)         RELATIONSHIP TO LOCAL DEVELOPMENT_Reflects historic development of Courthouse Hill.         CULTURAL AFFILIATIONS	
THEATRETRANSPORTATIONTOURISMOTHER(specify)_Architecture  HISTORIC ASSOCIATIONS (be concise): PROMINENT OCCUPANT/HISTORIC ASSOCIATION(S) RELATIONSHIP TO LOCAL DEVELOPMENT_Reflects historic development of Courthouse Hill. CULTURAL AFFILIATIONS	
HISTORIC ASSOCIATIONS (be concise): PROMINENT OCCUPANT/HISTORIC ASSOCIATION(S)	
PROMINENT OCCUPANT/HISTORIC ASSOCIATION(S)         RELATIONSHIP TO LOCAL DEVELOPMENT_Reflects historic development of Courthouse Hill.         CULTURAL AFFLIATIONS	THEATRE TRANSPORTATION TOURISM UTHER(specify)Architecture
PROMINENT OCCUPANT/HISTORIC ASSOCIATION(S)	HISTORIC ASSOCIATIONS (be concised):
RELATIONSHIP TO LOCAL DEVELOPMENT_Reflects historic development of Courthouse Hill.         CULTURAL AFFILIATIONS	
CULTURAL AFFILIATIONS	PROMINENT OCCUPANT/HISTORIC ASSOCIATION(S)
CULTURAL AFFILIATIONS	RELATIONSHIP TO LOCAL DEVELOPMENT Postantia development of Courthouse Hill
ARCHITECTURAL STYLEExcellent example of Mediterranean style residence. MAJOR ARCH. FORM/MATERIAL	
MAJOR ARCH. FORM/MATERIAL	
ENGINEERING/STRUCTURAL	
DISTRICT/STREETSCAPE CONTRIBUTION One of three well-preserved Mediterranean style houses in District. DISCUSSION AS REQUIRED: CONTEXT: ISOLATED/RURAL RESIDENTIAL STREET COMMERCIAL CENTRAL SQUAREX CBD:OTHER: BIBLIOGRAPHY/SOURCES: Samborn Maps (DSOCODSOCDSOCDSOCDSOCDSOCDSOCDSOCDSOCDSO	
DISCUSSION AS REQUIRED:	DISTRICT/STREETSCARE CONTRIBUTION One of three well-preserved Mediterranean style
CONTEXT: ISOLATED/RURALRESIDENTIAL STREETCOMMERCIALCENTRAL SQUAREX CBD:OTHER:	nouses in District.
CBD:       OTHER:         BIBL IOGRAPHY/SOURCES:       Samborn Maps (xxxxxxxxxxxxxxxxxxxxxxxxxxxxxxxxxxxx	DISCUSSION AS REQUIRED:
CBD:       OTHER:         BIBL IOGRAPHY/SOURCES:       Samborn Maps (xxxxxxxxxxxxxxxxxxxxxxxxxxxxxxxxxxxx	
CBD:       OTHER:         BIBL IOGRAPHY/SOURCES:       Samborn Maps (xxxxxxxxxxxxxxxxxxxxxxxxxxxxxxxxxxxx	•
CBD:       OTHER:         BIBL IOGRAPHY/SOURCES:       Samborn Maps (xxxxxxxxxxxxxxxxxxxxxxxxxxxxxxxxxxxx	
CBD:       OTHER:         BIBL IOGRAPHY/SOURCES:       Samborn Maps (xxxxxxxxxxxxxxxxxxxxxxxxxxxxxxxxxxxx	
CBD:OTHER:	
BIBLIOGRAPHY/SOURCES:       Sanborn Maps (NSOCALSON, NSOCALSON, NSOCALSON, 1909, 1917, 1930)         The Oasis       Arizona State Library, Archives         Border Vidette       Biography files         Tucson Citizen       City Directory         County Assessors Records         County Recorders Records         LISTING IN OTHER SURVEYS:         NATIONAL REGISTER STATUS:         LISTED       DETERMINED ELIGIBLE         DETERMINED ELIGIBLE       DETERMINED NOT ELIGIBLE         NOT EVALUATED	CONTEXT: ISOLATED/RURAL RESIDENTIAL STREET COMMERCIAL CENTRAL SQUAREX
The Oasis Arizona State Library, Archives Biography files Biography files City Directory County Assessors Records County Recorders Records County Recorders Records	CBD: OTHER:
The Oasis Arizona State Library, Archives Biography files Biography files City Directory County Assessors Records County Recorders Records County Recorders Records	
Border Vidette Biography files County Assessors Records County Recorders Records County Register STATUS: DETERMINED NOT ELIGIBLE NOT EVALUATED COMMENTS/DEVELOPMENT PLANS/THREATS:	BIBLIOGRAPHY/SOURCES: XX Sanborn Maps (XX S90X XX S98X XX 901, 1909, 1917, 1930)
Tucson Citizen       City Directory       County Assessors Records         County Recorders Records       County Recorders Records         LISTING IN OTHER SURVEYS:       NATIONAL REGISTER STATUS:         LISTED       DETERMINED ELIGIBLE       DETERMINED NOT ELIGIBLE         NOT EVALUATED       COMMENTS/DEVELOPMENT PLANS/THREATS:	
County Recorders Records	
NATIONAL REGISTER STATUS: LISTED DETERMINED ELIGIBLE DETERMINED NOT ELIGIBLE NOT EVALUATED COMMENTS/DEVELOPMENT PLANS/THREATS:	
NATIONAL REGISTER STATUS: LISTED DETERMINED ELIGIBLE DETERMINED NOT ELIGIBLE NOT EVALUATED COMMENTS/DEVELOPMENT PLANS/THREATS:	
LISTED DETERMINED ELIGIBLE DETERMINED NOT ELIGIBLE NOT EVALUATED COMMENTS/DEVELOPMENT PLANS/THREATS:	
COMMENTS/DEVELOPMENT PLANS/THREATS:	
	LISTED DETERMINED ELIGIBLE DETERMINED NOT ELIGIBLE NOT EVALUATED
SURVEYOR Jim Woodward SURVEY DATE April 1984 DATE FORM COMPLETED July 1984	UUMMENIS/DEVELUPMENI PLANS/IHREAIS:
SURVEYOR Jim Woodward SURVEY DATE April 1984 DATE FORM COMPLETED July 1984	
SURVEYOR Jim Woodward SURVEY DATE April 1984 DATE FORM COMPLETED July 1984	
SURVETUR_Jim WoodwardSURVET DATE_April 1984 DATE FURM CUMPLETED_July 1984	
	SURVETUR_Jim Woodward SURVET DATE_April 1984 DATE FURM CUMPLETED_July 1984

"HISTORIC BUILDING FORM"	SHPO INVENTORY NO
ARIZONA STATE HISTORIC	PROPERTY INVENTORY
IDENTIFICATION Nogales Architectural/	COUNTY: Santa Cruz SURVEY SITE: 19-31
SURVEY AREA NAME: <u>Historical Resource Survey</u>	USGS QUAD:
HISTORIC NAME: B.M. Ashby House	$T_{24S}^{24S} R_{14E}^{14E} S_{4} / 4 \text{ OF THE}_{4}$
ADDRESS/LOCATION: 212 S. Court	UTM
CITY/TOWN:	Description (contd.)
TAX PARCEL NUMBER: 101-49-30	ROOF TYPE: gable (low pitch)
OWNEFAnna Maria Coppola	ROOF SHEATHING: asphalt shingle
OWNER ADDRESS: P.O. Box 972	
Nogales, AZ 85621	EAVES TREATMENT: exposed rafters
HISTORIC USE: residence	
PRESENT USE: residence	WINDOWS: double hung (9/1) wood
BUILDING TYPE: house	
STYLE: Bungalow	ENTRY: offset recessed entry, wood door
CONSTRUCTION DATE: 1915	
ARCHITECT/BUILDER:	PORCHES: offset gable porch supported by
INTEGRITY: unaltered original site	tapered wood columns
CONDITION: good	STOREFRONTS: N/A
DESCRIPTION	
STORIES: 1 DIMENSIONS: (1) 50 (w) 25	NOTABLE INTERIOR: unknown
STRUCTURAL MATERIAL: brick	
	OUTBUILDINGS: garage
FOUNDATION MATERIAL: unknown	
	ALTERATIONS:
WALL SHEATHING: stucco	
	PHOTOGRAPH
APPLIED ORNAMENT: wood shingles at	PHOTOGRAPHER: Jim Woodward
gable	DATE: April 1984 VIEW: South
SKETCH MAP: See Accompanying Map	NEGATIVE NUMBER: NMRA-6-34/35

ADDITIONAL DESCRIPTION/ANALYSIS (annotated form):
SIGNIFICANCE:
AREAS OF SIGNIFICANCE: COMMERCE COMMUNITY PLANNING ECONOMICS
EXPLORATION/SETTLEMENT GOVERNMENTAL MILITARY RELIGION SCIENCE
THEATRE TRANSPORTATION TOURISM OTHER(specify)Architecture
HISTORIC ASSOCIATIONS (be concise):
PROMINENT OCCUPANT/HISTORIC ASSOCIATION(S)
RELATIONSHIP TO LOCAL DEVELOPMENT Reflects early 20th Century development of Courthouse Hill.
CULTURAL AFFILIATIONS Hill. ARCHITECTURAL STYLE Good example of modest Bungalow style house.
MAJOR ARCH. FORM/MATERIAL
ENGINEERING/STRUCTURAL
DISTRICT/STREETSCAPE CONTRIBUTION One of three well-preserved Bungalow style houses
DISCUSSION AS REQUIRED:
CONTEXT: ISOLATED/RURAL RESIDENTIAL STREET COMMERCIAL CENTRAL SQUARE
CBD: OTHER:
BIBLIOGRAPHY/SOURCES:       X Sanborn Maps (XSBEXXEBEXXEEX, 1909, 1917, 1930)         The Oasis       Arizona State Library, Archives
Border Vidette Biography files
Tucson Citizen City Directory County Assessors Records
LISTING IN OTHER SURVEYS:
NATIONAL REGISTER STATUS:
LISTED DETERMINED ELIGIBLE DETERMINED NOT ELIGIBLE NOT EVALUATED
COMMENTS/DEVELOPMENT PLANS/THREATS:
SURVEYOR Jim Woodward SURVEY DATE April 1984 DATE FORM COMPLETED July 1984

"HISTORIC BUILDING FORM"	SHPO INVENTORY NO.
ARIZONA STATE HISTORIC	PROPERTY INVENTORY
IDENTIFICATION Nogales Architectural/	COUNTY: Santa Cruz SURVEY SITE: 19-32
SURVEY AREA NAME:	USGS QUAD:SURVET SITE:
HISTORIC NAME:	$T_{24S}^{24S} R_{14E}^{14E} S_{4} OF THE_{4}$
ADDRESS/LOCATION: 127 S. Court	UTM
CITY/TOWN:	Description (contd.)
TAX PARCEL NUMBER: 101-49-29	ROOF TYPE: hip
OWNER: Demetrio Macris	ROOF SHEATHING: asphalt shingle
OWNER ADDRESS: 127 Court Street	
Nogales, AZ 85621	EAVES TREATMENT: exposed rafters
HISTORIC USE: residence	
PRESENT USE: residence	WINDOWS: double hung (1/1) wood;
BUILDING TYPE: house	steel casement
STYLE: <u>Neo-Colonial</u>	ENTRY: central entry, wood door with
CONSTRUCTION DATE: 1909-1917	sidelights
ARCHITECT/BUILDER:	PORCHES: recessed veranda supported by
INTEGRITY: altered minor original site	tapered wood columns
CONDITION: excellent	STOREFRONTS: N/A
DESCRIPTION	
STORIES: 13 DIMENSIONS: (1) 40 (w) 40	NOTABLE INTERIOR: unknown
STRUCTURAL MATERIAL:	
	OUTBUILDINGS: garage
FOUNDATION MATERIAL: unknown	
	ALTERATIONS: stucco on structural
WALL SHEATHING:fired_brick/stucco	material
	PHOTOGRAPH
APPLIED ORNAMENT:	PHOTOGRAPHER:
	DATE: April 1984 VIEW: West
SKETCH MAP: See Accompanying Map	

1

5.5

1.4

C

The state and the

等的

ુ

The state of the s

ADDITIONAL DESCRIPTION/ANALYSIS (annotated form):
SIGNIFICANCE: AREAS OF SIGNIFICANCE: COMMERCECOMMUNITY PLANNINGECONOMICS EXPLORATION/SETTLEMENTGOVERNMENTALMILITARYRELIGIONSCIENCE THEATRETRANSPORTATIONTOURISMOTHER(specify)_Architecture
HISTORIC ASSOCIATIONS (be concise): PROMINENT OCCUPANT/HISTORIC ASSOCIATION(S)
RELATIONSHIP TO LOCAL DEVELOPMENT       Reflects early 20th Century development of Courthouse         CULTURAL AFFILIATIONS       Hill.         ARCHITECTURAL STYLE       Typical example of large Neo-Colonial style bouse.         MAJOR ARCH. FORM/MATERIAL
CONTEXT: ISOLATED/RURALRESIDENTIAL STREETCOMMERCIALCENTRAL SQUARE CBD:OTHER:
BIBL IOGRAPHY/SOURCES:       XX Sanborn Maps (XXSOXXXSOXXXSOXXXSOXXXSOXXXSOXXXSOXXXS
LISTING IN OTHER SURVEYS:
COMMENTS/DEVELOPMENT PLANS/THREATS:
SURVEYOR <u>Jim Woodward</u> SURVEY DATE <u>April 1984</u> DATE FORM COMPLETED <u>July 1984</u>

. SHORT FORM

.

## SHPO INVENTORY NO.\_\_\_\_

ARIZONA BUILDING INVENTORY "SHORT FORM"

	county Santa Cruz anouth and to co
Nogales Architectural/ SURVEY AREA NAME:	COUNTY: Santa Cruz SURVEY SITE: 19-28
	USGS QUAD: Nogales
HISTORIC NAME:	$T^{24S} R^{14E} S / \frac{1}{4} OF THE \frac{1}{4}$
ADDRESS/LOCATION: 151 S. Court	UTM
CITY/TOWN: Nogales, Arizona	σμητή.
TAX PARCEL NUMBER: 101-49-33	
OWNER: Rudy & Dora Pina	
OWNER ADDRESS: P.O. Box 2496, Nogales, AZ	
HISTORIC USE: N/A 85628	
PRESENT USE: residence	
BUILDING TYPE: house	
STYLE: <u>Ranch style</u>	
CONSTRUCTION DATE:	
BRIEF DESCRIPTIVE STATEMENT: STORIES:	
WALLS: Brick	
ROOF:	
WINDOWS: <u>aluminum</u> sliders	
ENTRY: clear	
BAYS:	
ADDITIONS:	
ALTERATIONS: Irretrievable Loss Of:	
Massing or Facade	
Storefront or Major Fenestrations	PHOTOGRAPHER:
Interior	DATE: April 1984 VIEW:
	NEGATIVE NUMBER: NMRA-6-29
X Recent Construction	SKETCH MAP:
CONTEXT: RESIDENTIAL STREETSCAPE <u>x</u>	
COMMERCIAL	
TOWN SQUARE	
CBD	
ISOLATED/RURAL	
SURVEYOR: Jim Woodward	
DATE: April 1984	

SHORT FORM

• '

### SHPO INVENTORY NO.

ARIZONA BUILDING INVENTORY "SHORT FORM"

	source Santa Cruz
Nogales Architectural/ Historical Resource Survey	COUNTY: Santa Cruz SURVEY SITE: 19-27
SURVEY AREA NAME:Historical Resource Survey	USGS UUAD:
HISTORIC NAME:	$T_{}^{24S} R_{}^{14E} S_{} / _{4}^{1} OF THE _{4}^{1}$
ADDRESS/LOCATION: 153 S. Court	UTM
CITY/TOWN: Nogales, Arizona	РНОТО:
TAX PARCEL NUMBER: 101-49-34	
OWNER: Alex & Ana Kory	
OWNER ADDRESS: 153 S. Court Street, Nogales Arizona 85621	
HISTORIC USE: residence	
PRESENT USE: residence	
BUILDING TYPE:	
STYLE:Ranch_style	
CONSTRUCTION DATE:	
BRIEF DESCRIPTIVE STATEMENT:	
WALLS: brick	
ROOF:gable	
WINDOWS:aluminum sliders	
ENTRY: central	
BAYS:	
ADDITIONS:additions at front and rear	
ALTERATIONS: Irretrievable Loss Of:	
Massing or Facade	
X Storefront or Major Fenestrations	PHOTOGRAPHER: Jim woodward
Interior	DATE: <u>April 1984</u> VIEW:
	NEGATIVE NUMBER: NMRA-6-28
Recent Construction	SKETCH MAP:
CONTEXT: RESIDENTIAL STREETSCAPE	
COMMERCIAL	
TOWN SQUARE	
CBD	
ISOLATED/RURAL	
SURVEYOR: Jim Woodward	
DATE: April 1984	

