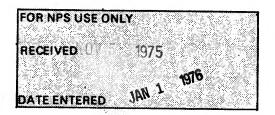


Form No. 10-301a (Pev. 10-7:+)

> UNITED STATES DEPARTMENT OF THE INTERIOR NATIONAL PARK SERVICE

# NATIONAL REGISTER OF HISTORIC PLACES PROPERTY PHOTOGRAPH FORM



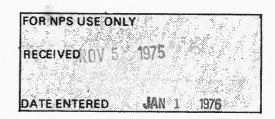
	SI	EE INSTRUCTIONS	IN HOW TO COMPLE	<i>TE NATIONAL REGISTER</i> LOSE WITH PHOTOGRAF	FORMS
1	NAME			LOSE WITH FHOTOGRAF	
	HISTORIC	Freeman-Hurt-E	ر <del>va</del> ns House		
	AND/OR COMMON	Hurt Place			
-2	LOCATIO	N			·
	CITY, TOWN	Oakman	_X_VICINITY OF	COUNTY Gordon	state Georgia
3	PHOTO R	EFERENCE			
	PHOTO CREDIT	David Kaminsky		DATE OF РНОТО 6/75	
	,	Georgia Depart	mant of Natural Res	sources	
4	IDENTIFI	CATION		in a second	
	DESCRIBE VIEW, DIF	RECTION, ETC. IF DISTRICT, Front of main	GIVE BUILDING NAME & STREE	Ţ	PHOTO NO / af 10



Form No. 10-301a (Pev. 10-7'+)

> UNITED STATES DEPARTMENT OF THE INTERIOR NATIONAL PARK SERVICE

#### NATIONAL REGISTER OF HISTORIC PLACES PROPERTY PHOTOGRAPH FORM




SEE INSTRUCTIONS IN HOW TO COMPLETE NATIONAL REGISTER FORMS TYPE ALL ENTRIES ENCLOSE WITH PHOTOGRAPH

NAME			
HISTORIC Freeman-Hurt-Evans H	louse		
AND/OR COMMON Hurt Place			
LOCATION			
city, town Oakman		социту Gordon	state Georgia
<b>PHOTO REFERENCE</b>			
PHOTO CREDIT David Kaminsky NEGATIVE FILED AT		DATE OF PHOTO 6/75	
	f Natural Resources		

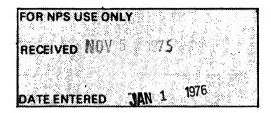
## IDENTIFICATION

DESCRIBE VIEW, DIRECTION, ETC. IF DISTRICT, GIVE BUILDING NAME & STREET




Form No. 10-301a (Pev. 10-7.+)

> UNITED STATES DEPARTMENT OF THE INTERIOR NATIONAL PARK SERVICE



SE	E INSTRUCTIONS IN HOW TO COMPLE TYPE ALL ENTRIES END	TE NATIONAL REGISTER	
1 NAME	· · ·		
HISTORIC	Freeman-Hurt <del>-Evan</del> s House		
AND/OR COMMON	Hurt Place		
2 LOCATIO	N		
CITY, TOWN	<u>X_vicinity</u> of	COUNTY Gordon	state Georgia
3 PHOTO RI	EFERENCE		
PHOTO CREDIT	David Kaminsky	date of рното 6/75	• • •
NEGATIVE FILED AT	Georgia Departm <b>e</b> nt of Natural Re	esourtes	
4 IDENTIFI	CATION	4	
DESCRIBE VIEW, DIF	ECTION, ETC. IF DISTRICT, GIVE BUILDING NAME & STRE	ET	РНОТО NO 3 4 10
	Front doorway, main house		



Form No. 10-301a (Pev. 10-7)

UNITED STATES DEPARTMENT OF THE INTERIOR NATIONAL PARK SERVICE

# NATIONAL REGISTER OF HISTORIC PLACES PROPERTY PHOTOGRAPH FORM

¥. Partie and the second second	FOR NPS USE ON
1975	
	RECEIVED
IAN 1 1976	DATE ENTERED

	SE			E NATIONAL REGISTE OSE WITH PHOTOGRA	
1 NA	AME		]		
HIST	ORIC	Freeman-Hurt-Ev	<del>an</del> s House		
AND	OR COMMON	Hurt Place			
<sup>.</sup> 2 LC	OCATIO	N			
CITY	, TOWN	Oakman	X_VICINITY OF	COUNTY Gordon	Georgia
3 PH	IOTO RI	EFERENCE			
PH0	TO CREDIT	David Kaminsky		одате ог рното 6/75	
NEG	ATIVE FILED AT	Georgia Departm	ent of Natural Res	ources	
4 ID	ENTIFIC	CATION			

DESCRIBE VIEW, DIRECTION, ETC. IF DISTRICT, GIVE BUILDING NAME & STREET

Kitchen, looking south

PHOTO NO 40/10



NPS Number 1/./76 Title: Freeman - Hunt House Gordon County, So Loc. View to last, from fort porce of home

5-110



Form No. 10-301a (Pev. 10-7)+)

-

UNITED STATES DEPARTMENT OF THE INTERIOR NATIONAL PARK SERVICE

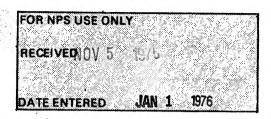
FOR NF	S USE C	ONLY			2
					- Úŝ
RECEIV	ED III.	18 5	1975		y . K
DATE E	NTERED	JAN	1 19	76	

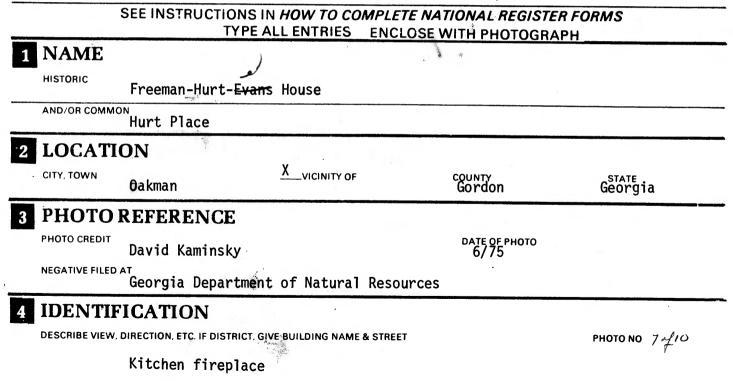
S	SEE INSTRUCTIONS IN HI TYPE ALL		ETE NATIONAL REGISTE	
1 NAME HISTORIC	Freeman-Hurt- <del>Evans</del>			
AND/OR COMMO	Hurt Place			
2 LOCATIO	DN			
CITY, TOWN	Oakman <u>X</u>	VICINITY OF	COUNTY Gordon	state Georgia
3 РНОТО В	REFERENCE			
PHOTO CREDIT	David Kaminsky		date of photo 6/75	
	Georgia Department	of Natural Re	sources	×
4 IDENTIF	CATION			
DESCRIBE VIEW, D	IRECTION, ETC. IF DISTRICT, GIVE BU Back of main house	JILDING NAME & STR	EET	рното NO 6 710



Form No. 10-301a (Pev. 10-74)

#### UNITED STATES DEPARTMENT OF THE INTERIOR NATIONAL PARK SERVICE





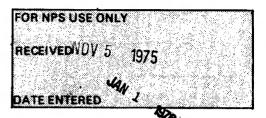


Form No. 10-301a (Pev. 10-7.) UNITED STATES DEPARTMENT OF THE INTERIOR FOR NPS USE ONLY NATIONAL PARK SERVICE RECEIVED NOV 5 NATIONAL REGISTER OF HISTORIC PLACES 1975 **PROPERTY PHOTOGRAPH FORM** JAN 1 1976 DATE ENTERED SEE INSTRUCTIONS IN HOW TO COMPLETE NATIONAL REGISTER FORMS **TYPE ALL ENTRIES ENCLOSE WITH PHOTOGRAPH** NAME HISTORIC Freeman-Hurt-Evans House AND/OR COMMON Hurt Place LOCATION X VICINITY OF CITY, TOWN COUNTY STATE Oakman Gordon Georgia **PHOTO REFERENCE** PHOTO CREDIT DATE OF PHOTO David Kaminsky 6/75 NEGATIVE FILED AT Georgia Dept. of Natural Resources **IDENTIFICATION** DESCRIBE VIEW, DIRECTION, ETC. IF DISTRICT, GIVE BUILDING NAME & STREET PHOTO NO 8 South side of main house



Form No. 10-301a (Pev. 10-7 +)

> UNITED STATES DEPARTMENT OF THE INTERIOR NATIONAL PARK SERVICE



SE	E INSTRUCTIONS IN HOW TO COMPLET TYPE ALL ENTRIES ENCLO	E NATIONAL REGISTER DSE WITH PHOTOGRAF	
1 NAME HISTORIC	Freeman-Hurt-E <del>vans</del> House		······
AND/OR COMMON	Hurt Place		
2 LOCATIO	N		
CITY, TOWN	Oakman X_VICINITY OF	Gordon	Georgia
<b>3 PHOTO R</b>	EFERENCE		
PHOTO CREDIT	David Kaminsky	дате ое рното 6/75	
NEGATIVE FILED AT	Georgia Departm <b>en</b> t of Natural Reso	Durces	
4 IDENTIFI	CATION		
DESCRIBE VIEW, DIF	RECTION, ETC. IF DISTRICT, GIVE BUILDING NAME & STREET		PHOTO NO 9 of 10
	View of main house, looking south		Nend



Form No. 10-301a (Pev. 10-7.)				
UNITED ST	ATES DEPARTMENT NATIONAL PARK SE		FOR NPS USE ON	ι.γ
	REGISTER OF CRTY PHOTOG	HISTORIC PLACES RAPH FORM	RECEIVED NOV	5 1975 <b>Man</b> 1 <b>1976</b>
S		N HOW TO COMPLETE NA ALL ENTRIES ENCLOSE	ATIONAL REGISTER WITH PHOTOGRAF	
1 NAME	مر Freeman-Hurt-E <del>va</del>	$\checkmark$	· ·	
AND/OR COMMON	Hurt Place			
2 LOCATIO	N			
CITY, TOWN	0akman		COUNTY Gordon	state Georgia
<b>3</b> PHOTO R	EFERENCE			
PHOTO CREDIT	David Kaminsky		дате о <del>г р</del> ното 6/75	
·	Georgia Dept. of	f Natural Resources		······
	CATION	GIVE BUILDING NAME & STREET		PHOTO NO 1. 710
	Interior, firep	lace in front south ro	oom	