#### UNITED STATES DEPARTMENT OF THE INTERIOR NATIONAL PARK SERVICE

#### NATIONAL REGISTER OF HISTORIC PLACES **INVENTORY -- NOMINATION FORM**

FOR NPS USE ONLY

RECEIVED

MAY 3 J 1978

DATE ENTERED

NOV 1 5 1978

	11011/111111111111111111111111111111111			,	
SEE IN	NSTRUCTIONS IN <i>HOW T</i> TYPE ALL ENTRIES				
1 NAME	777 - 772 - 1777 177				
HISTORIC		/	D7 a.a.la	D.,. 1 11	
Dunns Block AND/OR COMMON		(current: Dun	ns block	partatus)	
AND/OR COMMON					
LOCATION	ę				
STREET & NUMBER 725 Washingt	ton Street		NOT	FOR PUBLICATION	
CITY, TOWN		CONGRESSIONAL DISTRICT		СТ	
Oakland		VICINITY OF		7th COUNTY CODE	
California		O6	Alameda	JN 1 T	001 U
CLASSIFICA	ATION				
CATEGORY	OWNERSHIP	STATUS		PRESE	NT USE
_30istrict	PUBLIC	OCCUPIED		AGRICULTURE	MUSEUM
BUILDING(S)	<b>X</b> _PRIVATE	<b>X</b> _UNOCCUPIED		COMMERCIAL	PARK
STRUCTURE	вотн	X_WORK IN PROGRESS		EDUCATIONAL	PRIVATE RESIDENCE
SITE	PUBLIC ACQUISITION	ACCESSIBLE		ENTERTAINMENT	RELIGIOUS
OBJECT	IN PROCESS	X_YES: RESTRICTED		GOVERNMENT	SCIENTIFIC
	BEING CONSIDERED	YES: UNRESTRICTED		INDUSTRIAL	TRANSPORTATION X_OTHER: condem
OWNER OF	PROPERTY A	s of 3-1-78		MILITARY	
NAME	and Robin Wolf				•
STREET & NUMBER	omas Ave.				
CITY TOWN	cland		Ca	STATE 4618	
		VICINITY OF		,	
LOCATION	OF LEGAL DESCR	RIPTION			
COURTHOUSE, REGISTRY OF DEEDS, E	TC. Alameda County	Court House , R	ecorder		
STREET & NUMBER	12th and Oak S	ts.			
CITY, TOWN	Oakland	· · · · · · · · · · · · · · · · · · ·	<del></del>	California	94612
REPRESEN'	TATION IN EXIST	ING SURVEY	S		
TÎTLE	none				
DATE					
		FEDERAI	STATE _	COUNTY _LOCAL	
DEPOSITORY FOR SURVEY RECORDS					
CITY, TOWN				STATE	
Citt, IOVIN				SIGIL	

#### CONDITION

\_\_EXCELLENT

\_\_FAIR

LDETERIORATED

\_\_RUINS

\_\_UNEXPOSED

CHECK ONE

ZUNALTERED
\_ALTERED

CHECK ONE

ORIGINAL SITE

MOVED DATE

DESCRIBE THE PRESENT AND ORIGINAL (IF KNOWN) PHYSICAL APPEARANCE

--Building was constructed as a three-story (with basement) brick "block" hotel, with four stately bay windows on the upper floors.

Interiors were finished like residential Victorian homes of the same period--grained redwood wainscotting, open corridors, ornate wood trim, high baseboards, moldings, winding stairs, open corridors.

Built as a hotel, it also had two large skylights illuminating the upper floors. All walls and ceilings were plastered; ceilings were curved and sculptured, with rosettes on ceilings from which hung gas lights. Large front and rear rooms had large sliding doors opening onto other rooms. Ceilings were 14 feet tall.

--Today: Building, though deteriorated, is in surprisingly good condition, little altered from 1876. It is structurally sound, except for needed reinforcing in the masonry shell. Wood trim retains much of the original finish, including graining. All doors are present. Plaster in ceilings is cracked and needs replacing. Otherwise, the interior is essentially unaltered (except for the nearly unobtrusive addition of surface plumbing pipes, which can be easily removed).

The exterior is essentially unchanged (though badly deteriorated). A fire excape has been added to the facade. Roof ornamentation as been removed. The retail street-level facade has been modified.

SPECIFIC DAT	ES 1876	BUILDER/ARCH	HITECT John Dunn	
		INVENTION		OTTIER (SI ECIT I)
_1900-	COMMUNICATIONS	INDUSTRY	POLITICS/GOVERNMENT	_OTHER (SPECIFY)
<b>£</b> 1800-1899	COMMERCE	EXPLORATION/SETTLEMENT	PHILOSOPHY	TRANSPORTATION
1700-1799	ART	ENGINEERING	MUSIC	THEATER
1600-1699	X ARCHITECTURE	EDUCATION	MILITARY	SOCIAL/HUMANITARIAN
_1500-1599	AGRICULTURE	ECONOMICS	LITERATURE	SCULPTURE
1400-1499	ARCHEOLOGY-HISTORIC	CONSERVATION	LAW	SCIENCE
PREHISTORIC	ARCHEOLOGY-PREHISTORIC	COMMUNITY PLANNING	LANDSCAPE ARCHITECTURE	RELIGION
PERIOD	ΑĘ	REAS OF SIGNIFICANCE CH	IECK AND JUSTIFY BELOW	

STATEMENT OF SIGNIFICANCE

- --Architecture: an example of vintage Italianate Victorian architecture of the period, applying the design of residential style to a commercial hotel. Also an excellent example of late 19th century commercial block, with street retail space, and cavernous storage basement. Typical of the flamboyant statement of the builder's notion of his own importance in the community. It sits among many other commercial buildings of the same vintage to form a substantial historic district made up of similar commercial "blocks" (which themselves are about to be rehabilitated into an "old Oakland" district). The interior of this building is in far better condition than those of the other buildings. The facade is unusually ornate with carvings; the cornices are splendid; The facade is supported by cast iron pillars, cast in San Francisco in the 1870's.
- -- Commerce: this buildings, like others in the district, was part of the great new downtown which rose immediately following the arrival of the transcontinental in 1869. This hotel was located just around the corner from the main 7th Street passenger station. It is part of what remains of the vital shopping and hotel district of Oakland of the 1870's through the 1900's. As commerce moved uptown to newer, taller buildings, the building--along with the district-quickly deteriorated. Most recently it served as transient hotel and as used-goods shop in a skid-row district. During and for some time after World War II, the area was a shopping district of migrant Mexican workers who lived nearby. Until very recently, the aged proprietor of the junk store downstairs still sold shoes to the agents of migrant workers, at fifty cents a pair. As the whole district --including a street called "Victorian Row" -- is restored and rehabilitated, it is expected that the building will be an important part of a new thriving commercial and office district.
- --Community Planning: Building is in an 8-block area recently zoned Historic Preservation. City has recently applied for a grant to study a larger 18-block area for possible redevelopment as an "Old Cakland". The adjacent 2 blocks are already a designated historic redevelopment project involving \$16 million in public and private investment. Adjacent to Old Cakland is a 15-block urban renewal project. All of this is part of the rehabilitation of a skid-row old downtown.

### 9 MAJOR BIBLIOGRAPHICAL REFERENCES

History compiled from various sources by Mr. Wolf, the owner, who is also professor of Oakland History at Laney College and at the Oakland Museum. Sources include various numbers of the Oakland City Directory, 1880-1900; also, City map books of the same period.

(SEE CONTINUATION SHEET)

10 GEOGRAPHICAL I				
ACREAGE OF NOMINATED PROPE	37 Pt. w 100	<b>ft.</b>	a local leader	
QUADRANGLE NAME Oakla	nd West Quadrangle	7.51	QUADRANGLE SCALE 1:24000	
UTM REFERENCES ( 1947)	4,18,37,2,0 NORTHING	B ZONE EAS		
EL L		FLI L	(18 x 62 then but a filter in a	
GLI LILL VERBAL BOUNDARY DESCR	RIPTION	н		
_	inuation Sheet)	্ত্ৰি কুল	. Seethar <sup>*</sup>	
LIST ALL STATES AND	COUNTIES FOR PROPERT	TIES OVERLAPPING ST	TATE OR COUNTY BOUNDARIES	<del></del>
STATE	CODE.	COUNTY	CODE	
STATE	CODE	COUNTY	g. CODE	
	BY Professor of Oaklan	d History, (and		
ORGANIZATION Laney College, a	and Oakland Museum	C 6 200	2-6-78	
STREET & NUMBER 5449 Thomas Ave.	•	(415	1 655-7384	
CITY OR TOWN				
Oakland			Ca 94618,	
12 STATE HISTORIC			ERTIFICATION	
12 STATE HISTORIC	UATED SIGNIFICANCE OF		ERTIFICATION	
12 STATE HISTORIC  THE EVAL  NATIONAL  As the designated State Historic F	UATED SIGNIFICANCE OF STAT Preservation Officer for the N r inclusion in the National F	THIS PROPERTY WITH  E  Introduction of the second s	ERTIFICATION HIN THE STATE IS:	
12 STATE HISTORIC  THE EVAL  NATIONAL  As the designated State Historic F hereby nominate this property for	UATED SIGNIFICANCE OF STAT  Preservation Officer for the N r inclusion in the National F by the National Park Service.	THIS PROPERTY WITH E lational Historic Present Register and certify tha	ERTIFICATION  HIN THE STATE IS:  LOCAL _X_  vation Act of 1966 (Public Law 89-665)	
THE EVAL  NATIONAL  As the designated State Historic F hereby nominate this property for criteria and procedures set forth b  STATE HISTORIC PRESERVATION OF	UATED SIGNIFICANCE OF STAT  Preservation Officer for the N r inclusion in the National F by the National Park Service.	THIS PROPERTY WITH  E  Iditional Historic Present Register and certify tha	ERTIFICATION  HIN THE STATE IS:  LOCAL X  vation Act of 1966 (Public Law 89-665) t it has been evaluated according to t	
THE EVAL  NATIONAL  As the designated State Historic F hereby nominate this property for criteria and procedures set forth b  STATE HISTORIC PRESERVATION OF  TITLE State Historic  FOR NPS USE ONLY I HEREBY CERTIFY THAT THIS	CUATED SIGNIFICANCE OF STAT  Preservation Officer for the N r inclusion in the National F ry the National Park Service.  FFICER SIGNATURE  Preservation Office  PROPERTY IS INCLUDED	THIS PROPERTY WITH  E  Lational Historic Present Register and certify tha	ERTIFICATION  HIN THE STATE IS:  LOCAL X  vation Act of 1966 (Public Law 89-665)  t it has been evaluated according to t  MECLO  DATE 5/22/78	
THE EVAL  NATIONAL  As the designated State Historic F hereby nominate this property for criteria and procedures set forth b  STATE HISTORIC PRESERVATION OF  TITLE State Historic  FOR NPS USE ONLY I HEREBY CERTIFY THAT THIS	UATED SIGNIFICANCE OF STAT Preservation Officer for the N r inclusion in the National F ry the National Park Service. FFICER SIGNATURE  Preservation Offic	THIS PROPERTY WITH  E  Lational Historic Present Register and certify tha	ERTIFICATION  HIN THE STATE IS:  LOCAL X  vation Act of 1966 (Public Law 89-665)  t it has been evaluated according to t  MECLO  DATE 5/22/78  GISTER	

### UNITED STATES DEPARTMENT OF THE INTERIOR NATIONAL PARK SERVICE

# NATIONAL REGISTER OF HISTORIC PLACES INVENTORY -- NOMINATION FORM

RECEIVED MAY 3 1 1978
NOV 1 5 1978

CONTINUATION SHEET

ITEM NUMBER

PAGE

Summary of architectural significance:

The Dunns Block is the only surviving Victorian block in Oakland which is unaltered. The interior is in near-mint condition, needing only surface refinishing. Floor layouts from the original are undisturbed; ornamental detail is nearly complete.

The building is also the only one of its vintage which retains an out-building—a three-story tower containing toilets, connected to the main building by ramps. The out-building was probably built at the same time (1876) or shortly after.

The large open basement reveals many of the period's building practices: massive brick foundations; heavy girders supported by 10-inch round wooden columns; oversize 4" by 14" ceiling joists resting on brick ledges at each end; and spacious vaults arching under the sidewalks.

In 102 years, the center of the building has settled only 3/4 inch below the level of the brick-supported periphery. As a result, this is the only building of its vintage in which the original doors and windows open and close easily.

The other buildings in the historic district must be rebuilt inside; this building is intact and structurally sound, unremodeled and unaltered. It will be restored rather than be rebuilt. It can also provide clues for the rebuilding of detail in the other buildings.

## UNITED STATES DEPARTMENT OF THE INTERIOR NATIONAL PARK SERVICE

# NATIONAL REGISTER OF HISTORIC PLACES INVENTORY -- NOMINATION FORM

FOR NPS USE ONLY

RECEIVED MAY 31 1978

DATE ENTERED NOV 1 5 1978

**CONTINUATION SHEET** 

ITEM NUMBER

PAGE

1

9

Bibliography:

Bishop's Oakland Directory for 1879-1880
(Directory Publishing Co., San Francisco, 1879) (pp. 8-11)

Sanborn Map Co., <u>Insurance Maps of Oakland, California, 1902</u>, (New York, 1902), (Volume I, p. 5)

Sanborn Map Co., <u>Insurance Maps of Oakland, California, 1889</u>, (New York, 1889), (Volume I, p. 24)

Form No. 10-300a (Rev. 10-74)

## UNITED STATES DEPARTMENT OF THE INTERIOR NATIONAL PARK SERVICE

# NATIONAL REGISTER OF HISTORIC PLACES INVENTORY -- NOMINATION FORM

FOR NPS USE ONLY

RECEIVED MAY 31 1978

MOV 1 5 1978

DATE ENTERED

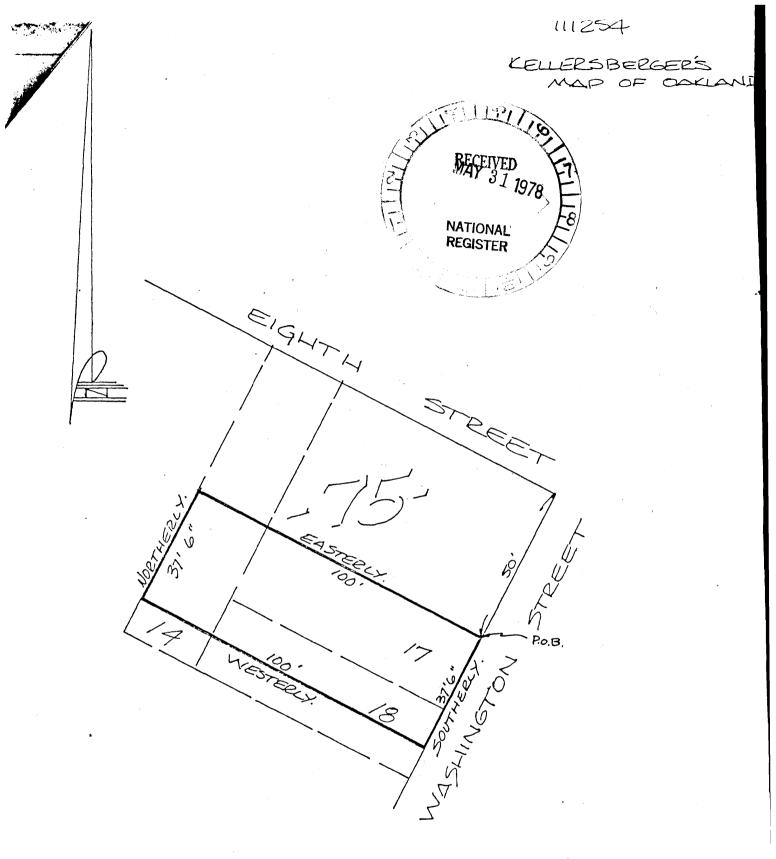
**CONTINUATION SHEET** 

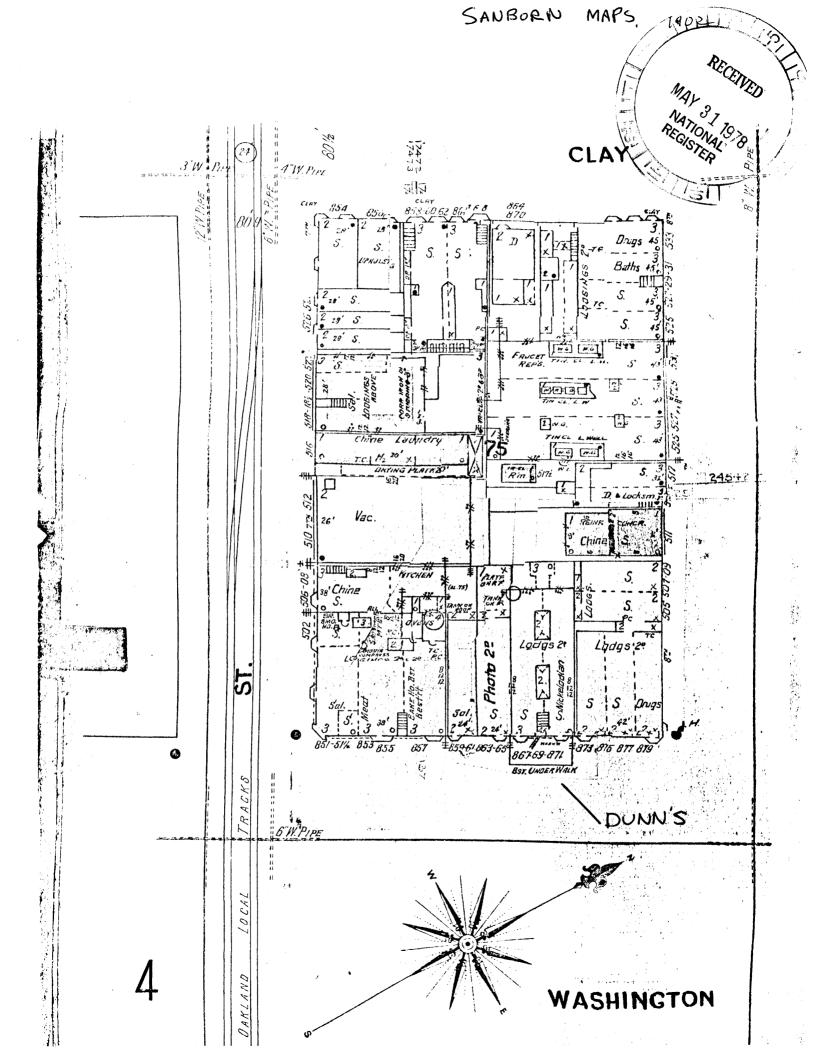
ITEM NUMBER 10 PAGE 1

Real property in the City of Oakland, County of Alameda, State of California, described as follows:

Lot 17 and a portion of Lots 18 and 14 in Block 75, as said lots and block are delineated and so designated upon Kellersberger's Map of Oakland, on file in the office of the County Recorder of Alameda County, and described as follows:


Beginning at the point on the western line of Washington Street, distant thereon southerly 50 feet from the point of intersection thereof with the southern line of 8th Street; and running thence southerly along said line of Washington Street 37 feet 6 inches; thence at right angles westerly 100 feet; thence at right angles northerly 37 feet; 6 inches; thence at right angles easterly 100 feet to the point of beginning.







DUNNS BLOCK



SEVENTH ST.

853 855

865

871

EIGHTH :

#### WASHINGTON ST.—WEST SIDE—FROM SEVENTH TO EIGHTH ST.

853. FOGARTY'S. Boots and Shoes, Successor to Co-operative Boot and Shoe Co.

855. CLARENDON HOUSE,
Mrs. Mary Hayes, Prop. Furnished Rooms at Reasonable Rates,

865. HENRY EVERS, Tel. 284. Undertaker.

871. THE PALACE SHAVING SA-LOON, Henry Menges. Prop. Stylish Hair Cutting; Hot, Cold and Sea Salt Baths.