United States Department of the Interior National Park Service

National Register of Historic Places Inventory—Nomination Form

See instructions in How to Complete National Register Forms Type all entries—complete applicable sections

1. Name

historic Dr. S.M. Miller Building

and/or common Knoxville Business College (preferred)

2. Location

street & number 209 West Church Street

N/A

047

code

N/A vicinity of

Knox

county

state Tennessee

city, town

nnessee

Knoxville

| 3. | Cla | ssif | icat | ion |
|----|-----|------|------|-----|
| | | | | |

| Category | Ownership | Status | Present Use | |
|---------------|--------------------|--------------------------|-----------------|-------------------|
| district | public | \underline{X} occupied | agriculture | museum |
| X building(s) | _X_ private | unoccupied | commercial | park |
| structure | both | work in progress | _X_ educational | private residence |
| site | Public Acquisition | Açcessible | entertainment | religious |
| object | .N∕Ain process | yes: restricted | government | scientific |
| | being considered | yes: unrestricted | industrial | transportation |
| | | no | military | other: |

4. Owner of Property

| name | Mr. | D.A. | Соор | er, | Presi | dent |
|------------|--------|------|-------|-----|-------|---------|
| | | Knox | ville | Bus | iness | College |
| street & r | number | | | | | |

city, town Knoxville

N/Avicinity of

y of

state Tennessee 37917

Tennessee

37901

__ county _X_ local

5. Location of Legal Description

courthouse, registry of deeds, etc. Registrar of Deeds, City-County Building

street & number 400 Main Street

city, town Knoxville

| 6. | Represent | tation | in | Existing | Surv | eys |
|------------------------|-----------|--------|----|----------|------|-----|
| <u>ميراد اوتيبنيون</u> | | | | | | |

Knoxville, Fifty Landmarks has this property been determined eligible? ____yes X___no

federal

date 1976

title

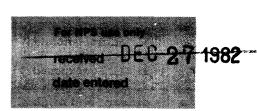
depository for survey records Knoxville Heritage, Incorporated

city, town Knoxville

state Tennessee

state _

state



EXF. 12/31/84

. 010

N/A not for publication

code 093

7. Description

| Condition | |
|------------------------|--------------|
| Condition excellent | deteriorated |
| good | ruins |
| fair | unexposed |
| | |

Check one ated _____ unaltered X____ altered

Check one <u>X</u> original site moved date

Describe the present and original (if known) physical appearance

209 West Church Avenue, currently known as Knoxville Business College, is a brick and stone structure of three stories plus basement located in the central business dis-1900 townhouse trict area of Knoxville, Tennessee. The building is located immediately adjacent to the sidewalk of a busy street in a densely developed area; however, a number of buildings in the immediate vicinity are of complementary scale and character. The publicly accessible facades are essentially unaltered. Designed in potpouri of elements from various Victorian styles, the building is highly unusual due to the power and charm of its basically simple design, especially the main entryway. The building is rectangular in plan, with a flat composition roof. The interior has undergone various remodelings; any extant historic finishes are either lost or Originally, the building probably had a rear yard. Prior to 1917 a two story addihidden. tion was constructed that filled all of the long narrow lot except for the rear twenty-five Sometime after 1917, a third story was added to the two story portion, and a one and feet. two story shed type structure filled the remaining lot area. The building is structurally in very good condition. The building is located on the north side of Church Avenue between State and Gay Streets, in the central business district of Knoxville, Tennessee, only one block away from the location of the first settlement of Knoxville. The immediate area is densely developed with primarily commercial uses. Adjacent to 209 on either side are buildings of com plementary scale. Unusual is the fact that the buildings to the right are also of residential character. In the same general area are other buildings with architectural and/or historical significance. The other side of the street contains either buildings of relatively recent construction or parking lots. The building retains its architectural integrity.

The front facade of the building is designed in a highly eclectic yet sophisticated Victorian style, with various elements drawn from Art Nouveau, Richardsonian, and Italinate styles. The facade is organized with three bays horizontally, formed by window and door openings aligned both vertically and horizontally. At the base, two small openings with segmental stone lintels provide light to the basement level. On the main floor level, the left bay contains a circular shaped entryway in stone. The circle is ingenuously segmented to form an impost which allows passage, and at the same time provides a handrail. This "rail" is stone, elaborately carved with flower and vine motifs and the street number "209". The other two bays at this level each contain a window opening with stone semi-circular head and one over one On the second level each of the three bays contains a window opening with segmented sash. and the third level also has one window per bay with flat stone arches. All stone arch; windows have one over one wood sash. An elaborate marble entablature and heavy overhanging metal cornice caps the building. The windows all have simple, smooth stone projecting The other surfaces and window surround are of a rough quarry faced coursed ashlar. sills. The entire composition, especially the unusually designed entryway, the progression of window heads from round to flat, and the finishes provides an overall composition of delight and surprise, with an impact much greater than the size of the building. The only alteration that has occurred to the front is the relatively recent aluminum entry door. As this door is recessed behind the entryway, its impact on the integrity of the original design is only minor. The architect of the design is not known.


The west facade is primarily a shared party wall with an adjoining building. A small part of the upper portion of this wall, with no openings, is visible above the roof line of the adjoining building. This wall is of red brick with a red tile parapet cap.

The north, or rear elevation, is only visible from a very narrow alley. At the rear is a one story shed, with two metal windows and a doorway, constructed of concrete block. Above this shed is visible a small portion of the wall of a two story shed; above this shed is visible the rear portion of the three story portion of the building, of brick with two windows and a door of very simple utilitarian design.

UNITED STATES DEPARTMENT OF THE INTERIOR NATIONAL PARK SERVICE

NATIONAL REGISTER OF HISTORIC PLACES INVENTORY -- NOMINATION FORM

ہ معرفی میں



| 209 West Church Avenue | | |
|------------------------|---------------|--------|
| CONTINUATION SHEET | ITEM NUMBER 7 | PAGE 2 |

The east elevation is visible only from a very narrow areaway; a metal fire escape fills a portion of this areaway. In the middle of this elevation is a one bay deep recess in the wall, two bays wide. The walls of this elevation are of red brick with a number of regularly spaced simple window openings. The upper three feet of the wall has been parged to the red tile parapet cap. The wall is of very simple utilitarian design with no distinguishing features.

The interior of the building has been altered many times, currently it contains offices and classrooms for the business college. Alterations occurred in various years as the original residential portion for the doctor's residence was broken up into apartments and then eventually altered again for the current use. There are no distinguishing features visible on the interior at this time.

There are no other dependencies or outbuildings associated with the structure.

8. Significance

| 1700–1799 1800–1899 | Areas of Significance—C archeology-prehistoric archeology-historic agriculture architecture art commerce communications | community planning conservation economics education engineering exploration/settlement | Iandscape architectur law literature military music philosophy politics/government | e religion science sculpture social/ humanitarian theater transportation other (specify) |
|------------------------|--|--|--|---|
| Specific dates | 1900 | Builder/Architect Unkn | OWN | |

Statement of Significance (in one paragraph) Nominated under criteria category "C" 209 West Church Avenue, currently known as the Knoxville Business College Building, is an architecturally distinctive townhouse structure built in 1900 in the central business district of Knoxville, Tennessee. As was typical of the time, the building was built to house a doctor's office and residence by Dr. S.M. Miller and S.R. Miller. Dr. Miller was a highly respected and prominent physician. Although there were at one time many similar buildings in the central business district housing doctors' offices/residences, 209 is now one of the very few left standing. In addition, the design of the front facade is most unusual, especially the Art Nouveau derived entry way. The high quality of the design is at least equal to other similar period structures in the city and state. The immediate area contains other structures compatible with the character and period of the building. From 1901–1944 the building housed doctors' office(s), residence(s), and/or apartments. Knoxville Business College has occupied the building from 1944 to the present.

In 1899, Dr. S.M. Miller and S.R. Miller purchased the lot and a one story building at 209 Church Avenue, located next door to Dr. Miller's then office and residence at 211 Church. By 1901, Dr. Miller was practicing on the ground floor of the new building on the lot, and his residence was on the upper floors. Dr. Miller was president of the state and local medical associations, and a fellow of several national medical associations. He lived and practiced in the building until his death in 1916, and was very respected in the community. Fron 1916 until 1944, the building housed other physicians' offices and apartments. Occasionally, but not always, the physician would also live in the building. From 1921-1944 the building was also known as the Martha Apartments. From 1944-1982 Knoxville Business College, an organization established in 1882, the oldest surviving independent business college in the S.tate of Tennessee, occupied the building. The architect and builder have not been definitely estab lished; however, it is known that the Knoxville architectural firm of Gredig and Lynn did provide architectural services for some building to S.R. Miller about that time.

Architecturally, the building is significant both for the quality of the design of its facade, and as a rare, surviving local example of the once prevalent combination of doctor's office/ residence. While not attributable to any one specific "style", the design is outstanding for the overall composition and for specific details. The Art Nouveau derived design of the entry way is especially fine and rare, not only locally, but in the state. The impact of the design is also enhanced by the minimal alterations that have occurred to the facade. The building also benefits from and contributes to the quality of the built environment in the immediate vicinity; there are a number of buildings of similar scale and age near by. While at one time within the central business district there were many buildings built especially for physicians' office/residence, only a few remain. 209 is an especially distinguished survivor, both compared to the ones remaining and to the other known design of buildings now lost.

Currently the building is in very good condition structurally; services are in fair condition. The building is to be made available for rehabilitation when Knoxville Business College occupies a new building under construction at the time of this nomination.

9. Major Bibliographical References

Knoxville City Directories

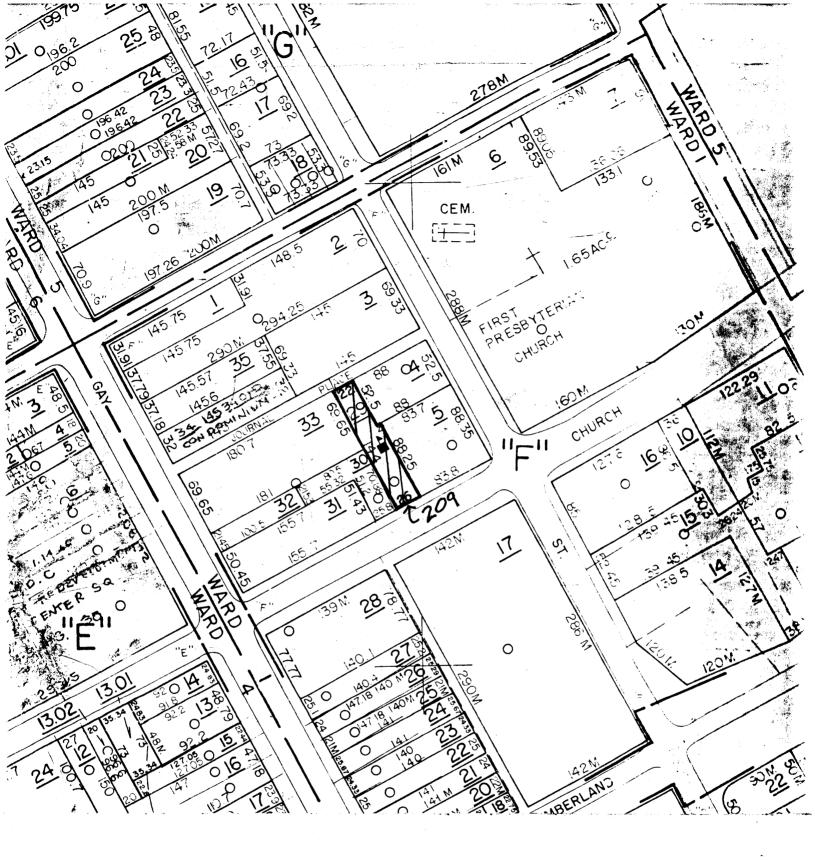
Medical Men and Institutions of Knox County, by Dr. Samuel Platt, 1976. Knoxville, Fifty Landmarks, Knoxville Heritage, 1976.

10. Geographical Data

| Acreage of nominated property0.5 Quadrangle nameKnoxville , TN. UMT References | Quadrangle scale <u>1:24000</u> |
|--|---|
| A 1,7 2 36 9 5 0 39 8 3 6 7 0 Zone Easting Northing | B Zone Easting Northing |
| | |
| | |
| | |
| Verbal boundary description and justification The | property nominated is 145' x 26', as shown on t |

Verbal boundary description and justification The property nominated is $145' \times 26'$, as shown on the Knox County property tax map 95¹; the property is essentially the footprint of the building.

| List all s | states and countie | s for properties o | verlap | ping sta | te or count | v boundaries | | |
|----------------------|---|--|-----------------------|------------|---------------|--------------------|--|-------|
| state | N/A | code | N/A | county | N/A | | code | N/A |
| state | N/A | code | N/A | county | N/A | | code | N/A |
| 11. | Form Pre | pared By | 1 | | | | | |
| name/titie | Ronald E. Cl | nildress, Prin | cipal | | | | | |
| organizati | on Childress | and Associates | s, Arc | chitect | date | Septemb | er 18, 19 | 382 |
| street & n | umber 524a Sou | ith Gay Street | <u>, p.0</u> | . Box | 2641 teleph | one (615) | 523-1917 | ÷ |
| city or tov | vn Knoxville | | | | state | Tennesse | e 37901 | |
| 12. | State His | toric Pre | sei | vati | on Of | ficer C | ertific | ation |
| 665), l her | national signated State Histor by nominate this pr to the criteria and p | operty for inclusion | cer for t in the l | National F | legister and | certify that it ha | | |
| Deputy | oric Preservation Off | | 71 | | thy | | t = = = = = = = = = = = = = = = = = = = | |
| itie _{Evec} | utive Director, | Tennessee His | | | \mathcal{O} | | 12/15/8 | × |
| For NE | S use only | | | 1. A. A. | | | | |
| l ne | reby certify that this | 1 | | | | data | 1/27/ | 6 |
| Kesto | of the National Re | NUMBER & STARSBORGEREDUCENEESS STARSBORGEREDUCENEESS | | | | date | | |
| | A Realistication - | | i de Carro de | antar dan | | | | |



Knoxville Business College 209 W. Church Street Knoxville, Knox County, Tennessee Tam Map

· . . .