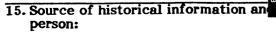
KENTUCKY	HISTORIC	RESOURCES
Individ	uel Invento	ry Form

Resource	ŧ	ME-	1	5

1. Name of Resource:	16. Date:
Cunningham House	Original Building 1848 [7]
2. Original Owner:	Addition []
E.F. Cunningham	17. Style:
3. Other Names:	[32]
	Gothic Revival
4. Prehistoric Site Building X Object	18. Architect/Builder:
Historic Site Structure Other	unknown
5. Location:	19. No. of Stories: [2.0]
West of railroad tracks in Bondville	20. Original Floor Plan:
	Central Hall [CP]
6. Owner's Name:	21. Single Pile X Double Pile N.A.
Robert F. James	22. Roof Form & Material: Original
	Gable/Asbestos Not Original X
7. Owner's Address:	23. Structural Material:
Bondville Road	Brick [B]
Salvisa, KY 40372	24. Exterior Material: [B]
8. Evaluation: [N]	Brick :common bond []
9. Recognition & Date:	25. Foundation Material:
Nat.Landmark Local Landmark	Stone [S]
Nat.Register HABS/HAER	26. Major Alterations: None
Highway Marker KY Inventory 1981	Moved/Rebuilt Other
KY Landmark Certificate	Additions Porch on front remove
10. N.R.Status & Date:	27. Special Features:
11. N.R.Group:	none
District Name: []	28. Outbuildings:
Mult.Resource Area: Mercer []	one frame contributing []
Thematic Name: []	29. Original Function:
12. Historical Theme:	Single family dwelling [OIA] 30. Present Use:
Primary: Architecture [030]	
Secondary: []	Single family dwelling [OlA] 31. Condition:
Other: []	31. Condition:
13. Statement of Significance:	good [6]
See Attached.	32. Endangered: Yes
	No X
	33. Attach Photos:
et e	Roll: Photo Nos: No. of Slides:
	4 12-24

14. History:

House is identified as the E.F. Cunningham House on the Beers 1876 map. It has been in the James family for four generations.



KHC Inventory form: Clay Lancaster 1981









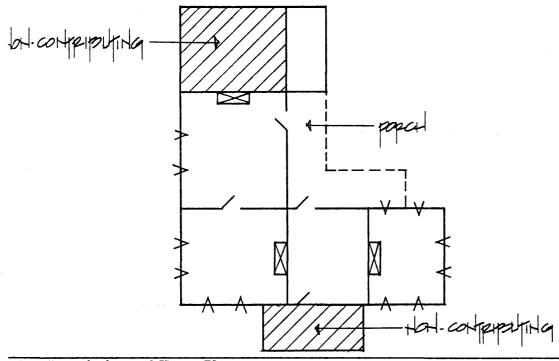
34. Prepared by: F. Keightly&H. Powell 35. Organization: Har. / Mercer Co. Landmark **36. Date:** 1986 Resurvey X 37. New Survey

KENTUCKY HISTORIC RESOURCES Individual Inventory Form

Resource # ME-155

38.	UTM Point of Primary Building: Quadrant: Salvisa	Zone L6	Easting 686940	Northing 4198960		G.I.S. Mod. Coordi.Accuracy	[]
41.	UTM Points of Boundary (for N. R	. eligibl	e sites only):					
	A. B. C	- -	I E F					
42.	Total Acreage in Present Property	7:	43. Acre	age included in	propose	d N.R. boundary:		
11	Site Plan (and boundary description	n and in	stification fo	NR citoch				

description and justifica



45. Description and House Plan:

The Cunningham House is a two story three bay brick residence with a central entrance. The entrance is flanked by three-paned sidelights on each side. The second floor hallway opens onto a double leafed door located directly above the first floor entrance suggesting that the original porch was two-tiered. The present porch consists of a concrete slab supported by concrete block. Windows are paired and have four over four glazing. The brick facade is composed of running bond with a header course every seventh. The central wall gable and eaves are accented by bangeboards carved in a serpentine design. The foundation is limestone. Two interior brick chimneys are located in the gable roof.

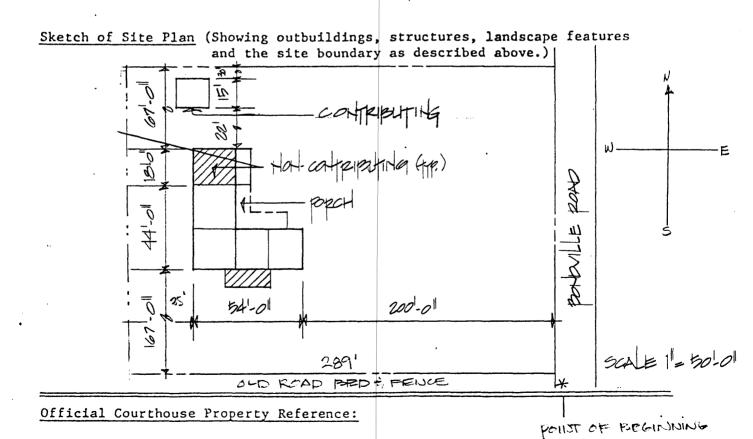
There is one contributing one story, rectangular frame outbuilding. It has a gable roof, boxed coinice, and stone foundation. Some remnants of bargeboard decoration remain on the shed roof over the door

KENTUCKY HISTORIC RESOURCE INVENTORY SUPPLEMENT ³ of ⁴ pages BOUNDARY AND LOCATION INFORMATION

Historic Property Name Cunningham	House Site # ME-155
Multiple Resource/Thematic Nomination	
U.T.M. Coordinates - List multiple UTN	Ms if property is ten or more acres.
A	D
B	_ E
C	F
Verbal Boundary Description	Acreage 1.96 acres

From a point in the west right of way of Bondville Road; then west 289 feet to a point; then north 296 feet to a point; then east 289 feet to a point; then south 296 feet to the point of beginning.

The point of beginning being 200 feet east and 167 feet south of the southeast corner of the building.



Page 4 of 4

Continuation Sheet: Me-155 Cunningham House

Significance Statement

The Cunningham House is significant under Criterion C as an example of how mid-nineteenth century Mercer County builders interpreted the Gothic Revival style. They used a central wall gable, steeply pitched roof with bargeboards along the eaves, and a two-tiered porch on a single pile, central passage house with an ell. The outbuilding continues the ornamental theme of the house.

Verbal Boundary Justification

The boundary was chosen arbitrarily to include both the house and outbuilding which contribute to the significance of the site and retain integrity. The south boundary follows the edge of an old road bed and was chosen to preserve the setback of the house. the eats, west, and north boundaries were chosen to provide a setting for the house.

The boundary contains two contributing buildings.