OMB No. 1024-0018

10

United States Department of the Interior **National Park Service**

National Register of Historic Places Registration Form

This form is for use in nominating or requesting determinations for individual properties and districts. See instructions in How to Complete the National Register of Historic Places Registration Form (National Register Bulletin 16A). Complete each them by marking "x" in the appropriate box or by entering the information requested. If an item does not apply to the property being nominated, enter "N/A" for "not applicable.", For functions, architectural classification, materials, and areas of significance, enter only categories and subcategories from the instructions. Place additional entries and narrative items on continuation sheets (NPS Form 10-900a). Use a typewriter, word processor, or computer, to complete all items.

1. Name of Property **Deep Well Ranch**

historic name_

other name/site number Rancho de la Cebadilla

2. Location

street & number: 1	t & number: 13001 E. Redington Road			not for pub	lication
city/town: Tucson	<u>}.</u>				vicinity
state: Arizona	code: <u>AZ</u>	county: Pima	code: 019	zip code: 85749	

3. State/Federal Agency Certification

for determination of eligibility meets the documentation s eets the procedural and professional requirements set	Preservation Act, as amended, I hereby certify that this D non standards for registering properties in the National Register of forth in 36 CFR Part 60. In my opinion, the property D meets s property be considered significan □ nationally □ statewide	Historic Places an
ont nuation sheet for additional comments).	· · · · · · · · · · · · · · · · · · ·	
James W. Sowien	2 AUBUST LOOA	
Signature of certifying official	Date	
ARIZONA STATE PARK	5	
State or Federal agency and bureau	-	
In my opinion, the property \Box meets \Box does not meet the	e National Register criteria. (See continuation sheet for addi	itional comments).
Signature of commenting or other official	Date	
State or Federal agency and bureau	/_	
4. National Park Service Certification		
I hereby certify that this property is:	Signature of the Keeper	Date of Action
entered in the National Register	Zabon // Beall	
 determined eligible for the National Register See continuation sheet. 	<u></u>	
determined not eligible for the National Register.		
□ removed from the National Register.		
□ other (explain):		

5. Classification					
Ownership of Property Category of Property(Check as many boxes as apply)(Check only one box) $$ private $$ building (s)		Number of Resources within Property(Do not include previously listed resources in the count.)ContributingNoncontributing			
□ public-local □ public-State □ public-Federal	☐ district ☐ site ☐ structure	One <u>Three</u> buildin	buildings sites		
	□ object	Structo objec One Five Total			
Name of related multiple property listing (Enter "N/A" if property is not part of a multiple property listing).		Number of contributing resources previously listed in the National Register			
<u>N/A</u>		N/A			
6. Function or Use					
Historic Functions (Enter categories from instructions) DOMESTIC / single dwelling	L	Current Functions (Enter categories from instructions) DOMESTIC / single dwelling	_		
7. Description					
Architectural Classification		Materials (Enter categories from instructions)			
Late 19 th & Early 20 th Centur	y Revivals - Pueblo	foundation <u>Concrete</u> walls <u>Adobe; Stucco</u> roof <u>Asphalt</u>	& wooden		

.

Narrative Description (Describe the historic and current condition of the property on one or more continuation sheets.)

8. Statement of Significance

Applicable National Register Criteria

(Mark "x" in one or more boxes for the criteria qualifying the property for National Register listing)

- A Property is associated with events that have made a significant contribution to the broad patterns of our history.
- **B** Property is associated with the lives of persons significant in our past.
- $\sqrt{\mathbf{C}}$ Property embodies the distinctive characteristics of a type, period, or method of construction or represents the work of a master, or possesses high artistic values, or represents a significant and distinguishable entity whose components lack individual distinction.
- D Property has yielded, or is likely to yield, information important in prehistory or history.

Criteria Considerations

(Mark "x" in all the boxes that apply.)

Property is:

- □ A owned by a religious institution or used for religious purposes.
- **B** removed from its original location.
- **C** a birthplace or a grave.
- **D** a cemetery.
- **E** a reconstructed building, object, or structure.
- **F** a commemorative property.
- □ G less than 50 years of age or achieved significance within the past 50 years.

Narrative Statement of Significance

(Explain the significance of the property on one or more continuation sheets.)

9. Major Bibliographical References

Bibliography

(Cite the books, articles, and other sources used in preparing this form on one or more continuation sheets.) **Previous documentation on file (NPS)**:

- preliminary determination of individual listing (36 CFR 67) has been requested.
- previously listed in the National Register
- previously determined eligible by the National Register
- designated a National Historic Landmark
- recorded by Historic American Buildings Survey
- recorded by Historic American Engineering Record
 #_____

Areas of Significance (Enter categories from instructions) Architecture

<u>1932</u>

Period of Significance

Significant Dates

1932

Significant Person

(Complete if Criterion B is marked above) N/A

Cultural Affiliation

<u>N/A</u>______

 $\sqrt{1}$

V

 $\sqrt{}$

Architect/Builder Annie Graham Rockfellow

Other state agency

Local government

Federal agency

University

Other

Name of Repository:

UA Arizona Architectural Archives; Arizona Historical Society/Tucson; Assessor's Office; Hinman Personal Collections

.

Primary Location of Additional Data:

10. Geographical Data									
Acreag	je of Pr	operty <u>17.6</u>	acres						
	eferenc Iditional U		on a continuation shee	it)					
	Zone	Easting	Northing		Zone	Easting No	rthing		
1 2			3	4					
			\checkmark s	See continu	uation sh	eet			
		ary Descript	ion operty on a continuatio	n sheet.)					
	Boundary Justification (Explain why the boundaries were selected on a continuation sheet.)								
11. Fo	m Prep	ared By							
			inman with assis			oks Jeffery date July 7 2	2003		
			Redington Road						-
city or town Tucson state: AZ zip code 85749									
Additio	onal Do	cumentation							
Submit t	ne followin uation	ng items with the Sheets SS map (7.5 c	completed form: or 15 minute serie istoric districts an					sources.	
Photog	graphs	•			•				
Additic			ck and White pho th the SHPO or F						
Proper	ty Own	er							
		n at the request of	of the SHPO or FPO)						

name Frank and Jill Hinman

street & number 13001 E. Redington Road		telephone (520) 749 – 4477		
city or town <u>Tucson</u>	state AZ	zip code 85749		

Paperwork Reduction Act Statement: This information is being collected for applications to the National register of Historic Places to nominate properties for listing or determine eligibility for listing, to list properties, and to amend existing listings. Response to this request is required to obtain a benefit in accordance with the National Historic Preservation Act, as amended (16 U.S.C. 470 *et seq.*).

Estimated Burden Statement: Public reporting burden for this form is estimated to average 18.1 hours per response including time for reviewing instruction, gathering and maintaining data, and completing and reviewing the form. Direct comments regarding this burden estimate or any aspect of this form to the Chief, Administrative Services Division, National Park Service, P. O. Box 37127, Washington, DC 20013-7127; and the Office of Management and Budget, Paperwork Reductions Projects (1024-0018), Washington, DC 20503.

Deep Well Ranch Pima County, Arizona

United States Department of the Interior National Park Service

National Register of Historic Places Continuation Sheet

Section Number 8 Page 3

NARRATIVE STATEMENT OF SIGNIFICANCE

The Deep Well Ranch House is eligible under Criterion C as an exceptional example of the Late 19th and Early 20th Century Revival architectural styles (Pueblo Revival) and for its association with the architect Annie Graham Rockfellow who worked in the Tucson office of Henry O. Jaastad. The period of the building's significance relates directly with the year of the building's design and construction, 1932.

Nestled in the Tanque Verde Valley, east of Tucson, Arizona, the Deep Well Ranch House complex of buildings is built on a ridge overlooking the Alhambra Wash (the old Deep Well is in this wash). The Deep Well property can trace its history as far back as the Hohokams camping along side the Tanque Verde Wash. Painted pottery sherds and arrowheads found on the property suggest that this land served as hunting grounds for Native American tribes long before ranchers grazed cattle over it. During the 1800s, the land was part of the Rancho de la Cebadilla, whose name implies it was fertile ground for the cultivation of barley on which the cattle grazed. It was a wild era with Apache raiders often causing havoc on the local ranches. Twice a week, from 1858 to the beginning of the Civil War in 1861, the Butterfield Stagecoach headed to Tucson. They were known to pass through ranch lands west of the Rincon Mountains (and possibly across Deep Well land) en route to the rest station on Tanque Verde Loop Road. (Riggenbach, pp. 34-35)

In 1911, a year before Arizona's statehood, a significant geological study by the University of Arizona indicated that oil deposits could be found on this land. A wildcat oil venture promoter raised a sum of money from people in Tucson and agreed to bore for oil as long as the money lasted. After going down 825 feet, only a plentiful supply of water was discovered, much to the disappointment of the crew. The well was capped at 200 feet and from then on the property has been known as the Deep Well Ranch. (Bass)

In 1931, in the midst of the Depression, Robert Bass, former governor of New Hampshire purchased 550 acres of the former ranch as a haven for his tuberculin wife, Edith Bass, both of whom moved to Tucson the same year. Governor Bass indicated that he put a great effort into finding a beautiful desert location with an abundance of water and to make a comfortable home the year round with a minimum of upkeep for his invalid wife. (Bass) Serving as Governor from 1911 to 1913, Governor Bass had made a name for himself in the east as a forest and land conservationist. He had successfully passed a Workmen's Compensation Act, enacted the first effective child labor law by establishing a Bureau of Labor, and had helped Independent Republican Theodore Roosevelt in the 1912 presidential election. He also was closely associated with Roosevelt in the Progressive movement. (Bastedo)

Plans were drawn up by the well-known Tucson architectural firm of Henry O. Jaastad. Although Jaastad's name was used on the plans, Annie Graham Rockfellow, his firm's chief designer was the responsible architect on the project. (Jeffery) Significantly, Rockfellow recognized the importance of designing buildings with unique, regionally stylized architecture, as seen in the use of the Pueblo Revival style of architecture in the Bass Residence. Rockfellow designed the home to be an "Indian Affair" (Regan, p. 20), incorporating the design elements of the Pueblo Revival style appropriate to this region and climate including the use of a central courtyard oriented appropriately to the south to capture the warm sun, thick adobe walls, numerous and massive fireplaces, winding stairways to roof decks with mountain views, porches (which she called *portales* on the architectural drawings), and an explicit expression of structure seen in the exposed wooden posts and vigas through out the interior and exterior of the house. The softly rounded adobe walls were stuccoed, and the flat roof is hidden behind gently curving and stepped parapets. Adobe bricks were made on site by a neighboring Hispanic work crew and beams for the living room were brought down from Mt. Lemmon, an area at the time being logged to make

National Register of Historic Places Continuation Sheet

Section Number 7 Page 1

Deep Well Ranch Pima County, Arizona

SUMMARY

The Deep Well Ranch, nestled in the Tanque Verde Valley east of Tucson, sits on an irregular shaped lot that comprises five structures of which only one is an eligible structure, the 1932 main Ranch House. The Ranch House consists of two buildings that form a U-shaped complex enveloping a central patio. The Ranch House was built of thick adobe walls with portales, balconies, a central hall zaguan, six fireplaces, and viga and saguaro-rib ceilings. The Deep Well Ranch House is eligible under Criterion C as an exceptional example of the Late 19th and Early 20th Century Revival architectural styles (Pueblo Revival) and for its association with pioneer woman architect Annie Graham Rockfellow.

NARRATIVE DESCRIPTION

Nestled in the Tanque Verde Valley east of Tucson, the Deep Well Ranch House complex of buildings is built on a ridge overlooking the Alhambra Wash (the old Deep Well is in this wash). It has beautiful desert and mountain views in all directions, and the lush Sonoran desert around it is heavily planted with saguaros, palo verdes, mesquites, chollas, and barrel cactus. The original property, purchased by former New Hampshire Governor Robert Bass in 1931 as a haven for his tuberculin wife, consisted of 550 acres. Today, the nominated property contains 17.6 acres but is still surrounded by approximately 445 acres of undisturbed natural desert vegetation. The Deep Well Ranch house continues to blend into the desert landscape just as architect Annie Graham Rockfellow envisioned and built it in 1932.

The Deep Well Ranch House currently sits on an irregular shaped lot that comprises six structures (see Section 10 for Reference map), of which only one, the main Ranch House, is an eligible structure,. The Deep Well Ranch House consists of two buildings that form a U-shaped complex enveloping a central patio on the east, north and west sides and enclosed on the south side by a wall (see Additional Information section for architectural drawings). The Patio, measuring forty by fifty feet, is entered on the southern wall through the original large wooden doors and mission-style belfry hanging over the entry. The Patio is the heart of the house with the façade of each building contributing to the overall character of this outdoor space. A series of wooden post and viga-supported structures extend into the Patio from each of the buildings including a covered porch (or *portal* as defined on the architectural drawings) from the East Building, a canopy from the North Building, a balcony from the second floor of the two-story West Building and protruding vigas from each of the buildings. Access to all the buildings is from the Patio with doors opening onto it. An enormous eucalyptus tree dominates the patio and can be seen from miles away.

The East Building, together with the North Building, form one attached L-shaped building that is a single story. The East Building contains a formal entry hall (or *zaguan* on the architectural plans) that leads from the "front" entry portal to the central Patio. The public living and dining rooms are accessed from either side of the zaguan and all three rooms have a ceiling height of twelve feet. The living room has large metal casement windows on three sides, while the dining room has windows facing the front and patio sides of the house. Both room are dominated by fireplaces, centrally located in the living room and nestled in a corner in the dining room. The living room ceiling is dramatically appointed with thick vigas of Ponderosa pine brought down from Mr. Lemmon and saguaro rib latillas running in the opposite direction. Both rooms have concrete floors, scored and stained walnut brown. Beyond the dining room is a large butler's pantry with elaborate wooden built-in cabinets that then leads to a very roomy kitchen. The kitchen is the only room in the house that is quite different from its original construction. It was originally built to be a large room with appliances and counters around the perimeter, possibly to accommodate the wheelchair-bound wife of the original owner. The house's second owners remodeled the kitchen in the 1950s, installing the then fashionable "St. Charles Kitchen" metal cabinets. Both gas and electric stoves, large ovens, butcher block, stainless steel counters and a spacious pantry are still in use in the kitchen and the only major change has been the choice of ceramic tile in the room. Next to the kitchen is a small dinette originally used

National Register of Historic Places Continuation Sheet

Deep Well Ranch Pima County, Arizona

Section Number 7 Page 2

by the servants. There is a service porch at the back of the house and under the kitchen is a basement that originally housed the steam heating plant and coal bin. The North Building portion is composed of two bedrooms separated by a bathroom with metal casement windows that face both the patio and the outside of the house. The western-most bedroom (Bedroom #3) has a large raised corner fireplace.

The West Building is physically detached from the other building but forms an integral face to the patio. The West Building is considered the bedroom wing with two bedrooms on the ground floor and a large study on the second floor. The two large downstairs bedrooms are connected by two bathrooms (remodeled into one in the 1990's), and each bedroom faces both the outside and courtyard with large metal casement windows. Each bedroom has a fireplace. The master bedroom (Bedroom #1) has cove ceilings and a large covered portal on the west side. In the 1980s, the portal was enclosed and an indoor jacuzzi was added. Although the integrity of this portal has been somewhat compromised, the form, structure and materials are still visible as the enclosure was constructed in a way to make it reversible. The upper floor is accessed by an outside concrete stairway that wraps around the north side of the building that terminates at a wooden roof deck. The upstairs study is accessed through a covered portal whose view faces north and the Catalina, Rincon, and Tucson Mountains. The interior of the study is distinguished by its wooden windows (in constrast to metal casement windows throughout the rest of the house) that open to views to the east, south and west. The study has wooden floors, saguaro-ribbed ceilings, and a large centrally placed fireplace. Adjacent to the study is a small bathroom.

The Deep Well Ranch House had much consideration put into using materials and equipment that would allow comfort not only in the winter, but would provide occupancy in the summer. The buildings are constructed of 18-inch adobe walls that insulated the house from the extremes of hot summers and cold winters. The exterior walls are roughly stuccoed and painted brown with soft edges characteristic of the Pueblo Revival architecture. The ceilings of the public rooms are supported by thick wooden vigas of Ponderosa Pine with saguaro rib latillas spanning across the top of them characteristic of the Pueblo Revival style. The roof is supported by a two-foot deep truss that provides a ventilated air space between the decorative ceilings and the roof. It has been said that the Deep Well Ranch House had the first modern residential air conditioner in Arizona, but there are no records to substantiate this. The interiors of the rooms are defined by scored and brown-stained concrete floors, plastered walls, and metal casement windows (except for the upper story study that has wooden windows). The colors of the rooms are various shades of autumn, faux-painted by Warner Brothers artists for the 1995 movie, Boys on the Side. The house has a total of six fireplaces each with a distinctive design (see architectural drawings). The structure, materials and detailing of the house are in excellent condition and possess a high degree of historical and architectural integrity.

The other structures on the property, three outbuildings, a wood slat well /pump generator house, are ineligible due to recent renovations and additions that have compromised their original integrity. Among the outbuildings is a separate house that originally housed the servants with a garage for the Bass cars. Almost immediately after moving into the home, the Bass' built a separate sleeping building (currently on an adjacent property southwest of the main house) for the children so that they would have limited exposure to their mother's illness. In the early years a swimming pool and tennis court were added to the complex, as were a corral and some small buildings used in connection with livestock. They were outfitted for horses, a cow, and a flock of turkeys that later proved easy and profitable to raise.

National Register of Historic Places Continuation Sheet

Deep Well Ranch Pima County, Arizona

Section Number 8 Page 4

room for the Mt. Lemmon Highway. By 1932 the home was completed and the ailing Edith Bass and children moved into their new home in Arizona. Governor Bass commuted for some time to New Hampshire and ultimately retired to Arizona. (Bass)

By 1943, Mrs. Bass' illness forced the family to move closer into town and the Deep Well Ranch was sold in 1945 to Mr. and Mrs. James Freudenthal of Chicago. Retiring early from stock investment activities, the Freudenthals fell in love with Arizona and the lush Sonoran desert. Mr. Freudenthal became active in local civic affairs and served as president to the Tucson Medical Center and to the Tanque Verde School Board. He also founded Shakespeare on the Desert and was active in the Arizona Democratic Party, having friendships with several governors of the state. During his early years on the ranch he also operated a large turkey operation with his wife. Mrs. Freudenthal wrote a series of hiking articles in 1962 and 1965 for the <u>Arizona Daily Star</u> on the Glen Canyon and Lake Powell in which the Deep Well Ranch was featured. In 1975, after Mr. Freudenthal's death the family decided to donate a 368-acre portion of the ranch to the University of Arizona with the restriction that it be kept in its natural state for at least 99 years. In 1986, to settle the estate of Mrs. Freudenthal, the heirs sold another 77 acres to the City of Tucson for a future nature park. The remaining land and buildings were sold to three families.

In 1992, Mr. and Mrs. Frank Hinman bought approximately 17 acres of the remaining land that included the original well, ranch house, pool, tennis court, and the three outbuildings previously used for raising turkeys. Having a background in construction, Mr. Hinman meticulously repaired and returned the ranch home to its original state. In 1995, the Ranch House was prominently featured in the Warner Brothers movie <u>Boys on the Side</u> starring Whoopi Goldberg and Drew Barrymore. During the movie's production, Arizona Governor Fife Symington visited the filming and lunched at the Deep Well Ranch. The Ranch House continues to be used for residential purposes.

Late 19th and Early 20th Century Revival architectural styles (Pueblo Revival)

This 20th century revival style is one of three regional revival styles (Spanish Colonial Revival and Mission Revival) that were popularized in the American Southwest by architects, writers and tourism promoters to create a romantic connection to this area. The Pueblo Revival style, relating directly to the Pueblo Indians of northern New Mexico, was ironically developed in northern California in the late 19th century. By the turn of the century, this style had become being used by the Santa Fe Railroad for train stations and auxiliary buildings throughout New Mexico and Arizona, catering to the exotic and romantic expectations of tourists visiting the American Southwest.

Often referred to as the "Santa Fe" style, this style became the "official" style of Santa Fe New Mexico after the 1913 reconstruction of the Palace of the Governors triggered the adoption of the style for all buildings in the core area of the town in 1915. Two of the most influential architects of this style, Isaac Hamilton Rapp and John Gaw Meem, studied the vernacular architecture of the New Mexican pueblos and transformed their qualities into residential and public buildings that influenced other architects throughout California, New Mexico and Arizona through World War II. In their writings, Rapp and Meem promoted the indigenous revival style as an architectural style that represented a connection with nature and a lifestyle more harmonious with the surrounding environment. In reality, their buildings were often built of wood-frame covered with stucco, as in Rapp's 1915 New Mexico Building at the Panama-California Exposition in San Diego California, designed to replicate the 1629 San Esteban church in Acoma, or the same design in brick and stucco, as in the 1916 Fine Arts Museum in Santa Fe. The Works Progress Administration (WPA) further promoted the Pueblo Revival style as an appropriate regional style for their public architectural and art programs during the 1930s.

National Register of Historic Places Continuation Sheet

Section Number 8 Page 5

Deep Well Ranch Pima County, Arizona

The Pueblo Revival has remained a popular residential style in Tucson and elsewhere for its picturesque and romantic qualities: stepped forms in earth-colored stucco, battered walls, flat roofs with rounded and stepped parapets, simple windows openings, exposed viga ends and portales with wooden brackets as capitals.

Annie Graham Rockfellow (1866-1954)

Rockfellow was born in Mount Morris, New York in the western region of the state that was home to pioneering feminists Susan B. Anthony and Louise Bethune (who in 1881 became the first female professional architect by opening her own practice in Buffalo). In 1887, Rockfellow was the second woman to graduate from the prestigious Massachusetts Institute of Technology. After practicing as an architect in Rochester for eight years, she traveled to southern Arizona to visit her brother John Rockfellow who owned the Stronghold Ranch in the Dragoon Mountains. Liking Arizona, she accepted a position at the University of Arizona teaching English and drawing, but after two years she guit her job, traveled throughout Europe and returned to Rochester to open her own architectural practice. She returned to Arizona in 1909 to assist in the care of her ailing father who had subsequently moved to Tombstone. After her father's death in 1911, she closed her architectural practice in Rochester and attended the 1915 Panama-California Exposition in San Diego where the romanticized revival styles of the Spanish Colonial Revival, California Mission Revival and Pueblo Revival were being promoted as an appropriate architectural expression for the Southwest. Fully enamored with this new expression, she returned to Tucson in 1916 and, at the age of 50 with 29 years of architectural and building experience, joined the wellestablished architectural firm of Henry O. Jaastad where she stayed until her retirement in 1938. Jaastad, although a prolific and well-connected architect and builder in a rapidly growing Tucson, was not a formally trained architect. Rockfellow's arrival in 1916 marked a dramatic shift in the firm's design competence from plain, utilitarian expressions to those representing current academic styles, including the regional revival styles that she had studied in San Diego, particularly the California Mission Revival and the Pueblo Revival. Jaastad and Rockfellow's good working relationship lasted 22 years during which she took part in all aspects of the office's projects, though her primary role was that of chief designer. Her competence became a valuable asset to the architectural firm as Jaastad began a political career that began as a Tucson city council member in 1924 continuing until he became mayor in 1933, a position he held until 1947. At a time when few women ventured into the field of architecture, Rockfellow made a name for herself as the first registered woman architect in Arizona and was responsible for some of Tucson's prominent public buildings, including Plaza School (1918; now Safford Jr. High School). Christian Science Church (1922). Desert Sanatorium (1926; now Tucson Medical Center), El Conquistador Hotel (1928; demolished 1968), Tucson YWCA (1929), University Heights School Addition (1930), and various buildings for the University of Arizona Campbell Avenue Farm (1935). Although preferring public buildings, Rockfellow did a handful of large residences including the Rockfellow Residence, Hoyt Residence (1929) and the Bass Residence (1932). She was an avid traveler and documented the architecture of Mesa Verde and other ancient sites in the Southwest. Perhaps more than most Tucson architects of her era, Rockfellow wrote meticulously in her diary and photographed her buildings leaving a record of her work that has allowed researchers to finally assign credit to her architectural constributions. In addition to an active professional life, Rockfellow also wrote articles about architecture and, in 1932, presented radio monologues about architecture on KVOA Tucson in which, among other topics, she urged Tucsonans to preserve the unique architecture of Tucson's past. In 1938, at the age of 71, she retired from Jaastad's office and moved to Santa Barbara California where she died in 1954. Her achievements were summarized in an obituary, stating that she was "a leader in the ideas embodying the historic and scenic feeling of Arizona architecture." Rockfellow, whose contribution to the work previously attributed to Jaastad has only recently been acknowledged, was responsible for transporting to Tucson the regional revival styles gaining popularity elsewhere and incorporating them into some of Tucson's most prominent public and private buildings.

National Register of Historic Places Continuation Sheet

Deep Well Ranch Pima County, Arizona

Section Number 9 Page 6

BIBLIOGRAPHY

1995.

Anonymous, "Before their Time:Child Labor through the Lens of Lewis Hine," <u>Museum of New Hampshire History</u>, 2001.
Anonymous. "Robert P. Bass," <u>A Guide to Likenesses of New Hampshire Officials and Governors, 1998.</u>
Anonymous, "Valuable Desert Land Given to University," <u>Faculty/Staff Newsletter</u>, University of Arizona, Nov. 7, 1975.
Bass, Robert, letter "Re: Deep Well Ranch," August 4. 1943.
Booker, L.J. letter to "Mr. George S. Freudenthal", University of Arizona, April 16, 1945.
Cardon, Charlotte, "Adventure Goal of Freudenthals," <u>The Arizona Daily Star</u>, Dec. 26, 1965.
Kinjockity Ranch Nomination Form to the National Register of Historic Places prepared by Mark Pry, n.d. [1996].
Nelson, Lois, "High Ceilings and Thick Walls Guard Against Heat," T<u>ucson Daily Citizen</u>, March 28, 1953.
Nequette, Anne M. and R. Brooks Jeffery, <u>A Guide to Tucson Architecture</u>, Tucson: University of Arizona Press, 2002.
Regan, Margaret, "Remembering Rockfellow,"Tucson, Arizona: <u>The Tucson Weekly</u>, January 31, 2001, pp. 18-22.
Riggenbach, Jorga, <u>Aqua Caliente Chronicles</u>,Tucson, Arizona: Raging Brook Press, 1998.
Roth, Bernie, "Turkeys Roam Desert Farms," <u>The Arizona Daily Star Roundup</u>, Nov. 22, 1953.
Wagner, Raina, "Tucsonans Saw their Home Become a Movie Set-and Liked It," <u>The Arizona Daily Star</u>, February 3,

National Register of Historic Places Continuation Sheet

Section Number 10 Page 7

Deep Well Ranch Pima County, Arizona

GEOGRAPHICAL DATA

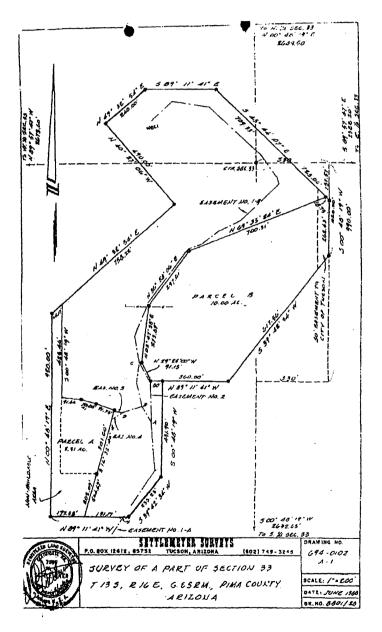
VERBAL BOUNDARY DESCRIPTION

Nominated property is an irregularly-shaped parcel located <u>between</u> Parcel A and Parcel B in the 1988 Survey Map below located in Section 33, Township 13 South, Range 16 East, Pima County Arizona.

National Register of Historic Places Continuation Sheet

Section Number 10 Page 8

Deep Well Ranch Pima County, Arizona



The UTM references listed below correspond to the following Reference Map. There are some inconsistencies between the USGS building/road location and the 1988 survey. The Reference Map and the UTM references reflect, to the best degree possible, the 1988 survey as overlaid onto the USGS map. The UTM references that define the property are derived from the Agua Caliente Hill, AZ 1996 USGS map:

National Register of Historic Places Continuation Sheet

Section Number 10 Page 9

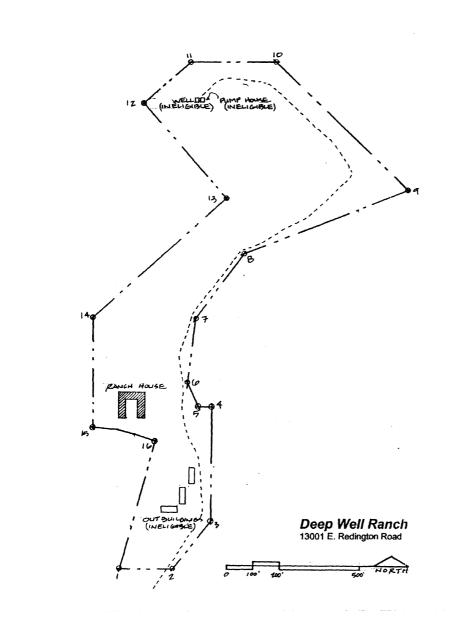
Deep Well Ranch Pima County, Arizona

Zone Eastir	ng Northing
12	526820 3568440
12	526910 3568440
12	526970 3568500
12	526970 3568700
12	526950 3568700
12	526910 3568740
12	526915 3568820
12	526930 3568920
12	527070 3568980
12	526950 3569090
12	526870 3569090
12	526840 3569040
12	526910 3568960
12	526800 3568860
12	526800 3568690
12	526890 3568660
	12 12 12 12 12 12 12 12 12 12 12 12 12 1

National Register of Historic Places Continuation Sheet

Section Number 10 Page 10

Deep Well Ranch Pima County, Arizona



BOUNDARY JUSTIFICATION

The boundary of the nominated property corresponds with the current ownership of the property. Tax parcel number 205-28-007.

United States Department of the Interior National Park Service

National Register of Historic Places Continuation Sheet

Section Number PHOTOS Page 11

Deep Well Ranch Pima County, Arizona

NOTE: Archival pen was used to label all original photos.

The following information applies to all photographs:PHOTOGRAPHER:R. IDATE:PhotographicLOCATION OF ORIGINAL NEGATIVES:Ariz

R. Brooks Jeffery Photos 1-30: January 30, 2003/Photos 31-36: November 20, 2003 Arizona Architectural Archives College of Architecture Planning and Landscape Architecture P.O. Box 210075 The University of Arizona Tucson, Arizona 85721-0075

PHOTO #1 (Neg # DWR-27): South and east facades of East Building with entry portal looking NW




United States Department of the Interior National Park Service

National Register of Historic Places Continuation Sheet

Section Number PHOTOS Page 12

Deep Well Ranch Pima County, Arizona

PHOTO #2 (Neg # DWR-29): Patio gate and belfry looking NW




OMB Approval No. 1024-0018

National Register of Historic Places Continuation Sheet

Section Number PHOTOS Page 13

Deep Well Ranch Pima County, Arizona

PHOTO #3 (Neg # DWR-28): South and east facades of West Building and patio wall looking NW




National Register of Historic Places Continuation Sheet

Section Number PHOTOS Page 14

Deep Well Ranch Pima County, Arizona

PHOTO #4 (Neg # DWR-30): South and east facades of west building looking NW




United States Department of the Interior National Park Service

National Register of Historic Places Continuation Sheet

Section Number PHOTOS Page 15

Deep Well Ranch Pima County, Arizona

PHOTO #5 (Neg # DWR-14): Partial west façade of East Building from Patio looking East




United States Department of the Interior National Park Service

National Register of Historic Places Continuation Sheet

Section Number PHOTOS Page 16

Deep Well Ranch Pima County, Arizona

PHOTO #6 (Neg # DWR-13): Patio portal from Patio looking NE




United States Department of the Interior National Park Service

National Register of Historic Places Continuation Sheet

Section Number PHOTOS Page 17

Deep Well Ranch Pima County, Arizona

PHOTO #7 (Neg # DWR-15): South façade of North Building from Patio looking North



United States Department of the Interior


National Park Service

National Register of Historic Places Continuation Sheet

Section Number PHOTOS Page 18

Deep Well Ranch Pima County, Arizona

PHOTO #8 (Neg # DWR-8): North Building with wooden canopy looking West




United States Department of the Interior National Park Service

National Register of Historic Places Continuation Sheet

Section Number PHOTOS Page 19

Deep Well Ranch Pima County, Arizona

PHOTO #9 (Neg # DWR-18): Stairway to 2nd floor from Patio looking NW



OMB Approval No. 1024-0018


United States Department of the Interior National Park Service

National Register of Historic Places Continuation Sheet

Section Number PHOTOS Page 20

Deep Well Ranch Pima County, Arizona

PHOTO #10 (Neg # DWR-7): Partial east façade of West Building looking SW




United States Department of the Interior National Park Service

National Register of Historic Places Continuation Sheet

Section Number PHOTOS Page 21

Deep Well Ranch Pima County, Arizona

PHOTO #11 (Neg # DWR-12): Partial east façade of West Building looking West



OMB Approval No. 1024-0018


United States Department of the Interior National Park Service

National Register of Historic Places Continuation Sheet

Section Number PHOTOS Page 22

Deep Well Ranch Pima County, Arizona

PHOTO #12 (Neg # DWR-10): Second floor balcony on east façade of West Building looking SW



United States Department of the Interior National Park Service


National Register of Historic Places Continuation Sheet

Section Number PHOTOS Page 23

OMB Approval No. 1024-0018

Deep Well Ranch Pima County, Arizona

PHOTO #13 (Neg # DWR-11): Window seat in Patio looking South




United States Department of the Interior National Park Service

National Register of Historic Places Continuation Sheet

Section Number PHOTOS Page 24

Deep Well Ranch Pima County, Arizona

PHOTO #14 (Neg # DWR-6): Stairway leading to 2nd story of West Building looking West




OMB Approval No. 1024-0018

National Register of Historic Places Continuation Sheet

Section Number PHOTOS Page 25

Deep Well Ranch Pima County, Arizona

PHOTO #15 (Neg # DWR-4): Chimney from second story roof deck looking NW




United States Department of the Interior National Park Service

National Register of Historic Places Continuation Sheet

Section Number PHOTOS Page 26

Deep Well Ranch Pima County, Arizona

PHOTO #16 (Neg # DWR-5): View of Patio from second story roof deck looking SE




United States Department of the Interior National Park Service

National Register of Historic Places Continuation Sheet

Section Number PHOTOS Page 27

PHOTO #17 (Neg # DWR-1): Second floor portal looking South



Deep Well Ranch Pima County, Arizona

United States Department of the Interior National Park Service

National Register of Historic Places Continuation Sheet

Section Number PHOTOS Page 28

Deep Well Ranch Pima County, Arizona

PHOTO #18 (Neg # DWR-2): Interior second floor study door to portal looking North


OMB Approval No. 1024-0018

National Register of Historic Places Continuation Sheet

Section Number PHOTOS Page 29

Deep Well Ranch Pima County, Arizona

PHOTO #19 (Neg # DWR-3): Interior second floor study door to balcony looking East




United States Department of the Interior National Park Service

National Register of Historic Places Continuation Sheet

Section Number PHOTOS Page 30

Deep Well Ranch Pima County, Arizona

PHOTO #20 (Neg # DWR-26): Interior entry door from zaguan looking East




United States Department of the Interior National Park Service

National Register of Historic Places Continuation Sheet

Section Number PHOTOS Page 31

Deep Well Ranch Pima County, Arizona

PHOTO #21 (Neg # DWR-22): Interior living room fireplace looking West



OMB Approval No. 1024-0018


United States Department of the Interior National Park Service

National Register of Historic Places Continuation Sheet

Section Number PHOTOS Page 32

Deep Well Ranch Pima County, Arizona

PHOTO #22 (Neg # DWR-23): Interior living room looking SE




United States Department of the Interior National Park Service

National Register of Historic Places Continuation Sheet

Section Number PHOTOS Page 33

Deep Well Ranch Pima County, Arizona

PHOTO #23 (Neg # DWR-24): Interior living room window to Patio looking NW



United States Department of the Interior National Park Service

National Register of Historic Places Continuation Sheet

Section Number PHOTOS Page 34

Deep Well Ranch Pima County, Arizona

PHOTO #24 (Neg # DWR-25): Interior living room ceiling with vigas and saguaro rib latillas




United States Department of the Interior National Park Service

National Register of Historic Places Continuation Sheet

Section Number PHOTOS Page 35

Deep Well Ranch Pima County, Arizona

PHOTO #25 (Neg # DWR-21): Interior dining room fireplace looking SE




United States Department of the Interior National Park Service

National Register of Historic Places Continuation Sheet

Section Number PHOTOS Page 36

Deep Well Ranch Pima County, Arizona

PHOTO #26 (Neg # DWR-19): Interior bedroom #2 fireplace looking NE




United States Department of the Interior National Park Service

National Register of Historic Places Continuation Sheet

Section Number PHOTOS Page 37

Deep Well Ranch Pima County, Arizona

PHOTO #27 (Neg # DWR-16): Interior bedroom #1 window to Patio looking SE



OMB Approval No. 1024-0018


United States Department of the Interior National Park Service

National Register of Historic Places Continuation Sheet

Section Number PHOTOS Page 38

Deep Well Ranch Pima County, Arizona

PHOTO #28 (Neg # DWR-17): Typical interior door



National Register of Historic Places Continuation Sheet

Section Number PHOTOS Page 39

Deep Well Ranch Pima County, Arizona

PHOTO #29 (Neg # DWR-20): Interior butler's pantry built-in cabinetry looking East




National Register of Historic Places Continuation Sheet

Section Number PHOTOS Page 40

Deep Well Ranch Pima County, Arizona

PHOTO #30 (Neg # DWR-9): Wooden window shutter on patio façade of West Building looking West




United States Department of the Interior National Park Service

National Register of Historic Places Continuation Sheet

Section Number PHOTOS Page 41

Deep Well Ranch Pima County, Arizona

PHOTO #31 (Neg # DWR-2-17): Ranch entrance sign at cattleguard near Reddington Road, looking SE.



United States Department of the Interior National Park Service

National Register of Historic Places Continuation Sheet

Section Number PHOTOS Page 42

Deep Well Ranch Pima County, Arizona

PHOTO #32 (Neg # DWR-2-1): Entry road to ranch house, looking North



National Register of Historic Places Continuation Sheet

Section Number PHOTOS Page 43

Deep Well Ranch Pima County, Arizona

PHOTO #33 (Neg # DWR-2-5): Road from Pumphouse looking toward Ranch House, looking South.



United States Department of the Interior National Park Service

National Register of Historic Places Continuation Sheet

Section Number PHOTOS Page 44

Deep Well Ranch Pima County, Arizona

PHOTO #34 (Neg # DWR-2-12): Outbuildings looking NW (ineligible due to renovations).



National Register of Historic Places Continuation Sheet

Section Number PHOTOS Page 45

Deep Well Ranch Pima County, Arizona

PHOTO #35 (Neg # DWR-2-13): Outbuilding currently used as residence looking NW (ineligible due to renovations)




National Park Service

National Register of Historic Places Continuation Sheet

Section Number PHOTOS Page 46

Deep Well Ranch Pima County, Arizona

PHOTO #36 (Neg # DWR-2-3): Pumphouse (I) and storage tank (r) looking NW (ineligible)




United States Department of the Interior National Park Service

National Register of Historic Places Continuation Sheet

Section Number ADD. INFO. Page 47

Deep Well Ranch Pima County, Arizona

HISTORIC PHOTO #1: "R.P. Bass Home by AGR, 1932" Patio portal (photograph courtesy of Arizona Historical Society/Southern Arizona Division, Rockfellow Collection, #96020)



United States Department of the Interior National Park Service

National Register of Historic Places Continuation Sheet

Section Number ADD. INFO. Page 48

Deep Well Ranch Pima County, Arizona

HISTORIC PHOTO #2: "R.P. Bass Home by AGR, 1932" Oblique view looking SE (photograph courtesy of Arizona Historical Society/Southern Arizona Division, Rockfellow Collection, #96016)



OMB Approval No. 1024-0018


United States Department of the Interior National Park Service

National Register of Historic Places Continuation Sheet

Section Number ADD. INFO. Page 49

Deep Well Ranch Pima County, Arizona

HISTORIC PHOTO #3: "R.P. Bass Home by AGR, 1932" South facade looking NW (photograph courtesy of Arizona Historical Society/Southern Arizona Division, Rockfellow Collection, #96018)



National Register of Historic Places Continuation Sheet

Section Number ADD. INFO. Page 50

Deep Well Ranch Pima County, Arizona

HISTORIC PHOTO #4: "R.P. Bass Home by AGR, 1932" Architect Annie Graham Rockfellow in front of Patio entry gate (photograph courtesy of Arizona Historical Society/Southern Arizona Division, Rockfellow Collection, #96021)

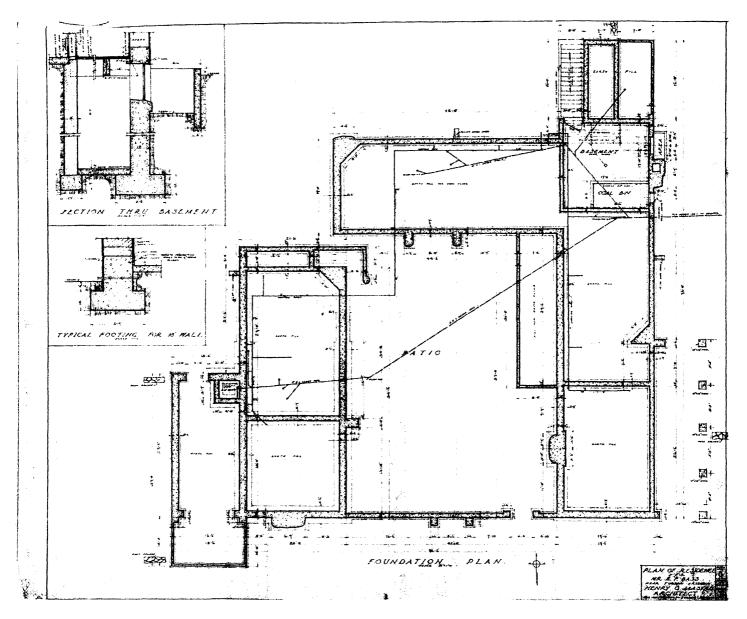


National Register of Historic Places Continuation Sheet

Section Number ADD. INFO. Page 51

Deep Well Ranch Pima County, Arizona

ARCHITECTURAL DRAWING #1: Foundation Plan (drawing courtesy of Arizona Architectural Archives, Jaastad Collection, Project #167)

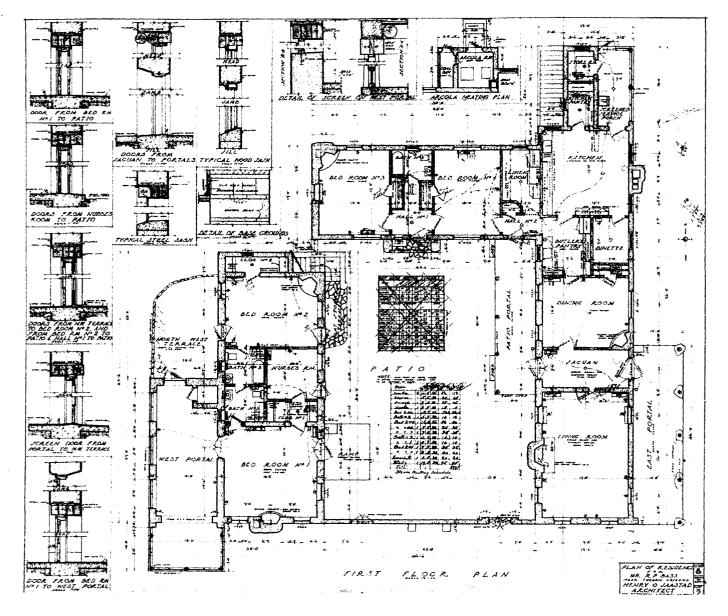


National Register of Historic Places Continuation Sheet

Deep Well Ranch Pima County, Arizona

Section Number ADD. INFO. Page 52

ARCHITECTURAL DRAWING #2: First Floor Plan (drawing courtesy of Arizona Architectural Archives, Jaastad Collection, Project #167)

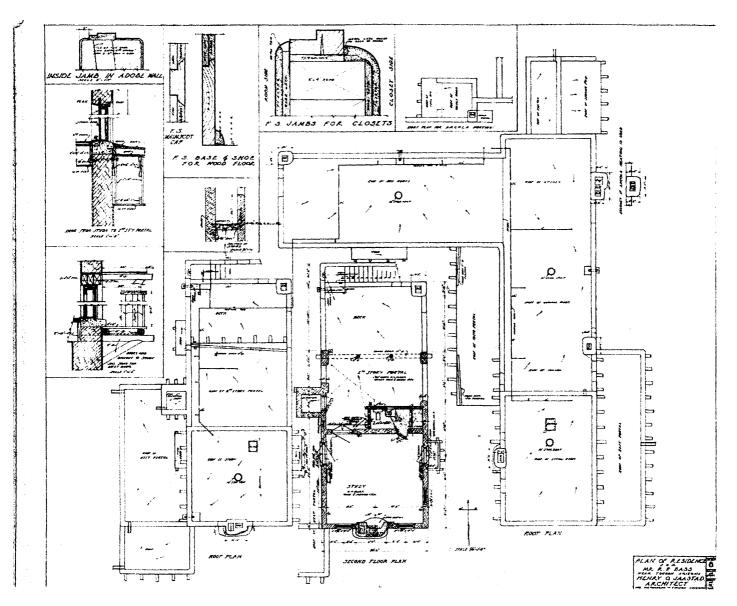


National Register of Historic Places Continuation Sheet

Section Number ADD. INFO. Page 53

Deep Well Ranch Pima County, Arizona

ARCHITECTURAL DRAWING #3: Second Floor and Roof Plan (drawing courtesy of Arizona Architectural Archives, Jaastad Collection, Project #167)



National Register of Historic Places Continuation Sheet

Deep Well Ranch Pima County, Arizona

Section Number ADD. INFO. Page 54

ARCHITECTURAL DRAWING #4: North, East and South Elevations (drawing courtesy of Arizona Architectural Archives, Jaastad Collection, Project #167)

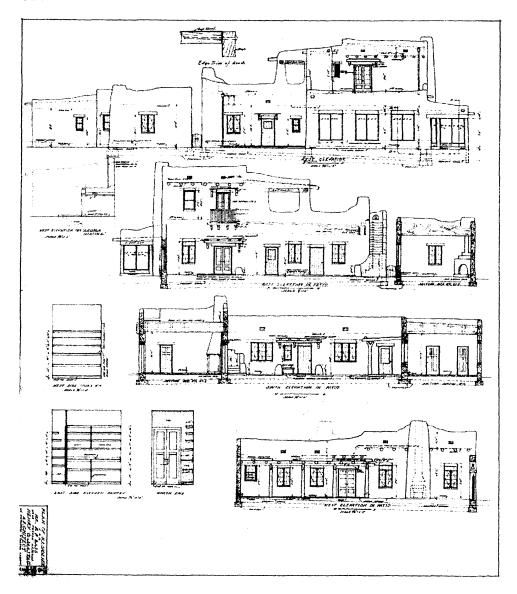


National Register of Historic Places Continuation Sheet

Section Number ADD. INFO. Page 55

Deep Well Ranch Pima County, Arizona

ARCHITECTURAL DRAWING #5: West and Patio Elevations with sections (drawing courtesy of Arizona Architectural Archives, Jaastad Collection, Project #167)



National Register of Historic Places Continuation Sheet

Section Number ADD. INFO. Page 56

Deep Well Ranch Pima County, Arizona

ARCHITECTURAL DRAWING #6: Fireplace details (drawing courtesy of Arizona Architectural Archives, Jaastad Collection, Project #167)

