United States Department of the Interior National Park Service

National Register of Historic Places Inventory—Nomination Form

For NPS use only

received OCT | 8 1983

date entered

	s—complete ap			ister Forms						_
1. Nam	ie									
historic Che	lsea Place H	istoric [District	(Kooseu	H Ne.	ighborho	rod m	(RA)		
and/or common					-	,				
2. Loca	ation 4	unded								
street & number	Roughly inc Streets, bet	Judes We	est Lynwo ntral and	ood and We	st Wille e nue s.	tta	not	for publi	cation	-
city, town	Phoenix		N/A v	icinity of						
state	Arizona	code	04	county	Marico	pa		code	013	_
3. Clas	sification	on								_
Category district building(s) structure site object	Ownership public private both Public Acquis in process being cons		work AccessitX yes:	cupied in progress	ag co er go in	nt Use griculture ommercial ducational ntertainment overnment dustrial ilitary	<u>X</u>	museum park private re religious scientific transport other: S	esidence	Service
4. Own	er of Pr	oper	ty							
name Multip	ole - see att	ached in	dividua]	sheets						
city, town			N/A v	ricinity of		state				_
5. Loca	ation of	Lega	l Des	criptic	on					_
courthouse, regis	stry of deeds, etc	Marico	pa Count	ty Recorde	r's Offic	ce				-
street & number		111 So	uth Thir	rd Avenue						_
city, town		Phoeni	x			state	Ariz	zona		_
·	resenta	tion i	n Exi	sting	Surve	eys	·			_
Roosevel	t Neighborho Buildings S	od				determined e	ligible?	_X_ yes	s n	-
_{date} Septemb	er 1982				fed	deral sta	ate	county	X loca	ai
depository for su	rvey records	State H	istoric	Preservati	ion Offic	ce				
	hoenix					state	Ariz	ona		_
,,	-							uation	sheet.	<u> </u>

Condition X excellent X good TIG ruins X fair	Check one X unaltered X altered	Check oneX_ original site moved date
--	---------------------------------	--------------------------------------

Describe the present and original (if known) physical appearance

Summary/Context

The Chelsea Place Historic District is a residential area located in central Phoenix and encompasses the Chelsea Place addition to the original Phoenix townsite; that is, West Lynwood and West Willetta Streets bounded on the east and west by Central and Third Avenues. The district includes 61 buildings and their associated outbuildings. Visible from within the district are the historic sixteen-story Hotel Westward Ho (listed on the National Register) and the modern commercial skyscrapers of adjacent downtown Phoenix.

Description

The Chelsea Place Historic District developed between 1912 and 1930, with some infill as late as 1945. As a result, the primary architectural style in the district is the Bungalow (80 percent), which was the most popular style in Phoenix during the period. A wide variety of interpretations on the bungalow are present, including Japo-Swiss (CSP-13), Craftsman (CSP-18 and CSP-46), and period treatments (CSP-62 and CSP-76). Other styles present in the district include French Provincial Revival (CSP-66), Mission Revival (CSP-75), the Cotswold Cottage type (CSP-29), and Southwestern vernacular (CSP-10, CSP-19, and CSP-26). The juxtaposition of one-story and one-and-one half story houses enhances the visual diversity of the architectural styles.

The Chelsea Place Historic District has changed little since the period of significance (1912-1935). Houses in the residential district are generally sited on 50-foot-wide lots, although some lots are as large as 75 feet wide. Tree lawns, which give the illusion of a setback deeper than the actual twenty feet, are landscaped with rows of California fan palm trees, providing a graceful ambiance.

The condition of the historic buildings in the district is generally good: more than 70 percent are in good to excellent condition, and only 5 percent are in poor to deteriorating condition. Almost all of the buildings' exteriors remain intact; none have irreparably lost their architectural integrity. Only three intrusions (CSP-16, CSP-17, and CSP-54) are present in the district. Because these intrusions are dispersed and, in general, are compatible in terms of scale and materials, their visual impact on the district is minimal.

The variety of Bungalow interpretations sprinkled with Period Revival houses and the palm tree-lined streets combine to create a distinctive sense of time and place.

Delineation of District Boundaries

The boundaries of the Chelsea Place Historic District were drawn to encompass the subdivision as it was originally platted. To the south of the district is the Moreland

Tree lawns consist of the landscaped right-of-way between the street and the sidewalk.

UMB NO. 1024-0018 EXP. 10/31/84

United States Department of the Interior **National Park Service**

National Register of Historic Places **Inventory—Nomination Form**

7

Continuation sheet

2

Item number

Page

Corridor, a vacant strip created for the planned Papago Freeway. West of Third Avenue lies the proposed Kenilworth Historic District, which is visually separated from the Chelsea Place Historic District by intrusions and has a separate developmental history.

8. Significance

Period prehistoric 1400–1499 1500–1599 1600–1699 1700–1799 1800–1899 X 1900–	Areas of Significance—C archeology-prehistoric agricultureX architecture art commerce communications	community plann conservation economics education engineering	ing landscape arc law literature military music ement philosophy politics/gover	hitecture religion science sculpture social/ humanitarian theater nment transportation other (specify) cial development patterns
Specific dates	1912-1935	Builder/Architect	Various and asso	ciation with significant
			individu	la I S

Statement of Significance (in one paragraph)

Summary

The Chelsea Place Historic District is significant for its status as an early example of a developer's subdivision, for its assemblage of Bungalow designs, and for its association with a number of significant persons in the history of Phoenix.

Developmental History

Chelsea Place, annexed to the City of Phoenix in 1913, was originally known as Latham Place, which also encompassed the areas known as McDowell Place and the Blount Addition. The Latham Place plat was filed on July 23, 1907, and each of the eight lots spanning the 157-foot-wide area between Central and Third Avenues was sold within two days, presumably to speculators, since no buildings were erected.

In March 1912, the undeveloped 25-acre tract (excluding McDowell Place and the Blount Addition) was purchased by Greene & Griffin Real Estate and Investment Company, financial agents for Home Builders, one of Phoenix' principal development companies at the turn of the century. A resurveyed and resubdivided plat containing 92 lots was filed in April 1912, and improvements to the property were begun. Streets and sidewalks were paved, electric and telephone lines were installed, and water, sewer, and gas lines were laid.

Chelsea Place was promoted as a fashionable, exclusive residential addition, with a building restriction of \$2,500. To enhance the aura of exclusiveness, elaborate entrances to Lynwood and Willetta were patterned after that of the exclusive Lafayette Square in Los Angeles. In December 1912, the <u>Arizona Republic</u> described the entrance as:

By far the most expensive and artistic arrangement for a street entrance that has ever been attempted in Phoenix. . . Its introduction here will help to beautify the already popular DeLuxe addition. . . The original curbing has been torn out and a wider and more graceful curb installed in its stead. This will be followed by the artistic railing with posts at each end extending into the addition. Each will have the ornamental electric light standards and will illuminate the entrance and make a most pleasing effect at night time.

The entrance (which no longer exists) was of cast concrete, made to simulate dressed sandstone, in a classical design.

9. Major Bibliographical References

See continuation sheet.

10.	Geograph	ical Data			
Acreage Quadrang	of nominated property gle name Phoenix (<u>luaa</u>			uadrangle scale 1:24000 tem No.10, Page 2.
A Zone		lorthing	BZo		Northing
C E G			D		
is as cludes	shown by the bold	l line on the att wal properties as	ached map a defined by	it a scale o their tax	nelsea Place Historic Distriof I inch =150 feet and in- assessor numbers and legal be continuation sheet.)
List all	states and counties	for properties overla	apping state o	or county bour	ndaries
state	N/A	code	county	N/A	code
state	N/A	code	county	N/A	code
organizat	1221 Nov+h	Doyle & Associat	es	date	March 1983 (602) 264-3082
city or to	wn Phoenix			state	Arizona
12.	State Hist	oric Prese	ervatio	n Office	er Certification
The evalu	uated significance of thi		tate is:		
665), I he		erty for inclusion in th	e National Regi	ster and certify	ation Act of 1966 (Public Law 89– that it has been evaluated
State His	toric Preservation Offic		rva () Schol	ber
title d	tate Histor	ii (reser	vatini	Officer	date Septenber 20, (E)
	PS use only ereby certify that this process.	operty is included in th	e National Regi	ster Disting	date
Keepe	er of the National Regis	ter .	0		
Attest					date
Chief	of Registration	and the second second second			

UMB NU. 1024-0018 EXP. 10/31/84

Ad States Department of the Interior and Park Service

Ational Register of Historic Places eventory—Nomination Form

received date antered

Continuation sheet

•

Item number

8

Page

1

To foster interest in the addition, a contest was held to name the addition and one of its streets. Prizes of \$10 each were awarded to Mrs. Francis Cosley for the name of the addition and to Mrs. Ida Hutchinson for the street name Lynwood.

Chelsea Place is one of the most intact, early examples of a developer's subdivision in the City of Phoenix. Traditionally, Phoenix developers had sold only undeveloped lots, and it was the responsibility of the buyer to arrange for the design and construction of a house. Furthermore, although lots could be purchased on the installment plan, the owner could not erect a house until the loan was paid in full. Greene & Griffin revolutionized that method of developing. In addition to selling land, Home Builders, a subsidiary of Greene & Griffin, custom-designed and constructed houses, if the buyers so desired. (Alternatively, a buyer could elect to have a house designed and constructed by someone other than Home Builders.) Home Builders, which was incorporated in 1910 as a branch of Phoenix Building & Investment Company, sold the houses with the land on a buying plan with a low down payment and monthly installments, thus making home ownership within the reach of those with less affluent incomes.

<u>Architecture</u>

The majority of houses constructed in Chelsea Place were Bungalows. Indeed, the Chelsea Place Historic District encompasses one of the finest and most intact assemblages of Bungalows in Phoenix. These Bungalows range from finely detailed Craftsman Bungalows to modest interpretations of the California Bungalow.

The California Bungalow, popularized by Greene and Greene of Pasadena, California, was the most prevalent style for residential architecture in Phoenix from about 1912 until 1930. Bungalows were touted as "simple but artistic" homes for people of modest means. A suburban house type, the Bungalow was valued for its practicality. It was generally one-story in elevation (although some were one-and-one-half-story) and featured an open floor plan, which made the relatively small houses seem more spacious. Porches, both screened and unscreened, became an extension of the living space. The popularity of porches was influenced both by the Fresh Air Movement, a development of a concern for health and physical fitness, and Phoenix' arid climate. In the sweltering desert summers, most people slept on porches to take advantage of any cool breeze. Many locally good examples of California Bungalows are present in the Chelsea Place Historic District, most notably the Lewis W. Sadler House (CSP-7), the F.J. Paine House (CSP-31), the James Aldrich House (CSP-33), the Frank M. Mosshammer House (CSP-43), and the Lloyd B. Christy House (CSP-53).

The Craftsman Bungalow had its origins in the Arts and Crafts Movement. Popularized by Gustav Stickley's <u>Craftsman</u> magazine and the Chicago Arts and Crafts Society, the movement argued for simplicity and respect for materials. Craftsman Bungalows are characterized by the naturalistic use of local materials, such as brick and cobblestones, to create a building in harmony with the environment. Craftsman interiors emphasized the use of built-in cabinetry and decorative glass. Two outstanding examples of Craftsman architecture (CSP-18 and CSP-46) are present in the Chelsea Place Historic District.

UMB NU. 1024-0018 EXP. 10/31/84

United States Department of the InteriorNational Park Service

National Register of Historic Places Inventory—Nomination Form

regioned regioned data entered

2

Continuation sheet 4

Page

8

Additionally, the Chelsea Place Historic District possesses some interesting variations on the bungalow design. The Japo-Swiss Bungalow, exemplified by the Martin V. Warren House (CSP-13), is a variation on the Swiss chalet, with an Oriental feeling often added by slightly upturned eaves. Other variations include a Bungalow duplex with Neoclassical Revival details (CSP-62) and an "Egyptian Bungalow" (CSP-76) with battered elephantine columns topped with abstracted lotus blossom capitals.

Item number

Association with Significant Persons

A number of prominent Phoenicians during the 1920-1940 period made Chelsea Place their home. The most noteworthy among these business and professional people and community leaders were David F. Johnson, Barnett E. Marks, Lloyd B. Christy, H.W. Asbury, and George Elbert Burr.

David Frederick Johnson (CSP-52) was the first Treasurer of the State of Arizona. He served as treasurer from 1912-1914 and again from 1917-1918. From 1919 until 1924, Johnson was on the Arizona Corporation Commission, serving as chairman for part of that time.

Another prominent public servant was Barnett Ellis Marks (CSP-75). During his distinguished career as an attorney, he served as Deputy County Attorney for Maricopa County and as Assistant U.S. Attorney for the District of Arizona.

Lloyd B. Christy (CSP-53) served as Mayor of Phoenix from 1909 until 1916. During his administration, a new charter system of government was adopted, and the old city council system was abandoned (that charter system has since been replaced). Christy was also a prominent banker and was one of the founders of the Phoenix Young Men's Christian Association and the Good Samaritan Hospital, of which he served as a director until 1944.

H.W. Asbury (CSP-22) made an important contribution to Phoenix when he purchased the Peoples Ice and Fuel Company, which he renamed the Crystal Ice and Cold Storage Company. The creation of ice and cold storage companies was important in making settlement in the desert feasible. Under Asbury's leadership, the firm became the largest ice and cold storage company in the state.

In addition to these locally significant figures, a person of national significance resided in Chelsea Place: George Elbert Burr (CSP-14). Burr was an internationally prominent artist, best known for his etchings. During his lifetime, he produced twenty-five thousand etchings, pulled off his own presses. The subjects of his major works were the Rocky Mountains and the Southwest. In 1932, he was described as "probably more numerously represented in the museums of the world than any other living artist of the graphic medium." Burr lived in Chelsea Place from 1925 until his death

Seeber, Louise Combes. <u>George Elbert Burr 1859-1939</u>. Flagstaff, Arizona: Northland Press, 1971.

UNID NU. 1U24-UU18 EXP. 10/31/84

United States Department of the Interior **National Park Service**

National Register of Historic Places Inventory—Nomination Form

Continuation sheet

5

Item number

8

Page

3

During that period, collections of his works were exhibited in the Bibliotheque Nationale (Paris), the National Museum, and the Smithsonian Institution. Important collections of his etchings appear in the Metropolitan Museum of Art, the Library of Congress, the Boston Museum of Fine Arts, the Victoria and Albert Museum, and the British Museum, among others. In 1925, Burr helped found the Phoenix Fine Arts Association, the antecedent of the Phoenix Art Museum.

The importance of these historic figures combined with the assemblage of Bungalows and the addition's development patterns make the Chelsea Place Historic District an outstanding example of an affluent neighborhood in early twentieth century Phoenix.

UMB NU. 1024-0018 EXP. 10/31/84

United States Department of the Interior National Park Service

National Register of Historic Places Inventory—Nomination Form

data enjered

Continuation sheet

6

Item number

10

Page

1

Verbal Boundary Description and Justification continued

The boundaries are drawn at the inside curb lines of the streets at the edges of the district.

United States Department of the InteriorNational Park Service

National Register of Historic Places Inventory—Nomination Form

For NPS use only received date entered

Continuation sheet


Item number 10

Page 2

All UTM's are keyed to accompanying USGS Quad Map.

Chelsed Place Historic District

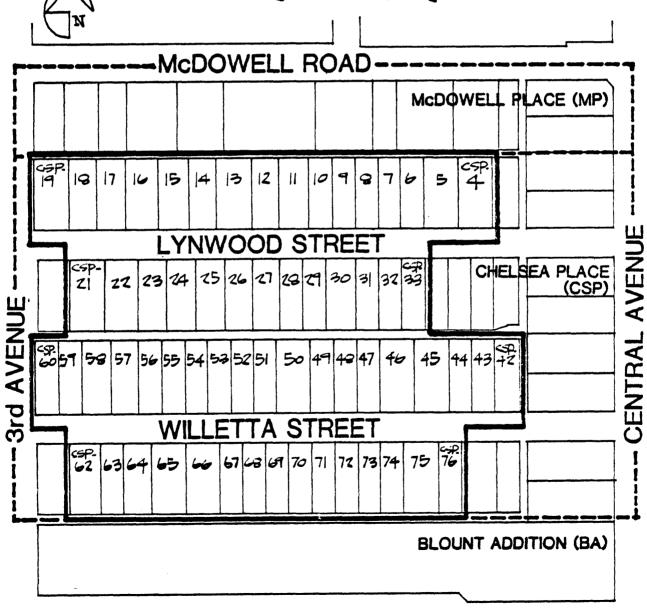
- A. Z-12; E-399875; N-3703190
- B. Z-12; E-400260; N-3703190
- C. Z-12; E-400260; N-3702975
- D. Z-12; E-399900; N-3702975



Chelsea Place Historic District

Chelsea Place

** HISTORIC * DISTRICT **



GERALD A. Doyle & ASSOCIATES ** HISTORICAL ARCHITECTS

Chelsea Place Historic District

Period of Significance: 1912-1935

Verbal Boundary Description:

The Chelsea Place Historic District roughly includes West Lynwood Street and West Willetta Street between Central and Third Avenues.

Physical Description:

The Chelsea Place Historic District includes 61 buildings and their associated outbuildings and encompasses the Chelsea Place addition to the original Phoenix townsite. The primary architectural style in the district is the Bungalow. Other styles present in the district include French Provencial Revival (CSP-66), Mission Revival (CSP-75), the Period Cottage Revival Cotswold Cottage type of (CSP-29), and Southwestern vernacular expressions (CSP-10, CSP-19, and CSP-26). three intrusions are present. Approximately 80 percent of the historic buildings in the district are stuccoed, with the remainder having exposed brick, either painted or natural. The condition of the historic buildings is generally good: more than 70 percent are in good to excellent condition, and only 5 percent are in poor to deteriorating None have irreparably lost their architectural integrity. During its period of significance, Chelsea Place was primarily a singlefamily residential neighborhood, with some multifamily residences. This residential character remains today, but many houses have been converted into multifamily dwellings. The residential character, the variety of Bungalow interpretations sprinkled with Period Revival houses, and the California Fan Palm trees that line the streets combine to create a distinctive sense of time and place.

Statement of Significance/History:

The Chelsea Place Historic District is significant for its status as an early example of a developer's subdivision, for its assemblage of Bungalow designs, and for its association with a number of significant persons in the history of Phoenix.

Chelsea Place, developed by Greene & Griffin, fiscal agents for Home Builders, is an example of a change in the process by which subdivisions were developed in the early twentieth century. Traditionally, Phoenix developers sold only undeveloped lots, and it was the responsibility of the buyer to arrange for the design and construction of a house.

Furthermore, a house could not be erected until the lot was paid for in full. In contrast, Home Builders custom-designed and constructed houses, which were sold with the land on an installment plan. Although Chelsea Place was not the first addition to be developed in this manner it is a good example of this innovation.

The Chelsea Place Historic District encompasses one of the finest and most intact assemblages of Bungalows in Phoenix. These Bungalows range from finely detailed Craftsman Bungalows to modest interpretations of the California Bungalow. Additionally, the district possesses some interesting variations on the Bungalow design, including a Japo-Swiss Bunaglow (CSP-13), a Bungalow duplex with Neoclassical Revival details (CSP-62), or an "Egyptian Bungalow" (CSP-76) with battered elephantine columns topped with abstract lotus blossom capitals.

Within these houses lived a number of prominent Phoenicans during the 1920-1940 period. Most noteworthy among these were David F. Johnson (CSP-52), the first Treasurer of the State of Arizona; Barnett Ellis Marks (CSP-75), who served as Deputy County Attorney for Maricopa County and as Assistant U.S. Attorney for the District of Arizona; and Lloyd B. Christy (CSP-53), Mayor of Phoenix from 1909 until 1916. Arthur C. Luhrs (CSP-58), who was responsible, with George Luhrs, for the development of the Luhrs Building and the Luhrs Tower in downtown Phoenix, and H.W. Asbury (CSP-22), president of Crystal Ice and Cold Storage Company, were also prominent residents. In addition to these locally significant residents, George Elbert Burr (CSP-14), an internationally known artist, resided in Chelsea Place during the period of his greatest worldwide recognition.

The importance of these historic figures combined with the assemblage of Bungalows and the addition's development patterns make the Chelsea Place Historic District an outstanding example of an affluent neighborhood in early twentieth century Phoenix.

Note:

The Keeper of the National Register determined that these properties are eligible for inclusion on the National Register as part of the Chelsea Place Historic District on October 28, 1981.

			
HISTORIC PROPERTY NAME		COUNTY	INVENTORY NO.
George C. Barnum House		Maricopa	CSP-4 (C)
COMMON PROPERTY NAME		QUAD/COUNTY MAP	
		Phoenix Quad	
PROPERTY LOCATION-STREET & NO.		A= =	
24 West Lynwood			
Phoenix 111-	SOR'S PARCEL NO. 33-49	N EE	
OWNER OF PROPERTY Woodrow V.	PHONE	7	
& Victoria R. Johnson	264-6141	Tax 1	
STREET & NO./P.O. BOX			
4001 N. Central Avenue			
CITY, TOWN STATE	ZIP		3
Phoenix Arizona	85012	A STATE OF THE STA	
FORM PREPARED BY	DATE 1000		
Gerald A. Doyle & Associates			
STREET & NO./P.O. BOX	PHONE		
4331 North 12th Street	264-3082		
CITY,TOWN STATE Phoenix Arizona	ZIP 85014		
PHOTO BY			
Jeffrey Acker	DATE July 1982		
VIEW Toward NE		116	
HISTORIC USE			
Single family residence			
PRESENT USE Unoccupied	ACREAGE		
single family residence	Less/Acre		
ARCHITECT/BUILDER			
		4 -	
CONSTRUCTION/MODIFICATION DATE			
Const. ca. 1913; modified 194	5, 1948, 1953		_A
DUVCTON DECOMPTION			

PHYSICAL DESCRIPTION

The stuccoed brick bungalow at 24 West Lynwood is essentially rectangular in plan, with room additions at the sides and rear of the house. The multi-gabled, wood-shingled roof is very interesting in its composition of intersecting planes and offset gables. The entrance is offset to the east and sheltered by a gabled porch, which is supported by stuccoed brick pillars. Many window openings have been modified to create modern "picture windows." Although the structure appears sound, the exterior elements have been vandalized and are deteriorated. The house is presently boarded up.

The George C. Barnum House was constructed ca. 1913 and, thus, is one of the oldest houses in Chelsea Place. George C. Barnum, for whom the house is named, moved in ca. 1920. He was Manager of Phoenix Tent and Awning Company. The house contributes to the historic district.

SOURCES OF ABOVE INFORMATION/BIBLIOGRAPHY

City of Phoenix Building Permit Records.
Maricopa County Assessor's Records.
Maricopa County Recorder's Records.
Phoenix City Directories.
Sanborn Insurance Maps.

GEOGRAPHICAL DATA/LEGAL DESCRIPTION/VERBAL BOUNDARY DESCRIPTION

LOT 4 & E2 LOT 5, CHELSEA PLACE.

GENERAL COMMENTS/FUTURE PLANS FOR PROPERTY

HISTORIC PROPERTY NAME		COUNTY	INVENTORY NO
Harold C. Bennett House		Maricopa	CSP-5 (C)
COMMON PROPERTY NAME		QUAD/COUNTY MAP	
D00D5D7V 000710V 07077		Phoenix Quad	
PROPERTY LOCATION-STREET	S NO.		
30 West Lynwood	ACCECCABLE BARCEL NO		
CITY,TOWN/VICINITY OF Phoenix	ASSESSOR'S PARCEL NO. 111-33-50		1 ·
OWNER OF PROPERTY	PHONE		<u></u>
Lawrence Freedlund	258-9920		26
STREET & NO./P.O. BOX 30 West Lynwood			
CITY, TOWN STATE	ZIP		
Phoenix Arizona	a 85003		
FORM PREPARED BY	DATE		
Gerald A. Doyle & Assoc			
STREET & NO./P.O. BOX	PHONE		
4331 North 12th Street	264-3082		
CITY, TOWN STATE	ZIP		
Phoenix Arizona	a 85014		
РНОТО ВУ	DATE		
Jeffrey Acker	July 1982		
VIEW		1 2 3	
Toward NW			
HISTORIC USE			**************************************
Single family residence	LACREAGE		
PRESENT USE Single family residence	Less/Acre		
ARCHITECT/BUILDER	1 2033/11016		
ARCHITECT/ BUT LUER			
CONSTRUCTION/MODIFICATION Constructed ca. 1914	DATES		

PHYSICAL DESCRIPTION

The Harold C. Bennett House has an H-shaped floor plan with several intersecting gable roofs. The decorative gables with slat ventilators have knee-brace brackets supporting the deep overhangs. The symmetrical facade is somewhat unusual for a bungalow, having an unroofed, low-walled terrace between two wings. The front door at the terrace is flanked by paired, eight-light casement sashes. At the front of each wing are three double-hung, three-over-one windows. The house appears to have sustained few alterations but is somewhat deteriorated, especially the asphalt shingles. The Harold C. Bennett House retains most of its original form and contributes to the character of the neighborhood.

The Harold C. Bennett House, constructed ca. 1914, contributes to the historic district by virtue of its age, style, and integrity. Harold (Hal) C. Bennett was a member of an Arizona pioneer family, which came to Phoenix in 1891. He operated the Bennett Lumber Company until 1919, when he moved to Los Angeles. Bennett was the son of Walter Bennett, a noted attorney and former Phoenix Mayor.

Between ca. 1919 and ca. 1927, the house was the residence of Warren McArthur, Jr. McArthur was co-owner of McArthur Brothers Mercantile Company (the city's first Dodge dealership), was associated with his brother in building the Arizona Biltmore, and was a founder of the Arizona Museum.

SOURCES OF ABOVE INFORMATION/BIBLIOGRAPHY

Arizona Republican, January 19, 1960, 16:4.

Maricopa County Assessor's Records.

Maricopa County Recorder's Records.

Phoenix City Directories.

Sanborn Insurance Maps.

Sloan, R.E. History of Arizona, Vol. IV. Phoenix: Record Publishing Company, 1930.

GEOGRAPHICAL DATA/LEGAL DESCRIPTION/VERBAL BOUNDARY DESCRIPTION

W 2 LOT 5 & ALL LOT 6, CHELSEA PLACE.

GENERAL COMMENTS/FUTURE PLANS FOR PROPERTY

The second secon				
HISTORIC PROPE	RTY NAME			COUNTY
COMMON PROPERT	Y NAME		· · · · · · · · · · · · · · · · · · ·	QUAD/COUNTY MAP Phoenix Quad
PROPERTY LOCAT 34 West Lynwoo CITY, TOWN/VICI Phoenix	d	ASSES	SOR'S PARCEL	
OWNER OF PROPE		1.	PHONE	
STREET & NO./P 34 West Lynwoo	.O. BOX		253-3092	4
CITY, TOWN Phoenix	STATE Arizon	a	Z1P 85003	
FORM PREPARED Gerald A. Doyl		ates	DATE August 198	32
STREET & NO./P	.O. BOX		PHONE	
4331 N. 12th S	treet		264-3082	
CITY, TOWN Phoenix	STATE Arizon	.8	ZIP 85014	
PHOTO BY Jeffrey Acker			DATE July 1982	
VIEW Toward NW				
HISTORIC USE Single family	residence			
PRESENT USE Doctor's offic	e		ACREAGE Less/acre	
ARCHITECT/BUILD Home Builders				
CONSTRUCTION/M	DIFICATION	DATE	Constructed	



INVENTORY NO.

CSP-6 (C)

PHYSICAL DESCRIPTION

ca. 1912; modified 1946 and 1948

The front facade and landscape of the house at 34 West Lynwood appears to be unaltered. Building permit records indicate that the original duplex was internally modified to accommodate a doctor's office, a frame bedroom was added at the rear, and the garage was converted into an apartment. The rectangular plan of this stuccoed brick bungalow is sheltered by an asphalt-shingled gable roof, intersected by another gable roof at the front porch. The wide gables are stuccoed and have small lattice ventilators. The porch is supported by two simple, square columns. A third column, east of the porch, holds up an open timber pergola. A belt course at window sill height surrounds the house. Opening on the front porch are two sets of French doors, a single front door and a small one-over-one, double-hung window. The driveway of this house is shared with the neighbor to the west, dividing in the backyard at each garage. The house is in excellent condition and is very well maintained. It is a creditable home to the neighborhood.

STATEMENT OF SIGNIFICANCE/HIST	ORY							
built in Chelsea Place. Althopersonages, the house is noted	The house at 34 West Lynwood, constructed ca. 1912, was one of the first five houses built in Chelsea Place. Although it is not associated with any important historic personages, the house is noteworthy as an early bungalow built to encourage the sale of homes in Chelsea Place. It is a contributing element of the historic district.							
				·				
			·					
	•			. •				
SOURCES OF ABOVE INFORMATION/B								
City of Phoenix Building Perm Maricopa County Assessor's Re- Maricopa County Recorder's Re- Phoenix City Directories. Sanborn Insurance Maps.	cords.							
GEOGRAPHICAL DATA/LEGAL DESCRI	PTION/VERBAL BOUN	DARY DESCRIPTIO	N					
LOT 7, CHELSEA PLACE.								
GENERAL COMMENTS/FUTURE PLANS I	FOR PROPERTY							
This property is in an area of ment Block Grant funds for re	designated by the ehabilitation.	e City of Phoen	ix for Communi	ty Develop-				

HISTORIC PROPERTY NAME		COUNTY	INVENTORY NO.
Lewis W. Sadler House		Maricopa	CSP-7 (C)
COMMON PROPERTY NAME		QUAD/COUNTY MAP	
		Phoenix Ouad	
PROPERTY LOCATION-STREET	ε NO.	min. M	
38 West Lynwood			
CITY, TOWN/VICINITY OF	ASSESSOR'S PARCEL NO.		
Phoenix	111-33-52		
OWNER OF PROPERTY	PHONE	~ **	
Christine Campbell	1		
STREET & NO. /P.O. BOX			
38 West Lynwood			
CITY, TOWN STATE	ZIP		
Phoemix Arizon	a 85003	7	
FORM PREPARED BY	DATE		
Gerald A. Dovle & Assoc			
Gerald A. Doyle & Assoc STREET & NO./P.O. BOX	PHONE		
4331 N. 12th Street	264-3082		
CITY. TOWN STATE	تستيب الاستفاد المقابل المقابل في في المستحدث المستحدث المستحد المستحدث الم	* /	
Phoenix Arizon		<i>'</i> 4	
PHOTO BY	DATE		
Jeffrey Acker	July 1982		
VIEW			
Toward NE		4	
HISTORIC USE			
HISTORIC USE Single family residence			
PRESENT USE	ACREAGE		
PRESENT USE Single family residence	Less/acre		
ARCHITECT/BUILDER		,	
CONSTRUCTION/MODIFICATION	N DATES		建筑 株 建
Constructed ca. 1920		The second secon	

PHYSICAL DESCRIPTION

The Lewis W. Sadler House is an outstanding example of design in the Bungalow style. The irregular plan of this stuccoed brick, one-story house is emphasized by the several intersecting and overlapping gables. The front facade consists of three overlapping (offset) gables, which relate in plan to the porch, bedroom, and living room. The stuccoed gables have matching louvered ventilators, projecting purlins, and barge boards with decoratively cut tails. Two simple, square columns support the porch. The two tall chimneys repeat the form of the porch columns. One-over-one, double-hung windows, singly or in pairs, fill the rectangular masonry openings with projecting sills. The house is surrounded by a belt course at floor level. The house appears virtually unaltered; even the rear sleeping room has not been enclosed. The only modifications are the asphalt shingles and monochrome paint scheme. Its backyard garage is reached by a concrete split track driveway that is shared with the house to the east. The house is in excellent condition, and its tasteful land-scaping is well tended.

The Lewis A. Sadler House is noteworthy for its association with Lewis Sadler and for its architectural integrity. The bungalow was constructed ca. 1920 for Lewis W. Sadler, a prominent figure, with Carl Anderson, in the establishment of insurance companies in Arizona. The bungalow possesses one of the few sleeping porches in Phoenix that remains intact. As a result, the bungalow is an important contributor to the historic district.


SOURCES OF ABOVE INFORMATION/BIBLIOGRAPHY

Daws, A. George. What Made Arizona Men. Daws Publishing Company 1919.
Maricopa County Assessor's Records.
Maricopa County Recorder's Records.
Phoenix City Directories.
Sanborn Insurance Maps.

GEOGRAPHICAL DATA/LEGAL DESCRIPTION/VERBAL BOUNDARY DESCRIPTION LOT 8, CHELSEA PLACE.

GENERAL COMMENTS/FUTURE PLANS FOR PROPERTY

HISTORIC PROPERTY NAME			COUNTY
Reverend George Varney House			Maricopa
COMMON PROPERTY NAME			QUAD/COUNTY MAI
			Phoenix Quad
PROPERTY LOCATION-STREET	Γε NO.		4 4
42 West Lynwood		· · · · · · · · · · · · · · · · · · ·	200
CITY, TOWN/VICINITY OF Phoenix	ASSESSOR 111-33	'S PARCEL NO 3-53	
OWNER OF PROPERTY	PH	ONE	
Crissie T. Clawson			
STREET & NO./P.O. BOX 42 West Lynwood			
CITY, TOWN STATE		ZIP	
Phoenix Arizor	na	85003	
FORM PREPARED BY		DATE	\ \ \ \ \ \ \ \ \ \ \ \ \ \ \ \ \ \ \
Gerald A. Doyle & Assoc	ciates	August 1982	
STREET & NO./P.O. BOX		ONE	
4331 N. 12th Street		4-3082	
CITY, TOWN STATE		ZIP	
Phoenix Arizor	1a	85014	
PHOTO BY Jeffrey Acker		DATE July 1982	
VIEW Toward NW			
HISTORIC USE			
Single family residence		ACREAGE	-
I KESENI OSE			
Single family residence		Less/acre	- \
ARCHITECT/BUILDER			,
CONSTRUCTION/MODIFICATIO	N DATES		7
Constructed ca. 1915			



INVENTORY NO. CSP-8(C)

PHYSICAL DESCRIPTION

The Reverend George Varney House is very typical of the Bungalow Style as found throughout the Roosevelt Neighborhood. The rectangular, stuccoed brick house has a single, broad, asphalt-shingled, gable roof, whose ridge is parallel to the street. There is a ventilated shed dormer centered on the front slope and an offset gable on the west side. The barge boards have decorative jigsaw-cut tails. The slope of the broad roof covers a full width porch supported by four square columns with decorative capitals. A similar decorative element is seen above the masonry openings: raised lintels turn down about 16 inches along the jambs. The windows have one-over-one, double-hung sashes, and each window has a projecting sill. A belt course surrounds the house at the floor level. A garage of galvanized sheet metal stands in the backyard. Room additions at the rear of the building appear compatible with the original house. The house is in good structural condition but the finishes are only in fair shape. The front facade seems to be unaltered, except for the asphalt shingles and monochromatic paint scheme. With little effort the facade could be returned to its original state. The house, nonetheless, contributes to the character of the streetscape.

The Reverend George Varney House, constructed ca. 1915, represents a bungalow design that is very typical of the neighborhood. Although the house is not significant, it contributes to the historic district by virtue of its age, style, and architectural integrity. The Reverend George Varney, the first resident of the house, was pastor of the First Baptist Church.

SOURCES OF ABOVE INFORMATION/BIBLIOGRAPHY


Maricopa County Assessor's Records. Maricopa County Recorder's Records. Phoenix City Directories. Sanborn Insurance Maps.

GEOGRAPHICAL DATA/LEGAL DESCRIPTION/VERBAL BOUNDARY DESCRIPTION

LOT 9, CHELSEA PLACE.

GENERAL COMMENTS/FUTURE PLANS FOR PROPERTY

						_
HISTORIC PROPE					COUNTY	
	Earle E. Nash House			Maricopa		
COMMON PROPERTY NAME			QUAD/COUNTY M			
					Phoenix Quad	
PROPERTY LOCAT		ε NO.		•		3
50 West Lynwoo					4	
CITY,TOWN/VICI Phoenix	NITY OF			'S PARCEL NO 3-54		1
OWNER OF PROPE			PH	ONE		7
Leona F. Nogan	l					
STREET & NO./P 50 West Lynwoo						
CITY, TOWN	STATE			ZIP		
Phoenix	Arizon	18		85003		K
FORM PREPARED I	3Y			DATE]]	
Gerald A. Doyl		ates		August 1982		
STREET & NO./P				ONE		:
4331 N. 12th S			20	54-3082	<u> </u>	
CITY, TOWN Phoenix	STATE Arizon	_		Z1P 85014		
	AFIZOR	14			41 1	
PHOTO BY Jeffrey Acker			DATE July 1982			
VIEW Toward NW						
HISTORIC USE Single family	residence					
PRESENT USE Single family	residence			ACREAGE Less/acre		
ARCHITECT/BUILD Home Builders,						
CONSTRUCTION/MO	DIFICATION	DATE	S		1	
Constructed ca	. 1913; mo	dified	1 19	944	11	4



INVENTORY NO.

CSP-9 (C)

PHYSICAL DESCRIPTION

The Earle Nash House, at 50 West Lynwood, has an original floor plan identical to (although reversed) the house at 34 West Lynwood. It is unusual to find repeated floor plans in the subdivision as in the case of the Nash and Shedd Houses. Both houses have been modified differently, but the massing remains about the same. houses differ in details and finishes. The Nash House is generally cruciform in plan and has a main gabled roof covered with wood shingles, with smaller offset gables at the sides and a broad intersecting gable at the front porch. The gables are stuccoed and have lattice ventilators. In the recessed corner adjacent to the front porch and west wing is an open timber pergola upheld by two columns and a pilaster that match the two square stuccoed columns supporting the porch. The exterior walls are divided by a belt course at window sill height. Above the belt course, the bricks are painted; below they are stuccoed. Masonry openings are spanned by slightly projecting brick arches, segmental at the bottom and flat at the top. The windows are one-over-one, double-hung. The pergola shades a sidewalk connecting the porch's side steps to the split track concrete driveway. A garage stands in the backyard. The house's structure and finishes appear to be in good condition. The landscape could be better maintained. The bungalow has retained its architectural style and integrity and, thus, contributes to the neighborhood's historical character.

STATEMENT OF SIGNIFICANCE/HISTORY				
Although the Earle E. Nash House is not significant, it contributes to the historic district by virtue of its age, style, and architectural integrity. The house was one of the earliest buildings constructed in Chelsea Place (ca. 1913). Earle E. Nash, the first resident, was in the wholesale produce business.				
SOURCES OF ABOVE INFORMATION/BIBLIOGRAPHY				
Arizona Republican, August 29, 1920, 12:1. City of Phoenix Building Permit Records. Maricopa County Assessor's Records. Maricopa County Recorder's Records. Phoenix City Directories. Sanborn Insurance Maps.				
GEOGRAPHICAL DATA/LEGAL DESCRIPTION/VERBAL BOUNDARY DESCRIPTION				
LOT 10, CHELSEA PLACE.				
GENERAL COMMENTS/FUTURE PLANS FOR PROPERTY				
This property is in an area designated by the City of Phoenix for Community Develop- ment Block Grant funds for rehabilitation.				

HISTORIC PROPERTY NAME		COUNTY	INVENTORY NO.
Albert C. Horton, Jr. H	nuse	Maricopa	CSP-10 (S)
COMMON PROPERTY NAME		QUAD/COUNTY MAP	1 451 10 12/
GOTTON THOTENTY WATER		Phoenix Quad	
PROPERTY LOCATION-STREET	E NO		NT P
52 West Lynwood	*		25 A
CITY, TOWN/VICINITY OF	ASSESSOR'S PARCEL NO		
Phoenix	111-33-55		
OWNER OF PROPERTY	PHONE .	}	
Mary C. Dutton	256-6759	A	
STREET & NO./P.O. BOX			
52 West Lynwood		V.	
CITY, TOWN STATE	ZIP	1	
Phoenix Arizona	a 85003	(land)	
FORM PREPARED BY	DATE		
Gerald A. Doyle & Assoc			
STREET & NO./P.O. BOX 4331 North 12th Street	PHONE		
	264-3082		
CITY, TOWN STATE Phoenix Arizona	Z 1 P 85014		
711.12011	85014		
РНОТО ВУ	DATE		
Jeffrey Acker	July 1982		
VIEW			
Toward, NE		H	
HISTORIC USE		PR A	
Single family residence	1.005105		
PRESENT USE Single family residence	ACREAGE		1 整
	Less/Acre		
ARCHITECT/BUILDER			
Dwight B. Heard Investme			11 1
CONSTRUCTION/MODIFICATION			
Constructed 1923; modif	1ed 1930		338.01 3
DUVOLON			

PHYSICAL DESCRIPTION

The Albert C. Horton, Jr. House is an excellent example of the Southwest vernacular design. The house is rectangular in plan and symmetrical in elevation. The central front door is flanked by matching windows. Each of these wide windows consists of three sections: two narrow casement sashes flanking a central double-hung window. The sashes each have nine lights arranged so that the very large center light is bordered by the remaining eight lights. Separate porches with decorated parapets shade the two front windows. A roof spanning between the porches has been added to protect the front door from the weather. Square masonry columns support the porch roofs. The use of corbelled parapets, inset panels, and occasional colored tiles to delineate the silhouette of the major architectural elements is essential to the Southwest vernacular type, which leans more toward the angular Art Deco than the curvilinear Mission Revival. The Horton House is an unaltered example of the best quality Southwest vernacular house and is a locally significant building for that reason.

The Albert C. Horton, Jr. House is significant as one of the outstanding examples of Southwestern vernacular architecture in the neighborhood. Southwestern vernacular architecture differs from its stylistic predecessors (Mission Revival and Spanish Colonial Revival) because of its design simplicity, angular, rather than curvilinear, lines, and Art Deco details. The house was constructed in 1923 by Dwight B. Heard Investment Company.

Because of its architectural qualities, the Albert C. Horton, Jr. House appears to be eligible for individual listing on the National Register.

SOURCES OF ABOVE INFORMATION/BIBLIOGRAPHY

Arizona Republican, August 26, 1923; September 25, 1923.

City of Phoenix Building Permit Records.

Maricopa County Assessor's Records.

Maricopa County Recorder's Records.

Phoenix City Directories.

Sanborn Insurance Maps.

GEOGRAPHICAL DATA/LEGAL DESCRIPTION/VERBAL BOUNDARY DESCRIPTION

LOT 11, CHELSEA PLACE.

GENERAL COMMENTS/FUTURE PLANS FOR PROPERTY

HISTORIC PROPERTY NAME		COUNTY	INVENTORY NO.
B. Lee Purvines House		Maricopa	CSP-11 (C)
COMMON PROPERTY NAME		QUAD/COUNTY MAP Phoenix Quad	
PROPERTY LOCATION-STREET & NO. 54 West Lynwood	•		
CITY, TOWN/VICINITY OF ASSEST Phoenix	SSOR'S PARCEL NO 11-33-56		
OWNER OF PROPERTY Albert V. and Reta May Wallace	PHONE		
STREET & NO./P.O. BOX 54 West Lynwood			
CITY, TOWN STATE Phoenix Arizona	ZIP 85003		
FORM PREPARED BY Gerald A. Doyle & Associates	DATE August 1982		
STREET & NO./P.O. BOX 4331 N. 12th Street	PHONE 264-3082		
CITY, TOWN STATE	ZIP		
Phoenix Arizona	85014		
PHOTO BY Jeffrey Acker	DATE July 1982		
VIEW Toward NW			
HISTORIC USE Single family residence	·		
PRESENT USE Single family residence	ACREAGE Less/acre		
ARCHITECT/BUILDER Home Builders			
CONSTRUCTION/MODIFICATION DATE Constructed 1915; modified 19			

PHYSICAL DESCRIPTION

The broad, wood shingled plane of the simple gabled roof of the B. Lee Purvine House projects beyond the front wall to form a full-width porch roof supported by four plain columns. A pergola (now roofed) spans the adjacent driveway at the east side of the front porch. The upper half-story is lighted by windows in the east and west gable walls and by windows in the south gable dormer. The brick walls have a "splatter dash" stucco finish and have a delineating belt course at the first floor elevation. Segmental arches span the masonry openings, and projecting sills support the double-hung windows. The front windows, fifteen-over-one, are remarkable for their horizontal proportions. The chimney is simply detailed to match the porch columns. A freestanding exterior stairway has been added to the west side to allow private entrance to the converted apartment upstairs. A 1915 newspaper article says the house had ten rooms and a basement with a furnace and fruit room. It also had many built-in features: bookcases, writing desks, sideboard, pantry, and dressers. Hot water was supplied by a solar heater. Although the lines and massing of the building do not conform in the purest sense to the Bungalow style, its details and materials are bungaloid in character. The Purvine House is in excellent condition and, along with its yard, is very well maintained. The front facade has maintained its integrity in spite of the addition of the exterior stair and thus contributes to the neighborhoods historic character.

Although not a significant building, the B. Lee Purvines House contributes to the historic district by virtue of its bungaloid style and its integrity. The home was constructed in 1915 for Mr. Purvines by Home Builders. Purvines, a rancher, resided in the house until 1925.

SOURCES OF ABOVE INFORMATION/BIBLIOGRAPHY


Arizona Republican, March 14, 1915, 12:5-6; September 28, 1925, 14:3. City of Phoenix Building Permit Records.
Maricopa County Assessor's Records.
Maricopa County Recorder's Records.
Phoenix City Directories.
Sanborn Insurance Maps.

GEOGRAPHICAL DATA/LEGAL DESCRIPTION/VERBAL BOUNDARY DESCRIPTION

E 15' LOT 13 & ALL LOT 12, CHELSEA PLACE.

GENERAL COMMENTS/FUTURE PLANS FOR PROPERTY

HISTORIC PROPERTY James H. Mulrein	-				COUNTY
COMMON PROPERTY					Maricopa QUAD/COUNTY MAI Phoenix Quad
PROPERTY LOCATION 60 West Lynwood	N-STREET	ε NO.			
CITY, TOWN/VICINIT	TY OF	ASSES 1	SOR 11-	'S PARCEL NO 33-57	2
OWNER OF PROPERTY Pamela Erickson	1		PH	ONE	
STREET & NO./P.O. 60 West Lynwood	. BOX				
CITY, TOWN Phoenix	STATE ZIP Arizona 85003				
FORM PREPARED BY Gerald A. Doyle				DATE August 1982	2
STREET & NO./P.O. 4331 N. 12th Str	ВОХ			ONE 64-3082	
CITY, TOWN Phoenix	STATE Arizon	a		ZIP 85014	
PHOTO BY Jeffrey Acker				DATE July 1982	4
VIEW Toward NE					
HISTORIC USE Single family re	sidence				
PRESENT USE Multi-residentia	1.			ACREAGE Less/acre	
ARCHITECT/BUILDER Home Builders					
CONSTRUCTION/MODI	FICATION 1914	DATE	S		Tally



INVENTORY NO. CSP-12 (C)

PHYSICAL DESCRIPTION

The rectangular plan and simple low massing of the James H. Mulrein House produces a character of solidity and stability. This stuccoed brick bungalow's broad front porch, which wraps around the east side, is supported by stout corner piers, decorated with a simple keyed cap. The short piers, flanking the central porch stairs have been altered by the addition of inappropriate floral design wrought iron, probably introduced as an intermediate support of the long free-span porch beam. The north east bay of the porch has been enclosed. The house is covered by a broad, sweeping asphalt-shingled gable roof with a gabled dormer on the front slope at the south wall plane. The only decorative features on the large, blank, stucco gable walls are small lattice ventilators near the peak and projecting purlins. The most decorative elements of the house are the two tall, slender chimneys which are topped with a crenalated masonry detail. The silhouette of the living room Chimney is expressed on the exterior west wall, which is also decorated with masonry sills and reveals, and caps that relate to the porch pier details. The multi-light, doublehung windows fill openings spanned by segmental arches. The two-story, hipped-roof addition at the rear may have been added when the house was divided into four apartments. The house has a partial basement. Its original detached garage no longer exists. The Mulrein house appears to be in good condition and is fairly well maintained. In spite of some modification it retains most of its original character and, thus, contributes to the historic streetscape.

Although not significant, the James H. Mu rein House contributes to the historic district by virtue of its bungalow style. Constructed ca. 1914 by Home Builders, the house was the residence of James H. and Millie Mulrein from about 1914 until about 1924. Mulrein was president of J.H. Mulrein Plumbing Company, later called Flumbing Supply Company.

SOURCES OF ABOVE INFORMATION/BIBLIOGRAPHY

Maricopa County Assessor's Records.
Maricopa County Recorder's Records.
Phoenix City Directories.
Sanborn Insurance Maps.

GEOGRAPHICAL DATA/LEGAL DESCRIPTION/VERBAL BOUNDARY DESCRIPTION

W 35' LOT 13 & E2 LOT 14, CHELSEA PLACE.

GENERAL COMMENTS/FUTURE PLANS FOR PROPERTY

Maricopa

	,	
HISTORIC PROPERTY NAME		COUNTY
Martin V. Warren House		Mari
COMMON PROPERTY NAME		QUAD/C
		Phoe
PROPERTY LOCATION-STREET & N	10.	
66 West Lynwood		
	ESSOR'S PARCEL NO.	
OWNER OF PROPERTY Howard L.	111-33-58	
& Maxine R. Northcraft	PHONE 255-0108	
STREET & NO./P.O. BOX	233-0100	
66 West Lynwood		
CITY, TOWN STATE	ZIP	
Phoenix Arizona	85003	
FORM PREPARED BY	DATE	
Gerald A. Doyle & Associate		
STREET & NO./P.O. BOX	PHONE	
4331 N. 12th Street	264-3082	1
CITY, TOWN STATE Phoenix Arizona	ZIP	
	85014	
PHOTO BY	DATE	
Jeffrey Acker	July 1982	
VIEW		\
Toward NE		\
HISTORIC USE		,
Single family residence	LACREAGE	Ì
PRESENT USE		1
Single family residence	Less/acre	J
ARCHITECT/BUILDER		
CONSTRUCTION/MODIFICATION DA	TES	
Constructed ca. 1913		L



INVENTORY NO.

CSP-13 (S)

PHYSICAL DESCRIPTION

The 1913 Martin V. Warren House is of a design unique to the neighborhood: the Japo-Swiss Bungalow. This particular eclectic sub-type of the Bungalow Style is a variation on (usually a simplification of) the Swiss chalet, with an Oriental feeling often added by slightly upturned eaves and sometimes a large amount of nonfunctional and very elaborate woodwork around the porch columns. usual earthy brown tones of the common bungalows, the Japo-Swiss examples were painted in lighter colors and often trimmed in white. The one-story, Warren House displays all the above characteristics. The slight irregularities of its rectangular floor plan are further emphasized in the vertical dimension at the front facade by three staggered gables, supported by projecting purlins. A white-painted belt course surrounds the house at window sill height and separates two stucco textures-rough above and smooth below. The detailing of the porch columns and railing is particularly decorative. A design element used repeatedly is the small curved, rather than battered, buttress, which is found at the porch piers and at the building's corners. The double-hung windows, which are sometimes grouped in twos or threes, have an upper sash divided into nine lights, the center light being very large and framed by the rest. The house has a partial basement, entered from the rear outside, and a detached garage in the backyard. The unaltered house and grounds are in particularly good condition and are well maintained.

The Martin V. Warren House, constructed ca. 1913, is significant as one of the earliest homes in Chelsea Place and as one of the best, and most intact, examples of the Japo-Swiss sub-style of California bungalow in Phoenix.

The Japo-Swiss style, a variation on the Swiss Chalet with an Oriental flavor, was popularized in California by Pasadena architects Charles and Henry Greene. The style prevailed in California well into the twenties.

Because of the rarity of Japo-Swiss bungalows in Phoenix, the Warren House appears eligible for individual nomination to the National Register.

SOURCES OF ABOVE INFORMATION/BIBLIOGRAPHY

Maricopa County Assessor's Records. Maricopa County Recorder's Records.

Phoenix City Directories.

Sanborn Insurance Maps.

Winter, Robert. The California Bungalow. Los Angles: Hennessey & Ingalls, Inc. 1980.

GEOGRAPHICAL DATA/LEGAL DESCRIPTION/VERBAL BOUNDARY DESCRIPTION

W2 LOT 14 & ALL LOT 15, CHELSEA PLACE.

GENERAL COMMENTS/FUTURE PLANS FOR PROPERTY


HISTORIC PROPERTY NAME				
George Elbert Burr Ho	use		,	
COMMON PROPERTY NAME				
PROPERTY LOCATION-STRE	ET & NO.		·	
70 West Lynwood				
CITY,TOWN/VICINITY OF Phoenix		SOR -33	'S PARCEL NO. -59	
OWNER OF PROPERTY DOT			ONE	
and Janice Charlene H	ering		256-0621	
STREET & NO./P.O. BOX				
70 West Lynwood				
	ITY, TOWN STATE ZIP			
Phoenix Ariz	ona		85003	
FORM PREPARED BY Gerald A. Doyle & Ass	ociatos		DATE August 1982	
STREET & NO./P.O. BOX	oc races	DII		
STREET & NO./P.O. BOX				
CITY, TOWN STA				
Phoenix Ariz			Z1P 85014	
РНОТО ВУ		-	DATE	
Jeffrey Acker			July 1982	
VIEW				
Toward NE				
HISTORIC USE				
Single family residence/artist's studio				
I VESTAL OSE			ACREAGE	
Single family residence Less/Acre				
ARCHITECT/BUILDER				
CONSTRUCTION/MODIFICATION DATES Constructed ca. 1919; modified 1937				

COUNTY INVENTORY NO.

Maricopa CSP-14 (S)

OUAD/COUNTY MAP

QUAD/COUNTY MAP Phoenix Quad



PHYSICAL DESCRIPTION

The George Elbert Burr House retains the picturesque roof lines and porch of the typical stuccoed brick bungalow. The rectangular floor plan is made more interesting by the intersecting and overlapping gables of the asphalt shingled roof. ing purlins support the deep overhangs that shelter the gable walls, which feature large ventilators with vertical laths and a half-timber detail which divides the stucco surface into squares and triangles. Although the front door is located at the center of the house, the offset porch creates a facade with a very interesting asymmetrical composition. The front steps rise at the west side of the porch and are aligned with the front door. Two simple, heavy, square columns with a plain band as a capital support the porch, which is enclosed with a low masonry wall with a concrete cap. The front windows, which are nearly square, are the one-over-one, doublehung type. At the rear of the house is a detached garage and separate artist's studio, both with detailing identical to that on the main house. One obvious intrusion on the facade is a stripped metal awning over the front, west window. Additionally, the original wood shingles have been replaced with asphalt ones, and the original earth tone color scheme has been repainted white. With little difficulty, the Burr house could be restored to its original condition. Nonetheless, it is in excellent condition and is very well maintained, retaining most of its integrity. The Burr House contributes to the architectural character of the neighborhood.

The George Elbert Burr House, constructed ca. 1920, is significant for its association with George Elbert Burr, who owned the house from 1925 until his death in 1939. Burr was a nationally prominent artist who, in 1932, was described as "probably more numerously represented in the museums of the world than any other living artist of the graphic medium." I

George Elbert Burr was born April 14, 1859 in Munroe Falls, Ohio. In 1888, after studying at the Art Institute in Chicago and in France and Italy, Burr did water-color illustrations for Scribner's and Harper's magazines and for John Muir's Picturesque California. The following year, he became an illustrator for Cosmo-politan and Leslie's. By the close of his career, he had created some fifty oil paintings, more than one thousand watercolors, and two thousand pen-and-ink drawings. However, Burr is best known for his etchings. During his lifetime, he produced twenty-five thousand etchings, pulled off his own presses.

The subjects of his major works were the Rocky Mountains and the Southwest. Most prominent of these were thirty-five etchings on the American Desert, which were exhibited in Bibliotheque Nationale, Paris, in 1928 and in the National Museum in 1930. His works were exhibited at the Smithsonian Institution on three occasions. Important collections of his etchings appear in the New York Public Library, the Metropolitan Museum of Art, the Library of Congress, the Denver Public Library, the Phoenix Art Museum, the Fogg Art Museum, the Boston Museum of Fine Arts, the Victoria and Albert Museum, and the British Museum. (See continuation sheet)

SOURCES OF ABOVE INFORMATION/BIBLIOGRAPHY

City of Phoenix Building Permit Records

Leeper, Gertrude Bryan, and House, Maude Morris. Who's Who in Arizona in Business, Professions and Arts, Vol I 1938-1940. Phoenix: Arizona Survey Publishing Company, 1938.

Maricopa County Assessor's Records.

Maricopa County Recorder's Records.

Phoenix City Directories.

Sanborn Insurance Maps.

Seeber, Louise Combes. George Elbert Burr 1859-1939. Flagstaff, Arizona: Northland Press, 1971.

GEOGRAPHICAL DATA/LEGAL DESCRIPTION/VERBAL BOUNDARY DESCRIPTION

LOT 16 & E 10' LOT 17, CHELSEA PLACE.

GENERAL COMMENTS/FUTURE PLANS FOR PROPERTY

70 West Lynwood Burr House CSP-14


STATEMENT OF SIGNIFICANCE/HISTORY (Continued)

In approximately 1924, Burr moved to Phoenix from Denver, probably because of his poor health. The following year, he purchased his home at 70 West Lynwood, with his studio in an outbuilding. While a resident of Phoenix, he played a prominent role in encouraging the arts. In 1925, he helped found the Phoenix Fine Arts Association (the antecedent of the Phoenix Art Museum) and served on the Board of Governors. He was elected president of the organization in 1928. Burr was also a member of the Arizona Society of Artists.

Because of its association with this internationally prominent artist, the George Elbert Burr House appears to be eligible for the National Register of Historic Places at the level of national significance.

COUNTY Maricopa

	·				
HISTORIC PROPE	RTY NAME				
Louis T. Baswi					
COMMON PROPERTY	/ NAME				
PROPERTY LOCAT	ON_CTREET C	NO			
74 West Lynwoo		NU.			
CITY,TOWN/VICIN Phoenix	[]	SESSOR'S PARCEL NO. 11-33-60			
OWNER OF PROPER M. Leslie and		PHONE en			
STREET & NO./P. 818 West Edgem	.O. BOX				
CITY,TOWN Phoenix	STATE A rizona	Z1P 85007			
FORM PREPARED BY Gerald A. Doyle & Associates August 1982					
STREET & NO./P.O. BOX PHONE 4331 North 12th Street 264-3082					
CITY,TOWN Phoenix	STATE Arizona	ZIP 85014			
PHOTO BY Jeffrey Acker		DATE July 1982			
VIEW Toward NW					
HISTORIC USE Single family residence					
PRESENT USE Duplex		ACREAGE Less/acre			
ARCHITECT/BUILD	ER				
CONSTRUCTION/MO Constr. ca. 19		ATES 1935,1941,1947			



INVENTORY NO. CSP-15 (C)

PHYSICAL DESCRIPTION

The stuccoed brick house at 74 West Lynwood exhibits many characteristics of the Bungalow style. The asymmetrical facade of the li-story duplex conceals the rectangular form of the floor plan. Elements of the front elevation include a two-bay porch plus one bay of the porte cochere, an intersecting gable roof above the entry (west) porch bay, and a lighted shed dormer at the center bay. The gables of the asphalt shingled main roof faces the sides. The porch bays are supported by square columns with decorative capitals. There are two front doors at the porch, each leading to the apartment on either side of the house. Several types of windows are found here—three pairs of nine—light casements, one—over—one double—hung with fixed sidelights, and single double—hung windows. At the rear of the house is a garage converted into an apartment and another detached dwelling unit. The house appears to be in fair structural condition, but the exterior stucco is deteriorating at the porch rails. The facade retains its basic original form and is a contributing member to the streetscape.

Although the Louis T. Baswitz House is not a significant building, it contributes to the historic district by virtue of its setting and Bungalow style. Constructed ca. 1919, this house was built for Louis T. and Hannah M. Baswitz, who first purchased the land with Henry Baswitz in 1913. Louis T. Baswitz was a partner with the Baswitz Cigar Company in Phoenix.

SOURCES OF ABOVE INFORMATION/BIBLIOGRAPHY

Arizona Republican, February 16, 1913, 19:3. City of Phoenix Building Permit Records. Maricopa County Assessor's Records. Maricopa County Recorder's Records. Phoenix City Directories. Sanborn Insurance Maps.

GEOGRAPHICAL DATA/LEGAL DESCRIPTION/VERBAL BOUNDARY DESCRIPTION

W 40' LOT 17 & E 30' LOT 18, CHELSEA PLACE.

GENERAL COMMENTS/FUTURE PLANS FOR PROPERTY

COUNTY

Maricopa

HISTORIC PROP	ERTY NAME			
COMMON PROPER	TY NAME			
PROPERTY LOCA 82 West Lynwo	TION-STREET	ε NO.		
CITY,TOWN/VIC Phoenix		111	SOR'S PARI -33-61	CEL NO.
OWNER OF PROPI Schuer and Ja	ERTY Sandr ames M. Cro	a K. ss	PHONE	
STREET & NO./1 82 W. Lynwood				
CITY, TOWN	STATE		ZIP	
Phoenix	Arizon	a	85003	
FORM PREPARED	- ·		DATE	
Gerald A. Doy	/le & Assoc	iates	August	1982
STREET & NO./			PHONE	i
4331 N. 12th		,	264-3082	
CITY, TOWN	STATE		ZIP	
Phoenix	Arizon	a	85014	
PHOTO BY Jeffrey Acker	^		DATE July	1982
VIEW Toward NE				
HISTORIC USE				
Single family	<u>residence</u>			
PRESENT USE			ACREAG	·- I
Single family			Less/	acre
ARCHITECT/BUIL	DER			
Alfred Anders				
CONSTRUCTION/M Constructed o		N DATE	5	



INVENTORY NO.

CSP-16 (I)

PHYSICAL DESCRIPTION

The painted brick house at 82 West Lynwood, a late-comer to the neighborhood (circa 1945), was built in the style of many such post-war tract houses. The L-shaped floor plan has an asbestos shingled hipped roof with clay tile ridges; the roof is intersected by a gabled roof at the southeast wing. A nearly flat porch roof shelters the front door at the angle of the plan. The fascia at the porch has been jigsaw cut in a scalloped pattern. A low belt course surrounds the house at the window-sill level. The wood casement windows are set in rectangular masonry openings. A louvered awning wraps around the southwest corner window. The house is in excellent condition and is very well maintained. Although it was built long after the surrounding houses and is of a different style, its scale, massing, and character are compatible with the earlier buildings, and the house is not glaringly intrusive.

This house was constructed in 1945 and, thus, does not meet the criteria for "significant" or "contributing" buildings. However, it is compatible with the other homes on the street by virtue of its scale, setting, and design.

SOURCES OF ABOVE INFORMATION/BIBLIOGRAPHY

City of Phoenix Building Permit Records.
Maricopa County Assessor's Records.
Maricopa County Recorder's Records.
Phoenix City Directories.
Sanborn Insurance Maps.

GEOGRAPHICAL DATA/LEGAL DESCRIPTION/VERBAL BOUNDARY DESCRIPTION

W 20' LOT 18 & ALL LOT 19, CHELSEA PLACE

GENERAL COMMENTS/FUTURE PLANS FOR PROPERTY

HISTORIC PROPERTY NAME		COUNTY	INVENTORY NO.
		Maricopa	CSP-17 (I)
COMMON PROPERTY NAME		QUAD/COUNTY MAP	
1.1.2		Phoenix Ouad	
PROPERTY LOCATION-STREET & NO.		77.	
88 West Lynwood	×		
CITY, TOWN/VICINITY OF ASSESSOR	'S PARCEL NO.	16	
Phoenix 111-33	3-62A		
OWNER OF PROPERTY Gordon L. PH	ONE	7	
& Phyllis M. Edwards		The state of the s	
STREET & NO./P.O. BOX			
7533 North 46th Avenue			
CITY, TOWN STATE	ZIP	605 S.	
Glendale Arizona	85301		
FORM PREPARED BY	DATE		
Gerald A. Doyle & Associates	August 1982		
STREET & NO./P.O. BOX PH	ONE		
	4-3082		
CITY, TOWN STATE	ZIP		
Phoenix Arizona	85014		
PHOTO BY	DATE		
Jeffrey Acker	July 1982		
VIEW			
Toward NW			
HISTORIC USE			
Apartments			
PRESENT UȘE	ACREAGE		
Apartments	Less/acre		
ARCHITECT/BUILDER			
Calvin H. VanNess, architect			
CONSTRUCTION/MODIFICATION DATES			
Constructed 1971			A SECTION OF THE SECT

PHYSICAL DESCRIPTION

The original four-bedroom brick house on this lot was demolished in 1966. In 1977, and eight-unit apartment was built. The apartment building is a rectangular, flat-roofed box with walls of stuccoed concrete block and plywood siding. The front elevation is little more than a flat, rectangular parapet wall. The dwelling units are arranged back-to-back and are entered from the east and west respectively. The front yard is covered with gravel. Planter strips at the entrances are sparsely planted with "desert landscaping". The building is in good condition but is not well-maintained. The structure is an intrusion to the character of the neighborhood.

STATEMENT OF SIGNIFICANCE/HISTORY Despite its low scale, this apartment building, designed by Calvin H. VanNess, architect, and constructed in 1971, represents an intrusion on the historic district. SOURCES OF ABOVE INFORMATION/BIBLIOGRAPHY City of Phoenix Building Permit Records. Maricopa County Assessor's Records. Maricopa County Recorder's Records. Phoenix City Directories. Sanborn Insurance Maps. GEOGRAPHICAL DATA/LEGAL DESCRIPTION/VERBAL BOUNDARY DESCRIPTION LOT 20 & PT LOT 21 BEG SE COR LOT 21 N 154' W 13' TH SLY 154' M/L to S LN OF LOT 15' W OF POB TH E 15' TO POB, CHELSEA PLACE.

GENERAL COMMENTS/FUTURE PLANS FOR PROPERTY

Maricopa

HISTORIC PROPERTY Saufley/Wilkinso	NAME n House	·	·		I	COUNTY Mari
COMMON PROPERTY	NAME				K	QUAD/CO Phoe
PROPERTY LOCATION	I-STREET	& NO.				
92 West Lynwood						
CITY, TOWN/VICINIT	TY OF	i e		'S PARCEL NO.		
Phoenix	·	111		-64A	II	
OWNER OF PROPERTY				ONE		
Catherine Wilkin				53-4090		
STREET & NO./P.O. 92 West Lynwood	BUX					
CITY,TOWN Phoenix	STATE Arizon	a		Z1P 85003		
FORM PREPARED BY		· · · · · · · · · · · · · · · · · · ·	1	DATE	II	
Gerald A. Doyle	& Assoc	iates	1	August 1982	II	
STREET & NO./P.O.	BOX			ONE	I	
4331 N. 12th Str	<u>eet</u>		26	4-3082	II	
CITY, TOWN	STATE			ZIP	II	
Phoenix	Arizon	<u>a</u>		85014	II	-
PHOTO BY Jeffrey Acker				DATE July 1982		
VIEW Toward NW						
HISTORIC USE Single family re	sidence					
PRESENT USE	J I WEITE			ACREAGE		10
Single family re				Less/acre		
ARCHITECT/BUILDER						× 30
Home Builders. b						•
CONSTRUCTION/MODI		DATE:	S			2
Constructed ca.	1913				H	1

QUAD/COUNTY MAP
Phoenix Quad

INVENTORY NO

CSP-18 (S)

PHYSICAL DESCRIPTION

The exterior of the one-story Saufley/Wilkinson House displays all the finest attributes of a Craftsman Style bungalow. The facades of this rectangular-plan house are made particularly interesting by the playful juxaposition of intersecting gabled roofs and dormers. The major gabled roof, whose ridge is parallel to the street, is surmounted with twin high-pitched gabled dormers connected by a low-pitched shed dormer, all of which are embellished with Tudor half-timbers and lattice ventilators. The southeast corner porch is sheltered by a projecting, low-pitched gabled roof supported on two brick columns. The bay window on the east side (at the diningroom) has its own little gable roof. The gables of the major roof are divided into two parts by half-timbering, with shingle siding below and stucco above. All gable overhangs are supported by bracketed purlins and feature bargeboards with fancy cut-outs at their lower ends. The roofs are now covered with asphalt shingles. The masonry walls are built of natural brown-colored bricks interspersed with an occasional clinker (particularly at the chimney and porch columns). Each window opening is spanned by a flat arch and is trimmed with a projecting brick sill that turns down at each end. The form of the chimney is expressed on the exterior east wall. The portion of the chimney above the roof is rather squat and finished with a single corbel. The multi-light, double-hung windows are rather small. A gravel driveway, on the east side of the house, leads to the small garage in the backyard. The house and grounds are well cared for, and, except for the asphalt shingles, the present exterior of the house is identical to that in a 1937 photograph.

The Saufley/Wilkinson House is noteworthy as an outstanding example of a Craftsman Bungalow and as the home of Francis M. Wilkinson. Furthermore, the house is significant as one of the earliest homes built in Chelsea Place.

Built ca. 1913 by Home Builders, the house was known for many years as the home of its first owner, Robert C. Saufley. Saufley became a well known entrepreneur after his arrival in Phoenix ca. 1909. He owned the Saufley Rubber Company, a cotton farm, and a tire and rubber dealership. Saufley resided at 92 West Lynwood from ca. 1914 until ca. 1923.

In 1926, the house was purchased by Francis M. Wilkinson. Wilkinson, born in Illinois, came to Phoenix in 1909, after a brief residence in Saskatchewan, Canada. Upon his arrival, he devoted his life to the agricultural development of the Salt River Valley. A farmer and rancher, he operated a wholesale dairy and grew wheat and alfalfa. He was active in the Salt River Valley Water Users Association, serving as president for two years and as a member of the Board of Water Governors for six years. An active Republican, he was a delegate to the state Republican Convention in 1912. During the period that he lived at 92 West Lynwood, Wilkinson was manager of the Pacific Coast Joint Stock Land Bank of San Francisco, an institution which specilized in loans to farmers. Wilkinson also owned the Riverside Sand and Gravel Company for many years. The Saufley/Wilkinson House is still owned by a Wilkinson decendent.

(See continuation sheet)

SOURCES OF ABOVE INFORMATION/BIBLIOGRAPHY

Arizona Republican, November 2, 1924, Section 2, 1:4.

Arizona Republican, December 3, 1958, 9:2.

Daws, A. George, What Made Arizona Men. Daws Publishing Company, 1919.

Maricopa County Assessor's Records.

Maricopa County Recorder's Records.

Phoenix City Directories.

Sanborn Insurance Maps.

Wilkinson, Catherine, oral interview, 1982.

GEOGRAPHICAL DATA/LEGAL DESCRIPTION/VERBAL BOUNDARY DESCRIPTION

W 35', LOT 21 & E2 22 ALSO PT LOT 21 BEG AT PT N LN A DIST 13' W OF NE COR THERE OF TH W ALG SD N LN 2' TO PT 35' E OF TH NW COR OF LOT TH S TO PT ON S LN OF SD LOT 35' E OF SW COR OF LOT SD PT BEING 15' W OF SE COR OF SD LOT TH NLY TO POB.

GENERAL COMMENTS/FUTURE PLANS FOR PROPERTY

92 West Lynwood Saufley/Wilkinson House CSP-18

STATEMENT OF SIGNIFICANCE/HISTORY (Continued)

Architecturally, the house is one of the best examples of a Craftsman Bungalow in Phoenix. The Craftsman style, popularized by Gustav Stickley, is characterized by the naturalistic use of local materials to create a building in harmony with the environment.

Both because of extraordinary Tudor-style Craftsman design, the excellent work-manship of the details, and the architectural integrity of the house and because of its association with Francis M. Wilkinson, this house appears to be individually eligible for the National Register at the local level of significance.

COUNTY Maricopa COMMON PROPERTY NAME PROPERTY LOCATION-STREET & NO. 96 West Lynwood CITY, TOWN/VICINITY OF ASSESSOR'S PARCEL NO. Phoenix 111-33-65 OWNER OF PROPERTY PHONE Mildred Charon 258-3556 STREET & NO./P.O. BOX 98 West Lynwood CITY, TOWN STATE ZIP Phoenix Arizona 85003 FORM PREPARED BY Gerald A. Doyle & Associates August 1982 STREET & NO./P.O. BOX 4331 North 12th Street 264-3082 CITY, TOWN STATE ZIP COUNTY MAP QUAD/COUNTY MAP Phoenix Quad DATE AUGUST AUGUST DATE AUGUST AUGUST PHONE 264-3082 CITY, TOWN STATE ZIP AUGUST AUGUST	
COMMON PROPERTY NAME PROPERTY LOCATION-STREET & NO. 96 West Lynwood CITY,TOWN/VICINITY OF ASSESSOR'S PARCEL NO. Phoenix 111-33-65 OWNER OF PROPERTY PHONE Mildred Charon 258-3556 STREET & NO./P.O. BOX 98 West Lynwood CITY,TOWN STATE ZIP Phoenix Arizona 85003 FORM PREPARED BY Gerald A. Doyle & Associates August 1982 STREET & NO./P.O. BOX PHONE 4331 North 12th Street 264-3082 CITY,TOWN STATE ZIP Gerald A. Doyle & Associates August 1982	(C)
PROPERTY LOCATION-STREET & NO. 96 West Lynwood CITY,TOWN/VICINITY OF ASSESSOR'S PARCEL NO. Phoenix 111-33-65 OWNER OF PROPERTY PHONE Mildred Charon 258-3556 STREET & NO./P.O. BOX 98 West Lynwood CITY,TOWN STATE ZIP Phoenix Arizona 85003 FORM PREPARED BY Gerald A. Doyle & Associates August 1982 STREET & NO./P.O. BOX PHONE 4331 North 12th Street 264-3082 CITY.TOWN STATE 7 PR	
PROPERTY LOCATION-STREET & NO. 96 West Lynwood CITY,TOWN/VICINITY OF ASSESSOR'S PARCEL NO. Phoenix 111-33-65 OWNER OF PROPERTY PHONE Mildred Charon 258-3556 STREET & NO./P.O. BOX 98 West Lynwood CITY,TOWN STATE ZIP Phoenix Arizona 85003 FORM PREPARED BY Gerald A. Doyle & Associates August 1982 STREET & NO./P.O. BOX PHONE 4331 North 12th Street 264-3082 CITY.TOWN STATE 7 PR	
96 West Lynwood CITY,TOWN/VICINITY OF ASSESSOR'S PARCEL NO. Phoenix 111-33-65 OWNER OF PROPERTY PHONE Mildred Charon 258-3556 STREET & NO./P.O. BOX 98 West Lynwood CITY,TOWN STATE ZIP Phoenix Arizona 85003 FORM PREPARED BY DATE Gerald A. Doyle & Associates August 1982 STREET & NO./P.O. BOX PHONE 4331 North 12th Street 264-3082 CITY,TOWN STATE 71P	-5: T
CITY, TOWN/VICINITY OF ASSESSOR'S PARCEL NO. Phoenix 111-33-65 OWNER OF PROPERTY PHONE Mildred Charon 258-3556 STREET & NO./P.O. BOX 98 West Lynwood CITY, TOWN STATE ZIP Phoenix Arizona 85003 FORM PREPARED BY Gerald A. Doyle & Associates August 1982 STREET & NO./P.O. BOX PHONE 4331 North 12th Street 264-3082 CITY, TOWN STATE 264-3082	•
Phoenix 111-33-65 OWNER OF PROPERTY PHONE Mildred Charon 258-3556 STREET & NO./P.O. BOX 98 West Lynwood CITY,TOWN STATE ZIP Phoenix Arizona 85003 FORM PREPARED BY Gerald A. Doyle & Associates August 1982 STREET & NO./P.O. BOX PHONE 4331 North 12th Street 264-3082 CITY.TOWN STATE 71P	
OWNER OF PROPERTY Mildred Charon STREET & NO./P.O. BOX 98 West Lynwood CITY, TOWN STATE ZIP Phoenix Arizona 85003 FORM PREPARED BY Gerald A. Doyle & Associates August 1982 STREET & NO./P.O. BOX 4331 North 12th Street 264-3082 CITY, TOWN STATE ZIP August 1982	Å.
Mildred Charon 258-3556 STREET & NO./P.O. BOX 98 West Lynwood CITY,TOWN STATE ZIP Phoenix Arizona 85003 FORM PREPARED BY Gerald A. Doyle & Associates August 1982 STREET & NO./P.O. BOX PHONE 4331 North 12th Street 264-3082 CITY.TOWN STATE ZIP	
STREET & NO./P.O. BOX 98 West Lynwood CITY,TOWN STATE ZIP Phoenix Arizona 85003 FORM PREPARED BY Gerald A. Doyle & Associates August 1982 STREET & NO./P.O. BOX PHONE 4331 North 12th Street 264-3082 CITY.TOWN STATE ZIP	
98 West Lynwood CITY, TOWN STATE ZIP Phoenix Arizona 85003 FORM PREPARED BY Gerald A. Doyle & Associates August 1982 STREET & NO./P.O. BOX PHONE 4331 North 12th Street 264-3082 CITY, TOWN STATE ZIP	3.73
CITY, TOWN STATE ZIP Phoenix Arizona 85003 FORM PREPARED BY Gerald A. Doyle & Associates August 1982 STREET & NO./P.O. BOX PHONE 4331 North 12th Street 264-3082 CITY, TOWN STATE ZIP	27
Phoenix Arizona 85003 FORM PREPARED BY Gerald A. Doyle & Associates August 1982 STREET & NO./P.O. BOX PHONE 4331 North 12th Street 264-3082 CITY.TOWN STATE 71P	
FORM PREPARED BY Gerald A. Doyle & Associates August 1982 STREET & NO./P.O. BOX PHONE 4331 North 12th Street 264-3082 CITY.TOWN STATE 71P	,
Gerald A. Doyle & Associates August 1982 STREET & NO./P.O. BOX PHONE 4331 North 12th Street 264-3082 CITY.TOWN STATE 71P	
STREET & NO./P.O. BOX PHONE 4331 North 12th Street 264-3082 CLTY.TOWN STATE 71P	
4331 North 12th Street 264-3082	
CITY. TOWN STATE 71P	
CITY, TOWN STATE ZIP	4
Phoenix Arizona 85014	
PHOTO BY Jeffrey Acker DATE July 1982	7
Jeffrey Acker July 1982	1
VIEW Toward NE	7.3
TOWARD NE	
HISTORIC USE Duplex	
PRESENT USE ACREAGE	
Duplex Less/Acre	SI C
ARCHITECT/BUILDER	
	7
CONSTRUCTION/MODIFICATION DATES	
Constructed ca. 1929	

PHYSICAL DESCRIPTION

The one-story, stuccoed duplex at 96 West Lynwood is designed in the Southwest vernacular manner. Its roofline combines both parapets and gables. One entrance porch is sheltered by a parapet roof and is accessed through round arches. The other entrance is covered by a simple shed-like extension of the gabled roof beyond. Many of the window openings are decorated with wooden lintels. The building is in fair condition but not well kept. The landscaping has been allowed to overgrow and obsure the building's facade. The house has retained much of its integrity despite the asphalt shingles, inappropriate paint colors, and evaporative coolers in the windows.

Although this ca. 1929 duplex is neither historically nor architecturally significant, it contributes to the historic district by virtue of its age, massing, and architectural integrity.

SOURCES OF ABOVE INFORMATION/BIBLIOGRAPHY

Maricopa County Assessor's Records.
Maricopa County Recorder's Records.
Phoenix City Directories.
Sanborn Insurance Maps.

GEOGRAPHICAL DATA/LEGAL DESCRIPTION/VERBAL BOUNDARY DESCRIPTION

W 2 Lot 22 & All Lot 23, Chelsea Place

GENERAL COMMENTS/FUTURE PLANS FOR PROPERTY

HISTORIC PROPERTY NAME		COUNTY	INVENTORY NO.
William F. Neail House		Maricopa	CSP-21 (C)
COMMON PROPERTY NAME		QUAD/COUNTY MAP	
		Phoenix Ouad	
PROPERTY LOCATION-STREET & NO.			160
93 West Lynwood			
	SOR'S PARCEL NO.		
Phoenix 111	-33-67		
OWNER OF PROPERTY William E.	PHONE		5 M
and Mary Rose Harris			
STREET & NO./P.O. BOX			
93 West Lynwood		- National Control of the Control of	5-21 B
CITY, TOWN STATE	ZIP	2 1	
Phoenix Arizona	85003		
FORM PREPARED BY	DATE		
Gerald A. Doyle & Associates	August 1982		
STREET & NO./P.O. BOX	PHONE		
4331 North 12th Street	264-3082		
CITY, TOWN STATE	ZIP		
Phoenix Arizona	85014		
PHOTO BY	DATE		
Jeffrey Acker	July 1982		
VIEW			
Toward SW			
HISTORIC USE			
Single family residence			
PRESENT USE	ACREAGE		
Single family residence	Less/Acre		
ARCHITECT/BUILDER	•		
Home Builders, builder			
CONSTRUCTION/MODIFICATION DATE Constructed 1913; modified 19	S		W. The State of th
constructed 1913; modified 19	50		

PHYSICAL DESCRIPTION

This bungalow is one-and-one-half stories in elevation and rectangular in plan. An asphalt-shingled gabled roof covers the house and its front porch as well. Two of the three porch bays have been infilled; an additional raised concrete porch extends across the remainder of the facade. The house has been spray stuccoed, covering even the gable half-timbers. It is in fair condition.

Constructed in 1913 by Home Builders for William F. Neail, this Bungalow was one of the earliest houses built in Chelsea Place. William F. Neail, president of Sun Drug Company, lived in the house until ca. 1925. Although the integrity of the house has been compromised by additions and spray stucco, it contributes to the historic district.

SOURCES OF ABOVE INFORMATION/BIBLIOGRAPHY

Arizona Republican, November 17, 1912, 18:3; January 26, 1913, 10:3. City of Phoenix Building Permit Records.

Maricopa County Assessor's Records.

Maricopa County Recorder's Records.

Phoenix City Directories.


Sanborn Insurance Maps.

GEOGRAPHICAL DATA/LEGAL DESCRIPTION/VERBAL BOUNDARY DESCRIPTION

E2 LOT 25 & ALL LOT 26, CHELSEA PLACE.

GENERAL COMMENTS/FUTURE PLANS FOR PROPERTY

			والمراجع
HISTORIC PROPER H.W. Asbury Ho			COUNTY Maricopa
COMMON PROPERTY			QUAD/COUNTY MAP Phoenix Quad
PROPERTY LOCATI 91 West Lynwoo	ON-STREET & NO. d	4	
CITY, TOWN/VICIN Phoenix	ITY OF ASSES	SOR'S PARCEL NO. -33-68	· ·
OWNER OF PROPER John L. & Elean		PHONE	,
STREET & NO./P. 91 West Lynwood	o. Box d		
CITY, TOWN Phoenix	STATE Arizona	Z1P 85003	
FORM PREPARED B		DATE August 1982	
STREET ε NO./P. 4331 North 12tl	O. BOX	PHONE 264-3082	
CITY, TOWN Phoenix	STATE Arizona	Z I P 85014	
PHOTO BY Jeffrey Acker		DATE July 1982	
VIEW Toward SW			5
HISTORIC USE Single family 1	residence		
PRESENT USE Single family r		ACREAGE Less/Acre	
ARCHITECT/BUILD	R		
CONSTRUCTION/MOD Constructed ca.		S	E



INVENTORY NO.

CSP-22 (S)

PHYSICAL DESCRIPTION

This one-story, stuccoed bungalow at 91 West Lynwood possesses an intriguing roofline composed of intersecting and offset half-timbered gables. Mesh screens between the half-timbers serve to ventilate the attic space. Knee braces support the overhangs, which have decorative bargeboards. The chimneys are topped with decorative corbelled bands. The wrap-around porch extension has been enclosed. The wide front porch shades the living room window, which is comprised of three double-hung sashes. This lovely bungalow has retained its architectural integrity and is in good condition. It certainly contributes to the historic streetscape.

The H.W. Asbury House is locally significant as the former residence of H.W. Asbury, (1878-1943).

The house was constructed ca. 1919 for H.W. Asbury. Asbury came to Arizona in 1900. For eight years, he was manager of the Navajo Ice & Cold Storage Company in Winslow, the largest plant of its kind in the southwest. The ice plant included an electric light and power plant, a common combination during the period. In 1913, Asbury purchased The People's Ice and Fuel Company, which he renamed the Crystal Ice & Cold Storage Company. The creation of ice and cold storage companies in the desert climate was important in making the settlement of the area feasible. The company, for which he served as president and manager, continues to operate today and is the largest ice and cold storage company in the state. Asbury lived at 91 West Lynwood from ca. 1919 until about 1935.

Because of its association with Asbury, the house may be individually eligible for the National Register.

SOURCES OF ABOVE INFORMATION/BIBLIOGRAPHY

Conners, Jo, Who's Who in Arizona, Vol. I. Tucson: Arizona Daily Star, 1913. Maricopa County Assessor's Records.

Maricopa County Recorder's Records.

Phoenix City Directories. Sanborn Insurance Maps.

GEOGRAPHICAL DATA/LEGAL DESCRIPTION/VERBAL BOUNDARY DESCRIPTION

LOT 27 & W2 LOT 28, CHELSEA PLACE.

GENERAL COMMENTS/FUTURE PLANS FOR PROPERTY

HISTORIC PROPERTY NAME		COUNTY	INVENTORY NO.
George C. Kahrs House		Maricopa	CSP-23 (C)
COMMON PROPERTY NAME		QUAD/COUNTY MAP	
		Phoenix Quad	
PROPERTY LOCATION-STREET & NO.		7	经营气从 总统
81 West Lynwood			
	SOR'S PARCEL NO. -33-69		
OWNER OF PROPERTY Jerome T.	PHONE		
& Tracy S. Anderson	254-6943		
STREET & NO./P.O. BOX 81 West Lynwood			
CITY,TOWN STATE Phoenix Arizona	Z1P 85003		
FORM PREPARED BY Gerald A. Doyle & Associates	DATE August 1982		
STREET & NO./P.O. BOX 4331 N. 12th Street	PHONE 264-3082		
CITY,TOWN STATE Phoenix Arizona	85014		
PHOTO BY Jeffrey Acker	DATE July 1982		
VIEW Toward SE			
HISTORIC USE Single family residence			
PRESENT USE	ACREAGE		
Single family residence	Less/acre		3.5
ARCHITECT/BUILDER			
CONSTRUCTION/MODIFICATION DATES Constructed ca. 1920	5		

PHYSICAL DESCRIPTION

The one-story, stuccoed bungalow at 81 West Lynwood features a prominent front porch offset at the facade. The intersecting porch gable is decorated with a slat ventilator and stuccoed panels. The east bay of the two-bay porch appears to be the original glass sun room, in that its window assemblies match those of the house. These casement windows have very thin stiles, rails, and muntins. The wide front door is an eight-light French door. The house appears to be in very good condition and contributes to the historic neighborhood.

Although the George C. Kahrs House is neither architecturally nor historically significant, it contributes to the historic district by virtue of its ca. 1920 construction date, its bungalow style, and its architectural integrity. George C. Kahrs, proprietor of the Hardwick Hotel, resided in the house from ca. 1920 until ca. 1929.

SOURCES OF ABOVE INFORMATION/BIBLIOGRAPHY

Maricopa County Assessor's Records.
Maricopa County Recorder's Records.
Phoenix City Directories.
Sanborn Insurance Maps.

GEOGRAPHICAL DATA/LEGAL DESCRIPTION/VERBAL BOUNDARY DESCRIPTION

E2 Lot 28 & W 37.5' Lot 29, Chelsea Place.

GENERAL COMMENTS/FUTURE PLANS FOR PROPERTY

HISTORIC PROPERTY NAME		COUNTY	INVENTORY NO
Derwin D. & Marilda J. Nort	thrup House	Maricona	CSP_24 (C
COMMON PROPERTY NAME		QUAD/COUNTY MAP Phoenix Quad	*
PROPERTY LOCATION-STREET & N 75 West Lynwood	0.		
CITY, TOWN/VICINITY OF ASS Phoenix	ESSOR'S PARCEL NO		
OWNER OF PROPERTY	PHONE		
Lucille Huebner	253-2617		
STREET & NO./P.O. BOX			
75 West Lynwood		- 22	
CITY, TOWN STATE	ZIP		
Phoenix Arizona	85003		1
FORM PREPARED BY Gerald A. Doyle & Associate	DATE August 1982		
STREET & NO./P.O. BOX 4331 North 12th Street	PHONE 264-3082		
CITY,TOWN STATE Phoenix Arizona	85014		
PHOTO BY Jeffrey Acker	DAJE July 1982		
VIEW Toward SW			
HISTORIC USE Single Family Residence			4.
PRESENT USE Single Family Residence	ACREAGE Less/Acre		
ARCHITECT/BUILDER	and the second seco		,all T
CONSTRUCTION/MODIFICATION DAT Constructed ca. 1922; modifi	TES ied 1970	V	1 /A

PHYSICAL DESCRIPTION

This 1½-story, stuccoed brick bungalow utilizes some common stylistic details in unusual ways. The irregular plan is covered by a bellcast gabled roof with a ventilated shed dormer that stretches nearly the entire length of the asphalt-shingled roof. The east corner of the roof is supported by a squat, cobblestone pier, while the west corner is supported by the mass of an octagonal bay window and a kneel brace. Wood shingles cover the portion of wall spanning the porch. The stuccoed east gable is lighted by a pair of windows. The bargeboards have decoratively shaped rafter tails. Both casement and double-hung, multi-light sashes are found in segmental arched openings. The chimney, too, is made of cobblestones. The house is in good condition and has maintained its integrity. This bungalow contributes to the character of the historic neighborhood.

Although the Northrup House is not architecturally or historically significant, it contributes to the historic district due to its age, style, and construction materials. Constructed ca. 1922, it was the home of Dr. Derwin D. Northrup, an optometrist, until his death in the late 1920's. His widow, Matilda, continued to live there until ca. 1934.

SOURCES OF ABOVE INFORMATION/BIBLIOGRAPHY

City of Phoenix Building Permit Records Maricopa County Assessor's Records Maricopa County Recorder's Records Phoenix City Directories Sanborn Insurance Maps

GEOGRAPHICAL DATA/LEGAL DESCRIPTION/VERBAL BOUNDARY DESCRIPTION

E 12.5' Lot 29 & all Lot 30, Chelsea Place

GENERAL COMMENTS/FUTURE PLANS FOR PROPERTY

NO.

HISTORIC PROPERTY NAME Eric P. & Adell Kolbe	g House		COUNTY	INVENTORY
COMMON PROPERTY NAME	7		QUAD/COUNTY MAP Phoenix Quad	
PROPERTY LOCATION-STRE 69 West Lynwood				
CITY, TOWN/VICINITY OF Phoenix	ASSESSO 111-3	R'S PARCEL NO 3-71		
OWNER OF PROPERTY	F	PHONE		
Robert D. & Lea E. Mo	ody			
STREET & NO./P.O. BOX				
69 West Lynwood			 -	
CITY, TOWN STA		ZIP		
Phoenix Ariz	ona	85003		
FORM PREPARED BY Gerald A. Doyle & Ass	ociates	DATE August 1982		
STREET & NO./P.O. BOX 4331 North 12th Stree		PHONE 264–3082		
CITY,TOWN STA Phoenix Ariz		ZIP 85014		
PHOTO BY Jeffrey Acker		DATE July 1982		
VIEW Toward SE				The state of the s
HISTORIC USE Single Family Residen	ce		The second	
PRESENT USE ACREAGE Single Family Residence Less/Ac		ACREAGE Less/Acre		
ARCHITECT/BUILDER				
CONSTRUCTION/MODIFICAT Constructed ca. 1914;	ON DATES modified	1947		

PHYSICAL DESCRIPTION

The curved openings of the wrap around front porch give the Kolberg House a Mission Revival flavor. The porch is covered by an asphalt-shingled shed roof, whose upper margin overlaps the parapet of the front wall. The side walls of the house are resolved in stepped parapets without a coping detail. These plain parapets, the lack of Spanish clay tiles, and plate height marks telegraphed through the stucco at the side walls suggest that the existing roof may not be the original design. In addition to the absence of Spanish Colonial Revival or Mission Revival details, the indication of gables on the Sanborn map's notation of this house suggest possible modification when fire damage was repaired in 1947. Nonetheless, the house still is compatible with neighborhood and is in very good condition.

Although the Kolberg House is neither architecturally nor historically significant, it contributes to the historic district by virtue of its age, style, and setting. The house was constructed ca. 1914. Eric P. Kolberg purchased the house ca. 1917. Kolberg, vice president of Arizona Laundry Company and prominently identified with the affairs of the City, lived in the house until his death in 1921. Adell Kolberg who was secretary-treasurer of Arizona Laundry, continued to live in the house until the late 1930's.

SOURCES OF ABOVE INFORMATION/BIBLIOGRAPHY


Arizona Republican, August 31, 1913, 10:3, March 23, 1921, 14:5-6.
City of Phoenix Building Permit Records.
Maricopa County Assessor's Records
Maricopa County Recorder's Records
Phoenix City Directories
Sanborn Insurance Maps

GEOGRAPHICAL DATA/LEGAL DESCRIPTION/VERBAL BOUNDARY DESCRIPTION

Lot 31 & W 12.5 Lot 32, Chelsea Place.

GENERAL COMMENTS/FUTURE PLANS FOR PROPERTY

HISTORIC PROPERTY NAME		COUNTY
		Maricopa
COMMON PROPERTY NAME		QUAD/COUNTY MAP
		Phoenix Quad
PROPERTY LOCATION-STREET & NO.		1
65 West Lynwood		
CITY, TOWN/VICINITY OF ASSES Phoenix 11	SOR'S PARCEL NO. 1-33-72	
OWNER OF PROPERTY Michael &	PHONE	
Theresa H. Reed		
STREET & NO./P.O. BOX	A	
65 West Lynwood		- 7
CITY, TOWN STATE	ZIP	
Phoénix Arizona	85003	
FORM PREPARED BY	DATE	
Gerald A. Doyle & Associates	August 1982	
STREET & NO./P.O. BOX 4331 N. 12th Street	PHONE 264-3082	
	L	
CITY,TOWN STATE Phoenix Arizona	85014	
PHOTO BY Jeffrey Acker	DATE July 1982	
VIEW Toward SE		
loward SE		7-23-2
HISTORIC USE Single family residence		
	LACREAGE	
PRESENT USE Single family residence	Less/acre	
	ress/acie	
ARCHITECT/BUILDER		
CONSTRUCTION/MODIFICATION DATE	ς	
CONSTRUCTION/MODIFICATION DATE Constructed ca. 1924; modified	1936,1948	



INVENTORY NO.

CSP-26 (C)

PHYSICAL DESCRIPTION

The lovely one-story, stuccoed Southwest vernacular house at 65 West Lynwood offers a charming facade with a Spanish flavor. It is the combination of the stepped parapets with the later clay tile porch that creates this effect. The facade is nearly symmetrical in the arrangement of the door and the casement windows. The full-width porch is defined by a low stuccoed railing; upon the railing's four piers stand thick wood columns, which uphold the porch roof. The house is in excellent condition, is well-maintained, and retains its architectural integrity. This house contributes greatly to the historic streetscape.

STATEMENT OF SIGNIFICANCE/HISTORY Although this ca. 1924 house is neither historically nor architecturally significant, it contributes to the historic district by virtue of its age, style, and architectural integrity. SOURCES OF ABOVE INFORMATION/BIBLIOGRAPHY Arizona Republican, March 2, 1924, Sec. 2, 8:8. City of Phoenix Building Permit Records. Maricopa County Assessor's Records. Maricopa County Recorder's Records. Phoenix City Directories. Sanborn Insurance Maps. GEOGRAPHICAL DATA/LEGAL DESCRIPTION/VERBAL BOUNDARY DESCRIPTION E 37.5' Lot 32 & W 25' Lot 33, Chelsea Place. GENERAL COMMENTS/FUTURE PLANS FOR PROPERTY This property is in an area designated by the City of Phoenix for Community Development Block Grant funds for rehabilitation.

CHICAGO CO CONTRATA MANGE		505	Tahuranaana
HISTORIC PROPERTY NAME Earnest and Rae Evelyn Munson H	AUCA	COUNTY Maricopa	INVENTORY NO. CSP-27 (C)
	Just		C3F=27 (0)
COMMON PROPERTY NAME		QUAD/COUNTY MAP Phoenix Quad	
PROPERTY LOCATION-STREET & NO. 59 West Lynwood			
CITY, TOWN/VICINITY OF ASSESSO III-3	R'S PARCEL NO. 3-73		
OWNER OF PROPERTY Nicholas L P & La Juanna Rayes	HONE		
STREET & NO./P.O. BOX 59 West Lynwood		-	
CITY, TOWN STATE Phoenix Arizona	85003		
FORM PREPARED BY Gerald A. Doyle & Associates	DATE August 1982		
STREET & NO./P.O. BOX PI	10NE 264-3082		
CITY,TOWN STATE Phoenix Arizona	85014		
PHOTO BY Jeffrey Acker	DATE July 1982		
VIEW Toward S			
HISTORIC USE Single family residence			
PRESENT USE Single family residence	ACREAGE Less/acre		
ARCHITECT/BUILDER Home Builders, builder	Less/acre		
CONSTRUCTION/MODIFICATION DATES Constructed 1913;modified 1965			4

PHYSICAL DESCRIPTION

The one-story, stuccoed bungalow of Dr. Earnest Munson has an air of elegance created by the contrasting paint scheme and dark asphalt shingles; this effect is particularly enhanced by the compound curve of the porch stair rails and the curved profile of the shed dormer walls. The large stuccoed shed dormer with a lattice vent rises from the front slope of the main gabled roof, which merges with an offset gable on the west side. These stuccoed gables feature knee braces and lattice vents. The chimney has a decorative device at its cap. A pair of wide, triple, one-over-one windows flank the central front door. The house is in excellent condition, but its facade is obscured by trees. There appear to be no intrusions. The Munson House is a fine contributing structure to the historic neighborhood.

The Earnest Munson House is noteworthy as the former residence of Dr. Earnest and Rae Evelyn Munson and contributes importantly to the historic district.

The house was constructed in 1913 by Home Builders for Harry W. Asbury, manager of the Crystal Ice and Cold Storage Company. Asbury lived in the house until ca. 1918, when he sold it to Dr. Earnest Munson.

Munson, who came to Phoenix at the turn of the century, was one of the best known optometrists in Arizona. He was appointed to the Board of Optometric Examiners of Arizona by Governor Joseph H. Kibbey and continued to serve under Governor R. E. Sloan and Governor George W. P. Hunt. During his third term Munson was appointed President of the Board. In 1907, he helped to obtain passage of a law regulating the practice of Optometry. In addition to his medical practice, Munson, with his two brothers, formed Munson Brothers, in 1909, a firm that pickled and packed olives and manufactured olive oil. Munson was an active member of the Phoenix Board of Trade. Rae Evelyn Munson was also prominent in the community through her activities with the Women's Club, the Women's Christian Temperance Union, and the First Methodist Episcopal Church.

SOURCES OF ABOVE INFORMATION/BIBLIOGRAPHY

Arizona Republican, May 18, 1913, 20:1; August 31, 1913, 10:3.

City of Phoenix Building Permit Records.

Conners, Jo. Who's Who in Arizona. Tucson: Arizona Daily Star, 1913.

McClintock, James H. Arizona: Prehistoric-Aboriginal-Pioneer-Modern. Chicago:

S. J. Clarke Publishing Company, 1916.

Maricopa County Assessor's Records.

Maricopa County Recorder's Records.

Phoenix City Directories.

Sanborn Insurance Maps.

GEOGRAPHICAL DATA/LEGAL DESCRIPTION/VERBAL BOUNDARY DESCRIPTION

E2 Lot 33 & W 35' Lot 34, Chelsea Place.

GENERAL COMMENTS/FUTURE PLANS FOR PROPERTY

CHICTORIC PROPERTY NAME		I Course	
HISTORIC PROPERTY NAME		COUNTY	INVENTORY NO. CSP-28 (C)
COMMON PROPERTY NAME		Maricopa	[CSP-28 (C)
COMMON PROPERTY NAME		QUAD/COUNTY MAP	
PROPERTY LOCATION-STREET & NO.		Phoenix Ouad	,
53 West Lynwood CITY,TOWN/VICINITY OF ASSES	SOR'S PARCEL NO.		
, ,	33-74		
OWNER OF PROPERTY	PHONE		
Kit Smith	254-3968		
STREET & NO./P.O. BOX	234 3700		
53 West Lynwood		-	
CITY, TOWN STATE	ZIP		
Phoenix Arizona	85003		
FORM PREPARED BY	DATE		
Gerald A Doyle & Associates	August 1982		
STREET & NO./P.O. BOX	PHONE		
4331 North 12th Street	264-3082		
CITY, TOWN STATE	ZIP	7.	
Phoenix, Arizona	ZIP 85014		
РНОТО ВУ	DATE		
Jeffrev Acker	July 1982		
VIEW			
Toward SE			
HISTORIC USE			
Single Family Residence		E 1	
PRESENT USE	ACREAGE		
Single Family Residence	Less/Acre	St	
ARCHITECT/BUILDER			
CONSTRUCTION/MODIFICATION DATES	S		
Constructed ca. 1914; modifi	ed 1948		

PHYSICAL DESCRIPTION

The one-story, stuccoed bungalow at 53 West Lynwood is characterized by a broad front porch and a low shed dormer. The asphalt-shingled gabled roof is low-pitched and has deep overhangs. The front porch wraps around the west side and shades the wide front and side windows. These windows are each composed of three double-hung sashes. Plain, square columns support the porch roof. The house appears unaltered except for the rear porch enclosure and the asphalt-shingles. It is in fair condition, yet still contributes to the historic neighborhood.

Although this ca. 1914 house is neither historically nor architecturally significant, it contributes to the historic district by virtue of its age, style, and architectural integrity.

SOURCES OF ABOVE INFORMATION/BIBLIOGRAPHY

Arizona Republican, February 16, 1913, 19:3. City of Phoenix Building Permit Records. Maricopa County Assessor's Records. Maricopa County Recorder's Records. Phoenix City Directories. Sanborn Insurance Maps.

GEOGRAPHICAL DATA/LEGAL DESCRIPTION/VERBAL BOUNDARY DESCRIPTION

E 15' of Lot 34 & W 35' of lot 35, Chelsea Place.

GENERAL COMMENTS/FUTURE PLANS FOR PROPERTY

HISTORIC PROPERTY NAME		COUNTY Maricopa	INVENTORY NO. CSP-29 (C)
COMMON PROPERTY NAME		QUAD/COUNTY MAP Phoenix Quad	
PROPERTY LOCATION-STREET & NO. 51 West Lynwood	4		
	OR'S PARCEL NO. 33-75		
OWNER OF PROPERTY Jack B & Lydia A. Nichols	PHONE		
STREET & NO./P.O. BOX 51 West Lynwood			
CITY, TOWN STATE Phoenix Arizona	Z1P 85003		
FORM PREPARED BY Gerald A Doyle & Associates	DATE August 1982		
	PHONE 264-3082		
CITY, TOWN STATE Phoenix, Arizona	Z1P 85014		
PHOTO BY Jeffrey Acker	DATE July 1982		
VIEW Toward SW			
HISTORIC USE Single Family Residence		9	
PRESENT USE Single Family Residence	ACREAGE Less/Acre		
ARCHITECT/BUILDER Carl O. Johnson, Builder			
CONSTRUCTION/MODIFICATION DATES Constructed 1926			

PHYSICAL DESCRIPTION

The one-story, natural brick house at 51 West Lynwood is designed in a Period Revival Style. The L-shaped house has a very high-pitched, asphalt-shingled gabled roof. The front gables's east slope curves over the arched opening of the tiny entry porch. A tall, narrow louvered ventilator is set in a rectangular opening high in the gable. Below is a pair of twelve-light casement windows (with non-functional shutters). A canvas awning shades the wide multi-light window. A chimney clings to the east wall and emerges only a little way above the high ridge. The house is in excellent condition and is unaltered except for the asphalt shingles and the chainlink fence. This house is a great asset to the historic neighborhood.

Although this 1926 house, built by Carl O. Johnson, is neither historically nor architecturally significant, it contributes to the historic district by virtue of its age, style, and architectural integrity.

SOURCES OF ABOVE INFORMATION/BIBLIOGRAPHY

Arizona Republican, April 11, 1926, Sec. 3, 1:2.
Maricopa County Assessor's Records.
Maricopa County Recorder's Records.
Phoenix City Directories.
Sanborn Insurance Maps.

GEOGRAPHICAL DATA/LEGAL DESCRIPTION/VERBAL BOUNDARY DESCRIPTION

E 15' of Lot 35 and W 35' of Lot 36, Chelsea Place.

GENERAL COMMENTS/FUTURE PLANS FOR PROPERTY

HISTORIC PROPERTY NAME		COUNTY Maricopa	INVENTORY NO.
COMMON PROPERTY NAME		QUAD/COUNTY MAP Phoenix Ouad	1 (3) = 30 (9)
PROPERTY LOCATION-STREET &	NO.		
CITY, TOWN/VICINITY OF AS Phoenix	SESSOR'S PARCEL NO 11-33-76		
OWNER OF PROPERTY Halldor E & Barbara S. Hjalmarson	PHONE 254-1222		
STREET & NO./P.O. BOX 45 West Lynwood	·		
CITY, TOWN STATE Phoenix Arizona	Z1P 85003		
FORM PREPARED BY Gerald A Doyle & Associate	The state of the s		
STREET & NO./P.O. BOX 4331 North 12th Street	PHONE 264-3082		
CITY, TOWN STATE Phoenix, Arizona	85014		
PHOTO BY Jeffrey Acker	DATE July 1982		
VIEW Toward SW			
HISTORIC USE Single Family Residence			
PRESENT USE Single family Residence	ACREAGE Less/Acre	1	
ARCHITECT/BUILDER			
CONSTRUCTION/MODIFICATION DA Constructed ca. 1920	ATES	Market Market	

PHYSICAL DESCRIPTION

The one-story, stuccoed bungalow at 45 West Lynwood gives an impression of massiveness, due in part to the heavy front porch gable and its three great columns. The full gable acts as a ventilator, detailed with vertical, spaced boards. The squat columns have exaggerated caps. The gabled roof is covered with rolled roofing paper. The porch rails continue to the east as a low wall across the front of the house. Ornamental urns sit upon cheek blocks at the front steps. Small six-light paired casement windows fill rectangular masonry openings. The wide front door is flanked by two sidelights. Knee braces support the overhang of the main gables. The house appears to be in good condition and unaltered, except for the roofing. It contributes to the neighborhood's historic character.

Although this ca. 1920 bungalow is neither historically nor architecturally significant, it contributes to the historic district by virtue of its age, style, and architectural integrity.

SOURCES OF ABOVE INFORMATION/BIBLIOGRAPHY

Maricopa County Assessor's Records Maricopa County Recorder's Records Phoenix City Directories. Sanborn Insurance Maps.

GEOGRAPHICAL DATA/LEGAL DESCRIPTION/VERBAL BOUNDARY DESCRIPTION

E 15' of Lot 36 and all Lot 37, Chelsea Place.

GENERAL COMMENTS/FUTURE PLANS FOR PROPERTY

HISTORIC PROPERTY NAME F. J. Paine House		COUNTY Maricopa	INVENTORY NO. CSP-31 (C)
COMMON PROPERTY NAME		QUAD/COUNTY MAP Phoenix Quad	
PROPERTY LOCATION-STREET & NO. 41 West Lynwood			
1	SOR'S PARCEL NO. 33-77		
OWNER OF PROPERTY Anthony P. Salvatore	PHONE 254-1042		
STREET & NO./P.O. BOX 41 West Lynwood			
CITY,TOWN STATE Phoenix Arizona	ZIP 85003		
FORM PREPARED BY Gerald A. Doyle & Associates	DATE August 1982		
STREET & NO./P.O. BOX 4331 N. 12th Street	PHONE 264-3082		
CITY,TOWN STATE Phoenix Arizona	ZIP 85014		
PHOTO BY Jeffrey Acker	DATE July 1982		
VIEW Toward SW			
HISTORIC USE Single family residence			
PRESENT USE Single family residence	ACREAGE Less/acre		
ARCHITECT/BUILDER			
CONSTRUCTION/MODIFICATION DATE Constructed ca. 1919	S		

PHYSICAL DESCRIPTION

The one-story, stuccoed bungalow at 41 West Lynwood has a symmetrical facade, which features a very broad, low-pitched gable and two smaller gables at a glazed sun porch and at a porte-cochere. These smaller gables are tucked under the main gabled roof plane rather than joined to it. Extremely slender square columns support these roofs. A low wall surrounding a terrace connects the porch and the porte-cochere. The main gable features a spaced-board ventilator. The porch windows consist of four eight-light casement sashes. The house is in good condition, although the vegetation is overgrown. It contributes to the historic streetscape.

STATEMENT OF CICKLEICANCE (WICTORY			
STATEMENT OF SIGNIFICANCE/HISTORY			
The F. J. Paine House is neither historically nor architecturally significant. Constructed ca. 1919, it was the residence of F. J. Paine, district sales manager for Standard Oil Company, from ca. 1922 until ca. 1929. Because of its age, bungalow style, and architectural integrity, it is a contributing element in the historic district.			
·			
SOURCES OF ABOVE INFORMATION/BIBLIOGRAPHY			
Maricopa County Assessor's Records. Maricopa County Recorder's Records. Phoenix City Directories. Sanborn Insurance Maps.			
GEOGRAPHICAL DATA/LEGAL DESCRIPTION/VERBAL BOUNDARY DESCRIPTION			
Lot 38, Chelsea Place.			
GENERAL COMMENTS/FUTURE PLANS FOR PROPERTY			
This property is in an area designated by the City of Phoenix to receive Community Development Block Grant Funds for rehabilitation.			

Maricopa

HISTORIC PROPERTY NAME James L. & Elsie C. Borah Ho	uso	COUNTY
COMMON PROPERTY NAME	use	Maric QUAD/CO Phoen
PROPERTY LOCATION-STREET & NO 37 West Lynwood	•	
CITY, TOWN/VICINITY OF ASSEST Phoenix 111	ssor's parcel no. -33-78	
OWNER OF PROPERTY Landon L. & Mildred Jarrett	PHONE 840-2611	
STREET & NO./P.O. BOX 5426 East Rockridge Road	·	_
CITY,TOWN STATE Phoenix Arizona	Z1P 85018	/
FORM PREPARED BY Gerald A. Doyle & Associates	DATE August 1982	
STREET & NO./P.O. BOX 4331 North 12th Street	PHONE 264-3082	
CITY,TOWN STATE Phoenix Arizona	Z 1 P 85014	
PHOTO BY Jeffrey Acker	DATE July 1982	
VIEW Toward SE		
HISTORIC USE Single family residence		
PRESENT USE Single family residence	ACREAGE Less/Acre	
ARCHITECT/BUILDER Home Builders, builder		
CONSTRUCTION/MODIFICATION DATE Constructed 1912; modified 19		



INVENTORY NO. CSP-32 (C)

PHYSICAL DESCRIPTION

The one-story, stuccoed bungalow at 37 West Lynwood presents a ponderous facade to the passerby. Its massing connotes stability. A medium-pitched, gabled roof sweeps down with a pronounced bellcast curve to the full-width front porch. Rising from the asphalt-shingled front slope is a decidely heavy-looking gabled dormer, which is stuccoed and features three ventilators--a central, recessed lattice-type and two flanking louver types. The shallow porch has a single, wide bay, the span being supported by great elephantine columns that rest upon stone pedestals. The rubble stonework is particularly notable for its contrasting dark Walapai stone against light mortar and the fluid form of the porch railing as it follows the central steps to the terminating cheek blocks. The front window is distinguished by a large fixed light, flanked by narrow double-hung sashes. The original front door has glazed slots. The bungalow is in fair condition and contributes to the historic character of the streetscape.

The James L. and Elsie C. Borah House is noteworthy for the use of Walapai rock to form the porch walls, cheek blocks, and chimney. The house was constructed ca. 1912 by Home Builders. Dr. James Borah, a prominent dentist, and his wife, Elsie, resided in the house from ca. 1918 until the late 1930s. By virtue of its age, style, and use of rock, the house contributes importantly to the historic district.

SOURCES OF ABOVE INFORMATION/BIBLIOGRAPHY


Arizona Republican, January 5, 1913, 10:3. City of Phoenix Building Permit Records. Maricopa County Assessor's Records. Maricopa County Recorder's Records. Phoenix City Directories. Sanborn Insurance Maps.

GEOGRAPHICAL DATA/LEGAL DESCRIPTION/VERBAL BOUNDARY DESCRIPTION

LOT 39, CHELSEA PLACE.

GENERAL COMMENTS/FUTURE PLANS FOR PROPERTY

			
HISTORIC PROPERTY NAME James Aldrich House			COUNTY Maricopa
COMMON PROPERTY NAME	·		QUAD/COUNT Phoenix (
PROPERTY LOCATION-STREET 33 West Lynwood	& NO.		
CITY, TOWN/VICINITY OF Phoenix		SOR'S PARCEL NO 33-79	1,000
OWNER OF PROPERTY Landon L. & Mildred Ja	rret	PHONE 840-2611	
STREET & NO./P.O. BOX 5426 East Rockridge Ro	ad		THE PARTY OF
CITY,TOWN STATE Phoenix Arizon	na	ZIP 85018	
FORM PREPARED BY Gerald A. Doyle & Assoc	ciates		
STREET & NO./P.O. BOX 4331 North 12th Street		PHONE 264-3082	
CITY, TOWN STATE Phoenix Arizona	a	Z1P 85014	
PHOTO BY Jeffrey Acker		DATE July 1982	
VIEW Toward SW			
HISTORIC USE Single family residence	e		
PRESENT USE Single family residence	e	ACREAGE Less/Acre	
ARCHITECT/BUILDER			
CONSTRUCTION/MODIFICATION Constructed ca. 1914	N DATES	5	The same



INVENTORY NO. CSP-33 (C)

PHYSICAL DESCRIPTION

The prominent, half-timbered cross gables of the James Aldrich House create an impression of a large house. The half-story attic space extends over the wrap-around porch. Paired windows, a louvered ventilator, and curved eave returns are featured in the great gables. A smaller gabled dormer, detailed in a similar manner, projects from the west slope. The roof is covered with flat clay tiles. Further elegance in materials is seen in the buff colored bricks. The brick columns each have a corbelled capital and a narrow recessed panel on each face. Double-hung windows are spanned by segmental arches. The house in in fair condition and is an asset to the neighborhood.

The James Aldrich House is locally noteworthy for its association with prominent rancher, James Aldrich. A native of Illinois, Aldrich came to Phoenix in 1905 and became one of the Salt River Valley's leading ranchers. Additionally, he helped to found Deaconess Hospital (later Good Samaritan Hospital) in 1911 and served on its Board of Directors until his death. Aldrich and his wife, Edda, lived at 33 West Lynwood from the time the bungalow was constructed, ca. 1914, until his death in 1947. The house contributes importantly to the historic district.

SOURCES OF ABOVE INFORMATION/BIBLIOGRAPHY

Maricopa County Assessor's Records. Maricopa County Recorder's Records. Phoenix City Directories. Phoenix Gazette, July 12, 1947, 1:1 Sanborn Insurance Maps.

GEOGRAPHICAL DATA/LEGAL DESCRIPTION/VERBAL BOUNDARY DESCRIPTION

LOT 40, CHELSEA PLACE.

GENERAL COMMENTS/FUTURE PLANS FOR PROPERTY

This property is in an area designated by the City of Phoenix to receive Community Development Block Grant funds for rehabilitation.

HISTORIC PROPERTY NAME COUNTY INVENTORY NO. J.M. Phillipowski House Maricopa CSP-42 (C) COMMON PROPERTY NAME OUAD/COUNTY MAP Phoenix Quad PROPERTY LOCATION-STREET & NO. 20 West Willetta ASSESSOR'S PARCEL NO. 111-33-88 CITY, TOWN/VICINITY OF Phoenix OWNER OF PROPERTY PHONE Waschco Phoenix STREET & NO./P.O. BOX 3550 N. Central Ave., #1230 CITY. TOWN ZIP STATE 85012 Phoenix Arizona FORM PREPARED BY DATE August 1982 Gerald A. Doyle & Associates STREET & NO./P.O. BOX PHONE 4331 N. 12th Street 264-3082 CITY, TOWN STATE ZIP 85014 Phoenix Arizona PHOTO BY DATE July 1982 Jeffrey Acker VIEW Toward NE HISTORIC USE Single family residence ACREAGE PRESENT USE Multi-family residence Less/acre ARCHITECT/BUILDER CONSTRUCTION/MODIFICATION DATES Constructed ca. 1913; modified 1947,

PHYSICAL DESCRIPTION

The one-story, stuccoed brick bungalow of J.M. Phillipowski is basically rectangular in plan, with a shallow wing at the west side near the rear and a three-bay front porch. The east bay of the front porch extends beyond the side of the house and has been enclosed as an apartment. A sweeping gabled roof shelters the whole house, including the front porch. Offset gables at the porch extension and the west wing lend a sense of depth to the otherwise flat side facades. A gabled dormer with a latticed ventilator and decorative bargeboards springs from the front slope of the main roof. The square, masonry porch columns are devoid of any detailing and blend with the walls above. The original rectangular windows are the one-over-one, double-hung type. Glazed slots pierce the flush plane of the interesting front door. The house is well-kept and in good condition. The only exterior alterations at the front facade are the asphalt shingles and porch infill. The interior has been divided as apartments. The Phillipowski House contributes to the historic neighborhood.

		•	
STATEMENT OF SI	IGNIFICANCE/HISTORY		
historic distri 1913, the house	ict by virtue of its early age was one of the first built ne house from ca. 1913 until	t significant, it contributes to the ge and bungalow style. Constructed ca. in Chelsea Place. J.M. Phillipowski, ca. 1917, was a reporter for the Arizon	1
			İ
		•	
SOURCES OF ABOV	E INFORMATION/BIBLIOGRAPHY		
Maricopa County			
			,
GEOGRAPHICAL DA	ATA/LEGAL DESCRIPTION/VERBAL I	BOUNDARY DESCRIPTION	į
LOT 49, CHELSEA	PLACE.		
25,150.41	20 /81/TUDE DA ANG SOO DOORS TH		
GENERAL COMMENT	S/FUTURE PLANS FOR PROPERTY		
	•	•	
		•	i

HISTORIC PROPERTY NAME COUNTY INVENTORY NO. Frank M. Mosshammer House Maricopa CSP-43 (C) COMMON PROPERTY NAME OUAD/COUNTY MAP Phoenix Quad PROPERTY LOCATION-STREET & NO. 22 West Willetta CITY, TOWN/VICINITY OF Phoenix ASSESSOR'S PARCEL NO. 111-33-89 OWNER OF PROPERTY PHONE Joyce, Rob B. & Debra Siegel STREET & NO. /P.O. BOX 8744 E. Bonnie Rose CITY, TOWN ZIP STATE Scottsdale 85253 Arizona FORM PREPARED BY DATE August 1982 Gerald A. Doyle & Associates STREET & NO./P.O. BOX PHONE 4331 N. 12th Street 264-3082 CITY, TOWN STATE ZIP Phoenix 85014 Arizona PHOTO BY DATE August 1982 Jeffrey Acker VIEW Toward NE HISTORIC USE Single family residence ACREAGE PRESENT USE Single family residence (rental) Less/acre ARCHITECT/BUILDER CONSTRUCTION/MODIFICATION DATES Constructed ca. 1919

PHYSICAL DESCRIPTION

The basic rectangular plan of the Frank M. Mosshammer House is made more interesting (particularly in elevation) by an offset front porch that not only extends east as a porte cochere, but also wraps around the east side to form a glassed-in sun room. The one-story, stuccoed house is covered by an asphalt-shingled, gabled roof. The low-pitched front gables feature wood shingles and narrow latticed ventilators. The rooms are lighted by wide one-over-one, double-hung windows set in plain segmental-arched openings with projecting sills. The front door is exceedingly wide with a large, single, rectangular glass light. The lack of major intrusions qualify this bungalow as a contributing structure in the historic district. The Mosshammer House is in fair condition and is fairly kept.

STATEMENT OF SIGNIFICANCE/HISTORY
Although the Frank M. Mosshammer House is not significant, it contributes to the historic district by virtue of its age, style, and architectural integrity. The house was constructed ca. 1919 for Frank M. Mosshammer, a salesperson for E.J. Bennett Company and later secretary/treasurer of the Griffen-Bennett Realty Company.
SOURCES OF ABOVE INFORMATION/BIBLIOGRAPHY
Maricopa County Assessor's Records.
Maricopa County Recorder's Records. Phoenix City Directories.
Sanborn Insurance Maps.
GEOGRAPHICAL DATA/LEGAL DESCRIPTION/VERBAL BOUNDARY DESCRIPTION
LOT 50, CHELSEA PLACE.
GENERAL COMMENTS/FUTURE PLANS FOR PROPERTY

HISTORIC PROPERTY NAME			COUNTY	INVENTORY NO.
Emmett D. Welch House			Maricopa	CSP-44 (C)
COMMON PROPERTY NAME			QUAD/COUNTY MAP Phoenix Quad	·
PROPERTY LOCATION-STREET 26 West Willetta	ε NO.	•		ू के दे विकास
CITY, TOWN/VICINITY OF Phoenix		OR'S PARCEL NO. 1-33-90		
OWNER OF PROPERTY George H. & Vivian D. Fr	iend	PHONE 252-9190	× ·	
STREET & NO./P.O. BOX 26 West Willetta				
CITY, TOWN STATE Phoenix Arizon	ıa	ZIP 85003	/	
FORM PREPARED BY Gerald A. Doyle & Associ		DATE August 1982		
STREET & NO./P.O. BOX 4331 N. 12th Street		PHONE 264-3082		
CITY, TOWN STATE Phoenix Arizon	ıa	ZIP 85014		
PHOTO BY Jeffrey Acker		DATE July 1982		
VIEW Toward NW		·	V	
HISTORIC USE Single family residence				
PRESENT USE Single family residence		ACREAGE Less/acre		
ARCHITECT/BUILDER				
CONSTRUCTION/MODIFICATION Constructed ca. 1913	DATES			*

PHYSICAL DESCRIPTION

The one-and-a-half story, stuccoed brick bungalow of Emmett D. Welch at 26 West Willetta has a rectangular floor plan and a front porch that extends beyond and wraps part-way around the sides of the house. The porch extension on the east forms a porte cochere, which is covered by an offset gabled roof. The medium-pitched, asphalt-shingled major gabled roof has a large gabled dormer on its front slope and large shed dormer on its rear slope. These dormers feature wood-shingle siding and decoratively cut, flaired barge boards and rafters. A pair of double-hung windows in the front dormer light the attic room. A lattice ventilator is at the apex of the gable. Combination wood posts on masonry piers support the porch roof. The stuccoed walls are Umpainted except for the window sills and the belt course. The rectangular livingroom window consists of three one-over-one, double-hung sashes. The only exterior intrusions visible are the metal awning attached to the front dormer windows and the asphalt shingles. The Welch House is in good condition and is fairly maintained. It is a contributing element of the historic streetscape.

STATEMENT OF SIGNIFICANCE/HISTORY
The Emmett D. Welch House is noteworthy as one of the earliest houses built in Chelsea Place. It was constructed ca. 1912 for Emmett D. Welch, an employee of the Arizona Eastern Railroad Company. Because of its early age, style, and architectural integrity, the house contributes to the character of the historic district.
SOURCES OF ABOVE INFORMATION/BIBLIOGRAPHY
Maricopa County Assessor's Records. Maricopa County Recorder's Records. Phoenix City Directories. Sanborn Insurance Maps.
GEOGRAPHICAL DATA/LEGAL DESCRIPTION/VERBAL BOUNDARY DESCRIPTION
LOT 51, CHELSEA PLACE.
GENERAL COMMENTS/FUTURE PLANS FOR PROPERTY

HISTORIC PROPER Maurice and Pau		ouse	COUNTY Maricopa	INVENTORY NO. CSP-45 (C)
COMMON PROPERTY Unification Chu			QUAD/COUNTY MAP Phoenix Quad	
PROPERTY LOCATI 30 West Willett		•		
CITY, TOWN/VICIN Phoenix	ITY OF ASSES	SOR'S PARCEL NO 11-33-091		
OWNER OF PROPER Assn. Unificati				
STREET & NO./P. 30 West Willett			1	
CITY,TOWN Phoenix	STATE Arizona	Z1P 85003		
FORM PREPARED B Gerald A. Doyle	& Associates	DATE August 1982		
STREET & NO./P. 4331 N. 12th St		PHONE 264-3082		
CITY, TOWN Phoenix	STATE Arizona	ZIP 85014		
PHOTO BY Jeffrey Acker		DATE July 1982		
VIEW Toward NE				
HISTORIC USE Single Family r	esidence			
PRESENT USE Church and resi	dence	ACREAGE Less/acre		
ARCHITECT/BUILD	ER			
CONSTRUCTION/MO Constructed ca.				

PHYSICAL DESCRIPTION

The tall, one-story, stuccoed brick bungalow at 30 West Willetta is rectangular in plan and is sheltered by a high, sweeping gable roof whose ridge is parallel to the street. The full-length porch, which is covered by the main roof, extends beyond the east side of the house. From the front slope of the roof emerges a three-bay, lattice-ventilated shed dormer. Narrow wood siding covers the great gables, each of which is pierced by a small three-casement window and by a lattice ventilator at the apex. Unique turned-up lintels at the segmental arches decorate the window openings. Projecting sills, a belt course, and decorative column caps painted in contrasting color further enhance the masonry. The first floor windows have one-over-one, double-hung sashes. The house is in good condition and is fairly maintained. The only intrusive elements are the rolled, tarpaper roofing, partial infill of the front porch, and small metal awnings on two west windows. This house contributes to the character of the historic neighborhood.

STATEMENT OF SIGNIFICANCE/HISTORY	
Although the house at 30 West Willetta, constructed ca. 1918, is not significant interpolated to the historic district by virtue of its age, style, and architectural integrity. The house was originally owned by Maurice and Pam. O'Neill. Pauline O'Neill served as secretary of the Civic League.	
SOURCES OF ABOVE INFORMATION/BIBLIOGRAPHY	
Arizona Republican, March 22, 1925, Sec. 2, 1:5. City of Phoenix Building Permit Records. Maricopa County Assessor's Records. Maricopa County Recorder's Records. Phoenix City Directories. Sanborn Insurance Maps.	
GEOGRAPHICAL DATA/LEGAL DESCRIPTION/VERBAL BOUNDARY DESCRIPTION	
LOT 52 & E2 LOT 53, CHELSEA PLACE.	
GENERAL COMMENTS/FUTURE PLANS FOR PROPERTY	
GENERAL CUMMENIS/FUTURE PLANS FOR PROPERTY	
. *	

HISTORIC PROPERTY NAME		COUNTY	INVENTORY NO
		Maricopa	CSP-46 (S)
COMMON PROPERTY NAME		QUAD/COUNTY MAP	
		Phoenix Quad	
PROPERTY LOCATION-STREET	8 NO.		
38 West Willetta	*		
,	ASSESSOR'S PARCE	NO.	
Phoenix	111-33-92	11/10	N. Indiana
OWNER OF PROPERTY Easter	Seal PHONE	المستوفية	
Society for Crippled Chil			
STREET & NO./P.O. BOX			
702 N. 1st Street			
CITY, TOWN STATE	ZIP		
Phoenix Arizon	na 85004		
FORM PREPARED BY	DATE		
Gerald A. Doyle & Associa	tes August	1982	
STREET & NO./P.Q. BOX	PHONE		
4331 N. 12th Street	264-3082		
CITY, TOWN STATE	ZIP		
Phoenix Arizon	a 85014		
PHOTO BY	DATE		
Jeffrey Acker	July 19	32	
VIEW			
Toward NW			
HISTORIC USE			
Single family residence			
PRESENT USE	ACREAGE		
Single family residence	Less/act	e	
ARCHITECT/BUILDER			
Home Builders, builder			-
CONSTRUCTION/MODIFICATION	DATES	25	
Constructed 1912; modifie			

PHYSICAL DESCRIPTION

The one-story, gray brick house at 38 West Willetta is the finest Craftsman Bungalow in the Roosevelt Neighborhood. The extraordinary carpentry details at the sweeping porch and the cobblestone porch rails and buttresses are reminiscent of the work of the Pasedena architects Greene and Greene. The multi-gabled bungalow is distinguished by artfully intersecting and overlapping gables. The original roofing has been replaced by asphalt shingles. While the exterior walls are made of dark gray brick with deeply raked black mortar joints, the front and east gables are covered with stucco. A rectangular louvered ventilator is the only feature in the front gable. A tall, yet stout, brick chimney emerges from the roof, centered on the east gable. The eaves of the porch reach down to within about six feet of the ground. The open porch gable features fine joinery in the form of lap joints at the cross beam, collar tie, and queen posts and brackets resting on the cobblestone piers. The house is in good condition and fairly kept, but the landscaping has been allowed to overgrow the front. The exterior has retained its architectural integrity, except for the asphalt-shingles.

The house at 38 West Willetta, constructed in 1912 by Home Builders, is the best example of a Craftsman Bungalow in the Roosevelt Neighborhood. Its cobblestone porch wall and buttresses, dark grey walls with black mortar joints, and interior woodwork are reminiscent of the work of Pasadena architects Greene and Greene and demonstrate a conscious effort to achieve the Craftsman ideal. The massing of the roofs, the play of shadow and light on surfaces, and the exquisite use of natural materials qualifies this house to be compared with the best Craftsman Bungalows of California, from whence this style was imported to Phoenix.

The Craftsman style, which developed out of the British Arts and Crafts movement of the early 20th Century and was popularized in the United States by Gustav Stickley, emphasized simplicity and the use of natural materials to make the bungalow a harmonious part of the grounds surrounding it. Because of its locally outstanding Craftsman features, and its early age, this bungalow appears individually eligible for the National Register.

SOURCES OF ABOVE INFORMATION/BIBLIOGRAPHY

Arizona Republican, October 27, 1912, 7:1-2.

City of Phoenix Building Permit Records.

Maricopa County Assessor's Records.

Maricopa County Recorder's Records.

Phoenix City Directories.

Sanborn Insurance Maps.


Winter, Robert. The California Bungalow. Los Angeles: Hennessey & Ingalls, Inc., 1980.

GEOGRAPHICAL DATA/LEGAL DESCRIPTION/VERBAL BOUNDARY DESCRIPTION

W2 OF LOT 53 & ALL LOT 54, CHELSEA PLACE.

GENERAL COMMENTS/FUTURE PLANS FOR PROPERTY

HISTORIC PROPER	RTY NAME		COUNTY Maricopa
COMMON PROPERTY	NAME		QUAD/COUNTY MAP Phoenix Quad
PROPERTY LOCAT	ON-STREET & NO.		35
CITY,TOWN/VICIN Phoenix	IITY OF ASSES	SOR'S PARCEL NO. 111-33-93	
OWNER OF PROPER and Michelle Me	RTY Michael V. Cracken	PHONE	
STREET & NO./P. 42 West Willet			
CITY,TOWN Phoenix	STATE Arizona	Z1P 85003	<u> </u>
FORM PREPARED E Gerald A. Doyle	& Associates	DATE August 1982	
STREET & NO./P. 4331 N. 12th St		PHONE 264-3082	
CITY, TOWN Phoenix	STATE Arizona	Z1P 85014	
PHOTO BY Jeffrey Acker		DATE July 1982	
VIEW Toward NE			
HISTORIC USE Single family 1	esidence		
PRESENT USE Single family r		ACREAGE Less/acre	
ARCHITECT/BUILD			2
	DIFICATION DATE: 1920; modified		≈ 2.



INVENTORY NO.

CSP-47 (C)

PHYSICAL DESCRIPTION

The one-story, natural brick bungalow at 42 West Willetta is rectangular in plan with a front porch set toward the east end and wrapping around the east side. The gabled porch roof intersects the main asphalt-shingled, gabled roof. The masonry work is remarkable for the artistic patters created by different colored bricks. The walls rest on a concrete foundation that creates a visual platform for the house. The rectangular masonry openings contain white-painted double-hung windows. The house has recently been remodeled in a manner indicating great care and planning; however, the changes made have compromised the historic architectural integrity of the bungalow. A band of diagonal wood siding has been added to the wood shingled porch gable at the lower margin. The east portion of the porch has been filled in with horizontal wood siding. Tall louvered shutters flank the new front door. A front window has been replaced with a fixed stained glass window. A striped canvas awning supported on iron spears shades the large front window. A flat-roofed carport has been attached to the west side of the house. The yard has been landscaped with currently popular plant species, railroad ties, and brick pavers. The house is in excellent condition and is very well maintained, but its original character has been obscured by the recent alterations. It does, nonetheless, contribute to the historic streetscape in terms of general shape, massing and materials.

•• •	SIGNIFICANCE/HISTORY	
	nouse at 42 West Willetta, constructed ca. 1920, is not significant, s to the historic district as a result of its age, massing, and	
URCES OF ABO	VE INFORMATION/BIBLIOGRAPHY	
aricopa Count noenix City D anborn Insura		
OCBABILICAL D	ATA/LEGAL DESCRIPTION/VERRAL POUNDARY DESCRIPTION	
	ATA/LEGAL DESCRIPTION/VERBAL BOUNDARY DESCRIPTION	 ,
	•	ريد دون ا
	•	ويستسيع
	•	
	•	
	•	
T 55, CHELSE	•	
T 55, CHELSE	ZA PLACE.	
OT 55, CHELSE	ZA PLACE.	
OT 55, CHELSE	ZA PLACE.	
OT 55, CHELSE	ZA PLACE.	

. .

HISTORIC PROPERTY NAME			COUNTY	INVENTORY NO.
			Maricopa	CSP-48 (C)
COMMON PROPERTY NAME			QUAD/COUNTY MAP	
			Phoenix Quad	
PROPERTY LOCATION-STREET	ε NO.			
48 West Willetta	1400500			274
CITY,TOWN/VICINITY OF Phoenix	111-	OR'S PARCEL NO. -33-94		
OWNER OF PROPERTY Courtney B. Phillips II	ı	PHONE		
STREET & NO./P.O. BOX 48 West Willetta				
CITY, TOWN STATE Phoenix Arizo		Z1P 85003		
FORM PREPARED BY		DATE	1.2	
Gerald A. Doyle & Assoc	iates	August 1982	Leg	
STREET & NO./P.O. BOX	F	HONE		
4331 N. 12th Street		264-3082	100	
CITY, TOWN STATE		ZIP	A Comment of the Comm	
Phoenix Arizo	na	85014		
PHOTO BY Jeffrey Acker		DATE July 1982		
VIEW Toward NW				
HISTORIC USE Single family residence			*	
PRESENT USE		ACREAGE		
Multi family residence		Less/acre		F
ARCHITECT/BUILDER				
CONSTRUCTION/MODIFICATION Constructed ca. 1925	N DATES			

PHYSICAL DESCRIPTION

The one-and-a-half story, painted brick bungalow at 48 West Willetta has a large rectangular floor plan and a simple asphalt-shingled gabled roof, whose ridge is perpendicular to the street. A wide porch extends beyond the front of the house to the east. The great gable features two large windows (an evaporative cooler is mounted in one), decorative trim that forms rectilinear patterns on the stuccoed gable, kneebraces, and a collar beam with four queen posts at the plane of the jigsaw barge board. Square brick columns with banded capitals support the gabled porch roof. The rectangular masonry openings are enhanced by turned-down lintels and projecting sills. The two large front windows each contain four casement sashes with four-over-one lights. Double-hung windows are found throughout. Both wood and masonry trim details are painted in a color contrasting with the light walls. The house is in good condition and is well maintained. Except for the asphalt shingles, evaporative cooler, and, perhaps, the existing color scheme, the house retains its architectural integrity. Two trees, planted near the house and flanking the entry sidewalk, obscure the interesting front gable.

STATEMENT OF SIGNIFICANCE/HISTORY	
Although the house at 48 West Willetta is not historic district by virtue of its age, style house was constructed ca. 1925.	
OURCES OF ABOVE INFORMATION/BIBLIOGRAPHY	
·	
Maricopa County Assessor's Records. Maricopa County Recorder's Records. Phoenix City Directories. Sanborn Insurance Maps.	
Janborn Insulance Maps.	
EOGRAPHICAL DATA/LEGAL DESCRIPTION/VERBAL BOUN	IDARY DESCRIPTION
LOT 56, CHELSEA PLACE.	;
CHERAL COMMENTS / FUTURE OLANG FOR REARING	·
ENERAL COMMENTS/FUTURE PLANS FOR PROPERTY	
•	

HISTORIC PROPERTY NAME			COUNTY	INVENTORY NO.
Walter R. Seavey House			Maricopa	CSP-49 (C)
COMMON PROPERTY NAME			QUAD/COUNTY MAP Phoenix Quad	
PROPERTY LOCATION-STREET 50 West Willetta	& NO.			
CITY, TOWN/VICINITY OF Phoenix		SOR'S PARCEL NO 33-95		
OWNER OF PROPERTY William B. & Gayle L. Sto	eele	PHONE 939-2328		
STREET & NO./P.O. BOX 8520 N. 49th Lane			,	Wile and the second
CITY, TOWN STATE Glendale Arizona	3	Z1P 85302	4.5	
FORM PREPARED BY Gerald A. Doyle & Associa	ates	DATE August 1982	i .	
STREET & NO./P.O. BOX 4331 N. 12th Street		PHONE 264-3082		
CITY, TOWN STATE Phoenix Arizons	3	ZIP 85014		
PHOTO BY Jeffrey Acker		DATE July 1982		
VIEW Toward NE				
HISTORIC USE Single family residence				
PRESENT USE Duplex		ACREAGE Less/acre		
ARCHITECT/BUILDER				The same of the sa
CONSTRUCTION/MODIFICATION Constructed ca. 1919	DATES	5		
D.W.C. 1.041 D.C. 0.01				

PHYSICAL DESCRIPTION

The house at 50 West Willetta exhibits many characteristics of the Craftsman Bungalow style, yet its roof form seems incongruous to that style. The walls of this rectangular house are made of red brick and the south and east walls have clinker bricks scattered liberally among the common bricks. Masonry openings are spanned by segmental arches. Most windows are the one-over-one, double-hung type, but the primary front window consists of four casement sashes, each with six lights above one. The small front porch has a rail built of bricks laid in a manner that appears ruined or falling down. The two corner brick columns appear too slender for this porch. The extremely low-pitched hipped roofs have asphalt shingles and rolled eaves that are an attempt to replicate thatch. Although the porch roof has rolled eaves it is virtually flat. If the roofs and the porch are indeed original features, they are unsuccessful attempts to create a rustic English cottage executed in the Craftsman style. If the house has been externally altered, its stylistic integrity has been lost. The scale and materials of this house, nonetheless, do contribute to the historic character of the neighborhood.

STATEMENT OF SIGNIFICANCE/HISTORY	
Although the Walter R. Seavey House is not historically nor architectusignificant, it contributes to the historic district by virtue of its and materials. The house was constructed ca. 1919 and was originally Walter R. Seavey, an insurance agent.	scale, setting,
SOURCES OF ABOVE INFORMATION/BIBLIOGRAPHY	
City of Phoenix Building Permit Records. Maricopa County Assessor's Records. Maricopa County Recorder's Records. Phoenix City Directories. Sanborn Insurance Maps.	
CECCEARULCAL DATA (LEGAL DECCRIPTION (VERBAL DOUNDARY DECCRIPTION	
GEOGRAPHICAL DATA/LEGAL DESCRIPTION/VERBAL BOUNDARY DESCRIPTION	
LOT 57, CHELSEA PLACE.	
GENERAL COMMENTS/FUTURE PLANS FOR PROPERTY	
GENERAL COMMENTS/TOTORE FEATS FOR PROFERIT	


PROPERTY LOCATION-STREET & NO. 56 West Willetta CITY, TOWN/VICINITY OF Phoenix Phoenix OWNER OF PROPERTY George Miraval, Jr. STREET & NO. /P.O. BOX 56 West Willetta CITY, TOWN STATE ZIP Phoenix Arizona 85003 FORM PREPARED BY Gerald A. Doyle & Associates August 1982 STREET & NO. /P.O. BOX 4331 North 12th Street Phoenix Arizona Roll CITY, TOWN STATE ZIP Phoenix Arizona 85003 FORM PREPARED BY Gerald A. Doyle & Associates August 1982 CITY, TOWN STATE ZIP PHONE 4331 North 12th Street Phoenix Arizona Roll PHOTO BY Jeffrey Acker July 1982 VIEW Toward NE HISTORIC USE Single family residence PRESENT USE ACREAGE Multi-family residence Less/Acre				
COMMON PROPERTY NAME PROPERTY LOCATION-STREET & NO. 56 West Willetta CITY,TOWN/VICINITY OF ASSESSOR'S PARCEL NO. Phoenix Arizona Phone CITY,TOWN STATE Arizona 85003 FORM PREPARED BY Gerald A. Doyle & Associates August 1982 STREET & NO./P.O. BOX 4331 North 12th Street 264-3082 CITY,TOWN STATE AUgust 1982 CITY,TOWN Arizona 85014 Phoenix Arizona 85014 CITY,TOWN Arizona 85014 Phoenix Arizona 85014 CITY,TOWN Arizona 85014 CONSTRUCTION/MODIFICATION DATES	HISTORIC PROPERTY NAME			1
PROPERTY LOCATION-STREET & NO. 56 West Willetta CITY,TOWN/VICINITY OF ASSESSOR'S PARCEL NO. Phoenix OWNER OF PROPERTY George Miraval, Jr. STREET & NO./P.O. BOX 56 West Willetta CITY,TOWN STATE ZIP Phoenix Arizona 85003 FORM PREPARED BY Gerald A. Doyle & Associates August 1982 STREET & NO./P.O. BOX 4331 North 12th Street 264-3082 CITY,TOWN STATE ZIP Gerald A. Toyle & Associates August 1982 STREET & NO./P.O. BOX 4331 North 12th Street 264-3082 CITY,TOWN STATE ZIP Phoenix Arizona 85014 PHOTO BY Jeffrey Acker DATE July 1982 VIEW TOWARD NE HISTORIC USE Single family residence PRESENT USE Multi-family residence ACREAGE Less/Acre ARCHITECT/BUILDER CONSTRUCTION/MODIFICATION DATES				CSP-50 (C)
PROPERTY LOCATION-STREET & NO. 56 West Willetta CITY, TOWN/VICINITY OF ASSESSOR'S PARCEL NO. Phoenix OWNER OF PROPERTY George Miraval, Jr. STREET & NO./P.O. BOX 56 West Willetta CITY, TOWN STATE ZIP Phoenix Arizona 85003 FORM PREPARED BY Gerald A. Doyle & Associates August 1982 STREET & NO./P.O. BOX 4331 North 12th Street 264-3082 CITY, TOWN STATE ZIP Phone 4331 North 12th Street 264-3082 CITY, TOWN Arizona 85014 PHOTO BY Jeffrey Acker VIEW Toward NE HISTORIC USE Single family residence PRESENT USE Multi-family residence ACREAGE Less/Acre ACREAGE Less/Acre ACREAGE Less/Acre ACREAGE Less/Acre ACREAGE Less/Acre ACREAGE CONSTRUCTION/MODIFICATION DATES	COMMON PROPERTY NAME			
56 West Willetta CITY,TOWN/VICINITY OF Phoenix Phoenix Phone CITY,TOWN STATE ZIP Phoenix Arizona 85003 FORM PREPARED BY Gerald A. Doyle & Associates August 1982 STREET & NO./P.O. BOX 4331 North 12th Street 264-3082 CITY,TOWN STATE August 1982 STREET & NO./P.O. BOX 4331 North 12th Street 264-3082 CITY,TOWN STATE ZIP Phoenix Arizona 85014 PHOTO BY Jeffrey Acker July 1982 VIEW Toward NE HISTORIC USE Single family residence PRESENT USE Multi-family residence ARCHITECT/BUILDER CONSTRUCTION/MODIFICATION DATES			Phoenix Quad	
CITY,TOWN/VICINITY OF Phoenix OWNER OF PROPERTY George Miraval, Jr. STREET & NO./P.O. BOX 56 West Willetta CITY,TOWN STATE ZIP Phoenix Arizona 85003 FORM PREPARED BY Gerald A. Doyle & Associates August 1982 STREET & NO./P.O. BOX 4331 North 12th Street 264-3082 CITY,TOWN STATE ZIP Phone Associates August 1982 STREET & NO./P.O. BOX 4331 North 12th Street 264-3082 CITY,TOWN STATE ZIP Phoenix Arizona 85014 PHOTO BY Jeffrey Acker DATE July 1982 VIEW Toward NE HISTORIC USE Single family residence PRESENT USE Multi-family residence ACREAGE Multi-family residence ACREAGE Multi-family residence CONSTRUCTION/MODIFICATION DATES		ε NO.		
Phoenix 111-33-096 OWNER OF PROPERTY George Miraval, Jr. STREET & NO./P.O. BOX 56 West Willetta CITY,TOWN STATE 85003 FORM PREPARED BY Arizona 85003 FORM PREPARED BY August 1982 STREET & NO./P.O. BOX 4331 North 12th Street 264-3082 CITY,TOWN STATE August 1982 STREET & NO./P.O. BOX 4331 North 12th Street 264-3082 CITY,TOWN STATE Phoenix Arizona 85014 PHOTO BY Jeffrey Acker July 1982 VIEW Toward NE HISTORIC USE Single family residence PRESENT USE ACREAGE Less/Acre Multi-family residence Less/Acre ARCHITECT/BUILDER CONSTRUCTION/MODIFICATION DATES				
George Miraval, Jr. STREET & NO./P.O. BOX 56 West Willetta CITY,TOWN STATE ZIP Phoenix Arizona 85003 FORM PREPARED BY Gerald A. Doyle & Associates August 1982 STREET & NO./P.O. BOX 4331 North 12th Street 264-3082 CITY,TOWN STATE ZIP Phoenix Arizona 85014 PHOTO BY Jeffrey Acker July 1982 VIEW Toward NE HISTORIC USE Single family residence PRESENT USE ACREAGE Multi-family residence Less/Acre ARCHITECT/BUILDER CONSTRUCTION/MODIFICATION DATES	Phoenix	ASSESSOR'S PARCEL NO 111-33-096		
STREET & NO./P.O. BOX 56 West Willetta CITY,TOWN STATE ZIP Phoenix Arizona 85003 FORM PREPARED BY Gerald A. Doyle & Associates August 1982 STREET & NO./P.O. BOX PHONE 4331 North 12th Street 264-3082 CITY,TOWN STATE ZIP Phoenix Arizona 85014 PHOTO BY Jeffrey Acker July 1982 VIEW Toward NE HISTORIC USE Single family residence PRESENT USE Multi-family residence Less/Acre ARCHITECT/BUILDER CONSTRUCTION/MODIFICATION DATES		PHONE		
Toward NE HISTORIC USE Single family residence PRESENT USE Multi-family residence ARCHITECT/BUILDER CITY, TOWN STATE August 1982 ASTATE August 1982 ASSOciates August 1982 DATE August 1982 PHONE 264-3082 CITY, TOWN STATE Arizona 85014 PHOTO BY DATE July 1982 VIEW Toward NE HISTORIC USE Single family residence PRESENT USE Multi-family residence Less/Acre ARCHITECT/BUILDER CONSTRUCTION/MODIFICATION DATES	George Miraval, Jr.			
CITY, TOWN STATE ZIP Phoenix Arizona 85003 FORM PREPARED BY Gerald A. Doyle & Associates August 1982 STREET & NO./P.O. BOX PHONE 4331 North 12th Street 264-3082 CITY, TOWN STATE Arizona 85014 PHOTO BY Jeffrey Acker July 1982 VIEW Toward NE HISTORIC USE Single family residence PRESENT USE Multi-family residence Less/Acre ARCHITECT/BUILDER CONSTRUCTION/MODIFICATION DATES	STREET & NO./P.O. BOX 56 West Willetta			
Phoenix Arizona 85003 FORM PREPARED BY Gerald A. Doyle & Associates August 1982 STREET & NO./P.O. BOX PHONE 264-3082 CITY, TOWN STATE Phoenix Arizona 85014 PHOTO BY Jeffrey Acker July 1982 VIEW Toward NE HISTORIC USE Single family residence PRESENT USE Multi-family residence Less/Acre ARCHITECT/BUILDER CONSTRUCTION/MODIFICATION DATES		710		
FORM PREPARED BY Gerald A. Doyle & Associates STREET & NO./P.O. BOX 4331 North 12th Street CITY, TOWN Phoenix Arizona BATE 264-3082 CITY, TOWN Phoenix Arizona BATE July 1982 VIEW Toward NE HISTORIC USE Single family residence PRESENT USE Multi-family residence ACREAGE Less/Acre ARCHITECT/BUILDER CONSTRUCTION/MODIFICATION DATES				
Gerald A. Doyle & Associates August 1982 STREET & NO./P.O. BOX PHONE 264-3082 CITY.TOWN STATE 71P Phoenix Arizona 85014 PHOTO BY Jeffrey Acker July 1982 VIEW Toward NE HISTORIC USE Single family residence ACREAGE Less/Acre ARCHITECT/BUILDER CONSTRUCTION/MODIFICATION DATES			1000	
STREET & NO./P.O. BOX 4331 North 12th Street CITY.TOWN Phoenix Arizona STATE Phoenix Arizona BSO14 PHOTO BY Jeffrey Acker VIEW Toward NE HISTORIC USE Single family residence PRESENT USE Multi-family residence ACREAGE ARCHITECT/BUILDER CONSTRUCTION/MODIFICATION DATES		ciates August 1982	W gerre	
4331 North 12th Street CITY, TOWN Phoenix Arizona B5014 PHOTO BY Jeffrey Acker VIEW Toward NE HISTORIC USE Single family residence PRESENT USE Multi-family residence ARCHITECT/BUILDER CONSTRUCTION/MODIFICATION DATES				
PHOTO BY Jeffrey Acker VIEW Toward NE HISTORIC USE Single family residence PRESENT USE Multi-family residence ARCHITECT/BUILDER CONSTRUCTION/MODIFICATION DATES	4331 North 12th Street	264-3082		
PHOTO BY Jeffrey Acker VIEW Toward NE HISTORIC USE Single family residence PRESENT USE Multi-family residence ARCHITECT/BUILDER CONSTRUCTION/MODIFICATION DATES	CITY.TOWN STATE	71P		
Jeffrey Acker VIEW Toward NE HISTORIC USE Single family residence PRESENT USE Multi-family residence ACREAGE Less/Acre ARCHITECT/BUILDER CONSTRUCTION/MODIFICATION DATES	Phóenix Arizon	a 85014		
Jeffrey Acker VIEW Toward NE HISTORIC USE Single family residence PRESENT USE Multi-family residence ARCHITECT/BUILDER CONSTRUCTION/MODIFICATION DATES	PHOTO BY	DATE		
Toward NE HISTORIC USE Single family residence PRESENT USE Multi-family residence ARCHITECT/BUILDER CONSTRUCTION/MODIFICATION DATES	Jeffrey Acker			
HISTORIC USE Single family residence PRESENT USE Multi-family residence ARCHITECT/BUILDER CONSTRUCTION/MODIFICATION DATES	VIEW			
Single family residence PRESENT USE Multi-family residence ACREAGE Less/Acre ARCHITECT/BUILDER CONSTRUCTION/MODIFICATION DATES	Toward NE			
PRESENT USE Multi-family residence ARCHITECT/BUILDER CONSTRUCTION/MODIFICATION DATES ACREAGE Less/Acre	HISTORIC USE			
Multi-family residence Less/Acre ARCHITECT/BUILDER CONSTRUCTION/MODIFICATION DATES	Single family residence	9		
ARCHITECT/BUILDER CONSTRUCTION/MODIFICATION DATES	PRESENT USE	1		
CONSTRUCTION/MODIFICATION DATES	Multi-family residence	Less/Acre		
	ARCHITECT/BUILDER			
Const. ca. 1919; modified 1930,1955,1967				
	Const. ca. 1919; modif	ied 1930,1955,1967		

PHYSICAL DESCRIPTION

The one-story house at 56 West Willetta appears to have been altered so extensively that its architectural character has been compromised. Natural brick wainscotting was added to the exterior stuccoed wall, and the porch columns also were completely veneered. Fascia boards were added at the eaves. A shed-roofed carport was attached to the east side.

STATEMENT OF SIGNIFICANCE/HISTORY
The architectural integrity of the house at 56 West Willetta has been compromised through numerous modifications. Nevertheless, the house continues to contribute to the historic district as a result of its general architectural lines, scale, and setting.
SOURCES OF ABOVE INFORMATION/BIBLIOGRAPHY
City of Phoenix Building Permit Records. Maricopa County Assessor's Records. Maricopa County Recorder's Records. Phoenix City Directories. Sanborn Insurance Maps.
Samborn Insurance maps.
GEOGRAPHICAL DATA/LEGAL DESCRIPTION/VERBAL BOUNDARY DESCRIPTION
LOT 58 & E2 LOT 59, CHELSEA PLACE.
GENERAL COMMENTS/FUTURE PLANS FOR PROPERTY

HISTORIC PROPER				COUNTY Maricopa
W. J. Jamieson 1 COMMON PROPERTY	QUAD/COUNTY MAP Phoenix Quad			
PROPERTY LOCATI 60 West Willett		NO.		
CITY,TOWN/VICIN Phoenix		SSESS 111	OR'S PARCEL -33-097	NO.
OWNER OF PROPER Kay A. & James	TY Del Rogers		PHONE	
STREET & NO./P. 60 West Willett				
CITY,TOWN Phoenix	STATE Arizona		Z1P 85003	
FORM PREPARED B Gerald A. Doyle	& Associate	e s	DATE August 198	82
STREET & NO./P. 4331 N. 12th St	O. BOX reet		PHONE 264-3082	
CITY, TOWN Phoenix	STATE Arizona		ZIP 85014	Tam Tam
PHOTO BY Jeffrey Acker			DATE July 1982	2
VIEW Toward NW				
HISTORIC USE Single family re			LACREAGE	
PRESENT USE Single family re				
ARCHITECT/BUILDI	ER			
CONSTRUCTION/MOI Constructed ca.		DATES		



INVENTORY NO. CSP-51 (C)

PHYSICAL DESCRIPTION

The W. J. Jamieson bungalow at 60 West Willetta is rectangular in plan and is covered by a gabled roof with an intersecting central porch roof. The stuccoed end gables are ventilated by a louvered assembly. The porch gable features a six-light window. Two heavy, tapered wood columns resting on masonry piers support the porch roof. The masonry opening at the front wall are rectangular while those at the sides are spanned by segmental arches. Two matching front windows (at either side of the central porch) consist of three double-hung windows with six-over-one sashes. The window at the porch is a twelve-over-one sash. A small extension with a shed roof protrudes from the east side. The brick walls are stuccoed, and asphalt shingles now cover the roof. The house is in good condition and fairly kept. The landscaping is in fair shape. The Jamieson bungalow contributes to the character of the historic neighborhood.

STATEMENT OF SIGNIFICANCE/HISTORY Although the W. J. Jamieson House is not significant, it contributes to the historic district by virtue of its style, age, and architectural integrity. Constructed ca. 1918, the house was first owned by Minnie T. Hanson, secretary of Arizona Seed and Floral Company. About 1922, the house was purchased by W. J. Jamieson, engineer and superintendent of the Phoenix Street Department. Jamieson lived in the house until ca. 1951. SOURCES OF ABOVE INFORMATION/BIBLIOGRAPHY City of Phoenix Building Permit Records. Maricopa County Assessor's Records. Maricopa County Assessor's Records. Phoenix City Directories. Samborn Insurance Maps. GEOGRAPHICAL DATA/LEGAL DESCRIPTION/VERBAL BOUNDARY DESCRIPTION W2 LOT 59 & E2 LOT 60, CHELSEA PLACE.		
historic district by virtue of its style, age, and architectural integrity. Constructed ca. 1918, the house was first owned by Minnie T. Hanson, secretary of Arizona Seed and Ploral Company. About 1922, the house was purchased by W. J. Jamieson, engineer and superintendent of the Phoenix Street Department. Jamieson lived in the house until ca. 1951. SOURCES OF ABOVE INFORMATION/BIBLIOGRAPHY City of Phoenix Building Permit Records. Maricopa County Assessor's Records. Maricopa County Assessor's Records. Phoenix City Directories. Sanborn Insurance Maps. GEOGRAPHICAL DATA/LEGAL DESCRIPTION/VERBAL BOUNDARY DESCRIPTION W2 LOT 59 & E2 LOT 60, CHELSEA PLACE.	STATEMENT OF SIGNIFICANCE/HISTORY	
City of Phoenix Building Permit Records. Maricopa County Assessor's Records. Maricopa County Recorder's Records. Phoenix City Directories. Sanborn Insurance Maps. GEOGRAPHICAL DATA/LEGAL DESCRIPTION/VERBAL BOUNDARY DESCRIPTION W2 LOT 59 & E2 LOT 60, CHELSEA PLACE.	historic district by virtue of its style, age, and architectus structed ca. 1918, the house was first owned by Minnie T. Han Arizona Seed and Floral Company. About 1922, the house was plamieson, engineer and superintendent of the Phoenix Street D	ral integrity. Con- ison, secretary of ourchased by W. J.
City of Phoenix Building Permit Records. Maricopa County Assessor's Records. Maricopa County Recorder's Records. Phoenix City Directories. Sanborn Insurance Maps. GEOGRAPHICAL DATA/LEGAL DESCRIPTION/VERBAL BOUNDARY DESCRIPTION W2 LOT 59 & E2 LOT 60, CHELSEA PLACE.		
City of Phoenix Building Permit Records. Maricopa County Assessor's Records. Maricopa County Recorder's Records. Phoenix City Directories. Sanborn Insurance Maps. GEOGRAPHICAL DATA/LEGAL DESCRIPTION/VERBAL BOUNDARY DESCRIPTION W2 LOT 59 & E2 LOT 60, CHELSEA PLACE.		
City of Phoenix Building Permit Records. Maricopa County Assessor's Records. Maricopa County Recorder's Records. Phoenix City Directories. Sanborn Insurance Maps. GEOGRAPHICAL DATA/LEGAL DESCRIPTION/VERBAL BOUNDARY DESCRIPTION W2 LOT 59 & E2 LOT 60, CHELSEA PLACE.		
City of Phoenix Building Permit Records. Maricopa County Assessor's Records. Maricopa County Recorder's Records. Phoenix City Directories. Sanborn Insurance Maps. GEOGRAPHICAL DATA/LEGAL DESCRIPTION/VERBAL BOUNDARY DESCRIPTION W2 LOT 59 & E2 LOT 60, CHELSEA PLACE.		
City of Phoenix Building Permit Records. Maricopa County Assessor's Records. Maricopa County Recorder's Records. Phoenix City Directories. Sanborn Insurance Maps. GEOGRAPHICAL DATA/LEGAL DESCRIPTION/VERBAL BOUNDARY DESCRIPTION W2 LOT 59 & E2 LOT 60, CHELSEA PLACE.		
City of Phoenix Building Permit Records. Maricopa County Assessor's Records. Maricopa County Recorder's Records. Phoenix City Directories. Sanborn Insurance Maps. GEOGRAPHICAL DATA/LEGAL DESCRIPTION/VERBAL BOUNDARY DESCRIPTION W2 LOT 59 & E2 LOT 60, CHELSEA PLACE.		
City of Phoenix Building Permit Records. Maricopa County Assessor's Records. Maricopa County Recorder's Records. Phoenix City Directories. Sanborn Insurance Maps. GEOGRAPHICAL DATA/LEGAL DESCRIPTION/VERBAL BOUNDARY DESCRIPTION W2 LOT 59 & E2 LOT 60, CHELSEA PLACE.		
City of Phoenix Building Permit Records. Maricopa County Assessor's Records. Maricopa County Recorder's Records. Phoenix City Directories. Sanborn Insurance Maps. GEOGRAPHICAL DATA/LEGAL DESCRIPTION/VERBAL BOUNDARY DESCRIPTION W2 LOT 59 & E2 LOT 60, CHELSEA PLACE.		
Maricopa County Assessor's Records. Maricopa County Recorder's Records. Phoenix City Directories. Sanborn Insurance Maps. GEOGRAPHICAL DATA/LEGAL DESCRIPTION/VERBAL BOUNDARY DESCRIPTION W2 LOT 59 & E2 LOT 60, CHELSEA PLACE.	SOURCES OF ABOVE INFORMATION/BIBLIOGRAPHY	
W2 LOT 59 & E2 LOT 60, CHELSEA PLACE.	Maricopa County Assessor's Records. Maricopa County Recorder's Records. Phoenix City Directories.	
W2 LOT 59 & E2 LOT 60, CHELSEA PLACE.		
	GEOGRAPHICAL DATA/LEGAL DESCRIPTION/VERBAL BOUNDARY DESCRIPTION	
	W2 LOT 59 & E2 LOT 60, CHELSEA PLACE.	
CENERAL COMMENTS / EUTURE PLANS FOR PROPERTY		
	GENERAL COMMENTS/FUTURE PLANS FOR PROPERTY	

			_		
HISTORIC PROPERTY NAME David F. Johnson House					COUNTY Maricopa
COMMON PROPERTY NAME					QUAD/COUNTY MAP Phoenix Quad
PROPERTY LOCATION 64 West Willetta		& NO.			
CITY, TOWN/VICINIT	TY OF			'S PARCEL NO 33-098	
OWNER OF PROPERT William C. & Ann		1		ONE 258-9947	
STREET & NO./P.O 64 West Willetta					
CITY,TOWN Phoenix	STATE Arizo n	a		Z I P 85003	
FORM PREPARED BY Gerald Doyle & A		8		DATE August 1982	
STREET & NO./P.O 4331 N. 12th Str	eet			ONE 264-3082	
CITY,TOWN Phoenix	STATE Arizon	a		ZIP 85014	
PHOTO BY Jeffrey Acker				DATE July 1982	
VIEW Toward NW					
HISTORIC USE Single family re					
PRESENT USE Apartments in back/ ACREAGE Single family residence Less/acre					
ARCHITECT/BUILDER					1.1
CONSTRUCTION/MODI)47	17



INVENTORY NO.

CSP-52 (S)

PHYSICAL DESCRIPTION

The one-story, stuccoed brick bungalow of David F. Johnson is basically rectangular in plan with two wings at each corner on the east side. A broad, low-pitched gabled roof covered with asphalt shingles shelters the house and the full-length porch beyond. On the front slope of the main roof is an unusual detail, a ventilator shed dormer with an additional small gable element at its center. The long span between the corner masonry columns has been braced in two places by wood posts with brackets set atop the masonry porch rail. A small pergola at the southeast corner is an extension of the porch. The two side wings are covered by individual gabled roofs that tuck under the main gable overhang. The main stuccoed gable is decorated with an unusual fan window. Turned-down lintels decorate the masonry openings, which are filled with three-over-one, double-hung sashes. The chimney also has a decorative bonding on each side. A two-story garage in the backyard has been converted into apartments. The house is in fair condition and is virtually unaltered. The Johnson house contributes to the historic streetscape.

The David F. Johnson House, constructed ca. 1914, is significant as an early house in Chelsea Place and for its association with David F. Johnson.

David Fredrick Johnson, the first Treasurer of the State of Arizona, came to the state in 1903 to work as cashier and head bookkeeper in the store of the Copper Queen Consolidated Mining Company in Douglas. He was elected city clerk and treasurer of the City of Douglas in 1910. Then in 1912, he became the State Treasurer. He served as treasurer from 1912-1914 and again from 1917-1918. From 1919 until 1924, Johnson was on the Arizona Corporation Commission, serving as chairman for part of that time. Johnson lived at 64 West Willetta from ca. 1914, soon after the house was constructed, until ca. 1928.

Because of its association with David F. Johnson, and its architectural integrity, the house may be individually eligible for the National Register.

SOURCES OF ABOVE INFORMATION/BIBLIOGRAPHY

City of Phoenix Building Permit Records.

Conners, Jo. (ed.). Legislative Blue Book of Arizona. Phoenix: Jo Conners, 1912.

Maricopa County Assessor's Records.

Maricopa County Recorder's Records.

Phoenix City Directories.

Sanborn Insurance Maps.

GEOGRAPHICAL DATA/LEGAL DESCRIPTION/VERBAL BOUNDARY DESCRIPTION

W2 LOT 60 & E2 LOT 61, CHELSEA PLACE.

GENERAL COMMENTS/FUTURE PLANS FOR PROPERTY

Maricopa

HISTORIC PROPERTY NAME				COUNTY
Lloyd B. Christy House				Mar
COMMON PROPERTY NAME		-		QUAD/C
				Pho
PROPERTY LOCATION-STREE	T & NO.			
68 West Willetta			*	11
CITY, TOWN/VICINITY OF			'S PARCEL NO	41
Phoenix	1111-]]
OWNER OF PROPERTY		PH	ONE	11
Mike T. Phillips			949-5501	!
STREET & NO./P.O. BOX]]
6444 East Lewis				41
CITY, TOWN STAT	E		ZIP	11
Scottsdale Arizon	a		85257	11
FORM PREPARED BY			DATE	II .
Gerald A. Doyle & Association	<u>ciates</u>		August 1982	41
STREET & NO./P.O. BOX		PH	ONE	11
4331 N. 12th Street		<u> </u>	264-3082	!]
CITY, TOWN STAT			ZIP]]
Phoenix Arizon	<u>a </u>		85014	!
РНОТО ВУ			DATE	1
Jeffrey Acker			July 1982	[]
VIEW				11
Toward NE				!
HISTORIC USE				H
Single family residence	2		ACREAGE	
PRESENT USE				
Multi-family residence			Less/acre	4
ARCHITECT/BUILDER				
CONCTOUCTION (NOD 17:047)	AN DATE			41
CONSTRUCTION/MODIFICATI			Constructed	
<u>ca. 1919; modified 1940</u>	5 & 195]



INVENTORY NO. CSP-53 (S)

PHYSICAL DESCRIPTION

The Lloyd B. Christy House is a well preserved example of the typical Roosevelt Neighborhood bungalow. The 1-1/2 story, stuccoed house is rectangular in plan, with a full-width, three bay front porch. The single, high-pitched gabled roof features a gabled dormer at the front slope. Wood shingles cover the sides of the dormer, and two paired casement windows, each with three lights, allows sunshine into the attic room. The wood-shingled end gable is distinguished by small casement windows. On the east gable is a doorway and a metal staircase down to grade level. The roof at the porch is supported by four square masonry columns. One-over-one, double-hung windows fill rectangular masonry openings, which are delineated by lintels and sills. A small projection at the west side is covered with a shed roof. The front facade of the house has retained its architectural integrity and is in very good condition. The neighborhood streetscape benefits from the presence of the Christy House.

The Lloyd B. Christy House is significant for its association with one of Phoenix' most prominent residents, Lloyd Bennett Christy.

Christy came to Arizona with his parents in 1883. His father, William Christy, was prominent in the development of Phoenix and one of the founders of Valley National Bank. Lloyd B. Christy, a member of the first graduating class at the University of Southern California, was appointed cashier and manager of the Valley National Bank following his father's death in 1903. He served in that capacity until 1914. During this period, he served as treasurer of the State Banker's Association. In 1915, he aided in organizing the Central Bank of Phoenix and served as vice-president until his resignation in 1916. At that time, he became a prominent realtor, forming Christy & Culver Realty. From 1909 until 1916, Christy served as Mayor of Phoenix. During his administration, a new charter system of government was adopted, and the old city council system was abandoned (that system has since been replaced). Christy was one of the founders of the Phoenix Young Men's Christian Association and the Good Samaritan Hospital, of which he served as a director until 1944. Christy lived at 68 West Willetta from the time it was constructed, ca. 1919, until ca. 1931.

Because of its association with one of the city's most prominent figures and its architectural integrity, the Lloyd B. Christy House appears individually eligible for the National Register.

SOURCES OF ABOVE INFORMATION/BIBLIOGRAPHY

City of Phoenix Building Permit Records.

Conners, Jo. Who's Who in Arizona, Vol. 1. Tucson: Arizona Daily Star, 1913. McClintock, James H. Arizona: Prehistoric-Aboriginal-Pioneer-Modern. Chicago:

S. J. Publishing Company, 1916.

Maricopa County Assessor's Records.

Maricopa County Recorder's Records.

Phoenix City Directories.

Phoenix Gazette, November 8, 1945, 11:5.

Sanborn Insurance Maps.

GEOGRAPHICAL DATA/LEGAL DESCRIPTION/VERBAL BOUNDARY DESCRIPTION

W2 Lot 61 & E2 Lot 62, Chelsea Place.

GENERAL COMMENTS/FUTURE PLANS FOR PROPERTY

HISTORIC PROPERTY NAME		COUNTY	INVENTORY NO.
		Maricopa	CSP-54 (I)
COMMON PROPERTY NAME		QUAD/COUNTY MAP Phoenix Quad	
PROPERTY LOCATION-STREET & 72 West Willetta	NO.		
CITY, TOWN/VICINITY OF AS Phoenix	SESSOR'S PARCEL NO. 111-33-100		
OWNER OF PROPERTY Barbara Zugor	PHONE		toronia.
STREET & NO./P.O. BOX 2303 E. Flower, Apt. 154			
CITY, TOWN STATE Phoenix Arizona	ZIP 85016		
FORM PREPARED BY Gerald A. Doyle & Associate	DATE August 1982		
STREET & NO./P.O. BOX 4331 N. 12th Street	PHONE 264-3082		
CITY,TOWN STATE Phoenix Arizons	Z1P 85014		
PHOTO BY Jeffrey Acker	DATE July 1982		
VIEW Toward NW			
HISTORIC USE Duplex			
PRESENT USE Duplex	ACREAGE Less/acre		
ARCHITECT/BUILDER Owen R. Harper, builder			
CONSTRUCTION/MODIFICATION DA Constructed 1945	ATES	Mary Edward	*

PHYSICAL DESCRIPTION

The one-story, brick duplex at 72 West Willetta was built about twenty years later than the neighboring houses and, thus, does not reflect the prevailing style of the 1920's. Nevertheless, the scale, materials, and some architectural elements relate to those found with the Bungalow style. The duplex's street facade presents a red brick wall pierced by two triple-casement windows, which are bordered by non-functional shutters. Above the brick wall is a wide clapboard gable with no overhang or decorative gable. Although this building is a non-historic intrusion to the neighborhood, it does seem compatible. It is in good condition and is well maintained.

TATEMENT OF SIGNIFICANCE/HISTORY	
he duplex at 72 West Willetta, built in 196 ntrusion on the historic district. It is,	45 by Owen R. Harper, builder, is an however. compatible due to its scale and
ts use of brick.	
•	
OURCES OF ABOVE INFORMATION/BIBLIOGRAPHY	
ity of Phoenix Building Permit Records.	
aricopa County Assessor's Records.	
Maricopa County Recorder's Records. Thoenix City Directories.	
anborn Insurance Maps.	
EOGRAPHICAL DATA/LEGAL DESCRIPTION/VERBAL B	OUNDARY DESCRIPTION
	323000000000000000000000000000000000000
2 LOT 62 & E2 LOT 63, CHELSEA PLACE.	
	•
ENERAL COMMENTS/FUTURE PLANS FOR PROPERTY	

HISTORIC PROPERTY NAME COUNTY INVENTORY NO. Maricopa CSP-55 (C) COMMON PROPERTY NAME OUAD/COUNTY MAP Phoenix Ouad PROPERTY LOCATION-STREET & NO. 76 - 78 West Willetta CITY. TOWN/VICINITY OF ASSESSOR'S PARCEL NO. 111-33-101 Phoenix OWNER OF PROPERTY PHONE Vinnie L. Young STREET & NO. /P.O. BOX Rt. 1, Box 624 CITY, TOWN ZIP STATE 85228 Coolidge Arizona FORM PREPARED BY DATE August 1982 Gerald A. Doyle & Associates STREET & NO./P.O. BOX PHONE 4331 N. 12th Street 264-3082 CITY. TOWN ZIP 85014 STATE Phoenix Arizona PHOTO BY DATE Jeffrey Acker July 1982 VIEW Toward NE HISTORIC USE Duplex ACREAGE PRESENT USE Less/acre Duplex ARCHITECT/BUILDER CONSTRUCTION/MODIFICATION DATES Constructed ca. 1922

PHYSICAL DESCRIPTION

The one-story duplex bungalow at 76 - 78 West Willetta is symmetrical in both plan and front elevation. Small wings project from the sides of the house near the rear. These wings are covered with small gabled roofs that are offset from the asphalt-shingled major gabled roof, whose ridgeline parallels the street. A shed dormer with louvered ventilators emerges from the front slope of the main roof, which extends forward to shade the front porch. The gables are covered with narrow, horizontal wood siding and feature louvered ventilators. Segmental arched masonry openings punctuate the natural brick walls. The front windows have eight-over-one, double-hung sashes. There appear to be water stains and effluorescence at the southwest corner of the porch foundation. The house is in good condition and is well kept. This duplex bungalow contributes to the historic character of the neighborhood.

TATEMENT OF SIGNI	FICANCE/HISTORY	
Although the dupl the historic dist duplex was built	ex at 76 - 78 West Willetta is not significant, it contributes trict because of its age, style, and architectural integrity. Total 1922.	to he
	·	
URCES OF ABOVE II	NFORMATION/BIBLIOGRAPHY	
Maricopa County R	assessor's Records. Recorder's Records.	
Maricopa County R Phoenix City Dire	assessor's Records. Recorder's Records. Rectories.	
Maricopa County R Phoenix City Dire	assessor's Records. Recorder's Records. Rectories.	
Maricopa County R Phoenix City Dire	assessor's Records. Recorder's Records. Rectories.	
aricopa County R hoenix City Dire	assessor's Records. Recorder's Records. Rectories.	
Maricopa County R Phoenix City Dire Manborn Insurance	assessor's Records. Recorder's Records. Rectories.	
aricopa County R hoenix City Dire anborn Insurance	assessor's Records. Recorder's Records. ectories. e Maps.	
Maricopa County Rehoenix City Director Insurance	Assessor's Records. Recorder's Records. Rectories. Rect	
Maricopa County R Phoenix City Dire Sanborn Insurance	Assessor's Records. Recorder's Records. Rectories. Rect	
Maricopa County R Phoenix City Dire Sanborn Insurance	Assessor's Records. Recorder's Records. Rectories. Rect	
Maricopa County Rehoenix City Director Insurance OGRAPHICAL DATA/	Records. Rec	
Maricopa County Rehoenix City Director Insurance OGRAPHICAL DATA/	Assessor's Records. Recorder's Records. Rectories. Rect	
Maricopa County Rehoenix City Direction Insurance OGRAPHICAL DATA/	Records. Rec	
Maricopa County R Phoenix City Dire Sanborn Insurance	Records. Rec	
Maricopa County R Phoenix City Dire Sanborn Insurance	Records. Rec	


			COUNTY	
HISTORIC PROPERTY NAM	HISTORIC PROPERTY NAME			INVENTORY NO. CSP-56 (C)
COMMON PROPERTY NAME			QUAD/COUNTY MAP Phoenix Quad	
PROPERTY LOCATION-STR 80 West Willetts	EET & NO.			
CITY,TOWN/VICINITY OF Phoenix	ASSESS 11	SOR'S PARCEL NO. 1-33-102		
OWNER OF PROPERTY Allen R. & Norma Jea	n Acker	PHONE		
STREET & NO./P.O. BOX 602 Brockhaven Road			. 4	7
New Cumberland Pe	ATE nnsylvania	Z1P 17070		
FORM PREPARED BY Gerald A. Doyle & As		DATE August 1982		
STREET & NO./P.O. BOX 4331 N. 12th Street		PHONE 264-3082		
•	ATE Lzona	ZIP 85014		
PHOTO BY Jeffrey Acker	LZUNG	DATE July 1982	-	
VIEW Toward NE				
HISTORIC USE Single family reside	ice			
PRESENT USE Single family residence Less/Acre			14	
ARCHITECT/BUILDER				
CONSTRUCTION/MODIFICA Constructed ca. 1919	TION DATES			
Comperatored ca. 1717			L	

PHYSICAL DESCRIPTION

The one-story, stuccoed brick bungalow at 80 West Willetta has a rectangular plan with a full-width front porch covered by an asphalt-shingled gabled roof that intersects the perpendicular gabled roof. The stuccoed gable is divided by applied wood trim into a band of square panels and has a slatted ventilator at the apex. The wide span of the porch has sagged, but has been supported at two intermediate points by square wood columns with brackets, all of which rest on the masonry piers flanking the porch stairs. These additional supports do not match the square masonry columns at the corners, but do not have an intrusive appearance. The front rooms are lighted by two large windows, which consist of paired eight-light casement sashes. Between these windows is the front door, which has large lights matching those of the windows. The house is virtually unaltered, is in good condition, and is well maintained, as is the landscaping. This bungalow contributes to the character of the historic neighborhood.

	IGN IFICANCE/HISTORY
it contribute:	nouse at 80 West Willetta, constructed ca. 1919, is not significant, to the character of the historic district as a result of its age, and architectural integrity.
OURCES OF ABO	/E INFORMATION/BIBLIOGRAPHY
faricopa Count	y Assessor's Records.
Phoenix City I Sanborn Insura	rectories.
Sanborn Insura	
EOGRAPHICAL D	nce Maps.
EOGRAPHICAL D	ATA/LEGAL DESCRIPTION/VERBAL BOUNDARY DESCRIPTION
EOGRAPHICAL D	ATA/LEGAL DESCRIPTION/VERBAL BOUNDARY DESCRIPTION
EOGRAPHICAL D	ATA/LEGAL DESCRIPTION/VERBAL BOUNDARY DESCRIPTION
EOGRAPHICAL D	ATA/LEGAL DESCRIPTION/VERBAL BOUNDARY DESCRIPTION
EOGRAPHICAL D	ATA/LEGAL DESCRIPTION/VERBAL BOUNDARY DESCRIPTION LOT 65, CHELSEA PLACE.
EOGRAPHICAL D	ATA/LEGAL DESCRIPTION/VERBAL BOUNDARY DESCRIPTION LOT 65, CHELSEA PLACE.

HISTORIC PROPER	TV NAME			COUNTY
HISTORIC PROPER	CIT NAME			Maricopa
COMMON PROPERTY	QUAD/COUNTY MAP Phoenix Quad			
PROPERTY LOCATI		ε NO.		
CITY,TOWN/VICIN	ITY OF		SOR'S PARCEL N	
OWNER OF PROPER David M. & Rone	• • •		PHONE 253-4079	
STREET & NO./P. 84 West Willett	O. BOX			
CITY, TOWN STATE Phoenix Arizons			ZIP 85003	1 /
FORM PREPARED B Gerald A. Doyle	Υ		DATE August 1982	
STREET & NO./P. 4331 N. 12th St	O. BOX		PHONE 264-3082	
CITY, TOWN STATE Phoenix Arizona			Z P 85014	
PHOTO BY Jeffrey Acker			DATE July 1982	
VIEW Toward NW				
HISTORIC USE Single family r	esidence			
PRESENT USE				
Single family r ARCHITECT/BUILD			Less/acre	
CONSTRUCTION/MO	DIFICATION 8; modifie	DATES d 198	2	



INVENTORY NO.

CSP-57 (C)

PHYSICAL DESCRIPTION

The one-story bungalow at 84 West Willetta is built of stuccoed brick and has a gabled roof with an off-center, intersecting porch roof. The gables are stuccoed and feature louvered ventilators. Square masonry columns support the porch roof. The wide one-over-one, double-hung windows fill the rectangular masonry openings, which are delineated with projecting lintels and sills. A belt course surrounds the house at floor level. The house is in fair condition and is currently being remodeled. Few exterior intrusions exist except for several metal window awnings, a chain-link fence, and an enclosed sleeping porch. This bungalow contributes to the historic character of the streetscape.

STATEMENT OF SIGNIFICANCE/HISTORY						
Although the house at 84 West Willetta, constructed in 1918, is not historically or architecturally significant, it contributes to the historic district by virtue of its age, style, setting, and exterior architectural integrity.						
•						
SOURCES OF ABOVE INFORMATION/BIBLIOGRAPHY						
City of Phoenix Building Permit Records. Maricopa County Assessor's Records. Maricopa County Recorder's Records. Phoenix City Directories. Sanborn Insurance Maps.						
GEOGRAPHICAL DATA/LEGAL DESCRIPTION/VERBAL BOUNDARY DESCRIPTION						
W2 LOT 65 & E 37.5' of LOT 66, CHELSEA PLACE.						
GENERAL COMMENTS/FUTURE PLANS FOR PROPERTY						

HISTORIC PROPERTY NAME			COUNTY
Arthur C. Luhrs House			Maricopa
COMMON PROPERTY NAME	QUAD/COUN		
			Phoenix C
PROPERTY LOCATION-STRE			
86 West Willetta			
CITY, TOWN/VICINITY OF	0		
Phoenix			
OWNER OF PROPERTY		PHONE	
Clara A. Degarie	1		ll .
STREET & NO./P.O. BOX			
86 West Willetta		•	H
CITY, TOWN STA	7		
	zona	85003]]
FORM PREPARED BY		DATE	٠,,,,
Gerald A. Doyle & Asso	ciates	August 1982	2
STREET & NO./P.O. BOX		PHONE	
4331 N. 12th Street		264-3082	
CITY, TOWN STAT	re	ZIP 85014	
Phoenix Ari	zona	85014	
РНОТО ВУ		DATE	
Jeffrey Acker		July 1982	
VIEW			
Toward NW			1111
HISTORIC USE			1 6.3%
Single family residence			
PRESENT USE		ACREAGE	~
Duplex		Less/acre	
ARCHITECT/BUILDER			7)
William Osborn, builde			
CONSTRUCTION/MODIFICATI	7 3.2.3		
Constructed 1919			



INVENTORY NO CSP-58 (C)

PHYSICAL DESCRIPTION

The one-story, stuccoed brick house of Arthur C. Luhrs has a T-shaped plan with an offset front porch that wraps around the east side. The ridgeline of the main gabled roof runs perpendicular to the street and is offset near the front to form overlapping gables at the front facade. The gabled roofs of the rear wings intersect opposite sides of the main roof. The stuccoed front gables at a simply detailed with a rectangular louvered ventilator near the apex. Phain, square masonry columns that match the tall chimneys support the corners of the porch toof. One-over-one, double-hung windows fill the rectangular masonry opening, which have projecting salls. Paired French doors give access to the east porch. The source is an lair exhibition and is fairly maintained. Trees and shrubs close to the main porther to the structure. The Arthur C. Luhrs Bungalow contributes to the external took structure. The Arthur C. Luhrs Bungalow contributes to the external theory thereof the structure.

The Arthur C. Luhrs House is notshorthy and its association with prominent Phoenix builder and booster, Arthur C. 1992 (1995).

The house at 86 West Willetta was resident for ca. 1919 by William Osborn for Frank Mosshammer. By 1920, Arthur C. The same see of Phoenix, purchased the house; he continued to live there until the early the st. In 1911, Luhrs became associated with his father, George Luhrs, in the mulliting and development of "Luhrs Properties" and in the management of the Competital Rotal, later known as the Luhrs Hotel. The Luhrs Properties constituted a number of the buildings in downtown Phoenix, including the Lurhs Building (1924) and the Luhrs Tower (1929). (Both of these properties are eligible for the National Register for their architectural significance.) Luhrs was also active in fraternal crashizations and was an early member of the Arizona Club, which met in the Luhrs Suilding.

Because of its association with Luhrs, the house contributes importantly to the historic district.

SOURCES OF ABOVE INFORMATION/BIBLIOGRAPHY

American Biographical Encyclopedia (Arizona ed.) Phoenix: Paul W. Pollock, 1977. Arizona Republican, August 29, 1919, 12:2.

Maricopa County Assessor's Records.

Maricopa County Recorder's Records.

Phoenix City Directories.

Sanborn Insurance Maps.


GEOGRAPHICAL DATA/LEGAL DESCRIPTION/VERBAL BOUNDARY DESCRIPTION

W 12.5' LOT 66 & ALL LOT 67, CHELSEA PLACE.

GENERAL COMMENTS/FUTURE PLANS FOR PROPERTY

Maricopa

					_	
HISTORIC PROPE	RTY NAME				1	COUNTY Marico
COMMON PROPERTY	Y NAME					QUAD/CO Phoeni
PROPERTY LOCAT 94 West Willet		& NO.		•		
CITY, TOWN/VICII Phoenix	NITY OF	ASSES	SOR 11	'S PARCEL NO 1-33-105		
OWNER OF PROPEI M. David & Emi		kson	PH	ONE		
STREET & NO./P 94 West Willet	.O. BOX ta					
CITY, TOWN Phoenix	STATE Arizon	a		85003		
FORM PREPARED BY Gerald A. Doyle & Associates August 1982						
STREET & NO./P. 4331 N. 12th S				ONE 264-3082		
CITY, TOWN Phoenix	STATE Arizon	ıa		ZIP 85014		
PHOTO BY Jeffrey Acker				DATE July 1982		
VIEW Toward NW						
HISTORIC USE Single family	residence					
PRESENT USE Single family residence Less/acre						
ARCHITECT/BUILD	ER					
CONSTRUCTION/MC Constructed ca	DIFICATION . 1919; mc	DATE:	1 1	956		



INVENTORY NO. CSP-59 (C)

PHYSICAL DESCRIPTION

The one-story, stuccoed brick bungalow at 94 West Willetta is rectangular in plan with a small front porch. The gabled porch roof intersects the asphalt-shingled main gabled roof, whose ridge is parallel to the street. The gables are covered with narrow horizontal wood siding and feature lattice ventilators, projecting purlins, and fancy cut barge boards. The porch roof is supported at the corners by columns consisting of three tapered wood columns atop masonry piers. The porch opening is spanned by a shallow Tudor arch. One-over-one, double-hung windows fill segmental arched masonry openings with projecting sills. A belt course surrounds the house at floor level. The house is unaltered except for the asphalt shingles, a rear room addition, and a large carport awning that hangs from the west wall of the house. The house is in good condition and is fairly maintained. The landscaping is sparse. This bungalow contributes to the character of the historic neighborhood.

STATEMENT OF SIGNIFICANCE/HISTORY	
STATEMENT OF SIGNIFICANCE/HISTORY	
Although the house at 94 West Willetta is not significant, it contributes to thistoric district by virtue of its age, style, and architectural integrity. Thouse was constructed ca. 1919.	
OURCES OF ABOVE INFORMATION/BIBLIOGRAPHY	
City of Dhonoir Building Downit Bosonic	
City of Phoenix Building Permit Records. Maricopa County Assessor's Records. Maricopa County Recorder's Records. Phoenix City Directories.	
Sanborn Insurance Maps.	
EOGRAPHICAL DATA/LEGAL DESCRIPTION/VERBAL BOUNDARY DESCRIPTION	
LOT 68, Chelsea Place.	
ENERAL COMMENTS/FUTURE PLANS FOR PROPERTY	
. ~	

HISTORIC PROPERTY NAME Harley A. Telford House		COUNTY Maricopa	INVENTORY NO. CSP-60A (C)
COMMON PROPERTY NAME		QUAD/COUNTY MAP Phoenix Quad	
PROPERTY LOCATION-STREET 98 West Willetta	•		
Phoenix	ASSESSOR'S PARCEL NO. 111-33-106		
OWNER OF PROPERTY Bernard Arnold Cohen	PHONE		
STREET & NO./P.O. BOX 98 West Willetta			
CITY, TOWN STATE Phoenix Arizona	Z1P 85003		
FORM PREPARED BY Gerald A. Doyle & Associa STREET & NO./P.O. BOX	DATE August 1982 PHONE		
4331 N. 12th Street CITY, TOWN STATE Phoenix Arizona	264-3082 ZIP 85014		
Phoenix Arizona PHOTO BY Jeffrey Acker	DATE July 1982		
VIEW Toward NW			
HISTORIC USE Single family residence			
PRESENT USE Single family residence	ACREAGE Less/acre		
ARCHITECT/BUILDER			
CONSTRUCTION/MODIFICATION Constructed ca. 1918	DATES	(\$2.5%)	

PHYSICAL DESCRIPTION


The one-story, stuccoed brick Telford House, rectangular in plan, is covered by a low-pitched hipped gablet roof sheathed with galvanized sheet metal. This type of roof is not usually found on a bungalow. The small gablets feature latticed ventilators. The wide front porch (under the main roof) has a horizontal lintel with corners that curve down to the square masonry columns. The masonry openings are rectangular, yet they are decorated with over-scaled projecting segmental arches and projecting sills. The house is surrounded at floor level by a belt course. The house and grounds are in fair condition and only fairly maintained. It retains its essential architectural integrity and contributes to the character of the historic streetscape.

STATEMENT OF CLONICICANCE AND FANCE	
STATEMENT OF SIGNIFICANCE/HISTORY	
Although the Harley A. Telford House is not si historic district as a result of its age, styl Harley A. Telford moved into the house soon af and continued to live there until ca. 1934.	e, and architectural integrity.
	•
•	
COURCES OF ARRYS INFORMATION (DISCISIONAL)	
SOURCES OF ABOVE INFORMATION/BIBLIOGRAPHY	
City of Phoenix Building Permit Records. Maricopa County Assessor's Records.	
Maricopa County Recorder's Records.	·
Phoenix City Directories. Sanborn Insurance Maps.	
• •	•
GEOGRAPHICAL DATA/LEGAL DESCRIPTION/VERBAL BOUNG	ARY DESCRIPTION
	ANT DESCRIPTION
PT LOT 69 S 104', CHELSEA PLACE.	
	· · · · · · · · · · · · · · · · · · ·
GENERAL COMMENTS/FUTURE PLANS FOR PROPERTY	
•	
	•

.

Maricopa

HISTORIC PROPERTY NAME				COUNTY Mar
COMMON PROPERTY NAME	COMMON PROPERTY NAME			QUAD/CO Pho
PROPERTY LOCATION-STREET 1114 North 3rd Avenue	٤ NO.		•	
CITY, TOWN/VICINITY OF Phoenix	ASSES	SOR'S PA -33-1070	RCEL NO.	
OWNER OF PROPERTY Gary J. Christine A. Latronico	. &	PHONE 254-	7828	
STREET & NO./P.O. BOX 1114 North 3rd Avenue				_
CITY, TOWN STATE Phoenix Arizona		8500	13	
FORM PREPARED BY Gerald A. Doyle & Assoc	iates	DATE Sept	. 1982	V
STREET & NO./P.O. BOX 4331 N. 12th Street		PHONE	3082	
			4	7
PHOTO BY Marsha Weisiger		DATE Sept	. 1982	
VIEW Toward NE				M.
HISTORIC USE Garage/Jewish Shul			,	
PRESENT USE Single family residence Less/acre				
ARCHITECT/BUILDER				
CONSTRUCTION/MODIFICATION Constructed ca. 1918	DATES			



INVENTORY NO.


CSP-60B (C)

PHYSICAL DESCRIPTION

The two-story, stuccoed structure at 1114 North 3rd Avenue was originally a garage (for the house at 98 West Willetta) but was converted into a single family dwelling by the addition of a second floor. The lower portion (garage) is built of masonry, while the upper level is made of stucco on frame. A gabled roof covers the rectangular building. The ventilated gable is covered with wood shingles. An exterior stairway leads to an upper balcony at the south side. Windows at the first floor are topped with stuccoed segmental arches. The second floor windows are double-hung with jambs flush to the walls. At the west side, a garage opening has been filled with coarse concrete block and decorative concrete blocks with a diamond design; flush doors and a sliding aluminum-frame window were also added. The building is badly deteriorated but still contributes to the historic neighborhood.

TATEMENT OF SIGNIFICANCE/HISTORY
This structure was originally Harley A. Telford's garage (98 West Willetta), constructed ca. 1918. In 1944, it was remodeled to create an upstairs apartment. From ca. 1961 until 1978, the building was used as a Jewish Shul, the Congregation Tiphereth Israel. The use was returned to a single family dwelling in 1979. The building is a contributing element in the historic district.
OURCES OF ABOVE INFORMATION/BIBLIOGRAPHY
City of Phoenix Building Permit Records. Latronico, Gary J. Oral interview, September 1982. Maricopa County Assessor's Records. Maricopa County Recorder's Records. Phoenix City Directories.
Sanborn Insurance Maps.
EOGRAPHICAL DATA/LEGAL DESCRIPTION/VERBAL BOUNDARY DESCRIPTION Lot 69 EX S 104', Chelsea Place.
ENERAL COMMENTS/FUTURE PLANS FOR PROPERTY
,
•

HISTORIC PROPER	TY NAME				COUNTY
COMMON PROPERTY	OMMON PROPERTY NAME			Maricopa QUAD/COUNTY MAP Phoenix Quad	
PROPERTY LOCATION 91 - 93 West Wi		NO.		4	
CITY,TOWN/VICIN Phoenix	ITY OF A		OR'S F	ARCEL NO.	
OWNER OF PROPER David P. & Jane			PHONE 258-	5651	-
STREET & NO./P.0 91 West Willett		***************************************			- web.
CITY,TOWN Phoenix	STATE Arizon	a	Z I 85	P 003	
FORM PREPARED BY Gerald A. Doyle	& Associa	tes	DAT	E ust 1982	
STREET & NO./P.(4331 N. 12th St			PHONE 264-	3082	
CITY,TOWN Phoenix	STATE Arizona	a	Z I 85	P 014	
PHOTO BY Jeffrey Acker			DAT Jul	E y 1982	
VIEW Toward SE					
HISTORIC USE Duplex					
PRESENT USE Duplex	uplex Less/acre				
ARCHITECT/BUILDE	R				•
CONSTRUCTION/MOD Constructed ca.		DATES			



INVENTORY NO.

CSP-62 (C)

PHYSICAL DESCRIPTION


The floor plan of the duplex at 91 - 93 West Willetta is laid out in a manner different from most duplex bungalows, which generally are symmetrical in plan and elevation. This duplex, however, differs in that its two parts are turned perpendicular to each other, thus giving the building more interesting facades and concealing the "duplicity" of the structure. The one-story, stuccoed house displays details borrowed from various sources. The major roofs have jerkinhead gables, yet the tiny entry porches have offset gabled roofs supported by triple Doric columns at the corners. An elliptical arch spans the porch opening. Each wide front door features 15 lights. The windows have four-over-one, double-hung sashes set in rectangular openings. The duplex is in good condition but is so overgrown by trees and shrubs that only the porches and roof can be seen. Because the duplex appears virtually unaltered, it is a contributing element of the historic streetscape.

STATEMENT OF SIGNIFICANCE/HISTORY
Although the duplex at 91 - 93 West Willetta is neither historically nor architecturally significant, it contributes to the historic district by virtue of its age, styland architectural integrity. The duplex was constructed ca. 1927.
·
SOURCES OF ABOVE INFORMATION/BIBLIOGRAPHY
Maricopa County Assessor's Records. Maricopa County Recorder's Records. Phoenix City Directories. Sanborn Insurance Maps.
GEOGRAPHICAL DATA/LEGAL DESCRIPTION/VERBAL BOUNDARY DESCRIPTION
E 30' LOT 71 & W 40' LOT 72, CHELSEA PLACE.
GENERAL COMMENTS/FUTURE PLANS FOR PROPERTY

.

Maricopa

HISTORIC PROPERTY N	IAME	•	COUNTY Maric
COMMON PROPERTY NAM	IE		QUAD/CO Phoen
PROPERTY LOCATION-S 81 West Willetta	TREET & NO.		
CITY,TOWN/VICINITY Phoenix	OF ASSES	SOR'S PARCEL NO. 33-111	
OWNER OF PROPERTY Nicholas & Hortens		PHONE 252-9227	
STREET & NO./P.O. B 81 West Willetta	OX		·
	STATE rizona	Z1P 85003	
FORM PREPARED BY Gerald A. Doyle & Associates August 1982			4
STREET & NO./P.O. B 4331 North 12th St	ox reet	PHONE 264-3082	
CITY,TOWN Phoenix A	STATE rizona	Z1P 85014	
PHOTO BY Jeffrey Acker		DATE July 1982	
VIEW Toward SW			,
HISTORIC USE Single family resi	dence		
PRESENT USE Single family residence Less/Acre			
ARCHITECT/BUILDER			
CONSTRUCTION/MODIFICOnstructed ca. 19	CATION DATES	S	



INVENTORY NO.

CSP-64 (C)


PHYSICAL DESCRIPTION

The house at 81 West Willetta exhibits a great variety of bungalow details and demonstrates creative roof framing on an irregular floor plan. The one-story, stuccoed house is covered by a large gabled roof, which is offset at an east wing and intersected at its front slope by a very wide half-timbered porch gable. Another, smaller gabled roof insets beneath the west gable overhang of the main roof. This west gabled roof has open woodwork (looking like a fink truss) supported by four kneebraces at the raked fascia. A gabled dormer with a small window flanked by two louvered ventilators springs from the front slope of the west wing roof. The roof is covered with wood shingles, and all the eaves flair slightly upward. The front porch roof and the adjacent pergola to the west are both supported by square masonry columns with simple decorative capitals. A similar, yet fancier, detail caps the chimney. The rectangular masonry openings are decorated with lintels and sills. The front window has diamond-shaped lights. The house has been very sympathetically restored and is in excellent condition. Even the landscaping is appropriate to the period. This property, as a whole, may be the epitome of the neighborhood's highest point of development.

STATEMENT OF CICNIFICANCE /HISTORY	·
STATEMENT OF SIGNIFICANCE/HISTORY	·.
The house at 81 West Willetta, constructed ca. 1914, contrible historic district due to its early age, bungalow style, landscaping, and excellent condition.	butes significantly to architectural integrity,
	·
OURCES OF ABOVE INFORMATION/BIBLIOGRAPHY	
Maricopa County Assessor's Records. Maricopa County Recorder's Records. Phoenix City Directories. Sanborn Insurance Maps.	
EOGRAPHICAL DATA/LEGAL DESCRIPTION/VERBAL BOUNDARY DESCRIPTION	Au
COGRAPHICAL DATA/LEGAL DESCRIPTION/VERBAL BOUNDARY DESCRIPTION	UN
E 10' LOT 73 & ALL LOT 74, CHELSEA PLACE.	
ENERAL COMMENTS/FUTURE PLANS FOR PROPERTY	

Maricopa

HISTORIC PROPERTY					COUNTY
Carl Anderson House COMMON PROPERTY NAME Norvell House				Maric QUAD/CO Phoen	
PROPERTY LOCATION-STREET & NO. 75 West Willetta					
CITY,TOWN/VICINIT Phoenix		ASSES 111-		'S PARCEL NO. 112	
OWNER OF PROPERTY Ben R. & Fern D.	Norvel	1	PH	ONE 252-6880	
STREET & NO./P.O. 75 West Willetta					
CITY,TOWN Phoenix	STATE Arizon	a		ZIP 85003	
FORM PREPARED BY Gerald A. Doyle & Asociates August 1982					
STREET & NO./P.O. 4331 North 12th				one 64-3082	
CITY, TOWN Phoenix	STATE Arizon	a		ZIP 85013	
PHOTO BY Jeffrey Acker				DATE July 1982	
VIEW Toward SW					
HISTORIC USE Single family re	sidence				
PRESENT USE ACREAGE Duplex Less/Acre					
ARCHITECT/BUILDER Home Builders, b	uilder				
CONSTRUCTION/MODI	FICATION: modif	N DATES	34		



INVENTORY NO.

CSP-65 (C)

PHYSICAL DESCRIPTION

The one-story, stuccoed Carl Anderson House is rectangular in plan but is made more interesting in its facade by the complex roof lines of the offset front porch. The main gabled roof extends forward over the front porch, where it is intersected by an open gabled roof with a tie beam and king post. From the front slope of the main roof emerges a ventilated shed dormer. The stuccoed gable ends feature three pairs of heavy purlins. Oversized, L-shaped corner columns with complex geometric designs support the porch roof. The brick chimneys, likewise, have decorative caps and inset panels. Unusual lintels delineate the segmentally arched masonry openings containing very wide one-over-one, double-hung windows. Strange decorative shutters shaped like parallelograms flank both original windows and later windows that are part of the enclosed front porch. The house has sustained some alterations but generally retains its original massing and character. It is in fair condition and is fairly kept. Landscaping is sparse. The Anderson House contributes to the historic character of the neighborhood.

The Carl Anderson House is noteworthy for its association with insurance company organizer Carl H. Anderson. Anderson was the first person to incorporate an insurance company in the State of Arizona. After serving as a salesman for eastern-based insurance companies, he incorporated the Arizona Mutual Auto Insurance Company in 1817, the Employers' Mutual Indemnity Company in 1918, and the Farmers and Ranchers Mutual Fire Insurance Company, also in 1918.

The stuccoed brick bungalow was built in 1913 by Home Builders and is, thus, one of the earliest homes constructed in Chelsea Place. Carl Anderson moved in the house in November 1913 and continued to live there until ca. 1919. The house contributes importantly to the historic district.

SOURCES OF ABOVE INFORMATION/BIBLIOGRAPHY

Arizona Republican, November 23, 1913.
City of Phoenix Building Permit Records.
Daws, A. George. What Made Arizona Men. Daws Publishing Company, 1919.
Maricopa County Assessor's Records.
Maricopa County Recorder's Records.
Phoenix City Directories.
Sanborn Insurance Maps.

GEOGRAPHICAL DATA/LEGAL DESCRIPTION/VERBAL BOUNDARY DESCRIPTION

LOT 75 & W2 LOT 76, CHELSEA PLACE.

HISTORIC PROPERTY NAME		COUNTY	INVENTORY NO.
THE TORTE THOILERT HAVE		Maricopa	CSP-66 (S)
COMMON PROPERTY NAME		QUAD/COUNTY MAP	1 031 -00 137
English Castle House		Phoenix Quad	
PROPERTY LOCATION-STREET & NO.		. ,	
69 West Willetta	•	'	
CITY, TOWN/VICINITY OF ASSESS	OR'S PARCEL NO.	·	
Phoenix 111-	33-113		
OWNER OF PROPERTY	PHONE		
John F & Lenore M. Orake	252-0785		
STREET & NO./P.O. BOX			A LE
69 West Willetta			
CITY, TOWN STATE	ZIP		
Phoenix Arizona	85003		
FORM PREPARED BY	DATE	1	**
Gerald A. Doyle & Associates STREET & NO./P.O. BOX	August 1982		
i i	PHONE		N. W.
4331 N. 12th Street	264-3082		7
CITY, TOWN STATE	ZIP		4 4
Phoenix Arizona	85014		
PHOTO BY	DATE		
Jeffrey Acker	July 1982		
VIEW Toward SE			上
HISTORIC USE			
Duplex			
PRESENT USE	ACREAGE		
Duplex	Less/acre		
ARCHITECT/BUILDER	TLESS/acre		
ANOTH LECTY BUTEDER			
CONSTRUCTION/MODIFICATION DATES			"France Co
Constructed ca. 1929		NEW.	
DUNCTON DESCRIPTION			

PHYSICAL DESCRIPTION

This well-maintained duplex at 69 West Willetta is a remarkable example of French Provincial Period Revival. The facade is basically symmetrical. The very high-pitched gabled roof is covered with wood shingles, which were laid in an irregular pattern to replicate thatch. At both gables, very high chimneys cling to the stuccoed walls. Projecting portions of the front eaves shade a tiny railed porch along two pairs of French doors at the east, and multi-light, leaded glass casement windows at the west. The focus of the house is the central round tower with a conical roof. The tower serves as a front porch, its opening framed with stone quoins. The duplex is in excellent condition and is unaltered. The landscaping is appropriate to the stylistic period and is well cared for.

The duplex at 69 West Willetta, built ca. 1929, is significant as an outstanding example of French Provincial Revival architecture. The French Provincial Revival style was popular in the United States from 1919 until about 1935. After World War I, American soldiers returned from Europe with a taste for the quaint cottages and picturesque villages they had seen abroad.

The French Provincial Revival style was characterized by steeply pitched, simulated thatch roofs, wood shingles, turrets, and decorative stone around openings. The effect is a fairyland castle appearance. The Chelsea Place duplex epitomizes this style. For its outstanding architectural qualities, this duplex appears to be individually eligible for the National Register.

SOURCES OF ABOVE INFORMATION/BIBLIOGRAPHY

City of Oakland Planning Department. Rehab Right. Oakland, California: City of Oakland, 1978.

Maricopa County Assessor's Records.

Maricopa County Recorder's Records.

Phoenix City Directories.

Sanborn Insurance Maps.

GEOGRAPHICAL DATA/LEGAL DESCRIPTION/VERBAL BOUNDARY DESCRIPTION

E2 Lot 76 & All Lot 77, Chelsea Place.

HISTORIC PROPERTY NAME			COUNTY Maricopa		INVENTORY NO.
COMMON PROPERTY NAME			QUAD/COUNTY Phoenix (MAP	
PROPERTY LOCATION-STREET 65 West Willetta	& NO.	٠		363	
CITY,TOWN/VICINITY OF Phoenix		SOR'S PARCEL NO. 33-114		*	
OWNER OF PROPERTY Michael R. Smith		PHONE			
STREET & NO./P.O. BOX 65 West Willetta					
CITY, TOWN STATE		ZIP			1
Phoenix Arizona		85003			
FORM PREPARED BY		DATE	÷.	4	
Gerald A. Doyle & Assoc STREET & NO./P.O. BOX	iates	August 1982			
STREET & NO./P.O. BOX	- 1	PHONE			
4331 North 12th Street		264-3082			
CITY, TOWN STATE		ZIP	'		
Phoenix Arizon	a	85014			
PHOTO BY		DATE			
Jeffrey Acker		July 1982			
VIEW Toward SW					
HISTORIC USE Single Family residence					
PRESENT USE ACREAGE Single family residence Less/Acre					
ARCHITECT/BUILDER Home Builders, builder					
CONSTRUCTION/MODIFICATION DATES Constructed ca. 1913				FAF	

PHYSICAL DESCRIPTION

The one story, stuccoed bungalow at 65 West Willetta is somewhat irregular in plan and covered by asphalt shingled, low-pitched, gabled roofs which overlap and intersect. The porch roof at the northeast corner of the house is the most prominent feature of the facade. The wood joinery of the beams and posts decorating this open gable is of particular interest and notable craftsmanship. The porch roof is supported by square masonry columns with decorative caps, which match the chimney top detail. The wide double-hung windows are set in plain rectangular openings, whose sills become a belt course. The house is in good condition and very well maintained. Because the bungalow has retained its architectural integrity it contributes to the neighborhood's historic character.

Although the bungalow at 65 West Willetta is not historically or architecturally significant, it contributes to the historic district by virtue of its age, style, and architectural integrity. Constructed ca. 1913 by Home Builders, the house is one of the earliest built in Chelsea Place.

SOURCES OF ABOVE INFORMATION/BIBLIOGRAPHY

Arizona Republican, January 26, 1913, 10:3.
Maricopa County Assessor's Records.
Maricopa County Recorder's Records.
Phoenix City Directories.
Sanborn Insurance Maps.

GEOGRAPHICAL DATA/LEGAL DESCRIPTION/VERBAL BOUNDARY DESCRIPTION

Lot 78, Chelsea Place.

Maricopa

HISTORIC PROPERTY NAME COUNTY S. Harry Robertson House COMMON PROPERTY NAME PROPERTY LOCATION-STREET & NO. 61 West Willetta CITY, TOWN/VICINITY OF ASSESSOR'S PARCEL NO. 111-33-115 Phoenix OWNER OF PROPERTY Dewitt PHONE Richardson & Jeramie Allen STREET & NO./P.O. BOX 61 West Willetta CITY, TOWN STATE ZIP 85003 Phoenix Arizona FORM PREPARED BY DATE Gerald A. Doyle & Associates August 1982 STREET & NO./P.O. BOX PHONE 4331 North 12th Street 264-3082 CITY, TOWN STATE ZIP Phoenix 85014 Arizona PHOTO BY Jeffrey Acker DAJE July 1982 VIEW Toward SW HISTORIC USE Single family residence ACREAGE PRESENT USE Less/Acre Multi-family residence ARCHITECT/BUILDER CONSTRUCTION/MODIFICATION DATES Constructed ca. 1920; Modified 1938, 1939,

QUAD/COUNTY MAP Phoenix Quad

INVENTORY NO. CSP-68 (C)

PHYSICAL DESCRIPTION

The plan of the S. Harry Robertson House is as irregular and complex as its facade. A second story gabled facade emerges from the rear portion of the house and overlooks the forward first floor gables. Each of these three low-pitched gables features a wide slat ventilator and purlins. The porch roof consists of an offset gable that is intersected at the west by a hipped roof, which forms another porch bay enclosed by casement windows to create a sun room. The porch roof is supported by dramatic elephantine columns of battered masonry below and heavy tapered wood posts above. Corbel-cut brackets serve as the transition from column to beam. This bungalow features uniquely patterned, paired casement windows. Each sash is divided into two adjacent lights above and below a large rectangular light in the center. A belt course wraps around the stuccoed house at window sill height. Robertson House has been modified as a multi-family dwelling, but most alterations have occurred at the rear and do not affect the character of the front facade. The house is in good condition and is fairly kept. It contributes to the character of the historic neighborhood.

Although the S. Harry Robertson House is not significant, it contributes to the historic district by virtue of its age, style, and architectural integrity. The house was constructed ca. 1920 at a cost of \$12,000 for S. Harry Robertson, the proprietor of Phoenix Photo Engraving, who lived there until the early 1940's.

SOURCES OF ABOVE INFORMATION/BIBLIOGRAPHY

Arizona Republican, August 7, 1920, 12:6.
City of Phoenix Building Permit Records.
Maricopa County Assessor's Records.
Maricopa County Recorder's Records.
Phoenix City Directories.
Sanborn Insurance Maps.

GEOGRAPHICAL DATA/LEGAL DESCRIPTION/VERBAL BOUNDARY DESCRIPTION

Lot 79, Chelsea Place.

		·
HISTORIC PROPERTY NAME Mardian Duplex		INVENTORY NO.
	Maricona	CSP-69 (C)
	QUAD/COUNTY MAP Phoenix Ouad	
٤ NO.		
•		
ASSESSOR'S PARCEL NO.		And the second
111-33-116		
PHONE		
ermott		
	序	
ZIP		
85021	N. A. Marie .	
DATE		
ates August 1982		
PHONE	· · · · · · · · · · · · · · · · · · ·	
ZIP		
85014		
DATE		
August 1982		
	8	
	100	
Less/Acre		
	y	
DATES		
DW 1 E 3	2.12	
	ASSESSOR'S PARCEL NO. 111-33-116 PHONE ermott ZIP 85021 DATE August 1982 PHONE ZIP 85014 DATE	QUAD/COUNTY MAP Phoenix Ouad ASSESSOR'S PARCEL NO. 111-33-116 PHONE ermott ZIP 85021 Ates DATE August 1982 PHONE ZIP 85014 DATE August 1982 ACREAGE Less/Acre

PHYSICAL DESCRIPTION

The one-story Mardian Duplex possesses design qualities unique in the Roosevelt Neighborhood. The house shows influences of the Prairie house and is reminiscent of Wright's Usonian houses. A broad, low-pitched, clay tile, hipped roof covers the L-shaped house casing deep shadows across the brick walls. Raked bed joints emphasize the horizontal lines of the house. The northeast corner of the house is opened to the outside by a large steel casement window, which wraps around that corner. The Mardian duplex represents an early example of the transition from the bungalow era to the modern age of residential styles. This house is in excellent condition, is very well kept, and is unaltered.

	OF SIGNIFICANCE/HISTORY
Prairie :	lex contributes importantly to the historic district as a result of its School influence and its construction materials. It was constructed in
1935.	
SOURCES OF	F ABOVE INFORMATION/BIBLIOGRAPHY
	City of Phoenix Building Permit Records. Maricopa County Assessor's Records. Maricopa County Recorder's Records. Phoenix City Directories. Sanborn Insurance Maps.
GEOGRAPHI	CAL DATA/LEGAL DESCRIPTION/VERBAL BOUNDARY DESCRIPTION
	Lot 80, Chelsea Place
THERA: C	OMMENTS /FUTURE DUANC FOR BRORESTY
SENERAL CO	OMMENTS/FUTURE PLANS FOR PROPERTY
ENERAL CO	OMMENTS/FUTURE PLANS FOR PROPERTY
ENERAL CO	OMMENTS/FUTURE PLANS FOR PROPERTY
ENERAL CO	OMMENTS/FUTURE PLANS FOR PROPERTY

HISTORIC PROPERTY NAME COUNTY Frank A. Jefferson House Maricopa COMMON PROPERTY NAME OUAD/COUNTY MAP Phoenix Quad PROPERTY LOCATION-STREET & NO. 53 West Willetta CITY, TOWN/VICINITY OF Phoénix OWNER OF PROPERTY Robert N. PHONE & Jetta M. Kilpatrick STREET & NO./P.O. BOX 53 West Willetta CITY, TOWN ZIP STATE Phoenix, Arizona 85003 FORM PREPARED BY DATE August 1982 Gerald A. Doyle & Associates STREET & NO./P.O. BOX PHONE 4331 North 12th Street 264-3082 CITY. TOWN STATE ZIP 85014 Phoenix Arizona PHOTO BY DATE Jeffrey Acker July 1982 VIEW Toward SW HISTORIC USE Single family residence ACREAGE PRESENT USE Less/Acre Single family residence ARCHITECT/BUILDER CONSTRUCTION/MODIFICATION DATES Constructed ca. 1920; modified 1949



INVENTORY NO.

CSP-70 (C)

PHYSICAL DESCRIPTION

The one-story, stuccoed home of Frank Jefferson is a simple, rectangular bungalow featuring a porte-cochere and a pergola. The multi-gabled asphaltshingled roof is distinguished by intersecting and overlapping gables. To the east of the front porch, an intersecting gabled roof forms a porte-cochere, which has had its original masonry columns replaced by steel pipe columns. A small pergola covers the west projection of the porch. The double-hung windows are set in segmental arched openings. Although the building has been slightly altered, it does retain most of its architectural integrity. In excellent condition and well kept, it contributes to the historic character of the neighborhood.

Although the Frank A Jefferson House is not significant, it contributes to the historic district by virtue of its age, style, and architectural integrity. Built ca. 1920, it was the residence of Frank A. Jefferson until ca. 1933. Jefferson, who owned his own realty company, served as secretary/treasurer of the Phoenix Real Estate Board. He was also secretary of the Phoenix, Arizona Club.

SOURCES OF ABOVE INFORMATION/BIBLIOGRAPHY

City of Phoenix Building Permit Records.
Maricopa County Assessor's Records.
Maricopa County Recorder's Records.
Phoenix City Directories.
Sanborn Insurance Maps.

GEOGRAPHICAL DATA/LEGAL DESCRIPTION/VERBAL BOUNDARY DESCRIPTION

Lot 81, Chelsea Place.

Maricopa

HISTORIC PROPERTY NAME COUNTY Eugene J. Trippel House COMMON PROPERTY NAME PROPERTY LOCATION-STREET & NO. 49 West Willetta ASSESSOR'S PARCEL NO. 111-33-118 CITY. TOWN/VICINITY OF Phoenix OWNER OF PROPERTY PHONE Bruce C. Marinics, et al. STREET & NO./P.O. BOX 49 West Willetta CJTY TOWN Phoenix Z1P 85003 STATE FORM PREPARED BY DATE August 1982 Gerald A. Doyle & Associates STREET & NO./P.O. BOX PHONE 4331 N. 12th Street 264-3082 CITY, TOWN STATE ZIP 85014 Phoenix Arizona PHOTO BY DATE July 1982 Jeffrey Acker Toward SW HISTORIC USE Single family residence ACREAGE PRESENT USE Single family residence .ess/acre ARCHITECT/BUILDER CONSTRUCTION/MODIFICATION DATES Constructed ca. 1919

QUAD/COUNTY MAP Phoenix Quad

INVENTORY NO.

CSP-71 (C)

PHYSICAL DESCRIPTION

The one-story, brick bungalow at 49 West Willetta is basically rectangular in plan and covered by a single, asphalt-shingled low-pitched gabled roof. An intersecting gabled roof which intersects the west side of the porch spans the driveway to form a porte-cochere. The white-painted, wood-shingled front gable features a lattice ventilator in a rectangular frame. Supporting both the porch and the porte-cochere are unique natural brick square columns, each of which is built in two portions. The low portion, about 30 inches square, is 4 feet high and supports the upper segment, which is only about 16 inches square. The long span of the porch has required the installation of two heavy wooden posts flanking the porch steps. Four-over-one windows fit the segmental arches. The house appears to be in excellent condition and well-maintained. The generous landscaping in the front yard has obscured the facade. The house is a contributing element in the historic streetscape.

The house at 49 West Willetta, constructed ca. 1919, was associated with Eugene J. Trippel, a prominent Arizonan. Trippel served in the 14th Territorial Assembly representing Gila County, was Deputy U. S. Collector in Yuma, founded and published the Yuma Times, served as Secretary of the Territorial Prison, and was Secretary of the Council of the 20th Legislature, among other endeavors. During his residence on Willetta (ca. 1920-ca. 1925), Trippel was Deputy State Examiner. Despite Trippel's prominence, he does not render the house individually significant, since his residency was comparatively brief. Nevertheless, the house contributes to the historic district by virtue of its age, style and integrity.

SOURCES OF ABOVE INFORMATION/BIBLIOGRAPHY

Arizona Republican, January 26, 1913, 10:3.

Chapman Publishing Company. Portrait and Biographical Record of Arizona. Chicago: Chapman Publishing Company, 1904.

Conners, Jo. Who's Who in Arizona, Vol. I. Tucson: Arizona Daily Star, 1913.


Maricopa County Assessor's Records.

Maricopa County Recorder's Records.

Phoenix City Directories. Sanborn Insurance Maps.

GEOGRAPHICAL DATA/LEGAL DESCRIPTION/VERBAL BOUNDARY DESCRIPTION Lot 82, Chelsea Place.

HISTORIC PROPERTY NAME				COUN	
					1ar
COMMON PROPERTY NAME				QUAD	
DRODEDTY LOCATION STREET				 -	ho
PROPERTY LOCATION-STREET 45 West Willetta	ε NO.				
	LACCEC	<u> </u>	16 040651 110		
CITY, TOWN/VICINITY OF Phoenix	111-	30K	'S PARCEL NO.	11	
OWNER OF PROPERTY Debra	1		IONE		
Dees & Debra D. Mever	ree	" "	IONE		1
STREET & NO./P.O. BOX		<u> </u>			
45 West Willetta					
CITY, TOWN STATE			ZIP	1)	
Phoenix Arizona			85003		
FORM PREPARED BY DATE					
Gerald A. Doyle & Associates August 1982					
STREET & NO./P.O. BOX		PH	ONE		
4331 N. 12th Street			264-3082		
CITY, TOWN STATE			ZIP		
Phoénix Arizona			85014	ll	
PHOTO BY			DATE		
Jeffrey Acker July 1982			July 1982		
VIEW					
Toward SW	·			`	1
HISTORIC USE					1
Single family residence			ACREAGE		
I WEDENI ODE		Less/acre	[[
			20374016		
ARCHITECT/BUILDER					
CONSTRUCTION/MODIFICATION	N DATE	-	Constructed		
ca. 1916: modified 1937		,	constructed		



INVENTORY NO.

PHYSICAL DESCRIPTION

This elegant bungalow at 45 West Willetta remains unaltered and in remarkably good condition. The front facade is commanded by the broad gable that spans the entry porch. The great stuccoed gable is decorated with half-timbers and a stylized, louvered ventilator. The projecting purlins are embellished with corbel braces. Unique square columns with deeply recessed rectangular panels support the porch roof. The asphalt-shingled roof is somewhat complex with intersecting gables and a shed dormer. Three tall chimneys are decorated with dentilled caps. A masonry string course surrounds the house at window head height. At the front porch, the openings consist of a central front door with bevelled glass lights, a pair of twelve-light French doors, and a wide double hung window with a 36-over-one sash pattern. The only intrusions to the house are the asphalt shingles and a chain link fence. A young palm tree growing against the porch foundations is a potential detriment to the bungalow's well-being. The landscaping is well maintained. This bungalow contributes to the historic character of the neighborhood.

STATEMENT OF SIGNIFICANCE/HISTORY
Although the house at 45 West Willetta, constructed ca. 1916, is not architecturally or historically significant, it contributes to the historic district by virtue of its age, style, and architectural integrity.
•
SOURCES OF ABOVE INFORMATION/BIBLIOGRAPHY
Maricopa County Assessor's Records. Maricopa County Recorder's Records. Phoenix City Directories. Sanborn Insurance Maps.
GEOGRAPHICAL DATA/LEGAL DESCRIPTION/VERBAL BOUNDARY DESCRIPTION
Lot 83, Chelsea Place.
GENERAL COMMENTS/FUTURE PLANS FOR PROPERTY
GENERAL COMMENTS/FOTORE FLANS FOR PROPERTY

Maricopa

HISTORIC PROPERTY NAME COUNTY Garland B. Couch House COMMON PROPERTY NAME PROPERTY LOCATION-STREET & NO. 41 West Willetta ASSESSOR'S PARCEL NO. 111-33-120 CITY, TOWN/VICINITY OF Phoenix OWNER OF PROPERTY PHONE 258-1371 Life Renewal Ministries, Inc. STREET & NO./P.O. BOX 801 North 6th Avenue CITY,TOWN Pheonix STATE Z1P 85003 FORM PREPARED BY DATE August 1982 Gerald A. Doyle & Associates STREET & NO./P.O. BOX 4331 N. 12th Street PHONE 264-3082 CITY, TOWN Phoenix STATE 85014 PHOTO BY Jeffrey Acker ያልቸያ 1982 VIEW Toward SE HISTORIC USE Single family residence ACREAGE PRESENT USE Rehabilitation Center for drug abusers and Less/acre alcholics ARCHITECT/BUILDER CONSTRUCTION/MODIFICATION DATES
Constructed ca. 1915; modified 1957

QUAD/COUNTY MAP Phoenix Quad

INVENTORY NO.

CSP-73 (C)

PHYSICAL DESCRIPTION

The irregular plan of the one-story bungalow at 41 West Willetta is reflected in elevation by a complex composition of cross-gables with intersecting gables. The front porch gable is open with thin structural members. The remaining ventilated gables are covered with wood shingles. Massive, square, brick columns support the two corners of the porch roof. Segmental arches span the masonry openings, which contain wide one-over-one windows. The wide front door is decorated with bevelled glass. The house and yard are fairly well maintained. The house is in fair condition yet has retained its architectural integrity. The neighborhood benefits from the historic character of this house.

TATEMENT OF SIGNIFICANCE/HISTORY	
nistoric district by virtue of its age.	not significant, it contributes to the , style, and setting. Constructed ca. land B. Couch, a physician. Couch lived O's.
·	
URCES OF ABOVE INFORMATION/BIBLIOGRAPH	Y
Maricopa County Assessor's Records. Maricopa County Recorder's Records Phoenix City Directories. Sanborn Insurance Maps.	
OGRAPHICAL DATA/LEGAL DESCRIPTION/VERB	AL BOUNDARY DESCRIPTION
ot 84, Chelsea Place.	
NERAL COMMENTS/FUTURE PLANS FOR PROPER	TY.
. "	

HISTORIC PROP					COUN	
Forrest Reese						<u>Mar</u>
COMMON PROPER	TY NAME				QUAD	/c0 2ho
PROPERTY LOCA 37 West Wille		& NO.		4		
CITY,TOWN/VIC Phoenix		111-:	SOR 33-	'S PARCEL NO. 121		
OWNER OF PROP	ERTY Leo F.	&	РН	ONE		
STREET & NO./ 37 West Wille	P.O. BOX					
CITY, TOWN Phoenix	STATE			ZIP		
FORM PREPARED				85003		
Gerald A. Doy	/le & Associ	iates		DATE August 1982		
STREET & NO./	P.O. BOX		PH	ONE		
4331 N. 12th	Street			264-3082		
CITY, TOWN Phoenix	STATE Arizona			ZIP 85014		
PHOTO BY Jeffrey Acker	•			DATE July 1982	-	·
VIEW Toward SE						·,
HISTORIC USE						
Single family	residence					
PRESENT USE ACREAGE						
Single family				Less/acre		
ARCHITECT/BUII	LDER					
CONSTRUCTION/		DATES	5 (Constructed		
LCa. 1320: 11100	III 180 1343				L	



INVENTORY NO.

PHYSICAL DESCRIPTION

The one-story, stuccoed brick bungalow, once belonging to Dr. Forrest Reese, is a small structure covered with a wood-shingled, gabled roof. A porte-cochere is formed by an offset projection of the main gable. A front porch is sheltered by an intersecting gabled roof, whose end wall is simply covered by horizontal wood siding. In addition to wood siding, the main gables feature square, louvered ventilators. Exceedingly plain, square columns uphold the porch and porte-cochere. Small double-hung windows are fitted in the segmental arched masonry openings. Long ago, the front entrance was modified and the porch was infilled. These alterations were executed in a sympathetic manner that has not sullied the architectural integrity of the house. This unassuming little house is in good condition and is well maintained. The Reese House is an asset to the neighborhood.


The Forrest Reese House is noteworthy for its association with Dr. Forrest Reese, a prominent Phoenix eye, ear, nose, and throat specialist. Reese came to Phoenix in 1919 from Illinois, after serving in World War I as a surgeon in France. In addition to his medical practice, Reese was prominent in the cultural and civic affairs of Phoenix. He was president of the Phoenix Lion's Club in 1929 and 1930, was a member of the Arizona Club, and was active in the Phoenix Little Theater, directing and acting in many productions. Reese lived at 37 West Willetta from the time it was constructed, ca. 1920, until the early 1960's. As a result of its age, style, and association with Forrest Reese, the house contributes to the historic district.

SOURCES OF ABOVE INFORMATION/BIBLIOGRAPHY

Arizona Republic, October 3, 1939, 44:1. City of Phoenix Building Permit Records. Maricopa County Assessor's Records. Maricopa County Recorder's Records. Phoenix City Directories. Sanborn Insurance Maps.

GEOGRAPHICAL DATA/LEGAL DESCRIPTION/VERBAL BOUNDARY DESCRIPTION Lot 85, Chelsea Place.

HISTORIC PROPERTY NAME		COUNTY
Barnett E. Marks House		Maricopa
COMMON PROPERTY NAME		QUAD/COUNTY MAP
		Phoenix Quad
PROPERTY LOCATION-STREET & 33 West Willetta	NO.	
Phoenix	SSESSOR'S PARCEL NO. 111-33-122	
OWNER OF PROPERTY Sally A. Miller	PHONE 252-7821	
STREET & NO./P.O. BOX 33 West Willetta		
CITY,TOWN STATE Phoenix Arizona	Z1P 85003	17
FORM PREPARED BY Gerald A. Doyle & Associat		, , ,
STREET & NO./P.O. BOX 4331 N. 12th Street	PHONE 264-3082	
CITY,TOWN STATE Phoenix Arizona	21P 85014	
PHOTO BY Jeffrey Acker	DATE July 1982	\
VIEW Toward SW		4
HISTORIC USE Single family residence		,
PRESENT USE Multi-family residence	ACREAGE Less/acre	
ARCHITECT/BUILDER		, i
CONSTRUCTION/MODIFICATION D ca. 1914; modified 1936 &		
Cue 1717 HOULLIEU 1730 d	1-7-2-7-0	



INVENTORY NO. CSP-75 (S)

PHYSICAL DESCRIPTION

An outstanding example of the Mission Revival influence on domestic architecture. the Barnett E. Marks House retains its original character in excellent condition. The L-shape front porch and porte-cochere disguise the basically rectangular floor plan. A smaller, second-floor mass (perhaps the original screened sleeping room) sits atop the main block of the house. Both curvilinear and rectalinear parapets, delineated by a continuous concrete coping, create a rhythmic silhouette where building meets sky. Massive columns uphold the slightly pointed porch spans. The house is summarily characterized by its planar surfaces, small fenestration, and delineated, dynamic profiles. A small, octagonal bay window with a fragment of clay tile roof intersects the entrance bay of the front porch. Canvas awnings have been installed at the wide second floor windows.

The Barnett E.Marks House is architecturally significant as an outstanding example of a Mission Revival residence and is historically significant for its association with Barnett Ellis Marks.

Constructed ca. 1914, the house combines slightly peaked arched porch openings, a small niche, a curvilinear parapet, and more angular geometric parapets to create a striking silhouette. Although not a pure Mission Revival style, the resulting design is a masterful work, unique in its execution.

From ca. 1914 until the early 1940s, the house was owned by Barnett E. Marks. Marks a prominent Phoenix attorney, came to Arizona from Chicago in 1906. During his distinguished career, he served as Deputy County Attorney for Maricopa County and as Assistant U. S. Attorney for the District of Arizona. Additionally, he served as chairman of the Phoenix Chamber of Commerce, president of the Arizona Society for Crippled Children, and president of the Phoenix Coordinating Council. He was also a member of many social and fraternal organizations.

For its outstanding architectural qualities and its association with Barnett E. Marks, the house appears to be eligible for individual nomination to the National Register.

SOURCES OF ABOVE INFORMATION/BIBLIOGRAPHY

City of Phoenix Building Permit Records.

Leeper, Gertrude Bryan and House, Maude Morris, Who's Who in Arizona in Business, Professions, and the Arts. Phoenix: Arizona Survey Publishing Company, 1938.

Maricopa County Assessor's Records.

Maricopa County Recorder's Records.

Moore, John M. Who Is Who in Arizona. Phoenix: John M. Moore, 1958.

Norman, R. O. Norman's Who's Who for Arizona, 1951-1952. Portland, Oregon:

R. O. Norman, 1952.

Phoenix City Directories.

Sanborn Insurance Maps.

GEOGRAPHICAL DATA/LEGAL DESCRIPTION/VERBAL BOUNDARY DESCRIPTION

Lot 86 & W2 Lot 87, Chelsea Place.

HISTORIC PROPERTY NAME H. E. Shaw House COMMON PROPERTY NAME The Edyptian Bungalow PROPERTY LOCATION-STREET & NO. 27 West Willetta CITY, TOWN/VICINITY OF Phoenix OWNER OF PROPERTY Michael J. Rouse STREET & NO./P.O. BOX 27 West Willetta CITY, TOWN CITY TOWN Phoenix Arizona STREET & NO./P.O. BOX 27 West Willetta CITY, TOWN Phoenix Arizona STREET & NO./P.O. BOX 27 West Willetta CITY, TOWN Phoenix Arizona SSO03 FORM PREPARED BY Gerald A. Doyle & Associates August 1982 STREET & NO./P.O. BOX CITY, TOWN Arizona SSO14 PHONE 4331 N. 12th Street CITY, TOWN STATE TIP Phoenix Arizona SSO14 PHOTO BY Jeffrey Acker July 1982 VIEW TOWARD TOWARD TOWARD ACREAGE Single family residence PRESENT USE Single family residence Less/acre ARCHITECT/BUILDER HOME Builder CONSTRUCTION/MODIFICATION DATES				
COMMON PROPERTY NAME The Edyptian Bungalow PROPERTY LOCATION-STREET & NO. 27 West Willetta CITY,TOWN/VICINITY OF III-33-123 COMMER OF PROPERTY Michael J. Rouse STREET & NO./P.O. BOX 27 West Willetta CITY,TOWN CITY,TOWN STATE Phoenix Arizona STREET & NO./P.O. BOX 27 West Willetta CITY,TOWN Phoenix Arizona FORM PREPARED BY Gerald A. Doyle & Associates August 1982 STREET & NO./P.O. BOX 4331 N. 12th Street 254-3082 CITY,TOWN STATE Alp Phoonix Arizona SSO14 PHOTO BY JUTY 1982 VIEW TOWARD VIEW TOWA	HISTORIC PROPERTY NAME		COUNTY	INVENTORY NO.
The Eqyptian Bungalow PROPERTY LOCATION-STREET & NO. 27 West Willetta CITY, TOWN/VICINITY OF III-33-123 OWNER OF PROPERTY Michael J. Rouse STREET & NO./P.O. BOX 27 West Willetta CITY, TOWN Phoenix Arizona STORET & NO./P.O. BOX 27 West Willetta CITY, TOWN STATE August 1982 STREET & NO./P.O. BOX PHONE 4331 N. 12th Street CITY, TOWN STATE ZIP Phoenix Arizona S5014 PHOTO BY Jeffrey Acker VIEW Toward SW HISTORIC USE Single family residence PRESENT USE Single family residence PRESENT USE Single family residence PRESENT USE CONSTRUCTION/MODIFICATION DATES	H. E. Shaw House		Maricopa	CSP-76 (S)
PROPERTY LOCATION-STREET & NO. 27 West Willetta CITY,TOWN/VICINITY OF ASSESSOR'S PARCEL NO. Phoenix 111-33-123 OWNER OF PROPERTY PHONE 258-9905 STREET & NO./P.O. BOX 27 West Willetta CITY,TOWN Arizona 85003 FORM PREPARED BY DATE August 1982 STREET & NO./P.O. BOX PHONE 264-3082 CITY,TOWN STATE August 1982 STREET & NO./P.O. BOX PHONE 264-3082 CITY,TOWN STATE ZIP AUgust 1982 CITY,TOWN STATE ZIP AUgust 1982 STREET & NO./P.O. BOX PHONE 264-3082 CITY,TOWN STATE ZIP AUgust 1982 VIEW Jeffrey Acker July 1982 VIEW TOWARD SW HISTORIC USE Single family residence PRESENT USE Single family residence Less/acre ARCHITECT/BUILDER HOME Builders, builder CONSTRUCTION/MODIFICATION DATES	COMMON PROPERTY NAME		QUAD/COUNTY MAP	
27 West Willetta CITY,TOWN/VICINITY OF ASSESSOR'S PARCEL NO. Phoenix 111-33-123 OWNER OF PROPERTY PHONE 258-9905 STREET & NO./P.O. BOX 27 West Willetta CITY,TOWN STATE Phoenix Arizona 85003 FORM PREPARED BY Gerald A. Doyle & Associates August 1982 STREET & NO./P.O. BOX PHONE 4331 N. 12th Street 264-3082 CITY,TOWN STATE ZIP Phoenix Arizona 85014 PHOTO BY Jeffrey Acker July 1982 VIEW TOWARD STATE July 1982 VIEW TOWARD STATE Single family residence PRESENT USE Single family residence Less/acre ARCHITECT/BUILDER HOME BUIlders builder CONSTRUCTION/MODIFICATION DATES	The Egyptian Bungalow		Phoenix Ouad	
CITY,TOWN/VICINITY OF PHONE 111-33-123 OWNER OF PROPERTY PHONE 258-9905 STREET & NO./P.O. BOX 27 West Willetta CITY,TOWN STATE Phoenix Arizona 85003 FORM PREPARED BY DATE August 1982 STREET & NO./P.O. BOX PHONE 264-3082 CITY,TOWN STATE ZIP PHONE 217,TOWN STATE ZIP Phoenix Arizona 85014 PHOTO BY Jeffrey Acker July 1982 VIEW TOWARD SW HISTORIC USE Single family residence PRESENT USE Single family residence Less/acre ARCHITECT/BUILDER HOME 2016 ACREAGE ACREAGE LESS/acre ARCHITECT/BUILDER HOME Builder CONSTRUCTION/MODIFICATION DATES	PROPERTY LOCATION-STREET	ε NO.		
Phoenix 111-33-123 OWNER OF PROPERTY PHONE Michael J. Rouse 258-9905 STREET & NO./P.O. BOX 27 West Willetta CITY, TOWN STATE Phoenix Arizona 85003 FORM PREPARED BY DATE Gerald A. Doyle & Associates August 1982 STREET & NO./P.O. BOX PHONE 4331 N. 12th Street 264-3082 CITY, TOWN STATE ZIP Phoenix Arizona 85014 PHOTO BY Jeffrey Acker July 1982 VIEW TOWARD SW HISTORIC USE Single family residence PRESENT USE Single family residence Less/acre ARCHITECT/BUILDER HOME Builders. builder CONSTRUCTION/MODIFICATION DATES	27 West Willetta	*		
OWNER OF PROPERTY Michael J. Rouse STREET & NO./P.O. BOX 27 West Willetta CITY, TOWN Phoenix Arizona FORM PREPARED BY Gerald A. Doyle & Associates STREET & NO./P.O. BOX 4331 N. 12th Street CITY, TOWN PHONE 4331 N. 12th Street 264-3082 CITY, TOWN STATE ZIP Phoenix Arizona 85014 PHOTO BY Jeffrey Acker July 1982 VIEW TOWARD SW HISTORIC USE Single family residence PRESENT USE Single family residence Less/acre ACREAGE Less/acre HOME Builders, builder CONSTRUCTION/MODIFICATION DATES	CITY, TOWN/VICINITY OF			
Michael J. Rouse 258-9905 STREET & NO./P.O. BOX 27 West Willetta CITY,TOWN STATE 85003 FORM PREPARED BY Arizona 85003 FORM PREPARED BY August 1982 STREET & NO./P.O. BOX PHONE 264-3082 CITY,TOWN STATE ZIP Phoenix Arizona 85014 PHOTO BY Jeffrey Acker July 1982 VIEW Toward SW HISTORIC USE Single family residence PRESENT USE Single family residence Less/acre ARCHITECT/BUILDER HOME Builders, builder CONSTRUCTION/MODIFICATION DATES		111-33-123		
STREET & NO./P.O. BOX 27 West Willetta CITY, TOWN STATE ZIP Phoenix Arizona 85003 FORM PREPARED BY Gerald A. Doyle & Associates August 1982 STREET & NO./P.O. BOX PHONE 4331 N. 12th Street 264-3082 CITY, TOWN STATE ZIP Phoenix Arizona 85014 PHOTO BY Jeffrey Acker July 1982 VIEW Toward SW HISTORIC USE Single family residence PRESENT USE Single family residence Less/acre ARCHITECT/BUILDER HOME Builders. builder CONSTRUCTION/MODIFICATION DATES		PHONE		
27 West Willetta CITY, TOWN Arizona 85003 FORM PREPARED BY DATE Gerald A. Doyle & Associates August 1982 STREET & NO./P.O. BOX PHONE 4331 N. 12th Street 264-3082 CITY, TOWN STATE ZIP Phoenix Arizona 85014 PHOTO BY Jeffrey Acker July 1982 VIEW Toward SW HISTORIC USE Single family residence PRESENT USE Single family residence Less/acre ARCHITECT/BUILDER HOME Builders, builder CONSTRUCTION/MODIFICATION DATES	Michael J. Rouse	258-9905		
CITY, TOWN Arizona 85003 FORM PREPARED BY DATE August 1982 STREET & NO./P.O. BOX PHONE 264-3082 CITY, TOWN STATE ZIP 85014 Phoenix Arizona 85014 Photo BY Jeffrey Acker July 1982 VIEW TOward SW HISTORIC USE Single family residence PRESENT USE Single family residence ACREAGE Less/acre ARCHITECT/BUILDER Home Builders, builder CONSTRUCTION/MODIFICATION DATES	STREET & NO./P.O. BOX			
Phoenix Arizona 85003 FORM PREPARED BY Gerald A. Doyle & Associates August 1982 STREET & NO./P.O. BOX PHONE 4331 N. 12th Street 264-3082 CITY, TOWN STATE ZIP Phoenix Arizona 85014 PHOTO BY Jeffrey Acker July 1982 VIEW TOWARD SW HISTORIC USE Single family residence PRESENT USE Single family residence ACREAGE Less/acre ARCHITECT/BUILDER Home Builders. builder CONSTRUCTION/MODIFICATION DATES			5	
FORM PREPARED BY Gerald A. Doyle & Associates August 1982 STREET & NO./P.O. BOX PHONE 4331 N. 12th Street 264-3082 CITY, TOWN STATE ZIP Phoenix Arizona 85014 PHOTO BY Jeffrey Acker July 1982 VIEW Toward SW HISTORIC USE Single family residence PRESENT USE Single family residence Less/acre ARCHITECT/BUILDER Home Builders builder CONSTRUCTION/MODIFICATION DATES	CITY, TOWN STATE	ZIP		
Gerald A. Doyle & Associates August 1982 STREET & NO./P.O. BOX PHONE 4331 N. 12th Street 264-3082 CITY, TOWN STATE ZIP Phoenix Arizona 85014 PHOTO BY Jeffrey Acker July 1982 VIEW Toward SW HISTORIC USE Single family residence PRESENT USE Single family residence Less/acre ARCHITECT/BUILDER Home Builders, builder CONSTRUCTION/MODIFICATION DATES	L	85003		
STREET & NO./P.O. BOX 4331 N. 12th Street CITY, TOWN STATE Phoenix Arizona B5014 PHOTO BY Jeffrey Acker VIEW Toward SW HISTORIC USE Single family residence PRESENT USE Single family residence ACREAGE Single family residence ACREAGE Less/acre ARCHITECT/BUILDER Home Builders. builder CONSTRUCTION/MODIFICATION DATES	•			
4331 N. 12th Street CITY, TOWN STATE ZIP Phoenix Arizona 85014 PHOTO BY Jeffrey Acker VIEW Toward SW HISTORIC USE Single family residence PRESENT USE Single family residence ACREAGE Less/acre ARCHITECT/BUILDER Home Builders, builder CONSTRUCTION/MODIFICATION DATES	Gerald A. Doyle & Associa			
CITY, TOWN STATE ZIP Phoenix Arizona 85014 PHOTO BY Jeffrey Acker July 1982 VIEW Toward SW HISTORIC USE Single family residence PRESENT USE Single family residence Less/acre ARCHITECT/BUILDER Home Builders. builder CONSTRUCTION/MODIFICATION DATES				
Phoenix Arizona 85014 PHOTO BY Jeffrey Acker VIEW Toward SW HISTORIC USE Single family residence PRESENT USE Single family residence ACREAGE Less/acre ARCHITECT/BUILDER Home Builders, builder CONSTRUCTION/MODIFICATION DATES		264-3082		
PHOTO BY Jeffrey Acker VIEW Toward SW HISTORIC USE Single family residence PRESENT USE Single family residence Less/acre ARCHITECT/BUILDER Home Builders, builder CONSTRUCTION/MODIFICATION DATES				
Jeffrey Acker VIEW Toward SW HISTORIC USE Single family residence PRESENT USE Single family residence Less/acre ARCHITECT/BUILDER Home Builders, builder CONSTRUCTION/MODIFICATION DATES		85014		
VIEW Toward SW HISTORIC USE Single family residence PRESENT USE Single family residence ACREAGE Less/acre ARCHITECT/BUILDER Home Builders, builder CONSTRUCTION/MODIFICATION DATES		DATE		
Toward SW HISTORIC USE Single family residence PRESENT USE Single family residence ACREAGE Less/acre ARCHITECT/BUILDER Home Builders, builder CONSTRUCTION/MODIFICATION DATES	Jeffrey Acker	July 1982		
HISTORIC USE Single family residence PRESENT USE Single family residence ARCHITECT/BUILDER Home Builders, builder CONSTRUCTION/MODIFICATION DATES	Y I EW			
Single family residence PRESENT USE Single family residence ACREAGE Less/acre ARCHITECT/BUILDER Home Builders, builder CONSTRUCTION/MODIFICATION DATES			44	
PRESENT USE Single family residence ARCHITECT/BUILDER Home Builders, builder CONSTRUCTION/MODIFICATION DATES				
Single family residence Less/acre ARCHITECT/BUILDER Home Builders, builder CONSTRUCTION/MODIFICATION DATES	Single family residence			
ARCHITECT/BUILDER Home Builders. builder CONSTRUCTION/MODIFICATION DATES				
Home Builders, builder CONSTRUCTION/MODIFICATION DATES		Less/acre		
CONSTRUCTION/MODIFICATION DATES	ARCHITECT/BUILDER			
Constructed 1914; modified 1982				
	Constructed 1914; modified	1 1982		- 1 1 1 1 1 1 1 1 1 1 1 1 1 1 1 1 1 1 1

PHYSICAL DESCRIPTION

The one-and-a-half story, stuccoed house, originally owned by H. E. Shaw, is described by contemporary accounts as being an "Egyptian Bungalow." The character of the house makes it look as though it were from the pages of a storybook. The remarkable detailing of common bungalow design elements distinguish this house as a unique architectural substyle. The rectangular plan is covered by a single sweeping gabled roof, whose ridge parallels the street. The offset front porch is covered by a shed roof, which is a continuation of the front slope of the main roof. A small decorative gabled dormer emphasizes the porch and breaks the horizontal line of the fascia. Two remarkable battered columns with abstracted lotus blossom capitals support the eliptical arch upon which the porch roof rests. A wide, yet low, shed dormer with six narrow lights peeks out from the front slope. Wide double-hung windows are embellished by decorative lintels. The house has recently been restored in a very sympathetic manner to the historic fabric. However, the landscaping is not in keeping with designs of the day, but rather is executed in a more "naturalist" manner, which tends to enhance the exotic qualities of the bungalow. Unfortunately that type of landscaping is difficult to maintain and now suffers from lack of attention.

The H. E. Shaw House is significant for its unique bungalow design. Completed in February 1914 by Home Builders, the house combines a bungalow plan with elaborate details to create, as it was described in a 1913 Arizona Republican article, an "Egyptian bungalow." This effect is achieved primarily by the battered elephantine columns supporting the roof. Additionally, the decorative lintels and jig-saw cut bargeboards at the front gable give the bungalow a "doll house" appearance. Craftsman style details on the interior include an inglenook and built-in cabinetry. For its architectural qualities, the H. E. Shaw House appears to be individually eligible for the National Register.

SOURCES OF ABOVE INFORMATION/BIBLIOGRAPHY

Arizona Republican, November 23, 1913, Sec. 2, 1:1; February 8, 1914, Sec. 3, 2:3. Maricopa County Assessor's Records. Maricopa County Recorder's Records.

Phoenix City Directories.

Sanborn Insurance Maps.

GEOGRAPHICAL DATA/LEGAL DESCRIPTION/VERBAL BOUNDARY DESCRIPTION

E2 Lot 87 & W2 Lot 88, Chelsea Place.