

Form No. 10-301a (Rev. 10-74)

## UNITED STATES DEPARTMENT OF THE INTERIOR NATIONAL PARK SERVICE

## NATIONAL REGISTER OF HISTORIC PLACES PROPERTY PHOTOGRAPH FORM

FOR NPS USE ONLY
RECIEVEDEP 1 9 1977

DATE ENTERED AUG: 2 1978

SEE INSTRUCTIONS IN HOW TO COMPLETE NATIONAL REGISTER FORMS

TYPE ALL ENTRIES -- ENCLOSE WITH PHOTOGRAPH

1 NAME

HISTORIC

Lew M. Meder House

AND/OR COMMON Same

**2 LOCATION** 

CITY, TOWN

Carson City

\_\_\_VICINITY OF

Nevada

STATE

Carson City County

3 PHOTO REFERENCE

Robert Fink, Div. of Historic Preservation

EOFPHOTO September, 1977

NEGATIVE FILED AT and Archeology

Division of H.P.&A., 201 S. Fall St. Carson City, Nevada 89710

4 IDENTIFICATION

DESCRIBE VIEW, DIRECTION, ETC. IF DISTRICT, GIVE BUILDING NAME & STREET

Detail view of bay window located on south side of house. Note details, typical of house ornamentation on all sides.

Because of large trees, overall view is impossible. Please refer to HABS documentation (NV. 13-27)

PHOTO NO.

1. of 1. GPO 892.454



CARSON CITY NV.

AUG 2 1978


PHOTO 1 OF 6

VIEW OF EAST FRADE

PROPERTY OF THE MATIONAL RESISTER

APRIL, 1978

DIVISION OF HISTORIC PRESERVATION



LEW MEDER HOUSE (CARSON CITY) NV. AUG 2 1978 PHOTO 2 OF 6 VIEW OF SE CORNER PROPERTY OF THE NATIONAL RESIDER APRIL, 1474 DAP4 A



AUG 2 1978

PHOTO 3 OF 6

VIEW OF SOUTH FROMDE MID-SECTION


APRIL, 1974

PROPERTY OF THE NATIONAL ASSISTER



CARSON CITY, NU. PHOTO 4 OF 6 AUG 2 1978 APRIL, 1978 VIEW OF REAR PORTION OF SOUTH FACADE

THE MARKET RESIDER




CARSON CITY) NV.

4/1978

4/1978

MATTERIAL DESCRIPTION OF THE NATIONAL DESCRIPTION



CHEST CITY ALL I TOR PROPER 6 OF C HEW THROUGH TREES OF HIT COMMENTE OF LONG! A FIRST Programme St.