


IDENTIFICATION OF HISTORIC STRUCTURES CHRISTIANSTED NAT. HISTORIC SITE

Locations of individual structures at Christian sted are shown on the attached 8x10 photograph.

- 1. There is no number 1
- 2. Fort Christianvaern
- 3. Customs House or Old Library
- 4. Scale House
- 5. Steeple Building

- 6. Post Office
- 7. Bovernment House





Form No. 10-301a (Pev. 10-7:+)

UNITED STATES DEPARTMENT OF THE INTERIOR NATIONAL PARK SERVICE

NATIONAL REGISTER OF HISTORIC PLACES PROPERTY PHOTOGRAPH FORM

FOR NPS USE ONLY JUN 1 0 1976 RECEIVED DATE ENTERED 10.15.64

SEE INSTRUCTIONS IN HOW TO COMPLETE NATIONAL REGISTER FORMS

NAME

FORT CHRISTIANVAERN HISTORIC

AND/OR COMMON

FORT CHRISTIANVAERN

LOCATION

CITY, TOWN

NEGATIVE FILED AT

__VICINITY OF CHRISTIANSTED, ST.CROIX

Star Route 00864, Cotton Valley, St. Croix V.I. 00820

WHARF

TYPE ALL ENTRIES ENCLOSE WITH PHOTOGRAPH

COUNTY NONE

STATE U.S. VIRGIN ISLANDS

PHOTO REFERENCE

PHOTO CREDIT FRANK PELLIGRINI

DATE OF PHOTO


SEPTEMBER, 1975

PHOTO NO.

IDENTIFICATION

DESCRIBE VIEW, DIRECTION, ETC. IF DISTRICT, GIVE BUILDING NAME & STREET

PHOTO WAS TAKEN FACING SOUTH



UNITED STATES DEPARTMENT OF THE INTERIOR NATIONAL PARK SERVICE

NATIONAL REGISTER OF HISTORIC PLACES PROPERTY PHOTOGRAPH FORM

RECEIVED JUN 1 0 1976

SEE INSTRUCTIONS IN HOW TO COMPLETE NATIONAL REGISTER FORMS

TYPE ALL ENTRIES ENCLOSE WITH PHOTOGRAPH

1 NAME

HISTORIC

CUSTOMS HOUSE

HS #6

AND/OR COMMON

OLD LIBRARY

2 LOCATION

CITY, TOWN

__VICINITY OF

COUNTY

FORT CHRISTIANSTED

STATE

U.S. VIRGIN ISLANDS

3 PHOTO REFERENCE

PHOTO CREDIT

FRANK PELLIGRINI

DATE OF PHOTO

NONE

September 1975

NEGATIVE FILED AT Star Route 00864, St . Croix , V.I. 00820

4 IDENTIFICATION

DESCRIBE VIEW, DIRECTION, ETC. IF DISTRICT, GIVE BUILDING NAME & STREET

CHRISTIANSTED, ST. CROIX

PHOTO NO.

PHOTO WAS TAKEN FACING NORTHWEST

3



Form No. 10-301a (Pev. 10-7 +)

UNITED STATES DEPARTMENT OF THE INTERIOR
NATIONAL PARK SERVICE

NATIONAL REGISTER OF HISTORIC PLACES
PROPERTY PHOTOGRAPH FORM

FOR NPS USE ONLY

RECEIVED JUN 1 0 1976

10.15-65

.

SEE INSTRUCTIONS IN HOW TO COMPLETE NATIONAL REGISTER FORMS

TYPE ALL ENTRIES ENCLOSE WITH PHOTOGRAPH

1 NAME

HISTORIC SCALE HOUSE

H.S.# 5

DATE ENTERED

AND/OR COMMON

VISITORS BUREAU

2 LOCATION

CITY, TOWN

CHRISTIANSTED, ST.CROIX WHAR

WHARF AREA

NONE

STATE

U.S. VIRGIN ISLANDS

PHOTO REFERENCE

PHOTO CREDIT FRANK PELLIGRINI

DATE OF PHOTO September 1975


NEGATIVE FILED AT Star Route 00864, Cotton Valley, St. Croix, V.I. 00820

4 IDENTIFICATION

DESCRIBE VIEW, DIRECTION, ETC. IF DISTRICT, GIVE BUILDING NAME & STREET

РНОТО NO.

Photo was taken from old library facing west, 4
Photo shows front of Building facing King Street and old Library



UNITED STATES DEPARTMENT OF THE INTERIOR
NATIONAL PARK SERVICE

NATIONAL REGISTER OF HISTORIC PLACES PROPERTY PHOTOGRAPH FORM

FOR NPS USE ONLY

RECEIVED JUN 1 0 1976

DATE ENTERED 2015.44

SEE INSTRUCTIONS IN HOW TO COMPLETE NATIONAL REGISTER FORMS

TYPE ALL ENTRIES ENCLOSE WITH PHOTOGRAPH

1 NAME

HISTORIC

DANISH LUTHERAN "CHURCH OF THE LORD SABBATH"

AND/OR COMMON

STEEPLE BUILDING

LOCATION

CITY, TOWN

___VICINITY OF

COUNTY

POST OFFICE

STATE

NONE

U.S. VIRGIN ISLANI

3 PHOTO REFERENCE

PHOTO CREDIT

FRANK PELLIGRINI

DATE OF PHOTO

SEPTEMBER, 1975

NEGATIVE FILED AT

Star Route 00864, Cotton Valley, St. Croix V.I. 00820


IDENTIFICATION

DESCRIBE VIEW, DIRECTION, ETC. IF DISTRICT, GIVE BUILDING NAME & STREET

CHRISTIANSTED, ST. CROIX

PHOTO NO. 5

PHOTO WAS TAKEN ON HOSPITAL STREET FACING SOUTH



UNITED STATES DEPARTMENT OF THE INTERIOR NATIONAL PARK SERVICE

NATIONAL REGISTER OF HISTORIC PLACES PROPERTY PHOTOGRAPH FORM

RECEIVED JUN 1 0 1976

DATE ENTERED /0.7576 4

SEE INSTRUCTIONS IN HOW TO COMPLETE NATIONAL REGISTER FORMS

TYPE ALL ENTRIES ENCLOSE WITH PHOTOGRAPH

1 NAME

HISTORIC

DANISH WEST INDIA AND GUINEA COMPANY WAREHOUSE

AND/OR COMMON

U.S.POST OFFICE

2 LOCATION

CITY, TOWN

CHRISTIANSTED, ST. CROIX STEEPLE BUILDING

NONE US VIRGIN ISLANDS

3 PHOTO REFERENCE

PHOTO CREDIT

FRANK PELLIGRINI

DATE OF PHOTO

SEPTEMBER 1975

NEGATIVE FILED AT

Star Route 00864, Cotton Valley, St. Croix, V.I. 00820

4 IDENTIFICATION

DESCRIBE VIEW, DIRECTION, ETC. IF DISTRICT, GIVE BUILDING NAME & STREET

PHOTO NO.

6



Form No. 10-301a

UNITED STATES DEPARTMENT OF THE INTERIOR

NATIONAL REGISTER OF HISTORIC PLACES PROPERTY PHOTOGRAPH FORM

FOR NPS USE ONLY

JUN 1 0 1976

DATE ENTERED /0//5/4

SEE INSTRUCTIONS IN HOW TO COMPLETE NATIONAL REGISTER FORMS

TYPE ALL ENTRIES ENCLOSE WITH PHOTOGRAPH

1 NAME

HISTORIC

GOVERNMENT HOUSE

HS. #1

AND/OR COMMON GOVERNMENT HOUSE

2 LOCATION

CITY, TOWN

CHRISTIANSTED, ST. CROIX KING STREET

COUNTY NONE

U.S.VIRGIN ISLANDS

3 PHOTO REFERENCE

PHOTO CREDIT

FRANK PELLIGRINI

DATE OF PHOTO

SEPTEMBER 1975

STAR ROUTE 00864, Cotton Valley, St. Croix, V.I. 00820

4 IDENTIFICATION

DESCRIBE VIEW, DIRECTION, ETC. IF DISTRICT, GIVE BUILDING NAME & STREET

PHOTO NO.

PHOTO WAS TAKEN FACING SOUTH ON KING STREET

7




- 67 East Street Christiansted Historic District (5 on map)
- 2. Christiansted, St. Croix, U.S.V.I.
- 3. Samuel N. Stokes
- 4. May 20, 1976
- 5. Planning Office, U.S.V.I.
- 6. East Corner
- 7. Roll 8, Exp. 5A



(U.S. Custumbrase and	Post Jeffice ~ new (RS	Z. V	288
Unistidusted National		Islands		シレゴ
		٠,		
	Reproduced from the collection of the Libi	ary of Congress		
		HISTORIC A	MERICAN BUILDING	GS SURVEY ative)
		Jack &	Boucher, F	, 19 <u>60</u>



- Bjerge Christiansted Historic District (7 on map)
- 2. Christiansted, St. Croix, U.S.V.I.
- 3. Samuel N. Stokes
- 4. May 20, 1976
- 5. Planning Office, U.S.V.I.
- 6. South Corner
- 7. Roll 8, Exp. 11A



Christiansted National Moderic Site Shristiansted, St. Croix Island, Christiansted, St. Croix Island photocopy of cally port by Jensi Fries, 1741, from original in Rig sorcivet Museum

10-15-66 dio. a.



DAV:0 Hamilton Jackson MONUMENT LCS 91556 CHRI St- Croix, V. I. View from NW

March 1996



BAND STAND LCS 91565 CHRI St. Croix, V. I. View from NE March 1996



Fort Christiansvaem Stable Building LCS 91554 Christiansten -- CHRI St. Croix, U.I. view from NE

March 1996



DANISH CUSTOM HOUSE LCS 00190 CHRI St- Croix, V. I. view from N MARCH 1996



Scale House LCS ooig! CHRI St- Croix, V.I. view from Sw MARCH 1996



DANISH West India + GuiNer Co. Warehouse LLS 07079 CHRI St- Croix, U. I, view from 5

MArch 1996



FORT Christians unern, interior LCS 00188 CHRI St. Croix, U.I.

MArch 1996



Steeple Building LCS ool87 CHRI St. Croix, V.I. view from N MArch 1996