

Location:

Photographer: Drife: Louistion of Negative:

Description:

Photograph Number:

#### P.S. duPONT SCHOOL

34 ST. BETWEEN MONROE & FRANKLIN WILM. DE. PATRICIA A. MALEY DECEMBER 1985 CITY OF WILMINGTON MAYORS OFFICE PLANNING DIVISION

PEDIMENT WITH CUPOLA



Location:

Photographer: Date: Location of Negative: P.S. duPONT SCHOOL

· . .


34ST. BETWEEN MONROE & FRANKLIN WILM. DE. PATRICIA A. MALEY DECEMBER 1985

CITY OF WILMINGTON MAYORS OFFICE PLANNING DIVISION

Description:

Photograph Number:

FRONT FACADE SECOND AND THIRD FLOORS SHOWN



Location:

Photographer: Date: Location of Negative:

. /

Description:

Photograph Number:

## P.S. duPONT SCHOOL

34 ST. BETWEEN MONROE & FRANKLIN WILM. DE. PATRICIA A. MALEY DECEMBER 1985

## CITY OF WILMINGTON MAYOR, S OFFICE PLANNING DIVISION

FRONT FACADE WITH COLUMNS



Location:

Photographer: Date: Location of Negative: P.S. duPONT SCHOOL

34 ST. BETWEEN MONROE & FRANKLIN WILM. DE. PATRICIA A. MALEY DECEMBER 1985

CITY OF WILMINGTON MAYOR'S OFFICE PLANNING DIVISION

Description:

Photograph Number:

FRONT FACADE FACING N. VAN BUREN STREET, WILMINGTON, DE



Location:

Photographer: Photo: Lo otion of Negative:

1

Description:

Photograph Number:

P.S. duPONT SCHOOL

34 ST. BETWEEN MONROE & FRANKLIN WILM.DE. PATRICIA A. MALEY DECEMBER 1985

# CITY OF WILMINGTON MAYOR'S OFFICE PLANNING DIVISION

FRONT FACADE WITH URN DETAIL



Location:

Photographer: Doto: Location of Negative:

Description:

Photograph Number:

P.S. duPONT SCHOOL

34 ST. BETWEEN MONROE & FRANKLIN WILM. DE. PATRICIA A. MALEY DECEMBER 1985

CITY OF WILMINGTON MAYOR'S OFFICE PLANNING DIVISION


FRONT & SIDE FACADE



### 34 ST. BETWEEN MONROE & FRANKLIN WILM. DE. PATRICIA A. MALEY DECEMBER 1985

## CITY OF WILMINGTON MAYOR'S OFFICE PLANNING DIVISION

FRONT & SIDE FACADE



Location:

Physic grapher: Delay Clich of Negative:

diption:


"I clograph Number:

P.S. duPONT SCHOOL

34 ST. BETWEEN MONROE & FRANKLIN WILM. DE. PATRICIA A. MALEY DECEMBER 1985

CITY OF WILMIGTON MAYOR'S OFFICE PLANNING DIVISION

DETAIL SIDE FACADE NORTH SIDE, TAKEN FROM FRANKLIN STREET



34 ST. BETWEEN MONROE & FRANKLIN WILM. DE. PATRICIA A. MALEY DECEMBER 1985

CITY OF WILMINGTON MAYOR'S OFFICE PLANNING DIVISION

DETAIL SIDE FACADE NORTH SIDE


9



## Name: P.S. duPont School

Location: 34th Street between N. Monroe and N. Franklin Sts, Wilmington, DE Photographer: Patricia A. Maley December 1985 Louision of Negative: City of WIlmington, Office of the Mayor, Planning Division 800 French Street, Wilmington, 19801 Description: View of rear of facility, shot nearest the north end. Ladies gym is at the right of the photo.

Photograph Numbers



### Location:

Photographer: Date: Location of Negative:

## Description:

Photograph Number:

# P.S. duPONT SCHOOL

34 ST. BETWEEN MONROE & FRANKLIN WILM. DE. PATRICIA A. MALEY DECEMBER 1985

CITY OF WILMINGTON MAYOR'S OFFICE PLANNING DIVISION

SIDE FACADE WITH DOME NORTH REAR FACADE



Location:

Photographer: Date: Location of Negative:

Description:

Photograph Number:

P.S. duPONT SCHOOL

12

34 ST. BETWEEN MONROE & FRANKLIN WILM. DE. PATRICIA A. MALEY DECEMBER 1985

CITY OF WILMINGTON MAYOR'S OFFICE PLANNING DIVISION

EXTERIOR OF MEN'S GYMNASIUM TAKEN FACING SOUTH- NOTE THE LATIN "MENS SANA IN CORPORE SANO" ABOVE THE DOORWAYS



34 ST. BETWEEN MONROE & FRANKLIN WILM. DE. PATRICIA A. MALEY DECEMBER 1985

CITY OF WILMINGTON MAYOR'S OFFICE PLANNING DIVISION


REAR FACADE



34 ST. BETWEEN MONROE & FRANKLIN WILM. DE. PATRICIA A. MALEY DECEMBER 1985

CITY OF WILMINGTON MAYOR'S OFFICE PLANNING DIVISION

VIEW OF THE REAR OF THE MEN'S GYMNASIUM SHOWING ARCHED ROOF AND FLEMISH BOND TAKEN FROM SECOND FLOOR OF SCHOOL



Location:

Photographer: Dele: Location of Negative:


Description:

Photograph Number:

P.S. duPONT SCHOOL

34 ST. BETWEEN MONROE & FRANKLIN WILM. DE. PATRICIA A. MALEY DECEMBER 1985 CITY OF WILMINGTON MAYOR'S OFFICE PLANNING DIVISION

SIDE FACADE TAKEN FROM N. MONROE STREET AT MID-FACADE



Location:

Photographer: Dote: Location of Negative:

Description:

Photograph Number:

P.S. duPONT SCHOOL

34 ST. BETWEEN MONROE & FRANKLIN WILM. DE. PATRICIA A. MALEY DECEMBER 1985

CITY OF WILMINGTON MAYOR'S OFFICE PLANNIG DIVISION

SIDE FACADE



### Location:

Photographer: Data: Location of Negative:

Description:

Photograph Number:

### P.S. duPONT SCHOOL

34 ST. BETWEEN MONROE & FRANKLIN WILM. DE. PATRICIA A. MALEY DECEMBER 1985

# CITY OF WILMINGTON MAYOR'S OFFICE PLANNING DIVISION

SIDE FACADE WITH COLUMNS & WINDOW DETAILS



```
34 ST. BETWEEN MONROE & FRANKLIN WILM. DE.
PATRICIA A. MALEY
DECEMBER 1985
```

```
CITY OF WILMINGTON MAYOR'S OFFICE
PLANNING DIVISION
EXTERIOR VIEW OF SOUTH
```

NPAMONROE STREET




#### P.S. duPONT SCHOOL

34 ST. BETWEEN MONROE & FRANKLIN WILM. DE. PATRICIA A. MALEY DECEMBER 1985

### CITY OF WILMINGTON MAYOR'S OFFICE PLANNING DIVISION

EXTERIOR DETAIL OF SOUTH END SHOT FROM N. MONROE STREET



P.S. duPONT SCHOOL

34 ST. BETWEEN MONROE & FRANKLIN WILM. DE. PATRICIA A. MALEY DECEMBER 1985

CITY OF WILMINGTON MAYOR'S OFFICE PLANNING DIVISION

DETAIL INTERIOR DEDICATION PLAQUE FIRST FLOOR, MAIN ENTRY VESTIBULE



Location: Photographer: Data: Location of Negative:

Depeription:

Photograph Number:

P.S. duPONT SCHOOL

34 ST. BETWEEN MONROE & FRANKLIN WILM. DE.

PATRICIA A. MALEY DECEMBER 1985

CITY OF WILMINGTON MAYOR'S OFFICE PLANNING DIVISION

FRONT VESTIBULE WITHDETAIL OF SCROLL SHAPED BRACKET



### Memo:

Lecation:

Photographer: Date: Location of Negative:

Deccription:

Photograph Number:

P.S. duPONT SCHOOL

34th ST. BETWEEN MONROE & FRANKLIN WILM. DE PATRICIA A. MALEY DECEMBER 1985

CITY OF WILMINGTON MAYOR'S OFFICE PLANNING DIVISION

**1ST FLOOR HALLWAY** 



Location:

Photographer: Date: Location of Negative:

Description:

Photograph Number:

P.S. duPONT SCHOOL

2.3

34 th ST. BETWEEN MONROE & FRANKLIN WILM. DF PATRICIA A. MALEY DECEMBER 1985

CITY OF WILMIINGTON MAYOR'S OFFICE PLANNING DIVISION

DETAIL AUDITORIUM LIGHTS & CEILING



Location: Photographer: Date: Location of Negative: P.S. duPONT SCHOOL

34th ST. BETWEEN MONROE & FRANKLIN WILM. DE. PATRICIA A. MALEY DECEMBER 1985

CITY OF WILMINGTON MAYOR'S OFFICE PLANNING DIVISION

Description:

Photograph Number:

REAR OF AUDITORIUM LOOKING TOWARDS STAGE



Location:

Photographer: Dola: A subtion of Negative:

Decoription:

Photograph Number:

P.S. duPONT SCHOOL

34th ST. BETWEEN MONROE & FRANKLINWILM. DE. PATRICIA A. MALEY DECEMBER 1985

CITY OF WILMINGTON MAYOR'S OFFICE PLANNING DIVISION

FIRST FLOOR INTERIOR DETAIL DOOR WITH LEGEND AND TRANSOM; ALSO NOTE PLACEMENT OF RADIATOR



Location:

Description:

Photograph Number:

P.S. duPONT SCHOOL

34th ST. BETWEEN MONROE & FRANKLIN WILM. DE PATRICIA A. MALEY DECEMBER 1985

CITY OF WILMINGTON MAYOR'S OFFICE PLANNING DIVISION

VIEW 2nd FLOOR HALL & STAIRWAY



Location:

Photographer: Date: Location of Negative:

Description:

Photograph Number:

P.S. duPONT SCHOOL

34th ST. BETWEEN MONROE & FRANKLIN WILM. DE. PATRICIA A. MALEY DECEMBER 1985

CITY OF WILMINGTON MAYOR'S OFFICE PLANNING DIVISION

2nd FLOOR HALLWAY



Name

Location:

Photographer: -Duto: Location of Negative:

Description:

Photograph Number:

P.S. duPONT SCHOOL

34th ST. BETWEEN MONROE & FRANKLIN WIL. DE. PATRICIA A. MALEY DECEMBER 1985

CITY OF WILMINGTON MAYOR'S OFFICE PLANNING DIVISION

VIEW 3rd FLOOR HALLWAY



Name, P. S. duPont School Location: 34th and Monroe Streets, WIlmington, DElaware Photographer: Patricia A. Maley Date: December 1985 Location of Negative: City of Wilmington, Mayor's Office, Planning Division

Description: Third floor, entry to art department, directly above the main entrance

Photograph Number



Name: P. S. duPont School

Location: 34th Street between N. Monroe and N. Franklin Streets, Wilmington, DE

- Photographer: Patricia A. Maley
- Date: December 1985
- Location of Negative: Mayor's Office, City of Wilmington, Planning Divison 800 French Street, Wilmington, DE 19801

Description

Third floor, interior detail; entry to art department, doorway with triangular pediment, Ionic columns, etc. Photograph Number



Name, P.S.duPont School

31

Location: 34th Street between N. Monroe and N. Franklin Streets, Wilmington DE Date: December 1985 Location of Negative: City of Wilmington, Mayor's Office, Planning Division 800 French Street, Wilmington, Delaware

Description: Third floor, interior detail within home economics suite. Note floor to near ceiling cabinets.

Photograph Number:




Name, P.S.duPont School

32

Location: 34th Street, between N. Monroe and N. Franklin Street, Wilmington, Photographer: Patricia A. Maley Date: December 1985 Location of Negative: City of Wilmington, Mayor's Office, Planning Division 800 French Street, WIlmington, DElaware

Description: Third floor, interior detail in north wing near rear of wing.

Photograph Number



## Names P.S.duPont School

Location: 34th Street, between N. Monroe and N.Franklin Street, WIlmington, Photographer: Patricia A. Maley Date: December 1985 Location of Negative: City of WIlmington, Mayor's Office, Planning Division 800 french Street, WIlmington, Delaware 19801

Description: The P.S.duPont Memorial Courtyard, looking down from third floor. Bronze statue is "The Miracle" by Charles Parks, a P.S.alumnus Photograph Number: