NPS Form 10-900 (Oct. 1990)		OMB No. 10024-0018
United States Department of the Interior National Park Service	JUL 2 RECEASE 2280	
National Register of Historic Places Registration Form	AUG ?	1023
This form is for use in nominating or requesting determinations for Indiv National Register of Historic Places Registration Form (National Register by entering the information requested. If an item does not apply to the p architectural classification, materials, and areas of significance, enter on entries and narrative items on continuation sheets (NPS Form 10-900a).	Bulletin 16A). Complete each item by mar property being documented, enter "N/A" f ily categories and subcategories from the	rking "x" in the appropriate box or for "not applicable." For functions, instructions. Place additional
1. Name of Property		
historic name Longfellow Historic Dist	rict	
other names/site number		
2. Location		
street & number <u>Bounded roughly by Court on the</u> Sheridan on the south & the wes city or town <u>Iowa City</u> state <u>Iowa</u> code <u>IA</u> county <u>J</u>	st boundary of Longfellow :	School NZAvicinity
3. State/Federal Agency Certification		
As the designated authority under the National Historic Preservat request for determination of eligibility meets the documentation Historic Places and meets the procedural and professional require the meets does not meet the National Register criteria. I reco nationally statewide Klocally. (Disee continuation sheet Signature State HISTORICAL SOCIETY OF IOWA State of Federal agency and bureau	on standards for registering properties in the rements set forth in 36 CFR Part 60. In my mmend that this property be considered s	he National Register of y opinion, the property
In my opinion, the property I meets I does not meet the Nati comments.)	ional Register criteria. (See continuatio	n sheet for additional
		· · · · · · · · · · · · · · · · · · ·
State or Federal agency and bureau	1	
4. National Park Service Certification I hereby certify that the property is: If entered in the National Register. See continuation sheet. I determined eligible for the National Register National Register	and the Reeper Ball	Pale of Action 9/12/02
See continuation sheet.		, <u>,,,,,,,,,,,,,,,,,,,,,,,,,,,,,,</u>
National Register removed from the National Register		
Other, (explain:)		

Johnson County, Iowa County and State

5. Classification		****	· · · · · · · · · · · · · · · · · · ·			
Ownership of Property (Check as many boxes as apply)	Category of Property (Check only one box)	Number of Re (Do not include p	esources within Propert reviously listed resources in th	y e count.)		
🖾 private	building(s)	Contributing	Noncontributing			
by public-local	W kdistrict	. 250	103	buildings		
public-State public-Federal	□ site □ structure			sites		
			2	structure		
				objects		
		250	105	Total		
Name of related multiple p (Enter "N/A" if property is not part	roperty listing of a multiple property listing.)	Number of contributing resources previou in the National Register				
Historic Resources	of Iowa City, IA	1				
6. Function or Use						
Historic Functions (Enter categories from instructions)		Current Function				
DOMESTIC/Single Dwe		(Enter categories from	Single Dwelling			
DOMESTIC/Multiple D		DOMESTIC/Multiple Dwelling				
COMMERCE/Specialty		COMMERCE/Business				
EDUCATION/School	······································	COMMERCE/School				
TRANSPORTATION/Brid	ge	TRANSPORTATION/Bridge				
				······		
7. Description		· · · · · · · · · · · · · · · · · · ·				
Architectural Classification (Enter categories from instructions)		Materials (Enter categories fro	m instructions)			
LATE VICTORIAN: Italianate Queen Anne		foundation	NCRETE			
		wallsWO	0D/Weatherboard			
LATE 19th/20th CENIC	JRY REVIVALS:	BR	ICK			
		roof AS	PHALT			
		sther ST				

Narrative Description (Describe the historic and current condition of the property on one or more continuation sheets.)

Longfellow Historic District Name of Property

8. Statement of Significance

Applicable National Register Criteria (Mark "x" in one or more boxes for the criteria qualifying the property for National Register listing.)

- X A Property is associated with events that have made a significant contribution to the broad patterns of our history.
- B Property is associated with the lives of persons significant in our past.
- C Property embodies the distinctive characteristics of a type, period, or method of construction or represents the work of a master, or possesses high artistic values, or represents a significant and distinguishable entity whose components lack individual distinction.

D Property has yielded, or is likely to yield, information important in prehistory or history.

Criteria Considerations (Mark "x" in all the boxes that apply.)

Property is:

- A owned by a religious institution or used for religious purposes.
- **B** removed from its original location.
- **C** a birthplace or grave.
- D a cemetery.

Bibilography

- E a reconstructed building, object, or structure.
- **F** a commemorative property.
- G less than 50 years of age or achieved significance within the past 50 years.

Narrative Statement of Significance

9. Major Bibliographical References

(Explain the significance of the property on one or more continuation sheets.)

Johnson County, Iowa County and State

Areas of Significance (Enter categories from instructions)

Community Planning & Development Architecture Period of Significance c.1910-c.1940 Significant Dates N/A Significant Person (Complete if Criterion B is marked above) N/A Cultural Affiliation Architect/Builder Davis, E.T., Archt Lockart, G.L., Archt (Cite the books, articles, and other sources used in preparing this form on one or more continuation sheets.) Primary location of additional data:

- State Historic Preservation Office
- □ Other State agency
- Federal agency
- Local government
- University
- □ Other

Name of repository:

Previous documentation on file (NPS): preliminary determination of individual listing (36

CFR 67) has been requested

- previously listed in the National Register
- previously determined eligible by the National Register
- designated a National Historic Landmark
- recorded by Historic American Buildings Survey
- recorded by Historic American Engineering Record # ___

Longfellow H Name of Property	listoric District	Johnson County, Iowa County and State
10. Geographica	al Data	
Acreage of Prop	erty63.8 Acres	
UTM References (Place additional UTM	a A references on a continuation sheet.)	
1 1 Zone Easting 2 1		3 2 2000 Easting Northing 4 2 2000 Easting Northing 5 2 2 2 2 2 2 2 2 2 2 2 2 2 2 2 2 2 2 2
Verbal Boundary (Describe the boundary	/ Description aries of the property on a continuation sheet.)	
Boundary Justifi (Explain why the bou	ication Indaries were selected on a continuation sheet.)	
11. Form Prepa	red By	
name/title	Molly Myers Naumann, Consultant	
organization	For the Iowa City Historic Preserva	ation Compate March 2002
street & number	167 West Alta Vista	telephone <u>641-682-2743</u>
city or town	Ottumwa	_ stateIA zip code _52501-1437
Additional Docu Submit the following	imentation items with the completed form:	
Continuation St	neets	
Maps		
A USGS	map (7.5 or 15 minute series) indicating the pro-	operty's location.

A Sketch map for historic districts and properties having large acreage or numerous resources.

Photographs

Representative black and white photographs of the property.

Additional items

(Check with the SHPO or FPO for any additional items)

Property Own	ner		
(Complete this ite	em at the request of SHPO or FPO.)		
name	Various (see attached list)		
street & numb	ber	telephone	
city or town _		state zip code	······

Paperwork Reduction Act Statement: This information is being collected for applications to the National Register of Historic Places to nominate properties for listing or determine eligibility for listing, to list properties, and to amend existing listings. Response to this request is required to obtain a benefit in accordance with the National Historic Preservation Act, as amended (16 U.S.C. 470 et seq.).

Estimated Burden Statement: Public reporting burden for this form is estimated to average 18.1 hours per response including time for reviewing instructions, gathering and maintaining data, and completing and reviewing the form. Direct comments regarding this burden estimate or any aspect of this form to the Chief, Administrative Services Division, National Park Service, P.O. Box 37127, Washington, DC 20013-7127; and the Office of Management and Budget, Paperwork Reductions Projects (1024-0018), Washington, DC 20503.

National Register of Historic Places Continuation Sheet

Section number 7 Page 1

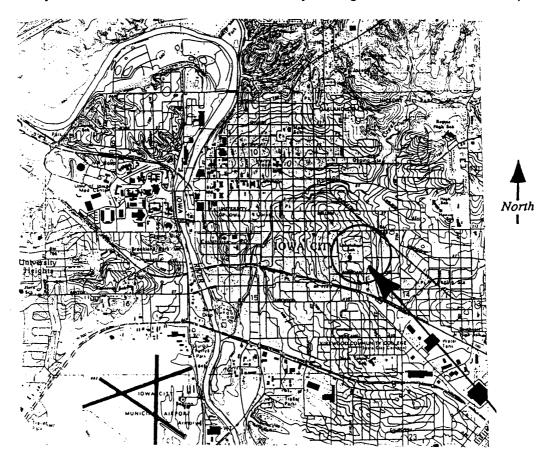
LONGFELLOW HISTORIC DISTRICT JOHNSON COUNTY, IOWA

ARCHITECTURAL CLASSIFCATION (cont.):

Colonial Revival Neo-Classical Tudor Revival Late 19th/Early 20th Century American Movements: Prairie Bungalow/Craftsman Other

NARRATIVE DESCRIPTION:

The Longfellow Historic District is an early 20th century residential neighborhood located in the eastern part of Iowa City, immediately east of the Longfellow Elementary School and west of Muscatine Avenue. It is bounded by Court Street on the north, Sheridan on the south, Rundell on the east, and an irregular boundary on the west that follows the west boundary of Longfellow School for the most part.



U.S.G.S. Map of Iowa City Location of Longfellow School indicated by arrow

National Register of Historic Places Continuation Sheet

Section number 7 Page 2

LONGFELLOW HISTORIC DISTRICT JOHNSON COUNTY, IOWA



National Register of Historic Places Continuation Sheet

LONGFELLOW HISTORIC DISTRICT JOHNSON COUNTY, IOWA

Section number 7 Page 3

In addition to the streets named above, the following streets are included in this district. Running north and south are Oakland and Grant, while Maple, Grant Court, Center and Seymour run east and west. This district includes 234 houses, 119 garages, one apartment building, one school, and two bridges. Many of the garages reflect the design of their adjoining residence.

This area is southeast of the original plat of Iowa City. Summit Street (two blocks to the west) was originally the eastern city boundary, and Court was the southern boundary. The area from Summit west developed fairly early, with houses dating from the Civil War to the late 19th century. The Summit Street Historic District includes houses from a variety of 19th century decades exhibiting a broad range of styles. Summit Street was literally the on the "summit" of a hill which rises eastward from Ralston Creek near the downtown to this high point, then slopes down toward Muscatine Avenue and another part of Ralston Creek. Summit has always been recognized locally as having a special quality, and in 1973 it became the first Iowa City historic district listed on the National Register of Historic Places. (It was designated a local historic district in 1983.) Summit was not the location of Iowa City's wealthiest residents; rather, it was home to many solid middle-class business and professional people. Summit has three distinct features that set it apart from most streets in town: the lots are large, there is a deep setback that creates an almost park-like setting, and the street is lined with trees.

Court Street ran directly to the Muscatine Road (now Muscatine Avenue). As a direct route to a major road to the Mississippi River, Court experienced some development during the 19th century. The earliest extant house on Court Street is the Oakes/Wood House (NRHP) at 1142. It was built around 1858 by Nicholas Oakes who had a brickyard on the south side of Court Street, across from his house. Immediately south of the brickyard was a large green pasture-like area. In 1862 this became Camp Pope, a mustering point for Civil War soldiers, primarily the 22nd Iowa Infantry. This military camp was in existence for less than a year (June-December 1862). Two Oakes sons later joined their father in the family business, and the three Oakes additions in the area were platted by the father and his sons. The site of the brickyard has long since been subdivided, with houses being constructed along the south side of Court and on Maple Street. The site of Camp Pope is now the Longfellow School athletic field.

Another early house on Court Street is found at 1190. This is a fine example of Queen Anne design without a tower. It is located on a fairly large lot at the northeast corner of Court and Oakland. It has been beautifully restored and painted in period colors. Since both the Oakes/Wood house and this Queen Anne pre-date the district they would ordinarily be considered non-contributing to the Longfellow district. However the Oakes/Wood house is individually listed, and the Queen Anne is individually eligible so both can be considered to be contributing structures.

During the early years of the 20th century Iowa City was experiencing a period of growth, partly due to the good economy brought about by the "Golden Age of Agriculture." This growth precipitated the construction of housing units throughout the community. It was at this point that new construction began in earnest in the new additions on the edges of town such as the area east of Summit.

The Longfellow neighborhood is a neighborhood of small to medium size houses on narrow lots, along narrow streets, with mature tree cover. Garages play an important role in the Longfellow landscape. Court and Sheridan streets both descend gently from a high point at their intersection with Summit to a lower level near Muscatine and Rundell on the east. Two north/south streets (Oakland and Grant) are gently undulating with a slight rise about half way between Court and Sheridan, while Rundell dips gently just south of Muscatine and continues at this level to its intersection with Sheridan. All streets in the district have a 60' right-of-way except for Rundell which is 80'. This additional 20' allowed room for

National Register of Historic Places Continuation Sheet

LONGFELLOW HISTORIC DISTRICT JOHNSON COUNTY, IOWA

Section number 7 Page 4

the Rundell streetcar line. Ralston Creek runs between Grant and Rundell from Sheridan north to Muscatine.



Oakes/Wood House, 1142 Court (NRHP)

Queen Anne Residence, 1190 Court



National Register of Historic Places Continuation Sheet

LONGFELLOW HISTORIC DISTRICT JOHNSON COUNTY, IOWA

Section number 7 Page 5

The focus, or centerpiece, of the Longfellow Neighborhood is Longfellow Schood. This building is located near the center of the neighborhood on a large for south of Court and Mape, west of Oakland, and inorth of Seymour. Although the school has a Seymour address, it focus due east loward the houses located. It is the school has a Seymour address, it focus due east loward the focuse located. It is the school has a school has a Seymour address, it focus due east loward the focuse located. It is the school has a locate and focuse as growing has a locate with a school has many school has a located by the school has a school has a located by the which surrounds the building. The shallow pavision housing the central entry features paired palaeters as the school has a located by the school has a located by the school has a located by the which surrounds the building. I be shallow pavision housing the central entry features paired palaeters and school has building is one of three designed by Location 1 1917 for the locat (has chool has the school has been the school has a school has a school has the feature school has the feature building is one of three designed by Location of athletic field is located on the site of the Child War Chang Pope. This building was constructed to meet the needs of a growing heighborhood, and hadron chool here construction the earse. It is constructed to a meet the needs of a growing heighborhood and hadron before construction the earse. It is constructed to meet the needs of a growing heighborhood and hadron before the construction the earse. It is constructed to meet the needs of a growing heighborhood and hadron before the construction the earse. It is constructed to the located on the biothory before before the construction the school at located and is a school before the located by the construction the school hadron before the biothory before before before the school before the biothory before before before the biothory before there before before the biothory bef



Longfellow School

National Register of Historic Places Continuation Sheet LONGFELLOW HISTORIC DISTRICT JOHNSON COUNTY, IOWA

Section number 7 Page 6

The houses of the Longfellow historic district represent almost all of the popular early 20th century styles in a broad range of sizes. There are many good examples dating primarily from c.1910-1940 of the popular Four Squares, Craftsman, Bungalows, Colonial Revivals, and English Cottages, along with a few houses with strong Prairie influences. These houses also exhibit a variety of building materials, with stucco, brick, and concrete block mixing with clapboard and shingles. Most of the larger examples of the various styles are located on Court Street, with a few scattered along Oakland and Sheridan. The smaller houses, many being a variation of the Bungalow, are primarily located along Oakland, Grant and Rundell.

Only one of the houses has been identified as being architect designed, but it appears that many were probably built from plans found in books, magazines, or even newspapers. It is believed that several mail order houses are located in the neighborhood. Browsing through the Gordon Van Tine, Aladdin, Bennett, and Sears, Roebuck and Company catalogs, it appears that many of the Longfellow houses could have been ordered by mail. The term "vernacular" has been used to describe the small, non-architect designed houses in this neighborhood. This does not appear to be an appropriate use of the term. These houses for the most part appear to have been based on more than the basic need for shelter, and, by and large, do not make use of local materials. Elements of high style design are seen on almost all in some form, whether it is a broad, heavy Craftsman porch, exposed rafter ends, or the use of rusticated concrete block porch supports. It was suggested in the Historic Preservation Plan that a typology be developed for the early 20th century houses found in the Longfellow Neighborhood. Development of a new typology specifically for the Longfellow Neighborhood does not appear necessary as there are few houses in the area which cannot be identified and classified using the typology developed by the McAlesters, and it appears that 90% could probably be identified and classified by using plans in the mail order catalogs.

As the northern boundary of the district, Court Street has some of the earliest examples of the popular "new" styles of the early 20th century, with many of these being large examples of the styles. It also has one of the major intrusive resources. A two story L-shaped apartment building is located on the north side of Court, at the west end of the district. From the apartment complex east however, Court retains examples of Four Square, Craftsman, Prairie, and Bungalow design. The larger houses are located in the west half of Court, with the houses diminishing in size toward the east end. The house at 1111 Court represents a small pyramidal cottage with a strong Bungalow influence, and the two houses at 1175 and 1177 Court illustrate the type of small Bungalow found throughout the Longfellow area. Both sides of the street are lined with trees and the houses share a similar set-back. It appears that many of the trees were planted to replace the elms lost during the 1960s.

Craftsman design is illustrated by the frame house at 1040 Court. It features a broad gable roof and gable dormers supported by diagonal eave braces, banded windows and a broad porch across the façade that has exposed rafter ends and heavy square porch piers on brick bases.

A good example of the popular Four Square is found at 1110 Court. This house has the low pitched hip roof and hipped dormers, and broad porch that are common to the style. A two story hip roof carriage house/garage dates to the same period. The house was built in 1915 by local contractor F.X. Fryder.

United States Department of the Interior National Park Service

National Register of Historic Places Continuation Sheet

Section number 7 Page 7

LONGFELLOW HISTORIC DISTRICT JOHNSON COUNTY, IOWA



1040 Court

1110 Court



United States Department of the Interior National Park Service

National Register of Historic Places Continuation Sheet

Section number 7 Page 8

LONGFELLOW HISTORIC DISTRICT JOHNSON COUNTY, IOWA

The only architect designed house firmly documented in the district was designed by E.T. Davis in the Prains style at 112 door. If learning a style distribution with matching garage at the rear of the lot. Different colors of brick are used to create patterns emphasizing the horizontal. It features the low pitched hip ond with broad eaver, hondried wirdows, and socialium that are associated with the style. The three-quarter proch across the flapade is also typical of the style and period. The Prairie influence can also be seen on the hip roor house with stoco exterior at 1156 Court.



1112 Court

United States Department of the Interior National Park Service

National Register of Historic Places Continuation Sheet

LONGFELLOW HISTORIC DISTRICT JOHNSON COUNTY, IOWA

Section number 7 Page 9

JOHNSON COUNTY, IOWA

It is along the north/south streets that a true sense of neighborhood/community is established. Lots are narrow (50' – 60') leaving just enough room for a small residence and narrow driveway leading to a garage behind the house. The houses are set fairly close to the street with shallow front yards. Streetscapes show the importance of trees to the neighborhood indindscape.



Grant looking south from the 400 block

Oakland and Grant developed about the same time, c. 1915-1925, and residences along these strets could serve as illustrations for an early 20° century house catalog. The 600 block of Oakland and the 700 block of Grant are typical of the neighborhood, with a mix of Four Squares, Craftsman and Bungalows.

United States Department of the Interior National Park Service

National Register of Historic Places Continuation Sheet

LONGFELLOW HISTORIC DISTRICT JOHNSON COUNTY, IOWA

Section number 7 Page 10



600 block Oakland

700 block Grant



National Register of Historic Places Continuation Sheet

LONGFELLOW HISTORIC DISTRICT JOHNSON COUNTY, IOWA

Section number 7 Page 11

The basic two story gable roof Craftsman house can be found in a number of locations, but one of the best can be seen at 424 O advland. This house was built in 1450 and features the diagonal eave braces, exposed rafter ends, heavy entry porch, and vertical light top sash that are common elements of the stvie. A small matching single car garage is located immediately southeast of the house.



424 Oakland

The Bungalow appears to have been the most popular style in the Longfellow Neighborhood. There are occurred examples, both one and one and one fill attoines, exhibiting a variety of materials. It appears that the most common Bungalow plan in this neighborhood featured the entrance on the galox end with a small post. Extendor calculary varied from smaller dappoint, to attoine any the start narrow above. Often these houses will have a companion structure, a small single car garage with narrow concrete driveway.

The 700 block of Grant contains two fine examples of the Burgialow style, both with a low piched gable root and ford gable entrance. The house at 171 Grant is a single story stucco-covered house with broad eaves, a solarium and a porch with heavy pices. The solarium has vertical windows with a storup Pariae influence. The house at 141 Grant is a single primating vide and narrow clapboard scling, windows with vertical light top sash, broad eaves, a porch with battered posts resting on heavy piers, and a matching garage.

United States Department of the Interior National Park Service

National Register of Historic Places Continuation Sheet

LONGFELLOW HISTORIC DISTRICT JOHNSON COUNTY, IOWA

Section number 7 Page 12



711 Grant

741 Grant



United States Department of the Interior National Park Service

National Register of Historic Places Continuation Sheet

LONGFELLOW HISTORIC DISTRICT JOHNSON COUNTY, IOWA

Section number 7 Page 13

The popular period revival et/set of the 1520's and :30's are found in abundance in the neighborhood. The most popular was the Colonial Revival and its butch Colonial variation with gambell rood. Ordinarily these were two story houses with side gable entry and a symmetrical façade. The entrances were obtained accentuated by a small entry poch with classical columns or posts, with a pediment or balantable across the top. Solariums were commonly added at one end, and there was not all \$200 cms while 422 cms the works the butch Colonial variation with the Revisal can also be used for small one or one and one-half story houses with alde gable entry and dommer windows such as the house of 435 Gmm.



502 Grant

Another popular period revival is the English Cottage. A number of small, simplified wood frame samples of this type exist in the neighborhood. These are usually one or one and one-that facy houses, with gable cod and a projecting front gable entry. More elaborate examples of the type often have a brick exterior with store and/or stoco details. Roof form steely pitched gables, to peaudo-thatching, to a jerkin-head or clipped gable root. 709 Oakland is an example of this clipped gable element that is also seen on some Bunatiows.

The brick and stucco house at 423 Grant is an example of an English Cottage with Bungatow elements. It features the clipped gable roof design with broad eaves supported by diagonal eave braces, and a front gable entry with small, heavy porch. The single car garage at the rear of the house matches the house in both design and building material. Note the continued existence of the original narrow concrete driveway.

United States Department of the Interior National Park Service

National Register of Historic Places Continuation Sheet

LONGFELLOW HISTORIC DISTRICT JOHNSON COUNTY, IOWA

Section number 7 Page 14



423 Grant

Another house type that is found in the Longfellow Neighborhood is what the McAlesters refer to as 'minimal traditional'. These are usually single story houses of frame construction with either hip or gable roof and a dearth of ornamentation. It appears that most of these were built in the 1930s. Two good examples are found on Caleland.



518 and 602 Oakland

National Register of Historic Places Continuation Sheet

LONGFELLOW HISTORIC DISTRICT JOHNSON COUNTY, IOWA

Section number 7 Page 15

Three side streets intersect with Oakland, Seymour south of Longfellow School, Maple north of Longfellow, and Center which also connects with Grant and Rundell. In the district, houses are only found on the south side of Seymour. These houses appear to have been constructed somewhall later than the school building and were built during the 1920s and '30si'n different styles. 1207 Seymour is a cool example of a single story abile front bunglow, while 1201 is small English Odtage design.



1201 Seymour

The six houses that are located on Center represent the same styles found on Dakiand and Grant. 1316 Center is a Four Square with terong Parine influence, while the houses at 1509 and 1510 illustrate variations on the English Cottage. Mape is located one-half block south of Court, between Clark and Oakiand. The seven houses and all on the south adard of the street, and all were built after 1964. As a which these are single story Flanch houses that have no relationship to the houses in the direct and an experiment. Justice and the south adard the set from any of the street, and all the set of the set of the set of the set of the set from any of the set of the set of the direct and are occurred and non-control the set of the set from any of the set of the construction. The only commercial building in the direct is located at the correr of Muscathe and Court. These of the four secures are considered contributing due to det and strive.


Rundell is the other northixouth street in the Longfletow district and it forms the eastern bondary. It devoted a few years later than Oakdand and Grant, c. 1525-1400, but is also composed of small to medium size houses representing the most popular styles of the period. Rundell is 20' wider than the other streets to allow room for the streetscar tracks down the carter of the street. So there is a greater feeling of space in this part of the neighborhood. Like the other streets it is lined with trees, but a number of these are smaller readowner trees.

National Register of Historic Places Continuation Sheet

Section number 7

Page 16

LONGFELLOW HISTORIC DISTRICT JOHNSON COUNTY, IOWA



Rundell looking north from Sheridan (the streetcar ran down the center of the street)

It appears that one of the reasons Rundell developed later than Oakland and Grant is the location of Ralston Creek. Originally it ran through the blocks between Grant and Rundell on an irregular path. Between 1917 and 1922 (accounts vary on actual dates) the creek was straightened to flow through what would have been the alley between the two streets. This realignment also changed the topography of the area, with some of the lots becoming higher than the street. The bridges in the 1300 block of both Center and Sheridan cross this straightened stream. The current bridges are not original but were constructed in 1957.

Records show that houses along the other streets were apparently built for specific owners rather than being built on speculation to sell. Rundell differs from the other streets in this way. Twenty-one houses along Rundell have been attributed to local builder Howard F. Moffitt, either on his own or in partnership with Ray Blakesly. Thirteen of these are located on the west side of Rundell from Center north to Muscatine.

The Moffitt houses on the west side of the street shared a common shallow setback. If a garage was part of the plan, it was attached to the end of the house rather than being a detached structure at the rear of the lot. All of these houses except for 431 Rundell were built between 1922-1924.

431 Rundell is a storybook stone cottage that is much more in keeping with the dwellings in the Muscatine Avenue Moffitt Cottage Historic District (NRHP) than with the Moffitt and Blakesly houses immediately south of it. The Rundell cottage appears to pre-date those on Muscatine by two years, having been constructed in 1937 (Phil Miller Collection). These stone cottages were built as rental properties, and were representative of the Period cottages that were popular at this time. Major characteristics include picturesque house form, salvaged (scavenged) materials, and stone construction (Nash, NRHP nomination form, p 8-5).

National Register of Historic Places Continuation Sheet

LONGFELLOW HISTORIC DISTRICT JOHNSON COUNTY, IOWA


Section number 7

Page 17



431 Rundell

West side of Rundell from 521 north



National Register of Historic Places Continuation Sheet

LONGFELLOW HISTORIC DISTRICT JOHNSON COUNTY, IOWA

Section number 7 Page 18

The houses from 621 Rundell north were built from 1922-1924 by the Moffitt & Blakesly partnership. These were built for sale, not rent, and salvaged materials were not used in them. These follow the pattern already established by the partners being primarily influenced by the Craftsman style and Period cottages (Nash, Moffitt MPDF, F-24). These are relatively small in size, being one or one and one-half stories, and most are of frame construction. Roof lines vary from front gable, to side gable, to clipped gable (jerkin-head). One of the most notable features is the treatment of the massive chimney. It will have a prominent place in the design (often on the facade) and will have a distinctive shape being much larger at the base than at the top, and often with an inset panel of patterned brickwork. Several of these houses have been altered by siding or new porches, or the garage may have been converted to living space.

The house at 621 Rundell is one of the series of eleven in a row. It features the "Moffitt" chimney, a jerkin-head roof, and an attached single car garage. Note that the garage retains the original double doors with vertical lights, and the driveway consists of two parallel strips of concrete.



621 Rundell

There are at least three more Moffitt & Blakesly houses on the east side of Rundell north of Center, and three houses on Center between Rundell and the alley to the east are also by the partners.

The long block of Rundell from Center south to Sheridan contains a greater mix of houses including Colonial Revival, early Ranch, minimal traditional, Craftsman, and Bungalows. However, the common setback is retained, and the lot size remains the same. There are more detached garages behind the houses in this block.

National Register of Historic Places Continuation Sheet

LONGFELLOW HISTORIC DISTRICT JOHNSON COUNTY, IOWA

Section number 7

Page 19



West side of Rundell south of Center

One other builder has been identified by name. Lester (Lloyd?) Palmer built a series of six brick Bungalows on the west side of the 900 block of Seventh Avenue in 1940. (Seventh is two blocks east of Rundell but still in the Rundell Addition.) At approximately the same time Palmer built a similar brick Bungalow at 748 Rundell. It features a symmetrical side gable entry with side-lights, windows banded in threes, a shed roof dormer, and a heavy front porch supported by large concrete columns. It fits into the house types found throughout the Longfellow Neighborhood, and marks the end of the period of significance.

On all of the north/south streets the size of the houses tends to diminish toward the south (Sheridan) end of the 700 block, and they become more eclectic or simple in form. Most of these fall within the period of significance and simply represent a different type of dwelling.

Visually the Longfellow Historic District is a cohesive group of residences reflecting the popular styles of the early 20th century with boundaries that clearly define the area. Of the 355 resources in the historic district, 250 are considered to be key or contributing structures, including 167 houses, one school, one commercial building, and 81 garages.

United States Department of the Interior National Park Service

National Register of Historic Places Continuation Sheet

LONGFELLOW HISTORIC DISTRICT JOHNSON COUNTY, IOWA

Section number 7 Page 20



748 Rundell

National Register of Historic Places Continuation Sheet

Section number 7 Page 21

LONGFELLOW HISTORIC DISTRICT JOHNSON COUNTY, IOWA

Address	Resource	Contribut.	Non-Cont	Garage	Contribut	Non-Cont
1316 Center	House	x		X		x
1400 Block Center	Ralston Creek Bridge		X			
1424 Center	House		X		1	<u> </u>
1425 Center	House	<u> </u>	X			
1506 Center	House	X		X	X	
1508 Center	House	X				
4007.0		<u> </u>	Y			
1027 Court	House		X			
1029 Court	House		X			ļ
1030 Court	Apartment Bldg		X			
1036 Court	House	X		<u>X</u>		X
1040 Court	House	X		X	X	
1110 Court	House	X		X	X	
1111 Court	House	X				
1112 Court	House	К		Matching	X	
1117 Court	House	X		Matching	X	
1118 Court	House	X		X	X	
1119 Court	House	X		X	X	
1120 Court	House	X		X	X	
1130 Court	House	X				
1133 Court	House	X		X		X
1139 Court	House	X				
1142 Court	Oakes/Wood House	NRHP		X	X	
1147 Court	House	X		X	X	
1152 Court	House	X		Matching	X	
1154 Court	House	X		X	X	
1155 Court	House	К				
1157 Court	House	X				
1163 Court	House	X		Matching	X	
1164 Court	House	X		-		
1168 Court	House	X		Matching	X	
1173 Court	House		X			
1175 Court	House	K				
1177 Court	House	X				
1178 Court	House	X		X		X
1182 Court	House	X			1	
1190 Court	House	X				
1206 Court	House		X	X		X

National Register of Historic Places Continuation Sheet

LONGFELLOW HISTORIC DISTRICT JOHNSON COUNTY, IOWA

Section number 7 Page 22

Address	Resource	Contribut.	Non-Cont	Garage	Contribut	Non-Cont
1211 Court	House		x	<u></u>		<u> </u>
1217 Court	House	X		·····		<u> </u>
1212 Court 1220 Court	House	^	x			<u> </u>
	nouse					<u></u>
406 Grant	House	X			+	
409 Grant	House		X			
410 Grant	House	X		Matching	X	[·
416 Grant	House	X			1	1
417 Grant	House		X	X	1	X
419 Grant	House	X		X	X	
422 Grant	House	X		·····		
423Grant	House	ĸ		Matching	X	
426 Grant	House	X			1	
435 Grant	House	X		X	1	X
436 Grant	House	X		X		X
502 Grant	House	X		X	X	
503 Grant	House	X				
507 Grant	House	X		X	X	<u> </u>
510 Grant	House	X				_
513 Grant	House	X		X	X	
516 Grant	House	X				
517 Grant	House	X				[
520 Grant	House	X		X	X	
523 Grant	House	X		X	X	
603 Grant	House	X		X	X	
604 Grant	House	X		······		
607 Grant	House	X				
608 Grant	House	X		**************************************		1
613 Grant	House	X		Х	X	
614 Grant	House	X		X	X	
617 Grant	House	X		X	X	
618 Grant	House	X		X	X	[
624 Grant	House	X		X	X	[
701 Grant	House	X		X	X	1
702 Grant	House	X				
705 Grant	House	X		X	X	
708 Grant	House	X	 	X	X	
711 Grant	House	X		<u> </u>	X	

National Register of Historic Places Continuation Sheet

LONGFELLOW HISTORIC DISTRICT JOHNSON COUNTY, IOWA

Section number 7

Page 23

Address	Resource	Contribut.	Non-Cont	Garage	Contribut	Non-Cont
712 Grant	House	x		×	x	
712 Grant 717 Grant	House	× ×		<u> </u>	<u> </u>	x
717 Grant 718 Grant	House	X X		<u> </u>	+	x
		× ×	┠╂	<u>X</u>	+	x x
721 Grant	House			<u> </u>		×
722 Grant	House				X	
727 Grant	House	X		X	X	
728 Grant	House		X	X	X	
731 Grant	House		X		4	
732 Grant	House		X			
736 Grant	House		X			
737 Grant	House	X		X	X	
738 Grant	House		X	Х		X
741 Grant	House	K		X	X	
747 Grant	House		X	X		X
748 Grant	House		X			
750-752 Grant	Duplex		X			
751 Grant	House		X	Х		X
1210 Grant Court	House		x			· · · · · · · · · · · · · · · · · · ·
1119 Maple	House		x		+	
1123 Maple	House		X	MARTINI		
1127 Maple	House		X	·····		
1131 Maple	House		X			
1133 Maple	House		X		· · ·	
1143 Maple	House		X			
1147 Maple	House		X			
404 Oakland	House		X			L
409 Oakland	House	X				
416 Oakland	House		X	X		X
420 Oakland	House	X		X	X	L
421 Oakland	House	X		Х		Х
424 Oakland	House	X		Matching	X	
425 Oakland	House	X				
430 Oakland	House	X				
431 Oakland	House	X		X		Х
435 Oakland	House	X				
501 Oakland	House	X				

National Register of Historic Places Continuation Sheet

Section number 7

Page 24

LONGFELLOW HISTORIC DISTRICT JOHNSON COUNTY, IOWA

Address	Resource	Contribut.	Non-Cont	Garage	Contribut	Non-Cont
504 Oakland	House	X				
505 Oakland	House	X				
509 Oakland	House	X		Χ	X	
510 Oakland	House	X				
514 Oakland	House		X	Х	X	
515 Oakland	House	X				
518 Oakland	House	X		X		X
519 Oakland	House	X		Х	X	
525 Oakland	House	X		X	X	
601 Oakland	House	X				
602 Oakland	House	X		<u> </u>		X
606 Oakland	House	X				
607 Oakland	House	X		X	X	
610 Oakland	House	X		X	X	
611 Oakland	House	X				
614 Oakland	House		X	X		X
617Oakland	House	X		Х	X	
620 Oakland	House	X		Х	X	
623 Oakland	House	X		X	X	
626 Oakland	House	X		X		Х
629 Oakland	House	X		Х	X	
701 Oakland	House		X	Х	X	
705 Oakland	House	X				
708 Oakland	House	X		· · · · · · · · · · · · · · · · · ·		
709 Oakland	House	X		Х		Х
712 Oakland	House		X	Х		Х
718 Oakland	House	X				
721 Oakland	House	X		Matching	X	
722 Oakland	House	X		Matching	X	
723 Oakland	House	X		X	X	
728 Oakland	House	X				
734 Oakland	House	X				
735 Oakland	House	X		Х	X	
738 Oakland	House	X				
741 Oakland	House	X		X	X	
746 Oakland	House		X	X	X	
747 Oakland	House	X		<u> </u>	X	
748 Oakland	House		X	<u> </u>		X
752 Oakland	House	X				
755 Oakland	House		x	X		X

National Register of Historic Places Continuation Sheet

Section number 7 Page 25

LONGFELLOW HISTORIC DISTRICT JOHNSON COUNTY, IOWA

Address	Resource	Contribut.	Non-Cont	Garage	Contribut	Non-Con
803 Roosevelt	House	X				
421 Rundell	House		X			
425 Rundell	House	X		Х	X	
431 Rundell	House	X				
435 Rundell	House		X			
451 Rundell	House		X			
501 Rundell	House	X				
505 Rundell	House	X				
508 Rundell	House	X		X	X	[
509 Rundell	House	X				
510 Rundell	House	X		X		X
515 Rundell	House	X				
519 Rundell	House	X				
520 Rundell	House		X			
522 Rundell	House	X				[
523 Rundell	House	X				
528 Rundell	House		X	X		X
602 Rundell	House		X		1	
603 Rundell	House	X				
607 Rundell	House	X				
608 Rundell	House	X		X	X	
613 Rundell	House	X		·· ···		
614 Rundell	House		X	X		X
616 Rundell	House		X	X		X
617 Rundell	House	X				
621 Rundell	House	X		·······		
707 Rundell	House	X			1	
708 Rundell	House	X		X	X	
711 Rundell	House	X				
712 Rundell	House		X	X	[X
717 Rundell	House		X	X	X	
718 Rundell	House	X		X	1	X
721 Rundell	House		X	<u> </u>	X	
722 Rundell	House	X		X	X	
727 Rundell	House		X	<u> </u>	1	X
728 Rundell	House	X		<u> </u>	X	<u>^</u>
731 Rundell	House	X	<u>├</u> ────────────────────────────────────		+	
732 Rundell	House	X	<u>├</u>	X	x	

National Register of Historic Places Continuation Sheet

Section number 7 Page 26

LONGFELLOW HISTORIC DISTRICT JOHNSON COUNTY, IOWA

Address	Resource	Contribut.	Non-Cont	Garage	Contribut	Non-Cont
735-737 Rundell	Duplex		x		4	
738 Rundell	House	x	<u>^</u>		+	
736 Rundell	House	x		X	x	
741 Rundell	House	x x		<u> </u>	$\frac{x}{x}$	
742 Rundell	House	X		<u> </u>	<u> </u>	
747 Rundell		$\frac{\hat{x}}{x}$				
	House	<u> </u>				
1117 Seymour	House		x	X		x
1117 1/2 Seymour	House		X		+	
1121 Seymour	House	X		X		x
1125 Seymour	House		x	<u> </u>	+	X
1128 Seymour	House	X		<u> </u>	x	
1130 Seymour	Longfellow School	ĸ		X		
1201 Seymour	House	X		X	x	
1205 Seymour	House	+	X	<u> </u>	X	
1207 Seymour	House	X		<u> </u>	X	
1209 Seymour	House	X		<u> </u>	X	
1223 Seymour	House	X			<u> </u>	
1225 Seymour	House	+	X		+	
	110050				1	
1111 Sheridan	House	x		Matching	x	
1115 Sheridan	House	X		X	X	
1120 Sheridan	House	X		Matching	X	
1122 Sheridan	House	X			+	
1126 Sheridari	House		X			
1130 Sheridan	House	1	X		1	
1203 Sheridari	House	X			1	
1204 Sheridan	House	X		X	X	
1210 Sheridan	House	X				
1211 Sheridan	House	X		· · · · · · · · · · · · · · · · · · ·		
1214 Sheridan	House	X		X	1	X
1220 Sheridan	House	X		X	X	
1221 Sheridan	House		X		1	
1224 Sheridan	House	1	X	X	1	x
1227 Sheridan	House		X		1	<u>``</u>
1228 Sheridan	House	X		Matching	X	· · · · · · · · · · · · · · · · · · ·
1231 Sheridan	House	x		matoring	<u> ^ </u>	
1400 Sheridan	Ralston Creek Bridge		X			····

National Register of Historic Places Continuation Sheet

Section number 7 Page 27

LONGFELLOW HISTORIC DISTRICT JOHNSON COUNTY, IOWA

Address	Resource	Contribut.	Non-Cont	Garage	Contribut	Non-Cont
			-			
1409 Sheridan	House	X				
1411 Sheridan	House	X		X	X	
1417 Sheridan	House		X			
1424 Sheridan	House		X	Х		X
1502 Sheridan	House	X				
1503 Sheridan	House	X				
1510 Sheridan	House	X				
1331 Muscatine	Commercial	x		·····		
1427 Muscatine	House		X		1	
1509 Muscatine	House	X	X	X	X	

National Register of Historic Places Continuation Sheet

Section number 7 Page 28

LONGFELLOW HISTORIC DISTRICT JOHNSON COUNTY, IOWA



Map of Longfellow Historic District showing key, contributing, and non-contributing structures

National Register of Historic Places Continuation Sheet

Section number 8 Page 29

LONGFELLOW HISTORIC DISTRICT JOHNSON COUNTY, IOWA

SIGNIFICANCE (Architect/Builder) Cont:

Harold, Joseph & Charles Bend, Bldrs F.X. Freyder, Bldr Moffitt & Blakesly, Bldrs Lloyd (?) Palmer, Blder

STATEMENT OF SIGNIFICANCE:

This Longfellow Historic District is locally significant under Criterion A as a good example of suburban development and under Criterion C as a fine collection of early 20th century residential design.

In the early part of the 20th century Iowa City was experiencing both a growth in population, and an economic boost due to the "Golden Age of Agriculture." The State University of Iowa, housed in the Old Capitol and buildings along the east side of the Iowa River, was also experiencing a growth period. As the university expanded, housing was needed for students, faculty, and staff. While many of the faculty preferred to live near the campus, or along more prestigious streets such as College, new construction was taking place in neighborhoods at the edges of town. At the same time, new areas were being added to the city. This new construction slowly moved southeast, toward the area now known as the Longfellow Neighborhood.



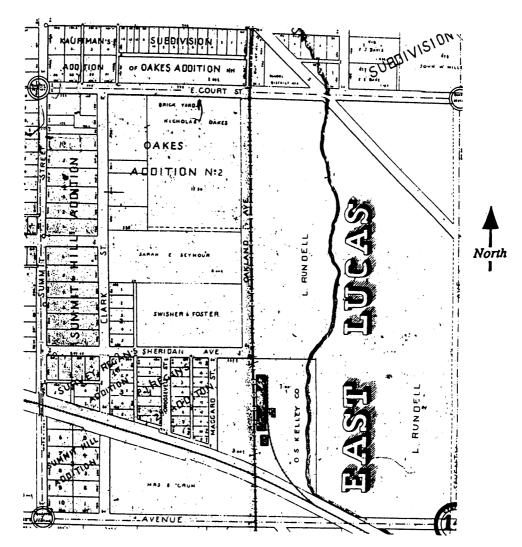
U.S.G.S. Map of Iowa City Location of Longfellow Neighborhood indicated by arrow

National Register of Historic Places Continuation Sheet

LONGFELLOW HISTORIC DISTRICT JOHNSON COUNTY, IOWA

Section number 8 Page 30

Since Court was a street that linked the original part of Iowa City to the Muscatine Road, there was development along it at an early date. In the 1850s Nicholas Oakes operated a brickyard on the south side of Court, about a block east of Summit Street. Oakes platted his property as Oakes 1st and 2nd Additions to Iowa City in 1871. Some years later Oakes and his two sons subdivided these additions. This was north of the present Longfellow School and west of what is now Oakland Avenue. East of Oakland and south of Court was the Rundell farm. It extended from Court south to the railroad tracks, and from Oakland east to Muscatine and Seventh avenues. In 1908 Lowell Swisher platted the Rundell Addition on this farm. The following year Coldren's Addition. Some of this development may have been spurred by the platting of East Iowa City in 1898 by W.F. Main east of Muscatine Avenue. This 180 acre development had been planned as housing for Main's employees of the nearby Puritan (jewelry) Factory.



Piat map from c.1900 showing Longfellow Neighborhood

suburb).

United States Department of the Interior National Park Service

National Register of Historic Places Continuation Sheet LONGFELLOW HISTORIC DISTRICT JOHNSON COUNTY, IOWA

Section number 8 Page 31

These new additions were basically suburbs of Iowa City, and many people rushed to build in the area. This "rush to suburbia" was a national phenomena that was fueled by several factors: changing modes of transportation; changing technology; and, the social reform movement ("evil" city vs. "good"

After 1910 much of the development in the southeastern part of Iowa City was driven by the Rundell Land and Improvement Company. The company purchased the franchise for the Iowa City Electric Railway Company and set out to develop the old Rundell farm. In late January and early February 1910 the company obtained financing to construct an electric trolley line to the Rundell Addition. The financing, however, was tied to the condition that the company sell 80 lots in the addition by April 1st, 1910. With the endorsement of the Iowa City Commercial Club, the company began an advertising campaign designed to quickly sell the minimum number of lots (*Iowa City Citizen, 2/2/*10, p. 1; 2/4/10, p. 1; and 2//9/10, p. 1).

The company's tactics were simple. Advertisements focused on the value of the lots and the safety of the purchase (if the 80 lots were not sold by April 1st, the buyers would received their money back, plus 6%). To highlight the value of the lots being sold, the company compared purchase prices in the Rundell Addition with prices in other additions across Oakland Avenue from the Rundell properties. The Rundell lots measured 50' x 125' and sold for \$400, while the Oakes Addition had 60' x 150' lots that sold for \$1000 or more. An offer of \$607 for each of the fourteen lots in the Old Ladies Home (Coldren's) Addition was refused because it was too low, and the lots of Swisher's Addition, between Seymour and Sheridan) sold for \$600 each. (*lowa City Citizen, 2/9/10*) The Rundell Company also offered something that other lots in the area did not have a direct link to downtown lowa City via the new streetcar line. Although 40 lots sold quickly, the last of the necessary lots were not sold until the morning of April 1st. With the lots sold, the work of building the trolley (streetcar) line began.

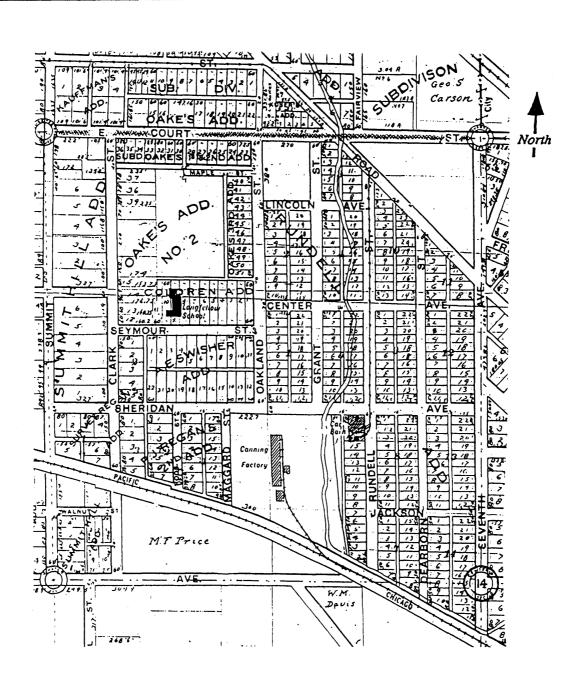
By November 17, 1910, the line was complete and the first trolley rolled out on the track. The operating hours of 7 AM to 7 PM were expanded to 6 AM to 11 PM when the second trolley car was put in service. The line ran from the corner of College and Clinton downtown, east on College five blocks to Johnson Street, then south one block to Burlington. It continued east on Burlington to Muscatine, then south on Muscatine to Rundell. It followed Rundell to Sheridan where the streetcar barn was located. The introduction of the streetcar not only led to the development of the Rundell Addition, but encouraged construction on streets near the line. It is interesting to note that originally the streetcar tracks were to run east on College all the way to Muscatine, but the residents along College thought it would be too noisy and petitioned to have the line moved.

At the turn of the century the area around the present Longfellow School was populated primarily by people employed in blue-collar or skilled-trades positions. In 1910 there were approximately forty households in the eastern part of the Longfellow neighborhood. Census figures and the city directories show twenty-eight blue-collar/tradesman households, and twelve headed by white-collar employees. The transformation of the Longfellow Neighborhood from a largely blue-collar area to a whitecollar/professional suburb began with the sale of the lots by the Rundell Land and Improvement Company. Sixty-one individuals purchased the required 80 lots. This list provides a picture of the occupation background of the buyers. Forty-three could be traced through city directories. Thirty-five of the purchasers were white-collar workers, professionals, and proprietors of local businesses, while the remaining were tradesmen (six carpenters, a plasterer, and a driver for a brewery). By 1920 the occupational make-up of the neighborhood had changed drastically. Of approximately sixty households in the area, forty-three were headed by white-collar workers and professionals.

National Register of Historic Places Continuation Sheet

Section number 8 Page 32

LONGFELLOW HISTORIC DISTRICT JOHNSON COUNTY, IOWA



Plat map from c.1917 shows the Longfellow Neighborhood (Note streetcar tracks on Rundell & Ralston Creek still curving between Grant & Rundell)

National Register of Historic Places Continuation Sheet

Section number 8 Page 33

LONGFELLOW HISTORIC DISTRICT JOHNSON COUNTY, IOWA

The construction of houses in the Longfellow neighborhood during this period occurred primarily along Oakland and Grant streets (approximately 25 new dwellings between 1910 and 1920) and several along the 1000-1200 blocks of Court. By and large, the houses built along Court were slightly larger than those found on Oakland and Grant.

The new houses were built not just for a growing population, but also for people who may have been inhabitants of Iowa City for years, but had lived in apartments of rooming houses, or perhaps in downtown Iowa City. The importance assigned to a detached dwelling in a more rural setting can be seen in Iowa City newspaper advertisements. A Koser & Sidwell Realty ad read, "Why live in the crowded, dirty city, when you can enjoy all of its advantages and yet live where you have plenty of room, good fresh air, and beautiful scenery?" (It is hard to imagine Iowa City as a "crowded, dirty city" like New York or Chicago but the ad reflects the national shift to suburban life.) An ad for W.F. Mains' East Iowa City lots said "....(S)uburban homes of roominess and comfort amid trees and quiet gardens on sunny upland swept by summer breezes (provided) country blessings." (*Iowa City Citizen, 1/6/09* and 2/2/10)

Modernity was also a key element in Iowa Citian's move to the suburbs. "Modern" meant convenience, a healthy environment, and access to vital municipal services. The Rundell Addition featured sidewalks leading to and through the area. The Oakes Addition along Oakland could boast of a paved street, hook-ups for gas, water and sewer, as well as sidewalks. (The city's sewer hook-up records provide approximate dates of construction throughout the neighborhood.)

The health benefits of the suburbs were also emphasized, and the safety and moralizing power of suburban life were not forgotten. The suburbs provided fresh air, room to exercise, and a safe place for children to play. The home also became an extension of the self, and the symbol of social respectability. One circular from Savings Realty Company said, "A good location (the suburbs) means increasing value...it means good neighbors for your family and good play fellows for your children...it means increased respect from your friends and pride and satisfaction in the whole family."

Residential construction in the area from Court south and from Oakland east, necessitated the construction of a new elementary school on Seymour just west of Oakland. Longfellow School was one of three new school buildings constructed in Iowa City during 1917-1919. (The other two were Sabin and Mann.) All were designed by architect G.L. Lockart. Longfellow is a large two story plus basement building in the popular Classical Revival style. The location of Longfellow was not without controversy. Many people felt that the new school was simply too far out of the city. Obviously, they had not considered the possibility of growth in the east side neighborhood.

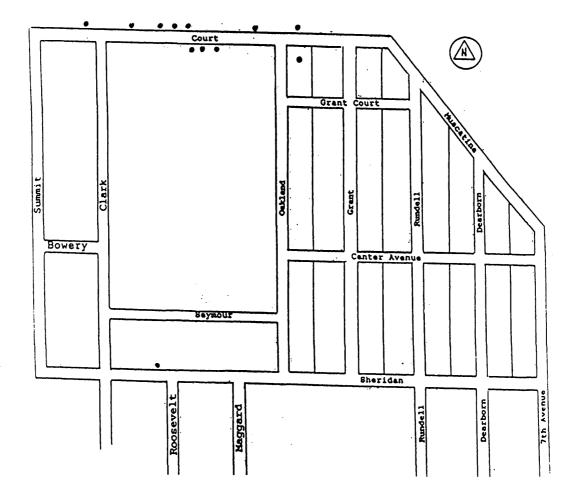
The completion of the Rundell streetcar line and construction of Longfellow School fostered residential development east of the school through the 1920s and '30s. Information gathered from city directories and census figures illustrate this growth. The move to the suburbs gained momentum as more families became proud owners of automobiles. Driveways and garages became a common part of the suburban landscape. Construction of houses along the south side of Seymour facing the school began shortly after the school was completed and continued through the 1920s and '30s, and Sheridan appears to have developed during the same period.

Rundell was somewhat slower in developing than Oakland and Grant to the west. Part of this was due to the location of Ralston Creek. The c.1900 and c.1917 plat maps both show it meandering through the blocks between Grant and Rundell. This curving path intruded on many lots along its banks. By 1933 the Sanborn map shows the creek running basically straight through these blocks in the area

National Register of Historic Places Continuation Sheet

Section number 8 Page 34

allocated for an alley. This straightening project was apparently complete by 1922 because several houses were constructed along the west side of Rundell on lots that would have been partially under water. The lots on the west side of Rundell appear to have been created by fill from the creek straightening project and set somewhat higher than the street. Although Ralston Creek appears to be a quiet stream, lowa City residents can speak to its ferocity during and following major rainstorms. In 1928 there were only twenty-two houses located on Rundell, but the number jumped to 47 by 1932. This was a major period of construction and development on this particular street.

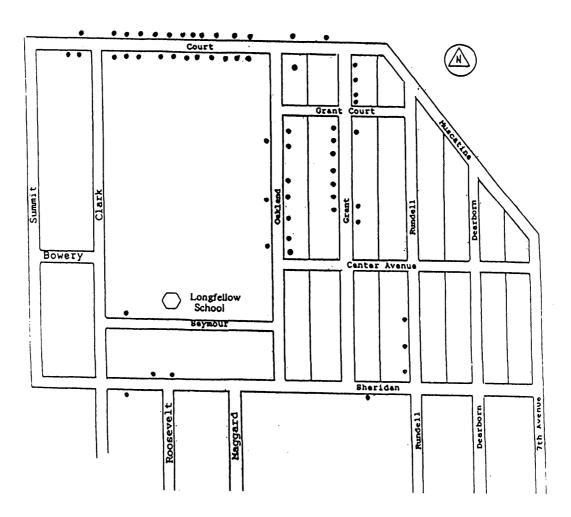


Map of the Longfellow District showing approximate location of houses based on 1910 census and city directory information

National Register of Historic Places Continuation Sheet

Section number 8 Page 35

LONGFELLOW HISTORIC DISTRICT JOHNSON COUNTY, IOWA



Map of Longfellow District showing approximate location of houses based on 1920 census and city directory information

National Register of Historic Places Continuation Sheet

Section number 8 Page 36

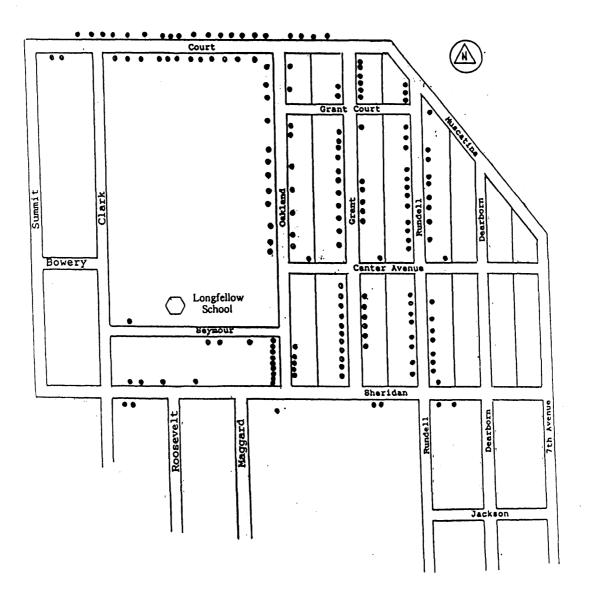
• • Court \wedge --. Court • • : Gran • • é • • • Summi mdell Grant Dearborn • • • • • • 9 . • 2 9 • •• • Bowery Center Avenue . • . Longfellow • • School . • Seymour • Sheridan 66 Dearborr Pve Roosevel bisgard hudel t.h Jackson

Map of Longfellow District showing approximate location of houses based on 1928 city directory information

National Register of Historic Places Continuation Sheet

Section number 8 Page 37

LONGFELLOW HISTORIC DISTRICT JOHNSON COUNTY, IOWA

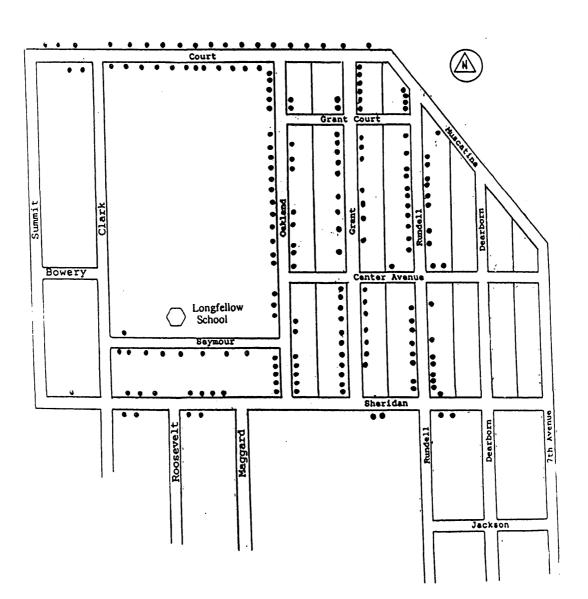


Map of Longfellow District showing approximate location of houses based on 1932 city directory information

National Register of Historic Places Continuation Sheet

Section number 8 Page 38

LONGFELLOW HISTORIC DISTRICT JOHNSON COUNTY, IOWA



Map of Longfellow District showing approximate location of houses based on 1938 city directory information

National Register of Historic Places Continuation Sheet

LONGFELLOW HISTORIC DISTRICT JOHNSON COUNTY, IOWA

Section number 8 Page 39

The residences constructed throughout the Longfellow neighborhood during this period of intense development (c.1910-c.1940) are representative of small to medium size houses in the popular styles of the period. The narrow lots and narrow streets create an intimacy which adds to the sense of neighborhood. These were not unusual houses that were being constructed. Rather, these houses were the norm of the period. What makes them unusual is that these were clustered in the neighborhood around the school, and that these retain a high level of integrity both individually and as a neighborhood. The other two streets in the Rundell Addition (Dearborn and Seventh), and the area south of Sheridan have not retained this same level of integrity.

It is interesting that the two architects identified as having designed properties in the district (E.T. Davis for the residence at 1112 Court, and G.L. Lockart for Longfellow School) are not well known within their community or field. Neither is listed in Shank's book on Iowa architects, and so far, no other designs have been attributed to them except for Lockart's Sabin and Mann schools. In addition, only a handful of builders have been identified. F.X. Fryder, Lester (?) Palmer, Howard F. Moffitt and Ray Blakesly were responsible for some of the most notable houses in the district. It appears that these builders, and others responsible for construction in the neighborhood, relied on the popular catalogs and magazines of the period for ideas. A listing of the early 20th century styles represented in the Longfellow District reads like a list of all the popular styles of the period. Examples of Prairie, Four Square, Craftsman, Bungalow, Colonial Revival, English Cottage, and "minimal traditional" are all found within these boundaries. The neighborhood developed during the heyday of the Bungalow and it is the most popular (and prevalent) house type. It is found in all of its forms: front gable, side gable, cross gable, and hipped. The building materials used include clapboard, shingles, stucco, brick, stone, and concrete block. The Bungalow itself, a small, comfortable and affordable dwelling, reflects the character of the entire neighborhood.

The Longfellow Historic District represents early 20th century suburban development in a small lowa town. Today it retains the sense of neighborhood, both visually and psychologically, that was its selling point originally. Residents know each other's names, know which children belong to which families, and can call neighborhood pets by name. Many residents of the Longfellow District have lived there for decades, and they value the sense of time and place that continues to exist. They realize that the style, size, and placement of the houses, the tree-lined streets, and even the narrow concrete driveways add to this quality.

National Register of Historic Places Continuation Sheet

LONGFELLOW HISTORIC DISTRICT JOHNSON COUNTY, IOWA

Section number 9 Page 40

MAJOR BIBLIOGRAPHICAL REFERENCES:

- Aurner, Charles R. Leading Events in John County History. Cedar Rapids: Western Historical Press, 1912.
- Bernstein, Barton and Matusow, Allen (Ed.). <u>20th Century America: Recent Interpretations</u> (2nd Edition). San Diego: Harcourt Brace Jovanovich, 1972.

Bowers, M.H. "Woodlawn Historic District" National Register of Historic Places Nomination, 1979.

BRW Elness Architects Inc. <u>Melrose Avenue Street & Bridge Reconstruction: A Phase I & II</u> <u>Architectural & Historical Survey</u>. Iowa City, Johnson County, Iowa: June 1995.

Census of the State of Iowa: 1895, 1925.

Census of the United States: 1900, 1910, 1920.

- *City Directory of Iowa City, Iowa.* 1901-02, 1909, 1910, 1911, 1915, 1918, 1919-20, 1920, 1926, 1928, 1930.
- Ewen, Stuart. <u>Captains of Consciousness:</u> Advertising the Social Roots of the Consumer Culture. New York: McGraw Hill, 1976.

Flink, James J. The Automobile Age. Cambridge: MIT Press, 1988.

- Foner, Eric and Garraty, John (Ed.). <u>The Reader's Companion to American History</u>. Boston: Houghton Mifflin, 1991.
- Gebhard, David and Mansheim, Gerald. <u>Buildings of Iowa</u>. New York: Oxford University Press, 1993.
- Gowans, Alan. <u>The Comfortable House:</u> North American Suburban Architecture: 1890-1930. Cambridge: MIT Press, 1986.
- Grizzel, Della. *History of the Rundell Addition and the Rundell Club*. Unpublished manuscript, 1963 (with 1969 update).
- Interrante, Joseph. "The Road to Autotopia: The Automobile and the Spatial Transformation of American Culture" in <u>Michigan Quarterly Review</u> XIX (Fall 1980), pp. 502-517.

lowa City Citizen. 1909-1911, 1916-1917, 1926-1929.

- Jackson, J.B. "The Domestication of the Garage" in Landscape XX (Winter 1976), pp. 10-19.
- Jackson, Kenneth T. <u>Crabgrass Frontiers: The Suburbanization of the United States</u>. New York: Oxford University Press, 1985.

Keyes, Margaret N. Nineteenth Century Home Architecture of Iowa City. Iowa City: University

National Register of Historic Places Continuation Sheet

LONGFELLOW HISTORIC DISTRICT JOHNSON COUNTY, IOWA

Section number 9 Page 41

of Iowa Press, 1993 (expanded version of 1967 work).

- Kihlstedt, Folke T. "The Automobile and the Transformation of the American House, 1910-1935" <u>Michigan Quarterly Review</u> XIX (Fall 1980), pp. 555-570.
- LaFore, Laurence. <u>American Classic</u>. Iowa City: Iowa State Historical Department. Division of the State Historical Socieity, 1976.

_____. "The South Summit Street Historic District." National Register of Historic Places Nomination, 1973.

- Leuchtenberg, William E. <u>The Perils of Prosperity, 1914-1932</u>. Chicago: University of Chicago Press, 1958.
- Long, Barbara Beving. "Automobile Suburbs in Des Moines; A Survey of Des Moines Neighborhoods Developed Between the World Wars." 1989.

Mansheim, Gerald. lowa City: An Illustrated History. Norfolk, VA: Donning Co., 1989.

- Mitchell, Robert A. "What Ever Happened to Lustron Homes?" Bismarck, ND: North Dakota Heritage Center, N.D.
- Nash, Jan (PHR Associates). "The Small Homes of Howard F. Moffitt in Iowa City and Coralville, Iowa" National Register of Historic Places Multiple Property Documentation Form. 1992.

_____. "The Muscatine Avenue Moffitt Cottage Historic District." National Register of Historic Places Nomination, 1992.

- Olney, Dorothy and Julian. <u>The American Home Book of Garages</u>. New York: Doubleday, Doran, and Company, 1931.
- Shank, Wesley L. <u>Iowa's Historic Architects: A Biographical Dictionary</u>. Iowa City, IA: University Of Iowa Press, 1999.
- Soule, George and Carossso, Vincent P. <u>American Economic History</u>. New York: Dryden Press, 1957.
- Svensen Tyler Inc. "Iowa City Historic Preservation Plan." Prepared for the City of Iowa City, Historic Preservation Commission, 1992.

Tallgrass Historians L.C. "Survey and Evaluation of College Hill Neighborhood." 1994.

Weber, Irving. Historical Stories About Iowa City. (Vol 6). Iowa City: Iowa City Lions Club.

Wright, Gwendolyn. <u>Building the Dream: A Social History of American Housing</u>. Cambridge: MIT Press, 1981.

National Register of Historic Places Continuation Sheet

LONGFELLOW HISTORIC DISTRICT JOHNSON COUNTY, IOWA

Section number 9 Page 42

_____. "Sweet and Clean: The Domestic Landscape in the Progressive Era" <u>Landscape</u>, XX (Winter 1975), pp. 38-43.

MANUSCRIPT COLLECTIONS

Bert Manville Collection, State Historical Society of Iowa (SHSI), Iowa City, Iowa.

Iowa City Real Estate Collection, SHSI, Iowa City, Iowa.

Kelly Western Manufacturing Company Records, 1898-1910. SHSI, Iowa City, Iowa.

Della Grizzel Collection, SHSI, Iowa City, Iowa.

Iowa City Electric Railway Company Records, 1911-1912, SHSI, Iowa City, Iowa.

Howard Moffitt Collection, SHSI, Iowa City, Iowa.

MAPS

Atlas of Johnson County, Iowa. Iowa City: J.J. Novak, 1889.

Atlas of Johnson County, Iowa. Geneva, IL: Thompson and Everts, 1870.

lowa City and Its Environs. Compiled and drawn by J.H. Millar. Pittsburgh: W. Schuchman Lithography, 1854.

Plat Maps: Levi Kaufmann's Addition, 1866 Nicholas Oakes' First Addition, 1871 P.J. Regan's First Addition, 1894 P.J. Regan's Second Addition, 1899 Rundell Addition, 1908 Coldren's (The Old Ladies' Home) Addition, 1909 Oakes' First and Second Additions, 1916 Oakes' Third Addition, 1914 A.E. Swisher's Addition, 1909

Sanborn Fire Insurance Maps, Iowa City, Iowa. New York: Sanborn Map Company: 1906, 1912, 1920, 1926, 1933, 1933-1940.

National Register of Historic Places Continuation Sheet

Section number 9 Page 43

LONGFELLOW HISTORIC DISTRICT JOHNSON COUNTY, IOWA

STYLE AND PLAN BOOKS

- <u>Aladdin Houses: Built in A Day</u>. North American Construction Co., Bay City, Michigan: Third Edition, Catalog No. 25, 1914.
- Bennett's Small House Catalog, 1920. Roy H. Bennett Lumber Co., Inc., North Tonawanda, NY: Dover Pub., Inc. 1993 reprint.

Gordon Van Tine Homes. Davenport, IA: Gordon Van Tine Co., 1918.

- <u>117 House Designs of the Twenties</u>. Gordon Van Tine Co., Davenport, IA. New York: Dover Pub. Inc., 1992 reprint of 1923 catalog.
- Gottfried, Herbert and Jennings, Jan. <u>American Vernacular Design: 1870-1940</u>. New York: Van Nostrand Reinhold Co., 1985.

Jones, Robert T. (Ed.). <u>Authentic Small Houses of the Twenties</u>. New York: Dover Pub., Inc., 1987 reprint of 1929 <u>Small Homes of Architectural Distinction</u>.

McAlester, Virginia and Lee. A Field Guide to American Houses. New York: Alfred A Knopf, 1984.

Stevenson, Katherine Cole and Jandl, H. Ward. <u>Houses by Mail: A Guide to Houses from Sears.</u> <u>Roebuck and Company</u>. Washington, D.C.: The Preservation Press, National Trust for Historic Preservation, 1986.

Stickley, Gustav. More Craftsman Homes. New York: Dover Pub., Inc., 1982 reprint of 1912 original.

National Register of Historic Places Continuation Sheet

Section number 10 Page 44

GEOGRAPHIC DATA:

UTM References:

15 623640	4612580
15 623820	4612400
15 623820	4612000
15 623340	4612000
15 623340	4612460
15 623220	4612460
15 623220	4612580
	15 623820 15 623820 15 623340 15 623340 15 623220

Verbal Boundary Description:

The Longfellow Historic District includes the following : Kaufman's Add., lots 21 & 22 Oakes 1st Add., lots 1-22 Koser's Add., lots 1-5 Summit Hill Add., part lot 1 Oakes 2nd Add., lots 23-36 Longfellow Add., lots 1-8 Oakes 3rd Add., lots 40-52 Coldren's Add., lots 1-11 Regans 2nd Add., Blk 1, lot 1, Blk 2, lots 1 & 17 Rundell Add., Blk 1, lots 1-22 Blk 2, lots 1-20 Blk 3, lots 1-13 Blk 4, lots 1-20 Blk 5, lots 1-22 Blk 8, lot 1 Blk 9, lots 1-11 Blk 10, lots 1-13 Blk 6, part lot 18

Boundary Justification:

These boundaries include the geographic area best illustrating early 20th century development in the Longfellow neighborhood. Although it contains parts of several different additions to the City of Iowa City, the boundaries are visually established by the continuity of scale, style, and building material, and the overall integrity of the neighborhood.

National Register of Historic Places Continuation Sheet

Section number Photos Page 45

LONGFELLOW HISTORIC DISTRICT JOHNSON COUNTY, IOWA

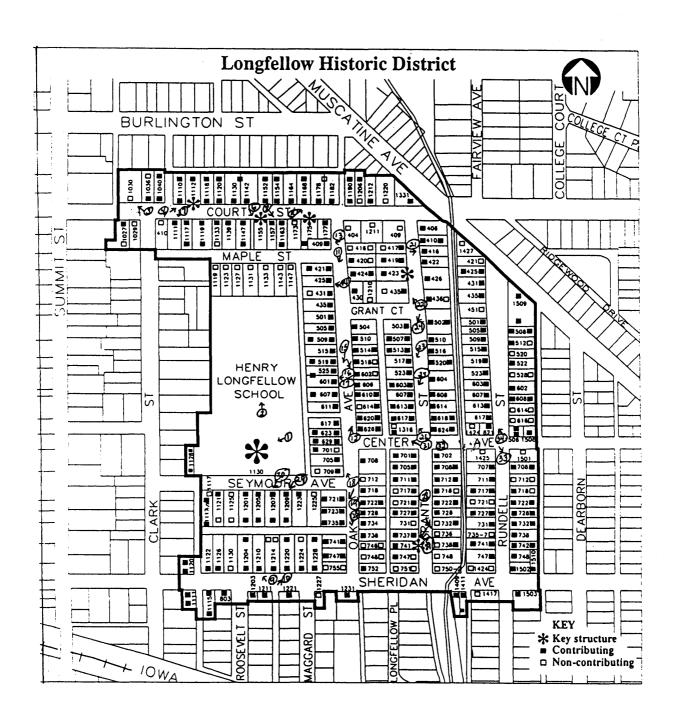
The photographs submitted with this historic district nomination were all taken by Molly Myers Naumann in January 2002. The negatives are on file in the State Historical Society of Iowa, Community Programs Bureau, Des Moines, IA.

- 1. Longfellow School looking WSW
- 2. Longfellow School athletic field looking N
- 3. 1030 Court, Apartment Building, looking NW
- 4. 1040 to 1120 Court looking NE
- 5. 1168-1178 Court looking NE
- 6. 1155 Court looking SE
- 7. 1111 Court looking S
- 8. 1100 Blk Court looking SE
- 9. 1210 Sheridan looking NW
- 10. 1214 Sheridan & 2 houses E, looking NE
- 11. 400 Blk Oakland, W side, looking S from Maple
- 12. E side Oakland looking NE from Center
- 13. 409 Oakland looking W
- 14. 425 Oakland looking NW
- 15. 519 Oakland and 6 houses S, looking SW
- 16. 518 Oakland and houses in 500 Blk, looking NE
- 17. 525-601 Oakland, shared four car garage looking W
- 18. 709 Oakland looking NW
- 19. 700 Blk Oakland looking SW from Seymour
- 20. 700 Blk Oakland looking SE from Seymour
- 21. 416 Grant looking E
- 22. 400 Blk Grant looking NW from Grant Court
- 23. 517-523 Grant looking SW
- 24. W side of Grant looking SW from Grant Court
- 25. 603 Grant and 3 houses S looking SW
- 26. W side of Grant N of Center looking NW
- 27. 737 Grant looking SW
- 28. 700 Blk Grant looking SE
- 29. 1209 Seymour looking SW
- 30. 1207 Seymour looking SW
- 31. 1316 Center looking WNW
- 32. Center Street bridge over Ralston Creek
- 33. E side of Rundell looking SE from Center
- 34. 621 Rundell and 4 Moffitt houses N of Center looking NW

National Register of Historic Places Continuation Sheet

LONGFELLOW HISTORIC DISTRICT JOHNSON COUNTY, IOWA

Section number Photos Page 46



District map showing photo angles

National Register of Historic Places Continuation Sheet

LONGFELLOW HISTORIC DISTRICT JOHNSON COUNTY, IOWA

MARGARET A ELLIOTT	JOHN W & C PETER HAYEK	PRISCILLA A LOWTHER
1316 Center Ave	1424 Center Ave	1425 Center Ave
Iowa City, IA 52240	Iowa City, IA 52240	Iowa City, IA 52240
SARAH A LUSSMAN	ISABEL BARBUZZA	PATRICIA K & RICHARD N MILLER
1501 Center Ave	1506 Center Ave	1508 Center Ave
Iowa City, IA 52240	Iowa City, IA 52240	Iowa City, IA 52240
DALE L & BETTY L DYE	JAMES C & PAMELA EHRHARDT	ERNEST L GALER & PERRY M BONTRAGER
1027 Court St	1029 Court St	1030 Court St
Iowa City, IA 52240	Iowa City, IA 52240	Iowa City, IA 52240
DAVID C POTTER	KAREN H & PHILIP M REISETTER	MARILYN M ROSE
1036 Court St	1040 Court St	1110 Court St
Iowa City, IA 52240	Iowa City, IA 52240	Iowa City, IA 52240
PETER JOSEPH & LYNN MARGARET WEYER	STEVEN M PAJUNEN & CIRCE LEA STUMBO	THEODORE S WHEELER & SHEILA D CRETH
1111 Court St	1112 Court St	1117 Court St
Iowa City, IA 52240	Iowa City, IA 52240	Iowa City, IA 52240
BONNIE L & JACK STEVEN MCINTOSH	LAURENCE J & SUE E FUORTES	OLIVER L & JOY C STEELE
1118 Court St	1119 Court St	1120 Court St
Iowa City, IA 52240	Iowa City, IA 52240	Iowa City, IA 52240
JAMES P HAYES	JENNIFER L GLASS & BRUCE G JUETTEN	PAUL E & BARBARA J LINK
1130 Court St	1133 Court St	1139 Court St
Iowa City, IA 52240	Iowa City, IA 52240	Iowa City, IA 52240
JAMES P HAYES	JOHN O & MARTHA M MONICK	CHARLES L EASTHAM & KAREN JEAN FOX
1142 Court St	1147 Court St	1152 Court St
Iowa City, IA 52240	Iowa City, IA 52240	Iowa City, IA 52240
ROBERT C & BARBARA A CRANE	WILLIAM L O'DONNELL	COREY K CREEKMUR & TERESA
1154 Court St	1155 Court St	MANGUM
Iowa City, IA 52240	Iowa City, IA 52240	1157 Court St
		Iowa City, IA 52240
JOHN A & DENISE M HANSEN	JAMES C & PENNY LEE MCKEAN	DWIGHT HUNTER
1163 Court St	1164 Court St	1168 Court St
Iowa City, IA 52240	Iowa City, IA 52240	Iowa City, IA 52240
RICHARD A & MARA PEARSE BURKE	JOHN DAVID & MARGARET LYNNE	SUSAN CATHERINE LAWRENCE
1173 Court St	STOKES	1177 Court St
lowa City, IA 52240		Iowa City, IA 52240
	Iowa City, IA 52240	
ELLEN M HEYWOOD & PAUL B INGRAM	JASON Y & DONNA R CHEN	JOSEPH A & GENIE H PATRICK
	1182 Court St	1190 Court St
Iowa City, IA 52240	Iowa City, IA 52240	Iowa City, IA 52240

National Register of Historic Places Continuation Sheet

Section number **Owners** Page 48

WILLIAM E & MARILYN A LASCHKE DOROTHY R DAVIS RANDY L & LUANNE G FERDIG 1206 Court St 1211 Court St 1212 Court St Iowa City, IA 52240 Iowa City, IA 52240 lowa City, IA 52240 DANIEL L HANRAHAN ALLEN & MAXINE WOLFE WILLIAM G FLANAGAN 406 Grant St 1220 Court St 1210 Grant Ct Iowa City, IA 52240 Iowa City, IA 52240 Iowa City, IA 52240 LEONARD A SANDLER & LUCY CUTLER REBEKAH J KOWAL & DAVID S BARBARA ANN NEY BULLWINKLE DAVID 416 Grant St 409 Grant St 410 Grant St lowa City, IA 52240 Iowa City, IA 52240 Iowa City, IA 52240 THOMAS L & KAREN L CASAVANT FREDRICK M SMITH & WENDI L ADAMEK MICHAEL MAHER 419 Grant St 422 Grant St 417 Grant St Iowa City, IA 52240 Iowa City, IA 52240 Iowa City, IA 52240 THOMAS L & KAREN L CASAVANT DANIEL L & KIMBERLY A HANRAHAN **GREG D BROWN** 423 Grant St 435 Grant St 426 Grant St Iowa City, IA 52240 Iowa City, IA 52240 Iowa City, IA 52240 GERALD L & SHERRY L FLANAGAN AUDREY W SCOTT THOMAS K & SUSAN J WARD 436 Grant St 502 Grant St 503 Grant St lowa City, IA 52240 Iowa City, IA 52240 lowa City, IA 52240 **JANN REAM & RONALD HERMAN** SCOTT A & KATHRYN S PANTEL JEROME & EDITH HOGARTY 510 Grant St 507 Grant St 513 Grant St Iowa City, IA 52240 Iowa City, IA 52240 Iowa City, IA 52240 CONNIE SUE WEBB & SHELLEY ANN WILLIAM W THOMSON MARIA A DUARTE BRIGHI 516 Grant St 517 Grant St 520 Grant St Iowa City, IA 52240 Iowa City, IA 52240 lowa City, IA 52240 TIMOTHY S WEITZEL & WENDY C PHILIP R GABE & PATRICIA A EDWARDS **BEN | HOFMANN** ROBERTS 603 Grant St 604 Grant St 523 Grant St Iowa City, IA 52240 Iowa City, IA 52240 Iowa City, IA 52240 ENZO OSCAR & MATILDE MACAGNO SECURITY INVESTMENT ASSOCIATION BOBBY J & KAREN K ROREX INC 608 Grant St 607 Grant St 613 Grant St Iowa City, IA 52240 Iowa City, IA 52240 Iowa City, IA 52240 ALICE DAVISON **IAMES ROSSIE JULIE B WEEKS** 614 Grant St 617 Grant St 618 Grant St Iowa City, IA 52240 Iowa City, IA 52240 Iowa City, IA 52240 RALPH R IR & ROSITA F ROBERTS LANDIS F & NANCY G FICK LYNDA J LEIDIGER 701 Grant St 702 Grant St 624 Grant St Iowa City, IA 52240 Iowa City, IA 52240 Iowa City, IA 52240

National Register of Historic Places Continuation Sheet

LONGFELLOW HISTORIC DISTRICT JOHNSON COUNTY, IOWA

MICHAEL J & CATHERINE A PUGH	JEFFREY L & CHRISTINE M DENBURG	PATRICIA L O'NEILL
705 Grant St	708 Grant St	711 Grant St
lowa City, IA 52240	lowa City, IA 52240	lowa City, IA 52240
BRENDA J SALAT & ROMONA E MURRELL	PHILBERT J TURVIN & KENNETH P PATCH	EILEEN M EIBEY
712 Grant St	717 Grant St	718 Grant St
Iowa City, IA 52240	Iowa City, IA 52240	Iowa City, IA 52240
KAREN A NELSON	DOROTHY R. MCARTOR	TODD G & ROBIN COOK KOPELMAN
721 Grant St	722 Grant St	727 Grant St
Iowa City, IA 52240	Iowa City, IA 52240	Iowa City, IA 52240
HEATHER L SHANK	MARY JO MACDONALD & RICHARD D	DUANE SHARPLESS
728 Grant St	BYERS	732 Grant St
Iowa City, IA 52240	731 Grant St	Iowa City, IA 52240
-	Iowa City, IA 52240	
CHRISTOPHER J & RITA L OFFUTT	JANE ELLEN KELSO	WALTER J & JANE A KOPSA
736 Grant St	737 Grant St	738 Grant St
Iowa City, IA 52240	Iowa City, IA 52240	Iowa City, IA 52240
BARBARA VINOGRADE & ANNE SILANDER	JILL LYNN VONDEHAAR	D ENRIQUE & EMILIA C OYARZUN
741 Grant St	747 Grant St	748 Grant St
Iowa City, IA 52240	Iowa City, IA 52240	Iowa City, IA 52240
MARY ELLEN BRUMLEY	JANE ELIZABETH WALKER	MARY ELLEN BRUMLEY
750 Grant St	751 Grant St	752 Grant St
Iowa City, IA 52240	Iowa City, IA 52240	Iowa City, IA 52240
GUNNAR C. & BETTY MAE KROGH	FLORENCE ANN MILLER	SUSAN B. RAWLEY & MARYROSE CHAVA
1119 Maple	1123 Maple	1127 Maple
Iowa City, IA 52240	Iowa City, IA 52240	lowa City, IA 52240
CHARLES G. WENDT	WILLIAM D. DAVIES & PATRICIA A. WEIR	EUGENE L. & DOROTHY F. SULLIVAN
1131 Maple	1133 Maple	1143 Maple
Iowa City, IA 52240	Iowa City, IA 52240	Iowa City, IA 52240
SJRE YOUNG FAMILY PARTNERSHIP	TODD K. & JULIE A. ISELY	RICHARD T. & MARY DAVIN
l 147 Maple	1427 MUSCATIE AVE.	1509 MUSCATIE AVE.
Iowa City, IA 52240	Iowa City, IA 52240	Iowa City, IA 52240
DEAN H. EBERLY	KEVIN L BEBOUT	JOSEPH P SEXTON
404 OAKLAND AVE	409 OAKLAND AVE	416 OAKLAND AVE
Iowa City, IA 52240	Iowa City, IA 52240	Iowa City, IA 52240
FRED E CLARK	JAMES J & ANN M BAUER	JAMES J & ANN M BAUER
420 OAKLAND AVE	421 OAKLAND AVE	423 OAKLAND AVE
Iowa City, IA 52240	Iowa City, IA 52240	Iowa City, IA 52240

National Register of Historic Places Continuation Sheet

LONGFELLOW HISTORIC DISTRICT JOHNSON COUNTY, IOWA

	<u></u>	P
JEANETTE F CARTER	SHARON VAN DUSSELDORP	ALLEN J & MARGARET L WOLFE
424 OAKLAND AVE	425 OAKLAND AVE	430 OAKLAND AVE
Iowa City, IA 52240	Iowa City, IA 52240	Iowa City, IA 52240
DANIEL M & SHELLY N CILEK	LORENE M HUNTER	CAROLYN A COLVIN
431 OAKLAND AVE	435 OAKLAND AVE	501 OAKLAND AVE
Iowa City, IA 52240	Iowa City, IA 52240	Iowa City, IA 52240
PAUL H & WINIFRED N SCOTT	BROOKS & MARIE LANDON	WILLIAM & PAULA LYNCH
504 OAKLAND AVE	505 OAKLAND AVE	509 OAKLAND AVE
Iowa City, IA 52240	Iowa City, IA 52240	lowa City, IA 52240
PATRICIA SCHRODER	PATRICK K & KAYLENE F CARNEY	MARY R PATRICK
510 OAKLAND AVE	514 OAKLAND AVE	515 OAKLAND AVE
Iowa City, IA 52240	Iowa City, IA 52240	Iowa City, IA 52240
GRACE MUNRO OLMSTED	GEROLD C & ANDREA P WOODHEAD	ROBERT M. NELSON & MAUREEN
518 OAKLAND AVE	519 OAKLAND AVE	CONNER
Iowa City, IA 52240	Iowa City, IA 52240	525 OAKLAND AVE
-		Iowa City, IA 52240
MARY P LALLA	WALTER H & MARY LOU JOHANSEN 602 OAKLAND AVE	KEVIN MICHAEL KILKENNY
601 OAKLAND AVE		606 OAKLAND AVE
lowa City, IA 52240	Iowa City, IA 52240	Iowa City, IA 52240
GRACE E KATZENMEYER	JILL K SMITH & JIM CALKINS	TIMOTHY L & RHONDA J WEAVER
607 OAKLAND AVE	610 OAKLAND AVE	611 OAKLAND AVE
Iowa City, IA 52240	Iowa City, IA 52240	Iowa City, IA 52240
JAMES R & MARDITH D WOOD	ELMER A BETTIS III & BRENDA K NATIONS	NONA JANETTE FRANCE
614 OAKLAND AVE	617 OAKLAND AVE	620 OAKLAND AVE
Iowa City, IA 52240	Iowa City, IA 52240	Iowa City, IA 52240
JEFFREY A & INGRID E GOLDENSTEIN	MICHAEL M & SUSAN K HAUER	JILL D CROUSE
623 OAKLAND AVE	626 OAKLAND AVE	629 OAKLAND AVE
Iowa City, IA 52240	Iowa City, IA 52240	Iowa City, IA 52240
EDWARD J LEFF & LISA L FISHER	DAVID J & MORGAN DOWNING	LYLE J & MARY E HICKMAN
701 OAKLAND AVE		708 OAKLAND AVE
lowa City, IA 52240	705 OAKLAND AVE	Iowa City, IA 52240
·	Iowa City, IA 52240	
DONALD H & JANET K STRAND	RICHARD P & NANCY A VOSS	JOHN D & MARY M DOUGHERTY
709 OAKLAND AVE	712 OAKLAND AVE	718 OAKLAND AVE
Iowa City, IA 52240	Iowa City, IA 52240	Iowa City, IA 52240
	BRADFORD J & PATRICIA E STILES	STEVE & NANCY TREFZ
721 OAKLAND AVE	722 OAKLAND AVE	723 OAKLAND AVE
Iowa City, IA 52240	Iowa City, IA 52240	Iowa City, IA 52240

National Register of Historic Places Continuation Sheet

Section number Owners Page 51

STILES REAL ESTATE CORPORATION **ELWOOD R YENTER** MARY ELAINE OXFORD 728 OAKLAND AVE 734 OAKLAND AVE 735 OAKLAND AVE Iowa City, IA 52240 Iowa City, IA 52240 Iowa City, IA 52240 **JOHN & DENISE BICKFORD NELSON** WOODROW E HOUSER CAROLYN F OTIS 741 OAKLAND AVE 738 OAKLAND AVE 746 OAKLAND AVE Iowa City, IA 52240 Iowa City, IA 52240 Iowa City, IA 52240 PERCY W HERRICK TRUST MARLENE WEAVER HELEN T MARLAS 747 OAKLAND AVE 748 OAKLAND AVE 752 OAKLAND AVE Iowa City, IA 52240 Iowa City, IA 52240 Iowa City, IA 52240 **ROBERT SCOTT HOLDEN IAMES C & MARY SUSAN BACON** TWILA | WHIPPLE 755 OAKLAND AVE **803 ROOSEVELT ST** 421 RUNDELL ST Iowa City, IA 52240 Iowa City, IA 52240 Iowa City, IA 52240 **GLADYS H DEGOOD** JEFFREY SCHABILION PATRICIA K MILLER 425 RUNDELL ST 431 RUNDELL ST 435 RUNDELL ST Iowa City, IA 52240 Iowa City, IA 52240 Iowa City, IA 52240 RUNDELL INVESTMENTS WESTWINDS M NATHAN EDWARD PARKS IANE K BRADBURY 501 RUNDELL ST 451 RUNDELL ST 505 RUNDELL ST Iowa City, IA 52240 Iowa City, IA 52240 Iowa City, IA 52240 **GREGORY A LUDVIGSON & LAURIE A** DANIEL F & PENNI R MCMILLAN MARGARET M PRITCHETT COMSTOCK **508 RUNDELL ST** 509 RUNDELL ST **512 RUNDELL ST** Iowa City, IA 52240 Iowa City, IA 52240 Iowa City, IA 52240 **DELMAR W & CLISTA M BROWN STAFANI V KARAKAS JERRY E WEAR 515 RUNDELL ST 519 RUNDELL ST 520 RUNDELL ST** Iowa City, IA 52240 Iowa City, IA 52240 Iowa City, IA 52240 PETER K & ROSEMARY M PERSAUD SEAN R & MARY C MEEHAN **IAMES C & SHIRLEY A KNAPP 522 RUNDELL ST** 523 RUNDELL ST **528 RUNDELL ST** Iowa City, IA 52240 Iowa City, IA 52240 Iowa City, IA 52240 LYDIA & DANIEL | WILCOX FRAZIER **TERRY R & KATHERINE J CALKINS** CLARA SWAN 602 RUNDELL ST 607 RUNDELL ST 603 RUNDELL ST Iowa City, IA 52240 Iowa City, IA 52240 Iowa City, IA 52240 **GWENDOLYN M & FAITH M NOACK BENIAMIN T SCHMIDT & LISA R DIANE FIOHNSON & IOHN MICHAEL** BOULDIN **SCHLESINGER** 613 RUNDELL ST 608 RUNDELL ST 614 RUNDELL ST Iowa City, IA 52240 Iowa City, IA 52240 Iowa City, IA 52240 NAOMI HOSPODARSKY-SUTHERLAND ELIZABETH L JENSEN DAVID M HINZ 616 RUNDELL ST 617 RUNDELL ST 621 RUNDELL ST Iowa City, IA 52240 Iowa City, IA 52240 Iowa City, IA 52240

National Register of Historic Places Continuation Sheet

LONGFELLOW HISTORIC DISTRICT JOHNSON COUNTY, IOWA

	······································	·
JEFFREY L DENBURG	HOWARD J & LAUREL ANN MORTON	JAMES A MCPHERSON
707 RUNDELL ST	708 RUNDELL ST	711 RUNDELL ST
Iowa City, IA 52240	Iowa City, IA 52240	Iowa City, IA 52240
DOUGLAS E SIEBERT	SHELLEY E ENGMAN	PHYLLIS ROSKUP
712 RUNDELL ST	717 RUNDELL ST	718 RUNDELL ST
Iowa City, IA 52240	Iowa City, IA 52240	Iowa City, IA 52240
DANIEL J & MARIA N AHERN	CHARLES A S & SUSAN M SCOTT	GLENN E & ALMA A ANDERSON ET AL
721 RUNDELL ST	722 RUNDELL ST	727 RUNDELL ST
Iowa City, IA 52240	Iowa City, IA 52240	Iowa City, IA 52240
KELLY L O'BERRY	SYLVIA A LEWIS	MARCIA J KLINGAMAN
728 RUNDELL ST	731 RUNDELL ST	732 RUNDELL ST
Iowa City, IA 52240	Iowa City, IA 52240	Iowa City, IA 52240
ATAOLLAH AFSHAR-YAZDI	ATAOLLAH AFSHAR-YAZDI	LEONE M EVANS
735 RUNDELL ST	737 RUNDELL ST	738 RUNDELL ST
Iowa City, IA 52240	Iowa City, IA 52240	Iowa City, IA 52240
ROBERT L & RITA L SCHMIDT	RONALD A & LEONE M EVANS	ELIZABETH A CLOTHIER
741 RUNDELL ST	742 RUNDELL ST	747 RUNDELL ST
Iowa City, IA 52240	Iowa City, IA 52240	Iowa City, IA 52240
KARLA J DANIELS	ROBERT E BOULTER & SARAH E	SEYMOUR PROPERTIES
748 RUNDELL ST	KILPATRICK	1117 1/2 SEYMOUR AVE
Iowa City, IA 52240	1117 SEYMOUR AVE	Iowa City, IA 52240
	Iowa City, IA 52240	
ANTHONY E & SHARON K MCMILLAN	JAMES & CHARLOTTE MULLER	IOWA CITY SCHOOL DISTRICT, Dr. Perry Ross, principal of Longfellow Elementary
lowa City, IA 52240	1125 SEYMOUR AVE	1130 SEYMOUR AVE
	Iowa City, IA 52240	Iowa City, IA 52240
BRADLEY N & BRENNA L ELDEEN	THOMAS D & JERI M HOBART	MICHAEL D BRENNAN
1201 SEYMOUR AVE	1205 SEYMOUR AVE	1207 SEYMOUR AVE
lowa City, IA 52240	Iowa City, IA 52240	Iowa City, IA 52240
BEATRICE I PETERSON	JON D & CATHERINE O RINGEN	MICHAEL F & RITA A MINCHK
1209 SEYMOUR AVE	1223 SEYMOUR AVE	1225 SEYMOUR AVE
Iowa City, IA 52240	Iowa City, IA 52240	Iowa City, IA 52240
STEPHEN & KATHLEEN RENK	MARK T & JULIA M KLUBER	MICHIAL D & DEBRA L HARTLEY
1115 SHERIDAN AVE	1122 SHERIDAN AVE	1126 SHERIDAN AVE
Iowa City, IA 52240	Iowa City, IA 52240	Iowa City, IA 52240
MICHAEL D METZLER & JACQUELINE J	MARY C ALLEN	WILLIAM S & DARCIE A RANDLEMAN
KRAUS	1203 SHERIDAN AVE	1204 SHERIDAN AVE
1130 SHERIDAN AVE	Iowa City, IA 52240	Iowa City, IA 52240
		L

National Register of Historic Places Continuation Sheet

LONGFELLOW HISTORIC DISTRICT JOHNSON COUNTY, IOWA

	T	· · · · · · · · · · · · · · · · · · ·
Iowa City, IA 52240		
DOUGLAS K MIDGETT	MARY F ERVANIAN	DAVID J & MARY ANN KRAL
1210 SHERIDAN AVE	1211 SHERIDAN AVE	1214 SHERIDAN AVE
lowa City, IA 52240	Iowa City, IA 52240	Iowa City, IA 52240
REBECCA E SOGLIN	MATTHEW ROBERT & LISA-JAN	VILDA L SUTHERLIN
1220 SHERIDAN AVE	PEDERSON	1224 SHERIDAN AVE
Iowa City, IA 52240	1221 SHERIDAN AVE	Iowa City, IA 52240
	Iowa City, IA 52240	
THE MARY J BROOKHART LIVING TRUST	MUSACK, MARY E	JEAN C WILLARD & JEREMY DAVID CHEN
1227 SHERIDAN AVE	1228 SHERIDAN AVE	1228 SHERIDAN AVE
Iowa City, IA 52240	Iowa City, IA 52240	Iowa City, IA 52240
ROBERT SWAN & CHARLENE LEHMAN	SETH HUNTER ZIMMERMANN	SONDRA L SMITH
1231 SHERIDAN AVE	1409 SHERIDAN AVE	1411 SHERIDAN AVE
Iowa City, IA 52240	Iowa City, IA 52240	Iowa City, IA 52240
KENNETH MULFORD	LOUISE M WASHBURN ET AL	MITCHELL G ASH & CHRISTIANE
1417 SHERIDAN AVE	1424 SHERIDAN AVE	HARTNAC
Iowa City, IA 52240	Iowa City, IA 52240	1502 SHERIDAN AVE
		Iowa City, IA 52240
DOROTHY K SCHABILION	E ELAINE JENNINGS	Lane Plugge, Superintendent
1503 SHERIDAN AVE	1510 SHERIDAN AVE	Iowa City Community Schools
Iowa City, IA 52240	Iowa City, IA 52240	509 S. Dubuque
		J Iowa City, IA 52240

National Register of Historic Places Continuation Sheet

Section number Photos Page 45

LONGFELLOW HISTORIC DISTRICT JOHNSON COUNTY, IOWA

The photographs submitted with this historic district nomination were all taken by Molly Myers Naumann in January 2002. The negatives are on file in the State Historical Society of Iowa, Community Programs Bureau, Des Moines, IA.

- 1. Longfellow School looking WSW
- 2. Longfellow School athletic field looking N
- 3. 1030 Court, Apartment Building, looking NW
- 4. 1040 to 1120 Court looking NE
- 5. 1168-1178 Court looking NE
- 6. 1155 Court looking SE
- 7. 1111 Court looking S
- 8. 1100 Blk Court looking SE
- 9. 1210 Sheridan looking NW
- 10. 1214 Sheridan & 2 houses E, looking NE
- 11. 400 Blk Oakland, W side, looking S from Maple
- 12. E side Oakland looking NE from Center
- 13. 409 Oakland looking W
- 14. 425 Oakland looking NW
- 15. 519 Oakland and 6 houses S, looking SW
- 16. 518 Oakland and houses in 500 Blk, looking NE
- 17. 525-601 Oakland, shared four car garage looking W
- 18. 709 Oakland looking NW
- 19. 700 Blk Oakland looking SW from Seymour
- 20. 700 Blk Oakland looking SE from Seymour
- 21. 416 Grant looking E
- 22. 400 Blk Grant looking NW from Grant Court
- 23. 517-523 Grant looking SW
- 24. W side of Grant looking SW from Grant Court
- 25. 603 Grant and 3 houses S looking SW
- 26. W side of Grant N of Center looking NW
- 27. 737 Grant looking SW
- 28. 700 Blk Grant looking SE
- 29. 1209 Seymour looking SW
- 30. 1207 Seymour looking SW
- 31. 1316 Center looking WNW
- 32. Center Street bridge over Ralston Creek
- 33. E side of Rundell looking SE from Center
- 34. 621 Rundell and 4 Moffitt houses N of Center looking NW