NPS Form 10-900
United States Department of the Interior

National Park Service

OMB No. 1024-0018 NOV 2 1 2014

## National Register of Historic Places Registration Forman REGISTER OF HISTORIC PLACES

This form is for use in nominating or requesting determinations for individual properties and districts. See instructions in National Register Bulletin, *How to Complete the National Register of Historic Places Registration Form.* If any item does not apply to the property being documented, enter "N/A" for "not applicable." For functions, architectural classification, materials, and areas of significance, enter only categories and subcategories from the instructions. Place additional certification comments, entries, and narrative items on continuation sheets if needed (NPS Form 10-900a).

Codeamended	103	Zip code	not for publication vicinity 66048 ation standards
Codeamended	103	Zip code	not for publication vicinity 6 66048 ation standards
_Code amended igibility me its the pro	i, eets the o	Zip code	e 66048 ation standards
_Code amended igibility me its the pro	i, eets the o	Zip code	e 66048 ation standards
_Code amended igibility me its the pro	i, eets the o	Zip code	e 66048 ation standards
amended igibility me its the pro	i, eets the o	Zip code	ation standards
amended igibility me its the pro	i, eets the o	documenta and profes	ation standards
igibility me ets the pro	eets the o ocedural a	and profes	ssional
igibility me ets the pro	eets the o ocedural a	and profes	ssional
er Criteria:	: <u>x</u> A	_В	<u>x_</u> C <u></u> D
ate ureau or Trib	bal Governr	ment	
			ster
1, ~	7.15	Register	
3	ate  ireau or Tril  nined eligib  ved from th	ate  Ireau or Tribal Govern	nined eligible for the National Region ved from the National Register

# Little Stranger Church & Cemetery Name of Property

Leavenworth County, Kansas County and State

Category of Property (Check only one box.)	Number of Resource (Do not include previously	es within Property isted resources in the count.)
	Contributing No	ncontributing
x building(s)	2	buildings
district	1	sites
site		structure
structure		objects
object	3	0 Total
		ing resources previously I Register
		0
	Current Functions (Enter categories from inst	ructions.)
	Work In Progress	
	Materials	
		ructions.)
	foundation: Stone;	Concrete
	walls: Wood: weath	erboard
	roof: Wood shingle	; Asphalt
	(Check only <b>one</b> box.)   x building(s) district site structure	(Check only one box.)  (Do not include previously in the contributing in the contributing in the contributing in the contribution in the contribut

United States Department of the Interior NPS Form 10-900

National Park Service / National Register of Historic Places Registration Form OMB No. 1024-0018

Little Stranger Church & Cemetery

Name of Property

Leavenworth County, Kansas

County and State

#### **Narrative Description**

(Describe the historic and current physical appearance and condition of the property. Describe contributing and noncontributing resources, if applicable. Begin with **a summary paragraph** that briefly describes the general characteristics of the property, such as its location, type, style, method of construction, setting, size, and significant features. Indicate whether the property has historic integrity.)

#### **Summary**

The Little Stranger Church, erected in early 1868, is located atop a small hill at the northeast corner of Stranger Road and Tonganoxie Road in Leavenworth County, Kansas, just southwest of Leavenworth and Fort Leavenworth. The area around the church is between the Missouri River bottoms to the east and the Stranger Creek bottoms to the west. A cemetery with over 100 graves wraps around the small wood church on the north and west sides. The vernacular church building features a front-facing gable roof and a symmetrical appearance. It has an older asphalt shingle roof, a wood lap siding exterior, and rests on a limestone foundation.

#### **Elaboration**

The church, cemetery, and associated outhouse are situated on a 1.3-acre parcel of land in the southwest corner of the southwest quarter of Section 21, Township 9S, Range 22E (in High Prairie Township). The area remains rural in character, though the sprawling city of Leavenworth is only five miles to the northeast.

1. Church Building (built 1868, contributing building)

#### Exterior

The building faces south toward Stranger Road. It is a one-room building that measures 28'8" wide by 38'3" long. The rough-hewn cottonwood lumber framing is covered by horizontal clapboard siding. The clapboards are unpainted and many are missing – particularly on the east and west sides – leaving some of the framing exposed. Wood was rather abundant in the Stranger Creek bottoms area where many of the early church members were residing when this building was built. They would have milled the wood themselves and hauled it to the site, as was typical with the construction of buildings in this area during this period. The building rests on a mortared limestone foundation. Cement mortar was added at a later date. There appears to be no evidence of foundation shifting, but the mortar joints are in need of attention.

There is a wood double-door entrance centered on the south elevation. The wood doors are constructed using the joinery method. Non-historic wood steps lead to the entrance. There is an exterior brick chimney (built in the 1920s) that is quite deteriorated on the west wall. The building has timber framing with up-and down-bracing at the corners.

The building has six windows – three each on the east and west sides. The tall window openings are currently boarded on the exterior to keep the building weather-tight and protect it from vandalism, since the building is not used on a regular basis. The window sashes are mostly gone, but they were double-hung wood sashes.

The front-gabled roof is clad in asphalt shingles, though it likely originally had wood shingles. The building may have had a metal roof at one point, though no photographs or other documentation have been uncovered to verify this. It is unclear if previous layers of roofing are beneath.

#### Interior

There is just one entrance into the building – a set of double-doors centered on the south side of the building. The entrance is accessed by a non-historic wood staircase. The interior is made up of one large room with a small platform spanning the north wall. It has exceptionally tall ceilings, wood floors, and plaster walls that have been clad in flush wood boards and a wood wainscot. The original wainscot is on the lower part of the walls, but the plaster above has been covered over (long ago) with simple painted wood panels running horizontal up the walls. The plaster ceiling has been covered with a grooved pine ceiling. Four globe light fixtures, likely added in the early 20<sup>th</sup>

<sup>&</sup>lt;sup>1</sup> Architect Stan Hernly of Lawrence, Kansas, suspects the building was at one point painted white.

United States Department of the Interior
NPS Form 10-900

#### Little Stranger Church & Cemetery

Name of Property

#### Leavenworth County, Kansas

County and State

century, hang from long chains in each corner. The original plank floors have been covered with pine flooring.<sup>2</sup> There is a cast iron stove that was used to heat the building in later years. There are a few remaining pews, but they are not attached to the flooring and have been moved as the building's use has changed.

#### 2. Cemetery (established ca. 1868, contributing site)

The cemetery partially wraps around the church on the north and west sides. The tree-filled cemetery includes over 100 marked graves and is arranged in both rows and family plots. The grave stones range in size from small and simple to large and grand, and they are in varying states of repair. Some have been toppled, while it appears some burials are unmarked. A survey of the extant markers reveals the following information:<sup>3</sup>

1850s:	1 burial	1920s:	2 burials
1860s:	6 burials	1930s:	3 burials
1870s:	24 burials	1940s:	1 burial
1880s:	22 burials	1950s:	0 burials
1890s:	17 burials	1960s:	2 burials
4000	401 11		

1900s: 18 burials

1910s: 7 burials Unknown: 3 burials

The earliest grave markers pre-date the construction of the church. It is possible the cemetery was established prior to the construction of the church, though the land was not deeded to the congregation until December 3, 1867. Another possible explanation is that these burials were re-interred in this cemetery at a later date.

#### 3. Outhouse (date unknown, contributing building)

There is one wood-frame outhouse located alongside the north side of the church. It has a shed roof, horizontal wood siding, and is accessed by a hinged vertical wood-plank door that opens outward.

<sup>&</sup>lt;sup>2</sup> According to Phyllis Gable, a 94 year-old resident of Leavenworth, her father was asked to cover the original planks because the children liked to roll their coins in the cracks.

<sup>&</sup>lt;sup>3</sup> Much of the cemetery has been surveyed and photos uploaded by the public to the website findagrave.com. Search "Little Stranger Cemetery." Accessed 10 September 2014.

Name of Property

#### Leavenworth County, Kansas

County and State

Applicable National Register Criteria (Mark "x" in one or more boxes for the criteria qualifying the property for National Register listing.)		Areas of Significance
A Pr	roperty is associated with events that have made a	Exploration/settlement
X si	gnificant contribution to the broad patterns of our story.	Architecture
	roperty is associated with the lives of persons gnificant in our past.	
X of	roperty embodies the distinctive characteristics a type, period, or method of construction or	Period of Significance
represents the work of a master, or possesses high artistic values, or represents a significant and distinguishable entity whose components lack individual distinction.		1867-1919
	roperty has yielded, or is likely to yield, information aportant in prehistory or history.	Significant Dates
— important in premistory or history.		1867, 1919
	onsiderations all the boxes that apply.) s:	Significant Person
	wned by a religious institution or used for religious	(Complete only if Criterion B is marked above.)  N/A
X pu	irposes.	Cultural Affiliation
B re	moved from its original location.	N/A
C a	birthplace or grave.	
x D a	cemetery.	Architect/Builder
E a	reconstructed building, object, or structure.	Church members
F a	commemorative property.	
G le:	ss than 50 years old or achieving significance	

#### Period of Significance (justification)

within the past 50 years.

The period of significance begins in 1867 when the congregation acquired the land and soon after began construction on the church. The period of significance ends in 1919 when the church closed its doors.

#### **Criteria Considerations (justification)**

Little Stranger Church meets the registration requirements for Criteria Consideration A: Religious Properties because it derives its primary significance from its architecture and association with the settlement of the area. The property does not derive its primary significance from associations with religious doctrine. The property meets the registration requirements for Criteria Consideration D: Cemeteries because of its age in the context of Kansas history and its association with the Little Stranger Church community.

United States Department of the I	nterior
NPS Form 10-900	

Little Stranger Church & Cemetery

Name of Property

Leavenworth County, Kansas

County and State

### **Narrative Statement of Significance**

(Provide a summary paragraph that includes level of significance, applicable criteria, justification for the period of significance, and any applicable criteria considerations.)

#### Summary

Little Stranger Church, built in 1868, is nominated to the National Register of Historic Places under Criterion A in the area of Exploration/Settlement, for its association with the early settlement of the area and, and Criterion C in the area of Architecture for its significance as a good local example of an early vernacular wood building.

#### **Elaboration**

Early Settlement and Church Founding

Leavenworth is one of the 33 original counties established by the Kansas Territorial Legislature in 1855. The first Euro-American settlers of Leavenworth County were associated with Fort Leavenworth, established in 1827, and missionaries seeking to convert American Indians to Christianity. These early settlers lived on limited lands set aside by the federal government, while much of the surrounding area remained with the Delaware Indians. This limited settlement occurred before the United States opened Kansas Territory to all settlement in 1854, at which time the Delaware lands continued to shrink as more settlers arrived.<sup>4</sup>

The U.S. government sold the land on which the nominated building sits in 1858 to Rufus Hall. Hall purchased 160 acres of former Delaware land that had been ceded to the U.S. Government at the General Land Office at Fort Leavenworth on October 1, 1858. It is not known how long Hall owned this land, but it does not appear to have been very long. Property records document John and Elizabeth Tangaman (or Tangeman) transferring two acres of this land at the southwest corner of the southwest quarter of Section 21, Township 9S, Range 22E (in High Prairie Township) to the Little Stranger Christian Church on December 3, 1867. The church paid thirty dollars for the land. 6

The roots of the congregation can be traced back to a group of settlers who migrated across the Missouri River to Leavenworth County from Farley, Missouri in 1858. They were members of a Christian church in Farley that had been established in 1832. They arrived in the area during the period of rapid settlement before the Civil War. Congress had approved the Kansas-Nebraska Act, opening the territory to settlement, just four years prior to their arrival. Between 1854 and 1860, approximately 100,000 people crossed the Missouri border into northeast Kansas, but settlement in Kansas was nearly halted by the Civil War (1861-1865). Settlement resumed after the war with aid from the construction of railroads. By 1870, the population of Kansas totaled 364,399.

<sup>&</sup>lt;sup>4</sup> This is evidenced by a large sale of Delaware Trust Lands in 1856, following a treaty between the U.S Government and Delaware Tribe in 1854. See *Lands of the Delaware Indians (Trust Lands) in the Territory of Kansas*, November 17, 1856, Kansas State Historical Society collections. Accessed online 10 September 2014 <a href="http://www.kansasmemory.org/item/209846">http://www.kansasmemory.org/item/209846</a>>.

<sup>&</sup>lt;sup>5</sup> Bureau of Land Management, "Land Patent Search," digital images, *General Land Office Records* (http://www.glorecords.blm.gov/search/: accessed 10 September 2014), Rufus Hall (Leavenworth County, Kansas), Kansas Land Trust no. 1226. The 1859 Territorial Census notes Rufus Hall having settled in Stranger Township on April 26, 1856. Ancestry.com. *Kansas State Census Collection, 1855-1925*[database on-line]. Provo, UT, USA: Ancestry.com Operations Inc., 2009.

<sup>&</sup>lt;sup>6</sup> Deed of Sale from J.H. Tangaman and wife Elizabeth to The Christian Church of Little Stranger (filed December 3, 1867), Leavenworth County, Kansas, Deed Book 15, page 606. Copy on file with nomination.

<sup>&</sup>lt;sup>7</sup> Hazel Walden, "Long Theme: A Country Church," April 24, 1933. Hand-written manuscript. Copy on file with nomination.

<sup>&</sup>lt;sup>8</sup> Ibid.

<sup>&</sup>lt;sup>9</sup> Dale Nimz, "Identifying the Earliest Buildings in Kansas, 1820-1861," *Kansas Preservation* 34, no. 1 (2012): 3. Available online at: http://www.kshs.org/resource/ks\_preservation/2012v34n1.pdf

<sup>&</sup>lt;sup>10</sup> E.R. DeZurko, "Early Kansas Churches," Kansas State College Bulletin 33, no. 5 (1949): 24.

<sup>&</sup>lt;sup>11</sup> University of Virginia Library, "Historical Census Browser," database (http://mapserver.lib.virginia.edu/: accessed 10 September 2014).

United States Department of the Interior NPS Form 10-900

National Park Service / National Register of Historic Places Registration Form OMB No. 1024-0018

#### Little Stranger Church & Cemetery

Name of Property

#### Leavenworth County, Kansas

County and State

The group's first religious meeting was held in Leavenworth County on February 7, 1858 in a log schoolhouse located on Little Stranger Creek. <sup>12</sup> Meetings were held at the schoolhouse for almost ten years. During this period in Kansas, religious services were often held in any convenient shelter including schools, houses, and stores. <sup>13</sup> The congregation constructed its new building in early 1868. The cottonwood lumber used for the construction of the church was cut from neighboring farms and prepared in a local sawmill; no professional carpenters were hired. Church members donated money for furniture and finishing lumber and came together to construct the building using their own tools. <sup>14</sup>

The first service was held on May 12, 1868 with 85 people in attendance. Newspapers from the late 19<sup>th</sup> century document some of the activities at the Little Stranger Church, and frequent announcements in the newspapers regarding various guest preachers suggest the church may have relied on the assistance of area churches for Sunday sermons. Examples include guest sermons by Charles D. Poole in 1888; Sumner T. Martin, pastor of the Christian church in Leavenworth, in 1889; Reverend William Ireland of Topeka in 1894; Reverend I. A. Wilson in 1899; and Reverend Frank Posten of DeSoto in 1911. Other newspaper announcements suggest there was an active Ladies' Aid Society within the church in the 1910s, a period during which there was an especially active congregation with Sunday morning Bible school, Sunday morning and evening church services, and men's and women's classes on some Sunday evenings. And, a letter from J. F. Powers published in the Saint Louis Christian Evangelist on November 11, 1909 shows that the church was quite active during this same period. He wrote: "I closed a meeting at Little Stranger Church yesterday. Thirty-two were added—30 by confession and baptism. Some of them were more than fifty years of age."<sup>22</sup>

The associated cemetery includes more than 100 known graves, with the earliest death dates from the late 1850s and early 1860s, suggesting the cemetery may have pre-dated the construction of the church.<sup>23</sup> A series of obituaries published in Leavenworth and Lawrence area papers document the use of the cemetery well into the 20<sup>th</sup> century.<sup>24</sup> A survey of visible and legible gravestones in the cemetery reveals the cemetery's most active years to have been 1870 to 1910, with the last burials in the 1960s.

Despite the apparent success of the church in the 1910s, the church closed in 1919 during the flu epidemic, never to reconvene again. A survey of the gravestones reveals only two deaths during the influenza epidemic, though it is not known if influenza was their cause of death.

The building remained closed until 1929 when a 4-H club that was looking for a place to hold its meetings requested to use it. The community came together to clean up and renovate the church. Local families donated money, furniture, and the stove that still exists inside the church today. In 1931, a Sunday School resumed classes in the building, averaging 25 attendants. Reverend William Hart, the pastor at the Leavenworth Christian Church, held a series of meetings at the Little Stranger Church from 1938 to 1940. By 1952, the building was being used by the following community organizations: Farm Bureau Canning Club, 4-H Club, Community Canning Club, Kansas

Little Stranger Christian Church record book, 1852 - ?. Hand-written manuscript. Copy on file with nomination. Photographs available at: https://www.dropbox.com/s/7vjhoi8853z5l0v/little-stranger-church-records.pdf 

13 "Kansas Preservation Plan: Study Unit On the Period of Exploration and Settlement (1820s-1880s)", (Topeka: Kansas State Historical Society, 1987): 60. Available online at: https://www.kshs.org/preserve/pdfs/studyunit1 1820 1880s.pdf

<sup>&</sup>lt;sup>14</sup> Walden.

<sup>&</sup>lt;sup>15</sup> Little Stranger Christian Church record book. Copy on file with nomination.

Leavenworth Times, 4 July 1888, page 4.

<sup>&</sup>lt;sup>17</sup> Leavenworth Times, 6 July 1889, page 4.

<sup>&</sup>lt;sup>18</sup> Leavenworth Times, 27 June 1894, page 5. Ireland worked as a temporary pastor at the church for one year, according to the October 4, 1894 edition of the Saint Louis Christian Evangelist (page 9). Accessed 10 September 2014 <a href="http://newspaperarchive.com/us/missouri/st-louis/">http://newspaperarchive.com/us/missouri/st-louis/</a>

<sup>&</sup>lt;sup>19</sup> Leavenworth Times, 5 May 1899, page 5.

Leavenworth Times, 17 March 1911, page 6.

<sup>&</sup>lt;sup>21</sup> Leavenworth Times, 28 March 1914, page 3.

<sup>&</sup>lt;sup>22</sup> Saint Louis Christian Evangelist, 11 November 1909, page 22. Accessed 4 July 2014:

<sup>&</sup>lt;a href="http://newspaperarchive.com/us/missouri/st-louis/">http://newspaperarchive.com/us/missouri/st-louis/></a>

<sup>&</sup>lt;sup>23</sup> It is possible, however, that these early interments could have been made later.

<sup>&</sup>lt;sup>24</sup> For example: *Leavenworth Times*, 14 January 1909, page 4; *Leavenworth Times*, 21 September 1916, page 4; *Lawrence Journal World*, March 26, 1917, page 3.

Name of Property

#### Leavenworth County, Kansas

County and State

Grange Chapter, Royal Neighbors, Monthly Family Night, Boling Masons, and Election precinct.<sup>25</sup> It was also used for family gatherings, wedding receptions, bridal showers, and baby showers. Several Leavenworth Times articles document frequent Canning Club and 4-H meetings at the building in the 1960s and 1970s. A former Leavenworth County resident recalls there was a 4-H community cleanup at the church grounds in 1980 or 1981.

#### Early and Influential Church Members

Several early members of Little Stranger Church were well-respected citizens in the area, and some were featured in William G. Cutler's History of the State of Kansas for their contribution to the growth and development of Leavenworth County and the state of Kansas. 26 Many of these names also are noted on the 1878 Atlas Map of Leavenworth County. 27 (Figure 3) Noted below are a few of these significant figures: 28

#### William S. Yohe (1819 - 1901)

William S. Yohe, a native of Pennsylvania and a farmer, was a captain in the United States Army who was honorably discharged at Fort Leavenworth in 1845.<sup>29</sup> He was the leader and first minister of the First Christian Church congregation in Leavenworth and was an organizer of the Little Stranger Church through his ministry.<sup>30</sup> He was an elder of Little Stranger Church and present at the first meeting in the new building on May 12, 1868.<sup>31</sup> He served as a minister to the congregation until 1897.<sup>32</sup> Cutler notes that Yohe as active in developing resources of the county and holding several local offices.

#### Joseph P. Bauserman (1840 – ?)

Joseph P. Bauserman served in the Kansas House of Representatives in 1865 and in the State Senate in 1874. Other offices he held include Superintendent of Public Instruction, President of the Board of the Commissioners of the Topeka Insane Asylum, and member of the Board of Trustees of the State Charitable Institution. He later became a senior member of a respected Leavenworth drug store, according to Cutler. He also owned and managed a farm in High Prairie Township. He is listed as an elder in the church record book under the heading Stranger Church Reorganized May 12<sup>th</sup> 1868 at New Church Building.<sup>33</sup> He married the daughter of Ellen and C.C. Ehart, a Leavenworth County farmer. The Eharts are buried in Little Stranger Cemetery.

#### John K. Faulkner (1829 - 1900)

John K. Faulkner, a native of Virginia, settled in High Prairie Township in 1862, having previously lived in Farley, Missouri, Cutler notes that he had engaged in freighting, cattle driving, and farming. He was a member of the local school board for 20 years and served three terms in the Kansas House of Representatives. His daughter-in-law, Mrs. W. K. Faulkner, penned a letter to John Zimmerman on December 1, 1952 noting that Little Stranger Church was an important part of the Faulkner family over multiple generations: "The church has been part of my entire (eighty years) life and my husband's, the late W. K. Faulkner [John K. Faulkner's son]... He lived all his life in Little Stranger neighborhood and the church was his first interest—spiritually, officially, financially."<sup>34</sup> William K. Faulkner served as Superintendent of the Sunday School at Little Stranger Church for 25 years.<sup>35</sup>

- <sup>25</sup> Letter from Mrs. W.K. Faulkner to John Zimmerman, dated December 1, 1952. Copy on file with nomination.
- <sup>26</sup> William G. Cutler, *History of the State of Kansas, vol. 1*(Chicago: A.T. Andreas, 1883), 456-458. Available online at: www.kancoll.org/books/cutler/leavenworth/leavenworth-co-p31.html
  - Atlas Map of Leavenworth County Kansas, 21.
- <sup>28</sup> All information about the listed individuals is from Cutler's *History of the State of Kansas* unless cited otherwise.
- <sup>29</sup> Jesse A. Hall and LeRoy T. Hand, *History of Leavenworth County Kan*sas (Topeka, KS: Historical Publishing Co., 1921), 224. Available online at: http://goo.gl/SwZAcY; 1870 United States Census for William S. Yohe, Leavenworth County, Kansas. <sup>30</sup> Ibid.

  - <sup>31</sup> Little Stranger Christian Church record book. Copy on file with nomination.
- 32 "Church History (1855-2006)," First Christian Church of Leavenworth County, accessed August 2, 2014, http://my.spinsite.com/CHURCHHISTORY/index/Welcome.
  - 33 Little Stranger Christian Church record book. Copy on file with nomination.
  - <sup>34</sup> Mrs. W.K. Faulkner to John Zimmerman, December 1, 1952. Copy on file with nomination.
- <sup>35</sup> "William Kennedy Faulkner," *Find a Grave*, accessed August 1, 2014, http://www.findagrave.com/cgibin/fg.cgi?page=gr&GRid=27485078.

Name of Property

#### Leavenworth County, Kansas

County and State

#### John C. Gist (1826 - ?)

John C. Gist, a native of Maryland, staked out and occupied the first land on the present-day site of Leavenworth County after the Kansas-Nebraska Act was passed. <sup>36</sup> Noted by Cutler as one of the oldest and respected citizens of Leavenworth County, he served on the Board of County Commissioners starting in January 1868. <sup>37</sup> His son, Charles Gist, is listed as a Deacon of Little Stranger Christian Church on February 8, 1908. <sup>38</sup>

#### John Hobbs (1836 - 1916)

John Hobbs, a native of Kentucky, served on the 41<sup>st</sup> Ohio Infantry in the Civil War. He died on September 27, 1916 and is buried in Little Stranger Cemetery; his grave is marked with an iconic white marble Veterans' headstone. There are several Hobbs listed in the church record book.<sup>39</sup>

#### George W. Seymour (1813 - 1895)

George W. Seymour was a Justice of the Peace for several years, and a Postmaster at Boling. Noted by Cutler as a "strong Union man and a war Democrat," he was ordered out of Texas on account of his Union-leaning principles. At the time of Cutler's publication in 1883, he was one of the oldest and most respected citizens of High Prairie Township. He was present at the first church meeting in the new building on May 12, 1868.<sup>40</sup> He is buried in Little Stranger Cemetery alongside his wife, Susan Seymour.

#### Architecture

The Little Stranger Church stands as a reminder of mid-19<sup>th</sup> century building techniques. It has a simple, rectangular form and a front-gabled roof that presents a straight-forward image of utilitarian design. Historic accounts make no mention of an architect or the names of builders associated with the Little Stranger Church. An account suggests cottonwood lumber was harvested from neighboring farms was used in the construction of the church. It was typical during this early period of development in Kansas for congregations to construct their own buildings with local labor and materials. Often, volunteers donated their services and only a stone mason or carpenter and their assistants received pay.

Because of its early construction, utilitarian nature, and use of local building materials, this building is classified as Vernacular, though it does have a very few classical elements (namely the building's corner boards). Architectural historian E. R. Dezurko notes that, "churches of the eighteen sixties in Kansas were frequently a curious mixture of classic and Gothic details." As the craftsmanship suggests, wood frame buildings constructed in this fashion were highly valued in Kansas during early settlement. 44

<sup>&</sup>lt;sup>36</sup> Hall and Hand, 159.

<sup>&</sup>lt;sup>37</sup> Ibid., 188.

<sup>&</sup>lt;sup>38</sup> Little Stranger Christian Church record book. Copy on file with nomination.

<sup>&</sup>lt;sup>39</sup> Ibid

<sup>&</sup>lt;sup>40</sup> Little Stranger Christian Church record book. Copy on file with nomination.

<sup>&</sup>lt;sup>41</sup> Walden

<sup>&</sup>lt;sup>42</sup> "Kansas Preservation Plan: Study Unit on the Period of Exploration and Settlement (1820s-1880s)", 60.

<sup>&</sup>lt;sup>43</sup> E. R. Dezurko, *Early Kansas Churches*, (Manhattan, KS: Kansas State College, 1949), 21.

<sup>&</sup>lt;sup>44</sup> Nimz, 4.

United States Department of the Interior NPS Form 10-900	National Park Service / National Register of Historic Places Registration Forr OMB No. 1024-0018
Little Stranger Church & Cemetery	Leavenworth County, Kansas
Name of Property	County and State
9. Major Bibliographical References	
Bibliography (Cite the books, articles, and other sources use	d in preparing this form.)
Ancestry.com. 1870 U.S. Census.	
Atlas Map of Leavenworth County. Missouri Publishir http://www.kansasmemory.org/item/223967	ng Co., 1878. Source:
Bureau of Land Management. "Land Patent Search." http://www.glorecords.blm.gov/search/ : [2014]	Database and images. General Land Office Records.
Cutler, William G. History of the State of Kansas. Chi	icago: A.T. Andreas, 1883.
Deed of Sale from J.H. Tangaman and wife Elizabeth 1867). Leavenworth County, Kansas, Deed Bo	n to The Christian Church of Little Stranger (filed December 3, ok 15, page 606. Copy on file with nomination.
DeZurko, E. R. "Early Kansas Churches." Kansas Sta	ate College Bulletin 33, no. 5 (1949).
Faulkner, Mrs. W.K. Letter to John Zimmerman. Dec	ember 1, 1952. Copy on file with nomination.
Hall, Jesse A., and LeRoy T. Hand. <i>History of Leaver</i> 1921.	nworth County Kansas. Topeka, KS: Historical Publishing Co.,
"Kansas Preservation Plan: Study Unit On the Period Kansas State Historical Society, 1987. Availabl https://www.kshs.org/preserve/pdfs/studyunit1_	
	<i>Territory of Kansas</i> , November 17, 1856, Kansas State Historical mber 2014 <a href="http://www.kansasmemory.org/item/209846">http://www.kansasmemory.org/item/209846</a> .
Lawrence Journal World, 26 March 1917.	
Leavenworth Times, 4 July 1888; 6 July 1889; 27 Jur March 1914; and 21 September 1916.	ne 1894; 5 May 1899; 14 January 1909; 17 March 1911; 28
	?. Hand-written manuscript. Copy on file with nominationcom/s/7vjhoi8853z5l0v/little-stranger-church-records.pdf
Nimz, Dale. "Identifying the Earliest Buildings in Kans Available online at: http://www.kshs.org/resource	sas, 1820-1861." In <i>Kansas Preservation</i> 34, no. 1 (2012): 1-7. ce/ks_preservation/2012v34n1.pdf

Saint Louis Christian Evangelist, 4 October 1894; 11 November 1909.

University of Virginia Library. "Historical Census Browser." Database (http://mapserver.lib.virginia.edu/: accessed 10 September 2014).

Walden, Hazel. "Long Theme: A Country Church." Unpublished manuscript, April 24, 1933. Copy on file with nomination.

Previous documentation on file (NPS):	Primary location of additional data:
preliminary determination of individual listing (36 CFR 67 has been requested) previously listed in the National Register previously determined eligible by the National Register designated a National Historic Landmark recorded by Historic American Buildings Survey # recorded by Historic American Engineering Record # recorded by Historic American Landscape Survey #	x State Historic Preservation Office Other State agency Federal agency Local government University Other Name of repository: State Historical Society
Historic Resources Survey Number (if assigned): N/A	
. , , , , , , , , , , , , , , , , , , ,	

Little Stranger Church	& Cemetery			Leavenworth C	ounty, Kansas
Name of Property		<u></u>		County and State	
Acreage of Property	1.3 acres				
Provide latitude/long (Place additional coord			ordinates.		
Latitude/Longitude C Datum if other than W (enter coordinates to 6	GS84:				
1 <u>39.245056</u> Latitude:	-94.973733 Longitude:	3	Latitude:	Longitude:	
2		4			
Latitude:	Longitude:		Latitude:	Longitude:	
Boundary Justification The nominated land an	nd resources include t				anger Church & Cemetery.
name/title <u>Tara Sloar</u> organization	n			date	
street & number 344	15 <sup>th</sup> Avenue Unit B			telephone	
city or town Seattle				state WA	zip code 98122
e-mail					
Property Owner: (con	nplete this item at the requ	uest of the S	SHPO or FPO)		
name Christian (	Church of Little Strang	er			
street & number N/A				telephone	
city or town				state	zip code

**Paperwork Reduction Act Statement:** This information is being collected for applications to the National Register of Historic Places to nominate properties for listing or determine eligibility for listing, to list properties, and to amend existing listings. Response to this request is required to obtain a benefit in accordance with the National Historic Preservation Act, as amended (16 U.S.C.460 et seq.).

**Estimated Burden Statement**: Public reporting burden for this form is estimated to average 100 hours per response including time for reviewing instructions, gathering and maintaining data, and completing and reviewing the form. Direct comments regarding this burden estimate or any aspect of this form to the Office of Planning and Performance Management. U.S. Dept. of the Interior, 1849 C. Street, NW, Washington, DC.

<b>United States</b>	Department of the	e Interior
NPS Form 10	-900	

Little Stranger Church & Cemetery

Name of Property

Leavenworth Co	ountv. Kansas
----------------	---------------

County and State

#### **Additional Documentation**

Submit the following items with the completed form:

#### **Photographs**

Submit clear and descriptive photographs. The size of each digital image must be 1600x1200 pixels (minimum), at 300 ppi (pixels per inch) or larger. Key all photographs to a sketch map or aerial map. Each photograph must be numbered and that number must correspond to the photograph number on the photo log. For simplicity, the name of the photographer, photo date, etc. may be listed once on the photograph log and doesn't need to be labeled on every photograph.

#### **Photograph Log**

Name of Pr	operty:	Little Stranger Church & Cemetery			
City or Vicinity: Leavenworth vicinity					
County: Leavenworth		orth	State:	Kansas	
Photograph	ner:	Amanda Loughlin			
Date					
Photograph	ned:	20 August 2013			
1 of 11	(··, ··, ··, ··, ··				
2 of 11	Southwest corner of church, camera facing NE				
3 of 11	West (side) façade, camera facing ENE				
4 of 11	Cemetery in foreground, west side of church in background, camera facing SE				
5 of 11	Cemetery in foreground, church and outhouse in background, camera facing SW				
6 of 11	East and south facades of church, with cemetery in background, camera facing NW				
7 of 11	Double-door entrance on south façade, camera facing N				
8 of 11	Interior,	rior, double-door entrance, camera facing SSE			
9 of 11	Interior,	view toward door, camera facing	g S Č		
10 of 11		view toward raised stage area a	_	end, camera facing N	
11 of 11		Interior, view of west wall with raised stage at right, camera facing W			

Name of Property

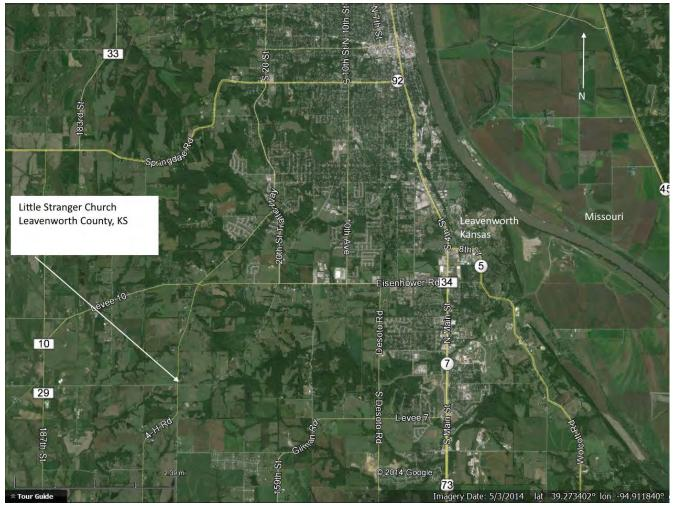
#### **Figures**

Include GIS maps, figures, scanned images below.

Figure 1: Contextual Aerial Image, Google Earth, 2014.

### Leavenworth County, Kansas

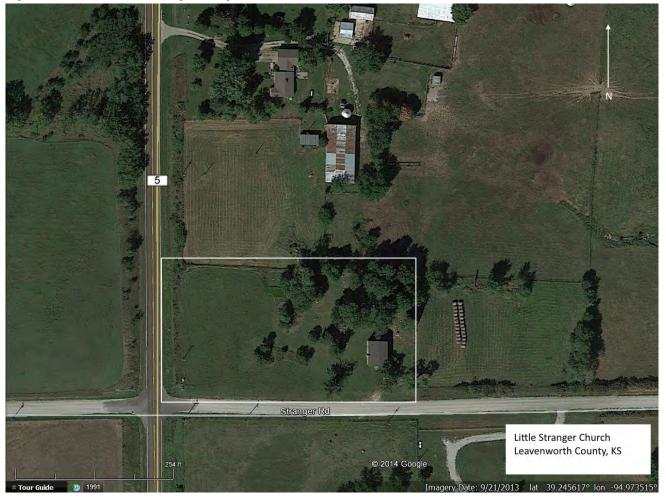
County and State



Name of Property

Figure 2: Close-In Aerial Image, Google Earth, 2014.

## Leavenworth County, Kansas County and State



Name of Property

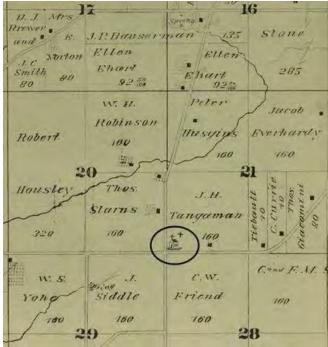
Leavenworth County, Kansas

County and State

Figure 3: Atlas Map of Leavenworth County. Missouri Publishing Co., 1878. Source:

http://www.kansasmemory.org/item/223967



























## UNITED STATES DEPARTMENT OF THE INTERIOR NATIONAL PARK SERVICE

### NATIONAL REGISTER OF HISTORIC PLACES EVALUATION/RETURN SHEET

REQUESTED ACTION: NOMINATION	
PROPERTY Little Stranger Church NAME:	n and Cemetery
MULTIPLE NAME:	
STATE & COUNTY: KANSAS, Leavenwo	orth
DATE RECEIVED: 11/21/14 DATE OF 16TH DAY: DATE OF WEEKLY LIST:	DATE OF PENDING LIST: DATE OF 45TH DAY: 1/07/15
REFERENCE NUMBER: 14001120	
REASONS FOR REVIEW:	
	DSCAPE: N LESS THAN 50 YEARS: N TOD: N PROGRAM UNAPPROVED: N DRAFT: N NATIONAL: N
COMMENT WAIVER: N ACCEPT RETURN REJE	CT 1.7.15 DATE
ABSTRACT/SUMMARY COMMENTS:	
	Total Comments
alcold	1, 0=
RECOM./CRITERIA	
REVIEWER	DISCIPLINE
TELEPHONE	DATE
DOCUMENTATION see attached commer	its Y/N see attached SLR Y/N
If a nomination is returned to the	
nomination is no longer under cor	



phone: 785-272-8681 fax: 785-272-8682 cultural\_resources@kshs.org

Kansas Historical Society

Sam Brownback, Governor Jennie Chinn, Executive Director

November 17, 2014

Carol Shull
National Register of Historic Places
National Park Service
1201 Eye Street, N. W.
8<sup>th</sup> Floor (MS 2280)
Washington, DC 20005



Re: National Register documents - 6 new nominations & 2 de-listing requests

Dear Ms. Shull:

Please find enclosed the following National Register documents:

- Hotel Roberts Pratt County, Kansas (new nomination)
  - Enclosed: Signed copy of the document and 2 disks with a PDF of the nomination, mapping files, and photographs
  - o The enclosed disk #1 contains the true and correct copy of the document.
- Wirkler-Krehbiel House Harvey County, Kansas (new nomination)
  - Enclosed: Signed copy of the document and 2 disks with a PDF of the nomination, mapping files, and photographs
  - o The enclosed disk #1 contains the true and correct copy of the document.
- Smith, Ray L., House Butler County, Kansas (new nomination)
  - Enclosed: Signed copy of the document and 2 disks with a PDF of the nomination, mapping files, and photographs
  - o The enclosed disk #1 contains the true and correct copy of the document.
- Dalton Gang Hideout & Museum Meade County, Kansas (new nomination)
  - Enclosed: Signed copy of the document and 2 disks with a PDF of the nomination, mapping files, and photographs
  - o The enclosed disk #1 contains the true and correct copy of the document.
- Lloyd, Ira E., Stock Farm Ellsworth County, Kansas (new nomination)
  - Enclosed: Signed copy of the document and 2 disks with a PDF of the nomination, mapping files, and photographs
  - o The enclosed disk #1 contains the true and correct copy of the document.

## · Little Stranger Church & Cemetery - Leavenworth County, Kansas (new nomination)

- Enclosed: Signed copy of the document and 2 disks with a PDF of the nomination, mapping files, and photographs
- o The enclosed disk #1 contains the true and correct copy of the document.

## Rush County Line Bridge – Rush County, Kansas (request to de-list)

- o Enclosed: Signed copy of the document and 1 disk with a PDF of the document
- o The enclosed disk contains the true and correct copy of the document.

## First Presbyterian Church of Abilene – Dickinson County, Kansas (request to de-list)

- Enclosed: Signed copy of the document and 2 disks with a PDF of the nomination, mapping files, and photographs
- o The enclosed disk #1 contains the true and correct copy of the document.

Please do not hesitate to contact me if you have any questions. I may be reached at 785-272-8681 ext. 216 or smartin@kshs.org.

Sincerely yours,

Sarah J. Martin

National Register Coordinator

Enclosures