Form No. 10-300 (Rev. 10-74)

UNITED STATES DEPARTMENT OF THE INTERIOR NATIONAL PARK SERVICE

NATIONAL REGISTER OF HISTORIC PLACES

Baton Rouge

PHO 677 981

FOR NPS USE ONLY

RECEIVED

MAR 1 3 1979

Louisiana 70804

DATE ENTERED

11.1 2 5 1979

INVENTORI		CKIVI	ENIENED	
SEE	NSTRUCTIONS IN HOW T TYPE ALL ENTRIES (
1 NAME				
HISTORIC Tex	as Avenue Buildings8	300 Block. Shreveno	rt -2.	
AND/OR COMMON				
	same			
2 LOCATION	J			
STREET & NUMBER				
	Texas Avenue		NOT FOR PUBLICATION	
CITY, TOWN			CONGRESSIONAL DISTRI	СТ
Shrevep	ort	VICINITY OF 4th - B	uddy Lea c h	
STATE		CODE	COUNTY	CODE 017
Louisia		022	<u>Caddo</u>	OI/
3 CLASSIFIC	ATION			
CATEGORY	OWNERSHIP	STATUS	PRESI	ENT USE
<u>X</u> DISTRICT	PUBLIC	XOCCUPIED	AGRICULTURE	MUSEUM
BUILDING(S)	X PRIVATE	UNOCCUPIED	X_COMMERCIAL	PARK
STRUCTURE	BOTH	WORK IN PROGRESS	EDUCATIONAL	PRIVATE RESIDEN
SITE	PUBLIC ACQUISITION	ACCESSIBLE	ENTERTAINMENT	RELIGIOUS
OBJECT	IN PROCESS	YES: RESTRICTED	GOVERNMENT	SCIENTIFIC
	BEING CONSIDERED	XYES: UNRESTRICTED	INDUSTRIAL	_TRANSPORTATION
		NO	MILITARY	OTHER:
OWNER OF	F DD ODEDTV			
4 OWNER O	F PROPERTY			
NAME				
	ached continuation she	et - "Owners of Pro	operty"	
STREET & NUMBER				
OUTLY TOWAR		·	CTATE	
CITY, TOWN		VICINITY OF	STATE	
FIT OCATION	LORIEGAL DECCR			
5 LOCATION	I OF LEGAL DESCR	APHON		
COURTHOUSE.				
REGISTRY OF DEEDS,	ETC. Caddo Parish Cour	thouse		
STREET & NUMBER			Andrews - 1 - 1 - 1 - 1 - 1 - 1 - 1 - 1 - 1 -	5. ^{5.1}
	500 Texas Street			A CONTRACTOR
CITY, TOWN	a 1		STATE	
	Shreveport		Louisiana	
6 REPRESEN	ITATION IN EXIST	ING SURVEYS		
TITLE				
	siana Historic Sites S	11 ** T7AT7		
DATE	stand mistoric biles 5	ur ve		
1979		FEDERAL X	STATECOUNTYLOCAL	
DEPOSITORY FOR				
SURVEY RECORDS	State Historic Pres	ervation Office		
CITY TOWN			STATE	



CONDITION

CHECK ONE

CHECK ONE

__EXCELLENT

X_GOOD

__DETERIORATED

__UNEXPOSED

__RUINS

__UNALTERED

X ORIGINAL SITE

__FAIR

XALTERED

__MOVED DATE____

DESCRIBE THE PRESENT AND ORIGINAL (IF KNOWN) PHYSICAL APPEARANCE

The row of two-story buildings on the west side of the 800 Block of Texas Avenue are examples of urban residential and light commercial architecture characteristic of the early 1900's. The overall growth of the block was influenced by urban planning philosophies of earlier periods, that being the narrow and deep urban lot. Exterior and party walls are of loadbearing masonry and/or stone with wood construction for floors and roof. Many of the buildings originally functioned as a "ma/pa" operation, that being a first floor retail use with the store owners' residence on the second floor.

The general architectural character of the approximately 520 feet of contiguous building facades exhibit a variety of pilasters, engaged columns, semi-circular arched openings and recesses, modillioned cornices, column capitals and bases, architraves, and multiple other applications of classical details. The repetition of various building materials and details and the rhythm established by the second floor fenestration make the entire row of buildings perform in concert as an example of early 20th century urban architecture.

*See attached "West Elevation of the 800 Block of Texas Avenue."

Building A (c. 1908-1909) 824 Texas Avenue

This building exhibits an astylar quality. As is typical with buildings of this era, the first floor windows were much larger than the second story windows. The front elevation is topped by a brick cornice which displays four rectangular embellishments. The first floor has been altered in recent years.

Building B (c. 1908-1909) 828-830 Texas Avenue

Building B is also of an astylar nature. Additions have been made to the first floor in recent years.

Building C (c. 1969) 832-834 Texas Avenue

Building C is similar in its fenestration to both A and B. The parapet is raked at various degrees from the center and capped with concrete.

Building D (c. 1909) 836-842 Texas Avenue

The building is similar to both A and B. There has been some alteration to the cornice and also additions to the first floor. A strip across the upper portion, front elevation, has been filled, obliterating a name and date.

Building E (c. 1907) 844 Texas Avenue

Building E is characterized by a classical Palladian fenestration pattern at the second floor level. The windows are framed by pilasters with a simple base and capital supporting a plain frieze. Atop a parapet wall is a cornice composed of a stone corona and symatium. There have been additions to the first floor.

8 SIGNIFICANCE

PERIOD AREAS OF SIGNIFICANCE -- CHECK AND JUSTIFY BELOW

PREHISTORIC	ARCHEOLOGY-PREHISTORIC	COMMUNITY PLANNING	LANDSCAPE ARCHITECTURE	RELIGION
1400-1499	ARCHEOLOGY-HISTORIC	CONSERVATION	LAW	SCIENCE
1500-1599	AGRICULTURE	ECONOMICS	LITERATURE	SCULPTURE
1600-1699	XARCHITECTURE	EDUCATION	MILITARY	SOCIAL/HUMANITARIAN
1700-1799	ART	ENGINEERING	MUSIC	THEATER
X_1800-1899	COMMERCE	EXPLORATION/SETTLEMENT	PHILOSOPHY	_TRANSPORTATION
X_1900-	COMMUNICATIONS	INDUSTRY	POLITICS/GOVERNMENT	OTHER (SPECIFY)
		INVENTION		

SPECIFIC DATES

BUILDER/ARCHITECT

STATEMENT OF SIGNIFICANCE

The Texas Ave. Historic District is a visually distinct and discreet grouping of early twentieth century brick commercial buildings. In many ways these buildings are typical of their period, being brick, two stories high, with shop fronts on the ground floor, and the major styling confined to the second story. In two respects, however, the Texas Ave. buildings represent a superior grouping of such buildings. This is a subtle superiority which is not strikingly apparent to the casual observer, but which emerges upon close examination of the district, and comparison with similar areas around the state.

- 1. Six of the ten buildings are first rate examples of Renaissance revival architecture. While average examples usually feature corbeled brick work, shallow pilaster strips, square head windows, and scant ornamentation, these six buildings are intensively and vigorously articulated with Renaissance features. The second story facades have a pronounced rhythm of pavilions and modules featuring tri-partite arches, Palladian window motifs, parapets, cornices on consoles, oculi, pediments, heavy brick quoins, heavy vousoirs, and heavily molded pilasters. Indeed, several of these facades approach the dignity of piano nobiles. This high style pretention which imbues more than half the Texas Avenue buildings, gives the whole district a particular character which distinguishes it from other comparable groupings of commercial vernacular buildings both in Shreveport and in the state of Louisiana as a whole.
- 2. With an overall length of more than 250 feet, over two city blocks, the Texas Avenue district has impressive continuity of street frontage. Indeed, it is one of the longest continuous groupings of early twentieth century commercial buildings in the state. The Texas Avenue district conveys therefore, the feeling of a period commercial street much better than in most comparable areas where some buildings have been lost, and there is infill or a "missing tooth" effect.

The Shreve Town Company was formed on May 27, 1836. Shreve Town was given incorporated status by the legislature of Louisiana on March 20, 1839. "Traders had long facied the bluff" above the Red River where the town was established. "A high ridge with the land falling off perceptibly on both sides began at this point and meandered off toward Texas. Americans in their covered wagons moving westward invariably traveled the ridge to keep out of the mud, and long before Shreveport was founded it was being called the Texas Trail. Today this same trail is still the high road to Texas from

9 MAJOR BIBLIOGRAPHICAL REFERENCES

See attached page.

IGEOGRA	PHICAL DATA				
	OMINATED PROPERTY	prox. 4 ac	res		
A 1 5 4 ZONE EA		830 96 888 HING	B ZONE	EASTING N	ORTHING
	grouping wholl	ly separate	from the sur	ings itself - a rounding building eriod of constru	igs both
	* A SX		3.551		and the t
LIST AL	L STATES AND COUNTI	ES FOR PROPE	RTIES OVERLAPPI	NG STATE OR COUNT	BOUNDARIES
STATE		CODE	COUNTY		CODE
STATE		CODE	COUNTY		CODE
	Preservations of	f Shrevepor	t	February 197	
STREET & NUMBER	s, P. O. Box 2207	7		TELEPHON	E
CITY OR TOWN Shreveno				STATE Louisiana	
Shrevepo	rt ISTORIC PRES	SERVATIO		Louisiana R CERTIFICA	
Shrevepo	rt ISTORIC PRES	SERVATIONIS		Louisiana	3 :
Shrevepo STATE H NA As the designated hereby nominate to	rt ISTORIC PRES THE EVALUATED S	SERVATION STON Officer for the n in the National	OF THIS PROPERTY ATE e National Historic I	Louisiana R CERTIFICA Y WITHIN THE STATE I LOCAL Preservation Act of 196	S: X 3 (Public Law 89-665),
Shrevepo STATE H NA As the designated hereby nominate to criteria and procedus STATE HISTORICE	THE EVALUATED S TIONAL State Historic Preservation of this property for inclusion	SERVATION STOOM Officer for the n in the National Park Services	OF THIS PROPERTY ATE e National Historic I	Louisiana R CERTIFICA Y WITHIN THE STATE I LOCAL Preservation Act of 1966 ify that it has been eva	S: K 6 (Public Law 89-665), luated according to the
Shrevepo STATE H NA As the designated dereby nominate to criteria and procedular state historic from the criteria and proce	THE EVALUATED S THE EVALUATED S TIONAL State Historic Preservation this property for inclusion fures set forth by the National State Historic	SERVATION STON Officer for the n in the National Park Serven	OF THIS PROPERTY ATE e National Historic last Register and cert	Louisiana R CERTIFICA Y WITHIN THE STATE I LOCAL Preservation Act of 196	S: <u>X</u> 3 (Public Law 89-665),
Shrevepo STATE H NA As the designated dereby nominate to the designated state of the designated dereby nominate to the designated state of the designated designat	THE EVALUATED S THE EVALUATED S TIONAL State Historic Preservation this property for inclusion fures set forth by the National State Historic	SERVATION STON Officer for the n in the National Park Serven NATURE	OF THIS PROPERTY ATE e National Historic last Register and cert cert. be	Louisiana R CERTIFICA Y WITHIN THE STATE I LOCAL Preservation Act of 1960 ify that it has been evaluated DATE	S: K 6 (Public Law 89-665), luated according to the
Shrevepo 2 STATE H NA As the designated hereby nominate to criteria and procedular state historic from the criteria and pro	TTORIC PRES THE EVALUATED S TIONAL State Historic Preservation this property for inclusion dures set forth by the National State Historic	SERVATION STON Officer for the noin the National Park Service NATURE C Preservate STY IS INCLUDE	PETHIS PROPERTY ATE e National Historic in Register and cert cert be ion Officer IN THE NATION	Louisiana R CERTIFICA Y WITHIN THE STATE I LOCAL Preservation Act of 1960 ify that it has been evaluated DATE	S: (Public Law 89-665), loaded according to the 3/5/79

NATIONAL REGISTER OF HISTORIC PLACES INVENTORY -- NOMINATION FORM



CONTINUATION SHEET

ITEM NUMBER

PAGE

2

PROPERTY OWNERS

- 1. Ralph O. Kiper
 Petroleum Tower
 Shreveport, LA 71101
- John H. Stalnaker
 925 Camilla Drive
 Shreveport, LA 71104
- 3. Bobby Cochran
 P. O. Box 6027
 Shreveport, LA 71106
- Cecil T. Baker
 6254 Trailwood Terrace
 Shreveport, IA 71109
- 5. C. W. Lane Co., Inc. Lane Building Shreveport, LA 71101
- 6. Mithra Grotto c/o 7101 Southern Ave. Shreveport, LA
- 7. James Jacob Katz, et al 3782 Greenway Place Shreveport, LA 71105
- 8. Jimmy Alexander et al P. O. Box 21 Rhinehart, LA 71363

NATIONAL REGISTER OF HISTORIC PLACES INVENTORY -- NOMINATION FORM



CONTINUATION SHEET

ITEM NUMBER

PAGE

2

Discription (cont'd)

Building F (c. 1911) 846-848 Texas Avenue

Building F displays stone pilasters at the second floor level. Each pilaster has a simple base and capital is an architrave, frieze, and cornice supported by modillions rising from the frieze. Pilasters are visible in the parapet wall above the cornice. There are arched windows between each pilaster.

Building G (c. 1910) 850-854 Texas Avenue

Building G has stone pilasters, which establish three bays and rise from the sidewalk to the architrave atop the second story windows. There are three second story windows in each bay. The center window in each bay is emphasized by engaged columns which rise from the sill on either side of the center window to the cornice. The cornice forms part of the three broken pediments which are supported by the engaged columns. There have been additions to the first floor.

Building H (1916-1917 Architect: Edward F. Neild) 856-858 Texas Avenue

Cantoned stone columns rise from the street level to the first floor ceiling line. Here there is a spandrel panel composed of an architrave, frieze with square embellishments at regular intervals, and a cornice at the sill line of the second floor windows. Three bays are established by four pilasters rising from the cornice. The center bay is wider than the two outside bays and contains three rectangular windows in recessed archways. The two outer bays each contain a rectangular window topped by a modillion supporting the cornice. Above the cornice extends the parapet wall. The parapet wall is raked above the center bay.

Building I (c. 1908) 860-862 Texas Avenue

Pilasters divide the front of this building into three equal bays. The pilasters extend above the parapet wall which is crowned by a stone cornice on the two outside bays and a fronton over the center bay. Between each pilaster is a palladial window arrangement. There have been additions to the first floor.

Building J (1916-1917, Architect: Edward F. Neild) 864 Texas Aveune

This building is exactly like building "H" with the exception of the cornice atop the pilasters and spanning the entire elevation. The cornice has been removed. Buildings H and J were built at the same time by Col. Taliaferro Alexander on either side of Building I which Alexander bought in 1917.

* * * * * * * *

NATIONAL REGISTER OF HISTORIC PLACES INVENTORY -- NOMINATION FORM

FOR NPS USE ONLY

RECEIVED MAY 2.3 1979

MAY 2.5 1979

DATE ENTERED

CONTINUATION SHEET


ITEM NUMBER

PAGE

Texas Avenue - 800 Block

Shreveport has many other early 20th century commercial buildings; none are close enough to the Texas Avenue buildings to join the buildings as part of a district. The nearest ones are indicated on the attached map in red. In any case, the buildings are significant as an unbroken row. As such their essential significance is as a distinct entity rather than as a part of anything larger.

NATIONAL REGISTER OF HISTORIC PLACES INVENTORY -- NOMINATION FORM



CONTINUATION SHEET

ITEM NUMBER

PAGE

3

Discription (cont'd).

Dates of the buildings above have been established through some direct information, however, most of the factors relied on were derived through interviews with former residents of the avenue, study of pertinent Shreveport City directories and the existence of several documents transferring interests in existing common brick walls.

As indicated above, most of the street level facades have been altered through the years. As was common elsewhere, most of the buildings were owned by absentee landlords for whom they were a commercial investment. As the number and type of tenant changed the glass wall and door configurations were altered.

NATIONAL REGISTER OF HISTORIC PLACES INVENTORY -- NOMINATION FORM



CONTINUATION SHEET

ITEM NUMBER 8 PAGE

Significance (Cont'd).

the river (Red) up Texas Street to Common, Common Street to Texas Avenue, Texas Avenue to the Mansfield road and the Greenwood road." Common Street is the western-most boundary of the original Shreve Town grid and only where Milam, up from the river, becomes an Avenue does the Texas Trail begin. The 800 block of Texas is historically the first block of the old Texas Trail.


The 800 block of Texas Avenue, then the Texas road, was actually owned by Walker R. Carter just before he finally dedicated it to the City of Shreveport in 1866, long before his W. R. Carter Ten Acre Lot #5 Subdivision came within the city limits. That subdivision plat was not filed into the Conveyance Records of Caddo Parish until 1874, apparently in conjunction with Mr. Carter's bankruptcy proceedings in the U. S. District Court for the Eastern District of Missouri in St. Louis.

Shreveport was a rough river town during its early years, having already been populated by Caddo Indians, traders and adventurers before actual incorporation and the coming of "city fathers." "As a busy port for steamboats plying up and down the Red River and the converging point for wagon trains moving westward over the Texas Trail, Shreveport probably attracted more than its share of adventurers, gamblers and dance hall girls. Three breweries, Schaftner, Mulhaup and Bercher, were located on the Texas Trail, and Texas Avenue was called Mugginsville, for a saloon keeper who operated at Texas and Cotton Streets", near the upper end of the 800 block of Texas Avenue.

The basic character of the area nominated has not varied greatly since the late 19th century. Although the buildings were not built until 1907-1917, the ethnic groups who populated them date from at least the turn of the century.

Through the end of the nineteenth century as "King Cotton" and commerce on the river ran its course, the trail west was well traveled by wagon, horse and mule on their way to the Mexican territory and eventually Texas. As the twentieth century approached, railroads began to replace the steamboat and paddlewheel as the major commercial conveyance and then the discovery of oil transformed Shreveport. In 1906 the Caddo Parish area produced 4560 barrels of oil. By 1910 the figure was 5,090,893 barrels. Shreveport was on its way to becoming a major city as fortunes were amassed in the burgeoning petroleum industry. This wealth helped encourage the building of more permanent commercial buildings, especially along the 800 block of Texas Avenue.

NATIONAL REGISTER OF HISTORIC PLACES INVENTORY -- NOMINATION FORM



CONTINUATION SHEET

ITEM NUMBER

PAGE

3

Significance (Cont'd).

The row of buildings extant, being nominated here, ranges from municipal nos. 824 through 868. Originally, the first block of the Old Texas Trail numbered buildings beginning at 800. However, in the 1940's, Milam Street, going west, was taken through a part of the area, over to the Municipal Auditorium and some of the buildings were demolished at that time. The remaining buildings in the row of commercial structures were all built between 1907 and 1917 and is an excellent example of urban residential architecture of the early 1900's.

The first brick structure on the block was 844 Texas Avenue, known historically as the Nader Building. The Monsour family (Lebenese lineage) had operated a business on Texas Avenue since at least 1903 and George Monsour retired in 1910 and sold his business to Amin Nader (Lebenese) who had worked for him. Shortly thereafter, Amin sold out to his son Issac A. "Tke" Nader who had married George Monsour's daughter, Mamie, prior to 1910. Mr. and Mrs. Nader lived or operated a business in that location (except for a 15 year period when they were next door at 846 Texas Avenue) until 1975 when Mr. Nader retired. The Naders lived on Texas for almost 30 years; three of their sons were born at 846, one at 844.

Mr. Nader was the only ethnic proprietor of a business on the 800 block of Texas Avenue ever to own his own building. In 1929, Col. Taliaferro Alexander, whose family owned portions of over half of the block from 1895 to the present, came collecting the rent as he did monthly. He needed cash and offered 844 to Mr. Nader which he bought at the time of the Great Depression.

This block was populated by a diversity of ethnic groups and businesses. On the northeast end of the block at 824 Texas Avenue, Joseph Graeber, a Jewish tailor, operated the New Orleans Tailoring Co. uninterrupted from 1908 through at least 1930. The next two buildings have been furniture store locations ever since they were built over 60 years ago. 828-830 Texas Avenue, historically Vaughn Furniture since the 1940's, opened first as Caddo Furniture in 1909. 832-834 Texas Avenue has been a series of furniture establishments since 1916 when Southern Furniture opened. Earlier in the 1900's on that location, George and John Monsour had operated dry goods and grocery stores intermittantly. In fact, for the first 35-40 years of the twentieth century, Monsours were all over the 800 block of Texas, residing and operating businesses. Today, there are still two Monsours in Shreveport, downtown: Monsours #1, a lounge on Edwards and Monsour's, a restaurant at 219 Texas Street. Both of these proprietors grew up on Texas Avenue.

NATIONAL REGISTER OF HISTORIC PLACES INVENTORY -- NOMINATION FORM



CONTINUATION SHEET

ITEM NUMBER

PAGE

4

Significance (Cont'd).

G. J. Monsour ran a grocery in the 836-842 Texas Avenue building, followed by Hadad and Abrams, confectionary and A. M. Nasser, confectionary. Through 848 were the Naders, Abramson, Rubin and Veto Viola operating usually dry goods and groceries. A curious addition to this collection of Lebenese and Italian families was Lee Yuen who operated a Chinese restaurant at 844 Texas, the Nader building, from 1912 to 1922 when it became the Dixie Cafe.

In the upper end of the block, businesses operated by Negroes (denominated 'colored' by the city directories) were firmly established. At 850 J. M. Blocker, 'colored', operated a restaurant from 1912 until 1919. At 852, the Avenue Pharmacy (c) operated on the ground floor with a group of 4 or 5 Negro doctors practicing upstairs. At 854, News Enterprise, a 'colored' weekly paper and various other publications operated in the 1910's and Dr. T. M. Johnson, a black dentist, has been practicing his profession on the second floor of that address since 1923.

In 860, before 1920 there was a black shaving parlor, doctors, dentists, barbers and even a Notary Public. In 862, the G. U. O. of O. F. (Odd Fellows) building, from 1909 to 1923, a melting pot was evident with Negro doctors, Fung Kee, Hop Lee and George Asaf along with Odd Fellows Hall upstairs at 862½.

The newest building on the block, 864-868 Texas Avenue, built in 1917, was New York Furniture into the late 1960's operated by Nathan Murov.

FOOTNOTES

- Carruth, Viola. <u>Caddo: 1,000</u> A History of Shreveport, (Shreveport Magazine) Shreveport, 1970. p. 20.
- 2. Ibid., p. 32.

Form No. 10-300a (Hev. 10-74) Do HOT Film

UNITED STATES DEPARTMENT OF THE INTERIOR NATIONAL PARK SERVICE

NATIONAL REGISTER OF HISTORIC PLACES INVENTORY -- NOMINATION FORM

FOR NPS	ICE ONLY		
. 011 141 0 1	AND CHEL		A STATE OF THE REAL PROPERTY.
		10 March 19 19	
BESERVES	Association of the second		
RECEIVED	APR 20	1079	
	APR	1010	
DATE ENT	ERED	40.00	

Addendum to U. S. Post Office and Courthouse, Caddo Parish, Louisiana

CONTINUATION SHEET

ITEM NUMBER 8

PAGE


8. Statement of Significance

The post office lobby, parallel to Texas Street, because of the repeated bay spaces of the exterior with inlaid marble pilasters and handsome dome-vaulted ceilings is a significant architectural feature of the building.

Submitted April, 1978.

Addendum to U. S. Post Office and Courthouse, Shreveport, Caddo Parish, Louisiana which was entered on the National Register September 12, 1974.

NATIONAL REGISTER OF HISTORIC PLACES INVENTORY -- NOMINATION FORM



CONTINUATION SHEET

ITEM NUMBER 9 PAGE 2

BIBLIOGRAPHY

Maps

- 1. Original grid map of Shreve Town, 1839.
- Environs of Shreveport and its <u>Defences</u>, 1864 (Surveyed by C. U. Lenoir; drawn by Lieut. Heidfreich under direction of Major Venables Engr. Corps C. S. A.).
- 3. <u>Bird's Eye View of Shreveport, Louisiana</u>, 1872 (drawn by H. Brosins; according to the map of O. L. Van Greelan).
- 4. <u>DeVoe's Map of Shreveport, Louisiana and Environs</u>, copyright 1896 by Wm. R. DeVoe.

Carruth, Viola, Caddo: 1,000; Shreveport Magazine (Shreveport, Louisiana) 1970.

City Directories of Shreveport, Louisiana, 1900-1925.

Conveyance Records of Caddo Parish, Louisiana; Tax Assessors's Records of Caddo Parish, Louisiana.

Interviews

Baker, Cecil T., proprietor of 832 Texas Avenue for many years; by John Stalnaker (present owner of Nader Building) October, 1978.

Johnson, Dr. T. M., dentist practicing at 854 Texas Avenue, 1923 to present; by John Stalnaker, November, 1978.

Nader, Issac'; resident, proprietor, land-owner in 800 block Texas Avenue, west side, pre-1910 to 1975; by John Stalnaker, from 1975 through 1977.

Nader, Issac, Mrs.; wife of Issac Nader; by John Stalnaker, from 1975 through 1978, particularly October, 1978.

Ritman, Abe; owner of Abe's Seafood whose father ran a tailor shop in 800 block of Texas Avenue, west side in 1920's; by John Stalnaker, October 1978.

