OMB No. 1024-0018 Expires 10-31-87

**United States Department of the Interior National Park Service** 

PG:84-20

For NPS use only

date entered

received JUL 2 3 1986

# National Register of Historic Places Inventory—Nomination Form

See instructions in *How to Complete National Register Forms*Type all entries—complete applicable sections

—complete applic	able seci					
е						
Bellevue						
Bellevue						
ition						
200 Manniı	ng Road	East		N/	$^{\prime}\mathrm{A}$ not for publ	lication
Accokeek		$^{ m N}/{ m A}$ vicinity of	Fifth Congre	ssional I	District	
Maryland	code	024 county	/ Prince Geo	rge's	code	033
sificatio	n					
in process	on s	X_ occupied unoccupied work in progress Accessible yes: restricted	agricu comme educa enterta	Iture ercial tional ainment nment rial	park _X private i religious scientifi	residence s c
er of Pro	pert	<u> </u>				
Mr. and M	rs. Dani	lel Deming (Made	eleine H.)			
P. O. Box	103					
Accokeek		N/A vicinity of		state	Maryland	20607
tion of L	egal	Descript	ion			
stry of deeds, etc.	Prince	George's County	y Courthouse			
	Main St	reet				
	Upper M	farlboro	8-75-50 (3-75-75-75)	state	Maryland	20772
esentati	on in	Existing	Survey	<b>S</b>		
		has this p	roperty been dete	ermined elig	jible? ye	s X no
			federal	X state	county	local
rvey records Man	ryland H	listorical Trust	, 21 State C	ircle		
Anı	napolis			state	Maryland	21401
	Bellevue Bellevue  Bellevue  Ation  200 Mannin  Accokeek  Maryland  Sification  Ownership public X private both  Public Acquisition in process being conside X not applicate  Profess Mr. and Mr. P. 0. Box Accokeek  Accokeek	Bellevue  Bellevue  Ation  200 Manning Road  Accokeek  Maryland code  Sification  Ownership — public — X private — both  Public Acquisition — in process — being considered — X not applicable  er of Property  Mr. and Mrs. Dani  P. 0. Box 103  Accokeek  Accokeek	Bellevue  Bellevue  Tion  200 Manning Road East  Accokeek  M/A vicinity of  Maryland code 024 county  Sification  Ownership — public — X occupied — work in progress — both — work in progress — being considered — Yes: restricted — yes: unrestricted — yes: unrestricte	Bellevue  Bellevue  Accokeek  Accokeek  N/A vicinity of Fifth Congre  Maryland code 024 county Prince Geo  Sification  Ownership  Public X occupied agricu X private unoccupied communication work in progress education in process yes: restricted governing considered X not applicable X no militar  Er of Property  Mr. and Mrs. Daniel Deming (Madeleine H.)  P. 0. Box 103  Accokeek  N/A vicinity of Main Street  Upper Marlboro  Esentation in Existing Surveys  and Historical Trust fic Sites Inventory  Maryland Historical Trust, 21 State Convey records  Maryland Historical Trust, 21 State Convey records  Maryland Historical Trust, 21 State Convey records	Bellevue  Belleve  B	Bellevue  Bellevue  Accokeek  N/A vicinity of Fifth Congressional District  Maryland code 024 county Prince George's code  Sification  Ownership  public X occupied agriculture agriculture agriculture entertainment religious entertainment religious in process educational y private equicational y private entertainment religious in process educational y private entertainment religious in process educational y private entertainment religious entertainment religious industrial industrial transport more entertainment religious entertainment entertainment religious entertainment religious entertainment entertainment religious entertainment entertainment entertainment entertainment entertainment entertainment entertainment e

r. Description		PG:8		
Condition	Check one	Check one		

Condition		Check one	Check one	
$\underline{X}$ excellent	deteriorated	unaltered	$\underline{\mathbf{X}}$ original site	37 / A
geod j	ruins	$\underline{X}$ altered	moved dat	eN/A
fair and	unexposed			

### Describe the present and original (if known) physical appearance

Number of Reso	urces	Number of previously listed National
Contributing	Noncontributing	Register properties included in this
1	l_buildings	nomination: 0
0	<u>0</u> _sites	<del></del>
0	<u> </u>	Original and historic functions and
0	O objects	uses: residential
1	2 Total	

#### **DESCRIPTION SUMMARY:**

Bellevue is a gable-roofed frame side-hall-and-double-parlor-plan plantation house of the second quarter of the nineteenth century. It conists of a two-and-one-half-story main block with two freestanding brick chimneys and pent, partially enclosed by a one-and-one-half-story kitchen wing; interior details are in the Greek Revival style. The house stands in a rural area east of Accokeek in southern Prince George's County, Maryland. Directly south of the house is a small 1930s outbuilding with horizontal board siding with an extended wooden-shingled gable roof. A partially open wood shed structure built in 1979 stands to the southeast.

## 8. Significance

1400-1499 1500-1599 1600-1699 1700-1799 X1800-1899	Areas of Significance—C	community planning conservation economics education	literature military music t philosophy politics/government	religion science sculpture social/ humanitarian theater transportation other (specify)
Specific dates	ca. 1840	Builder/Architect	unknown	

#### Statement of Significance (in one paragraph)

Applicable Criteria: C
Applicable Exceptions: none
Significance Evaluated: local

#### SIGNIFICANCE SUMMARY:

Bellevue is a fine example of an early nineteenth century plantation house with decorative elements in the Greek Revival style. It was built circa 1840 and exemplifies a house style typical of successful small plantations of the period; it is one of only three surviving examples in Prince George's County of this once popular Tidewater house style. Bellevue is in excellent condition, and retains its freestanding chimneys with brick pent, as well as a roughly contemporary kitchen wing. It stands on a five-acre, partially wooded lot which exemplifies its original plantation setting. It is an important example of Prince George's County's early architectural history.

For History and Supporting Documentation, see Continuation Sheet No.

See footnotes under section 8, Continuation Sheet No. 4.

•			
10. Geog	raphical Data		
Acreage of nominated Quadrangle name	property 5.1 acres Count Vernon, Section 1	I, VA-MD	Quadrangle scale1:24000
A 1 8 3 2 5 8 Zone Easting	8 <sub>1</sub> 5 <sub>1</sub> 0 4 <sub>1</sub> 2 8 <sub>1</sub> 0 8 <sub>1</sub> 9 <sub>1</sub> 0 Northing	B   Zone	Easting Northing
C		D	
Verbal boundary de	escription and justification		
See Conti	nuation Sheet No. 8		
List all states and	counties for properties over	erlapping state or cou	inty boundaries
state N/A	code	county	code
state	code	county	code
11. Form	<b>Prepared By</b>	and the second s	
		inal Investigator	, Historic Survey Project
name/title			
organization	Historic Preservation c/o County Planning I	uati	e January 1986
street & number	14741 Gov. Oden Bowie		phone (301) 952-3521
city or town	Upper Marlboro	sta	Maryland 20772
12. State	<b>Historic Pres</b>	servation C	fficer Certification
The evaluated signific	ance of this property within th	e state is:	
na	tional state	X local	
665), I hereby nominat		the National Register a	c Preservation Act of 1966 (Public Law 89– nd certify that it has been evaluated ce.
State Historic Preserv	ation Officer signature	Mitten	7-22-86
title	STATE HISTORIC PRESE	RVATION OFFICER	date
For NPS use only			
I hereby certify t	that this property is included in	nthe National Register	
1 Selore	Moyen 1	ational Register	date 5-21-56
Keeper of the Nati	onal Register		
Attest:			date
Chief of Registrati	on		

**United States Department of the Interior**National Park Service

# National Register of Historic Places Inventory—Nomination Form

For HPS was only
received
date untered

OMB No. 1024-0018

Expires 10-31-87 PG: 84-20

Bellevue

Continuation sheet Prince George's County, MD Item number

Page

GENERAL DESCRIPTION:

Bellevue is situated at the end of a long unpaved lane south of Accokeek Road circa 2000 feet north of the Charles County line. The house is located in the westerly section of a five-acre lot, facing north toward landscaped grounds. There are woods to the north, south and east. This two-part frame dwelling consists of a two-and-one-half-story main block, with free-standing end chimneys and pent partially enclosed by an attached one-and-one-half-story kitchen wing.

The main block (circa 32 by 28 feet) is a two-and-one-half-story gable-roofed structure, three bays by two bays, with entrance in the first bay of the three-bay main north facade. Entrance is through a four-panel door with five-pane transom and five-pane sidelights. Beneath the side-lights are wainscot panels; pilasters flank the doorway. The door is sheltered by a twentieth-century neo-classical porch; its front pediment has frieze and crown molding. The porch rests on a new brick platform with a three-step approach. Its gable roof is supported by double square columns.

Windows in the main block are 6/6 double-hung-sash, have black louvered shutters, and are covered by iron grating. The building is covered with horizontal board siding and has vertical corner boards, all painted light beige. The main block has a plain boxed cornice, not continued at the gable ends. The roof is covered with (new) wooden shingles, and has (new) copper storm gutters. The building rests on a brick foundation (a course of rowlock atop six courses of common bond) which encloses a shallow crawl space.

At the west gable end of the main block are two tall exterior brick chimneys, with a projecting pent between them; both chimneys and pent are laid in American bond, with a random course of headers. The chimneys have weatherings at second story level; above the weatherings they are free-standing, circa one foot from the main block. The stacks, recently repointed, have one course of corbelling at the cap. There is a small six-pane single sash window in the north part which lights a small storage closet. The south part of the pent and the base of the southerly chimney are concealed by the kitchen wing which extends to the west. Beteen the stacks at loft level are two small 6/6 double hung sash windows, side by side; they have black louvered shutters. At the corresponding location in the east gable end is a similar (single) 6/6 double-hung sash window.

The interior of the main block consists of a side-stairhall (to the east) and adjoining double parlors. The open-string two-run stair rises against the east exterior wall, turns across the south end of the stairhall (dividing the second story window), and turns again to the second story. It has a heavy turned Greek Revival style newel, turned balusters, and bracketed outer string and panelled spandrel. Each of the two parlors is warmed by a fireplace in the west wall; the two identical wooden mantels have plain wide frieze with crown molding. Three small twentieth century horn-and-arrow decorations have been

**United States Department of the Interior National Park Service** 


## National Register of Historic Places Inventory—Nomination Form

Bellevue

Continuation sheet Prince George's County, MD Item number

OMB No. 1024-0018 Expires 10-31-87 PG:84-20

2



Page

7

GENERAL DESCRIPTION (continued)

applied to the frieze of each mantel. A wide doorway joins the two parlors; there is evidence of hinges in the jambs. Floor boards in the main block are wide and possibly original. Molding in the door and window surrounds is sharply-profiled multi-band, and Greek Revival in style; cornerblocks have a bulls-eye decoration with projecting center. There is a molded baseboard. A plastic, egg-and-dart molding has been applied, probably circa 1950, as a cornice decoration throughout the first story. The second story consists of a wide hall, with a newly installed bathroom (converted from a small bedroom) at the north front, and bedrooms over the parlors. The trim is identical to that on the first story. The stairway continues to be a finished loft space.

A one-story shed-roof addition has been built onto the west side of the south facade. This small study is accessible from the south parlor.

Attached at the west gable end of the main block, and enclosing the southerly stack and part of the pent, is a gable-roof kitchen wing, circa 15 by 21 feet. It is one-and-one-half-stories high, with steeply pitched gable-roof, and an exterior brick chimney with weatherings at its west gable end. The kitchen wing is covered with horizontal board siding, which appears to be hand split at the west gable end. It has a plain boxed cornice. The wing rests on a brick foundation which encloses a basement space. It has been suggested that this wing may predate the main block of the house; no evidence of this has been found, however, and the arrangement of chimneys and pent suggests that the kitchen was in fact attached shortly after the main block was built.

Most of the wing is taken up by the kitchen space, which has a large fireplace in the west interior wall. An antique wooden mantel, purchased by the
present owners from another house and newly installed, adorns this fireplace.
New narrow floorboards replace the original flooring. and the windows are modern.
The south plane of the kitchen roof has been extended to cover an enclosed
porch on the south facade of the kitchen wing. It adjoins and runs flush with
the one-room south addition to the main block. From this enclosed porch, one
can enter the small cellar room under the kitchen wing; those sill beams which are
visible in the cellar appear to be hand hewn.

Directly south of the house is a small 1930s outbuilding with extended wooden-shingle roof. It is covered with rough horizontal board siding, painted white; entrance is in the north gable end. The building rests on a concrete foundation and probably dates from the early twentieth century. To the southeast is a partially-open shed built in 1979.

On the lawn immediately north of the house is a white ash tree estimated to be  $250\ \mathrm{years}$  old.

**United States Department of the Interior National Park Service** 

### **National Register of Historic Places Inventory—Nomination Form**

Bellevue

Continuation sheet Prince George's County, MD Item number

OMB No. 1024-0018

Expires 10-31-87 PG:84-20

Page

8

3

HISTORY AND SUPPORT:

Bellevue stands on a tract known as "Strife," patented in 1694 by Col. John Addison. In 1738, part of Strife was purchased by John Beall, and was later combined with other tracts to comprise the 572-acre late-eighteenth-century plantation of his son, Josias Beall.<sup>2</sup> Beall's home, a 32-foot-square frame building, stood, according to local tradition, at the site of the present house; it must have been destroyed early in the nineteenth century, although no record of its destruction has yet been discovered. The present house exhibits features of the Greek Revival style in the entrance treatment, the formal staircase, and the interior moldings, and its plan reflects one which was popular in Prince George's County in the 1840s; it was probably built by John H. Hardisty shortly after he purchased the 450-acre plantation (made up of "Strife and "Ridge") in  $1839.^{3}$ 

This new dwelling was the home of the Hardisty family for nearly thirty years. During that period, Hardisty farmed the plantation, established a family graveyard near his new house, sold off 24 acres south of the house to the neighboring planter (John Manning), and renamed his 425-acre plantation "Bellevue."<sup>4</sup> In 1868, at the age of 60, Hardisty made an exchange of his real estate with Henrietta and Thomas Marshall, turning over to them his Bellevue plantation, and taking over from them the "Marlborough House" hotel in Upper Marlborough. For the remaining decade of his life, John H. Hardisty owned and operated this prominent hotel in the county seat.<sup>5</sup>

The Marshalls apparently never lived at Bellevue; in debt from the outset, they defaulted in payments, and Bellevue was ordered sold by Equity Court decree. At the time of its sale in 1871, it was described as follows: "improvements consist of an excellent Dwelling House, containing eight rooms, Kitchen, Three Tobacco Houses, Stable, Carriage House, Ice House, etc."6 For the rest of the nineteenth century, Bellevue had a series of short term owners: in 1897 it was acquired by Reverend and Mrs. Rudolph Menk and was the home of the Menk family until 1938.7

During the 1930s and 1940s, much of the Bellevue property was divided and sold. The Hardisty family burial ground has probably been destroyed; it can no longer be located. Several small subdivisions of modern homes have been built to the west and the north. The old Bellevue plantation house stands on a five-acre lot in a rural area, set back more than one-quarter mile from the public road, and accessible by a wooded unpave lane; 8 it is a significant example of an early nineteenth-century plantation house style in southern Prince George's County, of which only a few survive.9

NPS Form 10-900-a (3-82)

**United States Department of the Interior National Park Service** 

### **National Register of Historic Places Inventory—Nomination Form**

Bellevue

Continuation sheet Prince George's County, MD Item number PG:84-20

OMB No. 1024-0018 Expires 10-31-87

Page 4

8

HISTORY AND SUPPORT (continued)

### Footnotes

- 1. Patent Liber C #3:98.
- Prince George's County Land Record, T:693.
- 3. 1798 Federal Direct Tax for Prince George's County, King George's Hundred; Prince George's County Land Record, AB#12:223.
- 1850, 1860 Census Records for Prince George's County, Piscataway District; Prince George's County Tax Assessments, 1840-1868; Prince George's County Land Record, HB#1:65.
- 5. Prince George's County Land Records HB#1:65, 67, 69; FS#3:3; Census for Prince George's County, Marlboro District, 1870; Prince George's County Estate file #868.
- Prince George's County Equity #810; Prince George's County Land Record 6. HB#7:596.
- 7. Prince George's County Land Records, JWB#40:603; #188:464; and #512:387.
- Prince George's County Land Records, #628:368; #4041;705; #4105:652; #4773;788. Plat SDH#4:15. Interview with present owners, October-November 1985.
- 9. Recent survey work in Prince George's County has identified only two other buildings of identical plan: Woodstock (82A-13), and the Turner House (87B-5). To each of these houses there is attached a lower kitchen wing which partially covers the exterior brick chimneys. In the case of the Turner House, the kitchen is a considerably later addition. Four other mid-nineteenth century dwellings, Buena Vista (70-17), Solitude (77-5), the Nourse House (77-11), and the Coffren House (86A-10) are similar to Bellevue, but have interior chimneys and/or alterations which have significantly changed the lines of the building.

#### CHAIN OF TITLE:

*#*4773:788 1 June 1977 Deed

Kenneth and Philippa Shores to Daniel and Madeleine Deming; 5.1 acres, south of Manning Road, in 5th Election District, also right of way

#4105:652 3 August 1972 Deed

Geraldine G. Wilson to Kenneth and Philippa Shores; 5.1 acres, same acquired by #4041:705

NPS Form 10-900-a (3-82)

**United States Department of the Interior National Park Service** 

### **National Register of Historic Places Inventory—Nomination Form**

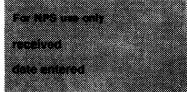
Bellevue

PG:84-20

OMB No. 1024-0018

Expires 10-31-87

5



**Page** 

8

Continuation sheet Prince George's County, MD HISTORY AND SUPPORT (continued)

CHAIN OF TITLE (continued)

#4041:705 3 Feb. 1972 Deed

Lenora C. Wilson to Geraldine G. Wilson, 5.1 acres which grantor acquired by #628:368

Item number

#628:368 9 Mar 1942 Deed

Raymond and Mary T. Johnson to Lenora Wilson; two parcels of land, of which #2 is 360.91 acres of Bellevue (acquired from Menk in 1938, and described also in #188:464); minus three exceptions including two graveyards which total not more than ½ acre (described in JWB#40:603) leaving a residue to be hereby conveyed of 255 acres

**#512:387** 3 Sept 1938 Deed

Oswin and Hazel Menk, Theodore Menk, Martha Menk, and Gertrude Menk, all of D.C., to Raymond and Mary T. Johnson; two parcels of which #2 is 360.91 acres of Bellevue; minus three exceptions including two graveyards, leaving a residue to be hereby conveyed of 255 acres.

#188:464 25 Oct 1922 Deed

Eliza Menk, widow, to Oswin, Theodore, Martha, and Gertrude Menk; 360.91 acres of Bellevue conveyed by JWB#40:603.

JBW#40:603 24 May 1897 Deed

William, Caroline and James Underwood to Eliza Menk, wife of Rev. R. Menk of Illinois, for \$2400; 360.91 acres of Bellevue, formerly Strife and Ridge, acquired by JWB#37:745 and JWB#35:407. (except two graveyards)

JWB#37:745 8 Jan 1897 Deed

Thomas and Anna Underwood to William and James Underwood, for \$1050; 425 acres of Bellevue, formerly Strife and Ridge, part of land acquired by Thomas Marshall in 1823 by AB#2:533.

JWB#35:407 14 Jan 1896 Deed

Henry Benzinger, attorney, to Thomas Underwood, 425 acres of Bellevue; Benzinger appointed by Equity Court (#2190) to sell property of McShane, after default in mortgage.

#2190 Aug. 1895 Equity


John and Margaret McShane mortgaged property, Bellevue, and defaulted in payments; Henry Benzinger appointed to make sale of property; at sale, 8 Aug. 1895, Thomas Underwood is high bidder at \$1050, for 425 acres with "a well built two-story and attic Frame Dwelling with Brick foundation, large barn, Tenant House and other necessary outbuildings.

NPS Form 10-900-a (3-82)

**United States Department of the Interior**National Park Service

## National Register of Historic Places Inventory—Nomination Form

OMB No. 1024-0018 Expires 10-31-87 PG:84-20



Bellevue

Continuation sheet Prince George's County, MD Item number 8 Page 6

HISTORY AND SUPPORT (continued)

CHAIN OF TITLE (continued)

JBW#18:262				
30	Mar	1891		
Mortgage				

John and Margaret McShane to Metropolitan Savings Bank of Baltimore; 425 acres of Bellevue; McShane is indebted to Bank \$2000.

ATB#1:94 1879 Deed Albert Mahone to John McShane, 425 acres of Bellevue

HB#9:553 1874 Deed

Henry and John McShane to Albert Mahone; 425 acres of Bellevue

HB#8:105 1873 Deed

Thomas Hume to Henry and John McShane; 425 acres of Bellevue

HB#7:596 1873 Deed

Samuel B. Hance, trustee, to Thomas L. Hume, 425 acres of Bellevue; Hance appointed by Equity Court (#810) to sell the property of Henrietta and Thomas Marshall, Bellevue, which they mortgaged to him in 1868, and then defaulted in payments.

#810 1868 Equity

Thomas L. Hume vs Henrietta and Thomas Marshall; Marshalls mortgaged their property, Bellevue, to S. B. Hance in 1868 (Hance assigned mortgage to Hume) and then defaulted in Mortgage payments; Hance appointed to sell property, Bellevue, 425 acres with "an excellent Dwelling House, containing eight rooms, Kitchen, three Tobacco Houses, Stable, Carriage House, Ice House, etc." and did sell to Thomas L. Hume, high bidder at \$4000.

HB#1:69 3 Feb 1868 Thomas and Henrietta Marshall to S. B. Hance to secure their debt (of \$3398.79) to him, their property, Bellevue 425 acres, acquired by them on this date.

HB#1:65 3 Feb 1868 Deed of Exchange John H. Hardisty to Henrietta Marshall, wife of Thomas Marshall; his property, Bellevue, 425 acres (same property which Hardisty acquired by AB#12:223, 525 acres originally, but minus one parcel of 76 acres to Julianna White, AB#11:497, and another of 24 acres to John Manning, ON#1:385, reducing total acreage to 425 acres, and also excepting two burial grounds, separated from each other, one for whites and one for colored persons, not more than ½ acre total, with egress and ingress guaranteed to John Hardisty; this

NPS Form 10-900-8


**United States Department of the Interior**National Park Service

# National Register of Historic Places Inventory—Nomination Form

Bellevue

Continuation sheet Prince George's County, MD Item number

OMB No. 1024-0018 Expires 10-31-87 PG:84-20



Page

7

HISTORY AND SUPPORT (continued)

CHAIN OF TITLE (continued)

property, Bellevue, 425 acres, is Hardisty's present residence); and Marshalls in turn convey to Hardisty their interest in the Marlborough Hotel, which they acquired by HB#1:67 from S. B. Hance, trustee under Deed of Trust from Medley and Dyer, proprietors of said Hotel.

8

AB#12:223 19 April 1839 Deed Richard H. and Harriet M. Marshall of Frederick County to John H. Hardisty of Prince George's County, for \$3500, part of two tracts, Strife and Ridge, which were conveyed to Thomas Marshall, deceased, father of Richard H. Marshall, by Mundell and McElderry, 1823 by AB#2:533 (except 76 acres sold to J. White)

AB#2:533 14 April 1823 Deed Thomas Mundell and Hugh McElderry to Thomas Marshall of Charles County, 525 acres of Strife and Ridge, formerly lands of Josias F. Beall; grantors were appointed trustees to sell the real estate of Josias F. Beall, did sell to Thomas Marshall in 1817 for \$8268.75, payment has now been made, so trustees now execute this deed.

#140 1823 Old Equity Thomas Marshall vs. McElderry and Mundell; McElderry and Mundell were appointed executors high bidder at sale of Beall's property; he now asks for legal conveyance of property.

TT#1:194 18 Nov 1816 Will Testator, Josias Fendall Beall; devises to brother James Alexander Beall, to nephew, etc., residue of real estate to brother James Alexander Beall, executor.

JRM#17:52 22 July 1816 Deed of Trust Josias F. Beall to Horatio McElderry, in trust, his lands including Strife and Ridge which he purchased from his two brothers, Robert A. and Benjamin B. Beall; to secure his debt to McElderry.


JRM#17:45 27 April 1816 Deed of Trust Josias F. Beall to William Marshall and Thomas Mundell, in Trust, his lands, including Strife and Ridge which he purchased from his two brothers, Robert A. and Benjamin B. Beall, because Marshall and Mundell have cosigned not drawn by Beall.

NPS Form 10-900-a (3-82)

**United States Department of the Interior National Park Service** 

# National Register of Historic Places Inventory—Nomination Form

OMB No. 1024-0018 Expires 10-31-87 PG:84-20



Bellevue

Continuation sheet Prince George's County, MD

Item number

8 and 10

Page

8

HISTORY AND SUPPORT (continued)

CHAIN OF TITLE (continued)

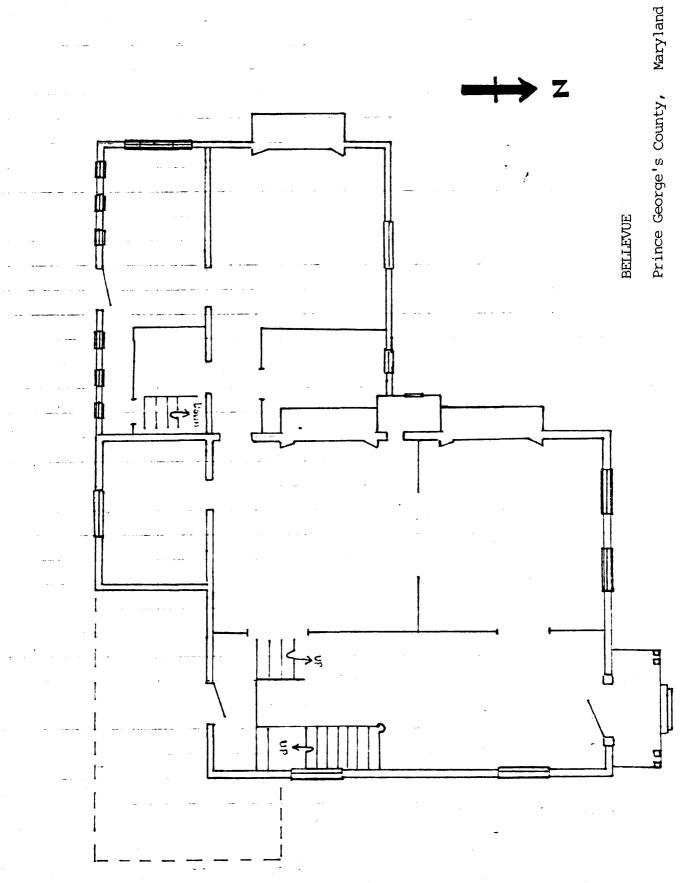
Unrecorded Deed 21 Sept 1809 Deed Robert Augustus Beall and Benjamin Bradley Beall to their brother Josias Fendall Beall, for \$10,000, ca 800 acres in Prince George's and Charles Counties, including Strife

T#1:376 12 Mar 1803 Will Testator, Josias Beall; to son Robert Augustus Beall, part of Strife, "whereon I live," plus adjoining lands in Prince George's County; to John Bradley Beall, Ann Fendell Beall and Benjamin B. Beall, other lands in Charles, Prince George's and Montgomery Counties; to son Josias Fendall Beall and son James Alexander Beall, remaining estate to be divided equally; three sons, Robert A, Josias F., and James A. Beall, executors.

### 10. GEOGRAPHICAL DATA:

Boundary Description: The boundary is delineated on the attached map.

Boundary Justification: The 425-acre plantation which John Hardisty purchased in 1839 extended from the Charles County line (Mattawoman Creek) north to the old Accokeek Road (District 5, Road #11, 1828 Road Survey). A subdivision of small residential lots (Bellevue Estates) has been developed to the west of the house site, but more than 200 acres to the north, south and east remain undeveloped and mostly wooded. The present 5.1 acre lot on which Bellevue stands is representative of the original acreage; it consists of approximately  $2\frac{1}{2}$  acres of woods on the east, through which a branch of the Mattawoman Creek runs, and, on the west,  $2\frac{1}{2}$  acres of lawn surrounding the house, which is accessible from the north by the old farm lane.



BELLEVUE

PG:84-20

Prince George's County Maryland

boundary map, 1986

