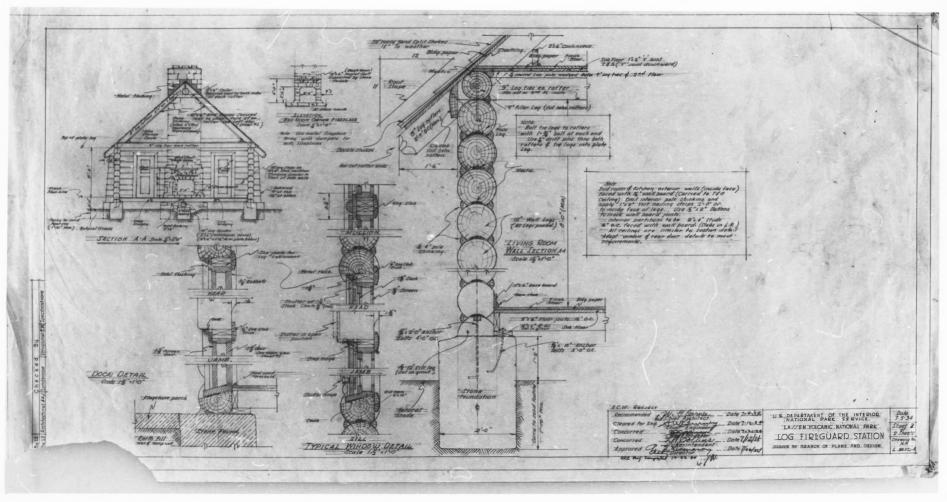


HORSESHOE LAKE RANCER STATION
(FIREGUARD STATION)

HORSESHUE LAKE, LASSEN VOICANIC NATIONAL PARK
VICINITY OF CHESTER, SHASTA COUNTY, CALIFORNIA
(089). (06)


ORIGINAL PLANS, SHEET 1



HORSESHOE LAKE RANGER STATION
(FIREGUARD STATION)

HORSESHOE LAKE, LASSEN VOLCANIL NATIONAL PARK
VICINITY OF CHESTER, SHASTA COUNTY (ALIFORNIA
(089)
(06)

ORIGINAL PLANS SHEET 2



Form No. 10-301a (Pev. 10-7.)

UNITED STATES DEPARTMENT OF THE INTERIOR NATIONAL PARK SERVICE

#### NATIONAL REGISTER OF HISTORIC PLACES PROPERTY PHOTOGRAPH FORM

RECEIVED NOV 1 8 1977

DATE ENTERED MAY 5 1978

SEE INSTRUCTIONS IN HOW TO COMPLETE NATIONAL REGISTER FORMS

TYPE ALL ENTRIES ENCLOSE WITH PHOTOGRAPH

#### 1 NAME

HISTORIC

Horseshoe Lake Ranger Station

AND/OR COMMON

Patrol Cabin

#### 2 LOCATION

Not Applicable

X VICINITY OF Chester

COUNTY Shasta STATE California

#### 3 PHOTO REFERENCE

PHOTO CREDIT National Park Service photo by Gordon Chappell

DATE OF PHOTO September 30, 1975

NEGATIVE FILED AT National Park Service, Western Regional Office, 450 Golden Gate Avenue

Box 36063 San Francisco, California 94102

#### 4 IDENTIFICATION

DESCRIBE VIEW, DIRECTION, ETC. IF DISTRICT, GIVE BUILDING NAME & STREET

Front and northwest side, Horseshoe Lake Ranger Station, view towards south-southwest, Lassen Volcanic National Park, California



Form No. 10-301a (Pev. 10-7:+)

> UNITED STATES DEPARTMENT OF THE INTERIOR NATIONAL PARK SERVICE

#### NATIONAL REGISTER OF HISTORIC PLACES PROPERTY PHOTOGRAPH FORM

FOR NPS USE ONLY RECEIVED NUV 1 8 1977 MAY 5 197R DATE ENTERED

SEE INSTRUCTIONS IN HOW TO COMPLETE NATIONAL REGISTER FORMS TYPE ALL ENTRIES **ENCLOSE WITH PHOTOGRAPH** 

#### NAME

HISTORIC

Horseshoe Lake Ranger Station

AND/OR COMMON

Patrol Cabin

#### **LOCATION**

CITY, TOWN Not applicable

X VICINITY OF Chester

COUNTY

STATE

California Shasta

#### **PHOTO REFERENCE**

PHOTO CREDIT

National Park Service photo by Gordon Chappell

DATE OF PHOTO September 30, 1975

NEGATIVE FILED AT


National Park Service, Western Regional Office, 450 Golden Gate Avenue 94102 San Francisco, California Box 36063

#### IDENTIFICATION

DESCRIBE VIEW, DIRECTION, ETC. IF DISTRICT, GIVE BUILDING NAME & STREET

PHOTO NO. 2

Front and southeast side, Horseshoe Lake Ranger Station, view towards west, Lassen Volcanic National Park, California



Form No. 10-301a (Pev. 10-7-)

### UNITED STATES DEPARTMENT OF THE INTERIOR NATIONAL PARK SERVICE

# NATIONAL REGISTER OF HISTORIC PLACES PROPERTY PHOTOGRAPH FORM

RECEIVED NOV 1 8 1977

MAY 5 1978

## SEE INSTRUCTIONS IN HOW TO COMPLETE NATIONAL REGISTER FORMS TYPE ALL ENTRIES ENCLOSE WITH PHOTOGRAPH

1 NAME

HISTORIC

Horseshoe Lake Ranger Station

AND/OR COMMON

Patrol Cabin

2 LOCATION

Not Applicable

X\_VICINITY OF Chester Shasta

STATE California

3 PHOTO REFERENCE

PHOTO CREDIT National Park Service photo by Gordon Chappell

DATE OF PHOTO September 30, 1975

NEGATIVE FILED AT National Park Service, Western Regional Office, 450 Golden Gate Avenue
Box 36063 San Francisco, California 94102

4 IDENTIFICATION

DESCRIBE VIEW, DIRECTION, ETC. IF DISTRICT, GIVE BUILDING NAME & STREET

рното NO. 3

Rear (southwest) side of Horseshoe Lake Ranger Station, view toward northwest, Lassen Volcanic National Park, California

