
OMB No. 1024-0018 1424

United States Department of the Interior National Park Service

National Register of Historic Places Registration Form



NATIONAL REGISTER

This form is for use in nominating or requesting determinations of eligibility for individual properties or districts. See instructions in *Guidelines* for Completing National Register Forms (National Register Bulletin 16). Complete each item by marking "x" in the appropriate box or by entering the requested information. If an item does not apply to the property being documented, enter "N/A" for "not applicable." For functions, styles, materials, and areas of significance, enter only the categories and subcategories listed in the instructions. For additional space use continuation sheets (Form 10-900a). Type all entries.

				
	Village Historic	District	(use for	publication)
	village			
	Development	- 7000	/ 3 . 1 . 3	
Wartime Emergency Housing	n Bridgeport, 191	6 - 1920	(Multiple	Property Form)
2. Location				
street & number See Continuati	on Sheet			not for publication N/A
city, town Bridgeport				vicinity
state Connecticut code C	county Fai	rfield	code 0	01 zip code 0660

3. Classification				
	Category of Property			sources within Property
X private	building(s)		Contributing	Noncontributing
public-local	X district		58	0buildings
public-State	site			sites
public-Federal	structure			structures
	object			objects
			58_	OTotal
Name of related multiple property listing:			Number of con	tributing resources previously
Wartime Emergency Housing	n Bridgeport			ational Register0
4. State/Federal Agency Certificati	on			
State or Federal agency and bureau	Shankan, State	Historic	Preservati Officer	8/9/90 on Date
In my opinion, the property meets Signature of commenting or other official	L does not meet the Na	tional Register	criteria. L Se	e continuation sheet. Date
Signature of commenting of other official				Date
State or Federal agency and bureau				
5. National Park Service Certificati	on			
I, hereby, certify that this property is:		1	_	
entered in the National Register. See continuation sheet.	Best	hof.	\sum	9-20 -
determined eligible for the National Register. See continuation sheet. determined not eligible for the National Register.			avze	700
Register. See continuation sheet. determined not eligible for the	£ -	gnature of the Ke	Javze	700

Current Functions (enter categories from instructions) Domestic/multiple dwelling		
-		
Materials (er	iter categories from instructions)	
foundation	Granite	
	Brick	
Wallo		
roof	Roll asphalt	
	Domest	

Describe present and historic physical appearance.

Located on the east side of Iranistan Avenue between South Street and Burnham Street and encompassing Albert Square, Alsace Street, Cole Street, Flanders Street, Forest Court, Forest Street, and Sims Street, Seaside Village forms a tight enclave in a mixed-use residential/commercial area in the southwest section of Bridgeport in close proximity to Bridgeport University and Long Island Sound.

Seaside Village is one of the housing complexes constructed by the Bridgeport Housing Company during World War I. Roughly two-thirds of the original project was built. It consists of 58 one-and-one-half and two-andone-half-story structures (Photographs 1 through 5) containing some 200 single-family units arranged in rows and clusters that were designed and placed with reference to a carefully prepared, irregular site plan featuring slightly curved streets, cul-de-sacs, a small green or square, and spacious interior courts, yards, and gardens. The buildings are all of brick laid in an English bond pattern and are topped by slate-covered gable roofs. Small gable dormers surfaced with clapboards punctuate some of the roofs. They feature oriel windows, and some of the 6/6 windows topped by brick arches articulated by double header courses are flanked by wood shutters. The various classically inspired door surrounds range from full entablatures to open-bed pediments encompassing blind fanlights. The predominant order used is Tuscan Doric. While the steep pitches of the roofs represent an attempt to adapt an early eighteenth-century southern form to a northern climate, the careful massing of the buildings, their Colonial Revival design vocabulary, and studied placement along picturesque, tree-lined streets all consciously recall Old New England villages, where outbuildings and extensions have been added over time to the original houses.

Alterations to this complex are slight and are comprised of replacement jalousy sash in the bay windows and an occasional aluminum storm sash over existing wood sash. Some of the houses have small metal awnings that have obscured the entry detail but have not removed or destroyed any original detail.

8. Statement of Significance				
Certifying official has considered the sig	nificance of this p	roperty in X state		s:
Applicable National Register Criteria	XA DB X	c 🗆 d		
Criteria Considerations (Exceptions)	_A _B _	C D	□E □F □G	
Areas of Significance (enter categories from instructions) Community Planning and Development Architecture Social History			Period of Significance 1916 - 1920	Significant Dates 1916 - 1920
		 	Cultural Affiliation N/A	
Significant Person		_	Architect/Builder R. Clipston Stu	rgis and Skinner & Walken hurtleff

State significance of property, and justify criteria, criteria considerations, and areas and periods of significance noted above.

Seaside Village, known as the Crane Development when built, is significant due to its direct association with the U.S. Housing Corporation's efforts to provide emergency housing for workers manning the factories of the city's war-related industries. It is a good example of the first governmentsubsidized housing built in Bridgeport. It survives with surprising architectural integrity as the last of four U.S. Housing Corporation projects in Bridgeport. It is a local legacy reflecting the high design quality and first national housing standards achieved through the earliest government-owned housing program in the U.S. It is an excellent example of the collaborative works of R. Clipston Sturgis, Skinner and Walker, and planner Arthur Shurtleff, who created a well-conceived and well-executed model housing complex that maintains a distinct urban character incorporating middle-class housing tastes with English Garden City and American Garden Suburb tenets. As built, the complex presents a strong visual presence and prominence derived from a cohesive site plan, shared materials, and similar scale, proportion and design quality that set it apart from its immediate urban industrial context. It is also significant for its association with Bridgeport's most intense period of growth as housing for workers involved in defense work at the nearby Crane Company.

	See	contir	nuation	sheet
--	-----	--------	---------	-------

9. Major Bibliographical References	
See National Register of Historic Places Mul	
Wartime Emergency Housing In Bridgeport, 191	6 - 1920
	See continuation sheet
Previous documentation on file (NPS): N/A	366 Continuation Sheet
preliminary determination of individual listing (36 CFR 67)	Primary location of additional data:
has been requested	State historic preservation office
previously listed in the National Register	Other State agency
previously determined eligible by the National Register designated a National Historic Landmark	Federal agency Local government
recorded by Historic American Buildings	University
Survey #	X Other
recorded by Historic American Engineering	Specify repository:
Record #	Bridgeport City Archives
10. Geographical Data	
Acreage of property 16.5 Acres	
, to ougo of property	
UTM References	
A 1 8 6 5 1 0 4 0 4 5 5 8 4 4 0 Zone Easting Northing	B 1 8 6 5 0 9 0 0 4 5 5 8 5 8 0 Zone Easting Northing
C 1 8 6 5 1 1 0 0 4 5 5 8 7 8 0	D [1 ₁ 8] β β 1 β ρ ρ [4 5 5 ₁ 8 5 ₁ 1 ρ]
	See continuation sheet
Verbal Boundary Description	
See Figure # 1 (Map)	X See continuation sheet
Boundary Justification	
boundary outsinounon	
	X See continuation sheet
11. Form Prepared By	signed by Taba Homen Makingal Daniel
poor on bodgotha and not a baoko /	viewed by John Herzan, National Register
organization Preservation Computer Services street & number 306 Beach Avenue	telephone (914) 698 5440
city or town Mamaroneck	state New York zip code 10543

Multiple Property Form
Wartime Emergency Housing In Bridgeport,
1916 - 1920

National Register of Historic Places Continuation Sheet

Section number	2	Page	1
----------------	---	------	---

Seaside Village Inventory of Structures

Format:

Contributing (C) or Noncontributing (NC), Address

(C) 3 Albert Square (C) 15 - 25 Albert Square (C) 29 - 31 Albert Square 100 Alsace St. (C) 107 - 129 Alsace St. (C) 120 Alsace St. (C) 128 - 152 Alsace St. (C) (C) 139 - 163 Alsace St. (C) 168 - 178 Alsace St. 169 - 181 Alsace St. (C) 200 - 208 Alsace St. (C) 201 - 207 Alsace St. (C) 209 - 217 Alsace St. (C) (C) 216 - 226 Alsace St. (C) 219 - 225 Alsace St. 15 - 25 Burnham St. (C) 16 - 18 Burnham St. (C) (C) 26 Burnham St. (C) 32 - 42 Burnham St. (C) 45 Burnham St. 46 Burnham St. (C) 54 - 66 Burnham St. (C) 57 - 73 Burnham St. (C) (C) 93 - 127 Burnham St. 122 - 132 Burnham St. (C) 27 Center St. 11 - 21 Cole St. (C) 16 Cole St. (C) (C) 20 - 50 Cole St. 29 - 45 Cole St. (C) 55 - 71 Cole St. (C) (C) 60 - 82 Cole St. 87 Cole St. (C) 90 Cole St. (C) (C) 98 Flanders St. (C) 114 - 126 Flanders St. (C) 132 - 138 Flanders St.

158 - 174 Flanders St.

(C)

Multiple Property Form Wartime Emergency Housing in Bridgeport, 1916 - 1920

National Register of Historic Places Continuation Sheet

		2		2
Section	number		Page	-

Seaside Village Continued

- 165 177 Flanders St. (C)
- (C) 194 - 198 Flanders St.
- (C) 195 - 203 Flanders St.
- (C) 4 Forest Court
- 21 37 Forest Court (C)
- 24 26 Forest Court (C)
- (C) 76 - 90 Forest St.
- (C) 77 - 99 Forest St.
- (C) 239 - 241 Iranistan Avenue
- (C) 263 - 271 Iranistan Avenue
- (C) 285 - 291 Iranistan Avenue
- (C) 321 - 329 Iranistan Avenue
- (C) 337 - 347 Iranistan Avenue
- (C) 367 Iranistan Avenue
- (C) 373 - 387 Iranistan Avenue
- (C) 391 Iranistan Avenue
- (C) 419 - 439 Iranistan Avenue
- (C) 3 - 29 Little St.
- (C) 14 - 24 Little St.
- (C) 2 Sims St.
- (C) 10 - 26 Sims St.
- (C) 17 Sims St.
- (C) 25 - 43 Sims St.
- 51 75 Sims St. (C)
- (C) 54 - 64 Sims St.
- (C) 66 - 76 Sims St.
- (C) 78 - 82 Sims St.
- (C) 87 - 103 Sims St.
- 90 102 Sims St. (C)
- (C) 104 - 114 Sims St.
- (C) 116 - 124 Sims St.
- (C) 117 Sims St.
- (C) 901 - 915 South St.

Multiple Property Form
Wartime Emergency Housing In Bridgeport,
1916 - 1920

National Register of Historic Places Continuation Sheet

Section number	2	Page	3
----------------	---	------	---

Seaside Village Continued

This complex has more than 50 properties.

Note that although the above list contains 70 entries, several buildings have more than one address, reducing the individual building tally to 58 contributing buildings.

Number 3 Albert Square, 100 Alscace Street and 93-127 Burnham Street represent one building

Numbers 45 Burnham Street and 77-19 Forest Street represent one building.

Numbers 120 Alscace Street and 122-132 Burnham Street represent one building

Numbers 57-73 Burnham Street and 98 Flanders Street represent one building.

Numbers 16 Cole Street and 367 Flanders Streetrepresent one building.

Numbers 87 Cole Street and 132 -138 Flanders Street represent one building.

Numbers 90 Cole Street, 158-174 Flanders Street and 117 Sims Street represent one building

Numbers 4 Forest Court and 263-271 Iranistan Avenue represent one building.

Numbers 391 Iranistan Avenue and 17 Sims Street represent one building.

Numbers 419-439 Iranistan Avenue and 2 Sims Street represent one building

Multiple Property Form
Wartime Emergency Housing in Bridgeport,
1916-1920

National Register of Historic Places Continuation Sheet

Section number	r <u>2</u>	Page4	

Seaside Village Historic District is owned by The Bridgeport Mutual Management Corporation
240 Fairfield Avenue
Suite 309
Bridgeport, CT 06604

Multiple Property Form
Wartime Emergency Housing In Bridgeport,
1916 - 1920

National Register of Historic Places Continuation Sheet

Section number	7	Page	1
----------------	---	------	---

Seaside Village Inventory of Structures

Format:

Contributing (C) or Noncontributing (NC), Address, Date, Style, Architect/Builder

```
3 Albert Square, 1918, Colonial Revival, Sturgis; Skinner & Walker; Shurtleff
(C)
      15 - 25 Albert Square, 1918, Colonial Revival, Sturgis; Skinner & Walker; Shurtleff
(C)
      29 - 31 Albert Square, 1918, Colonial Revival, Sturgis; Skinner & Walker; Shurtleff
(C)
(C)
     100 Alsace St., 1918, Colonial Revival, Sturgis; Skinner & Walker; Shurtleff
(C)
      107 - 129 Alsace St., 1918, Colonial Revival, Sturgis; Skinner & Walker; Shurtleff
(C)
     120 Alsace St., 1918, Colonial Revival, Sturgis; Skinner & Walker; Shurtleff
(C)
     128 - 152 Alsace St., 1918, Colonial Revival, Sturgis; Skinner & Walker; Shurtleff
(C)
     139 - 163 Alsace St., 1918, Colonial Revival, Sturgis; Skinner & Walker; Shurtleff
     168 - 178 Alsace St., 1918, Colonial Revival, Sturgis; Skinner & Walker; Shurtleff
(C)
      169 - 181 Alsace St., 1918, Colonial Revival, Sturgis; Skinner & Walker; Shurtleff
(C)
(C)
      200 - 208 Alsace St., 1918, Colonial Revival, Sturgis; Skinner & Walker; Shurtleff
(C)
      201 - 207 Alsace St., 1918, Colonial Revival, Sturgis; Skinner & Walker; Shurtleff
      209 - 217 Alsace St., 1918, Colonial Revival, Sturgis; Skinner & Walker; Shurtleff
(C)
      216 - 226 Alsace St., 1918, Colonial Revival, Sturgis; Skinner & Walker; Shurtleff
(C)
      219 - 225 Alsace St., 1918, Colonial Revival, Sturgis; Skinner & Walker; Shurtleff
(C)
(C)
      15 - 25 Burnham St., 1918, Colonial Revival, Sturgis; Skinner & Walker; Shurtleff
(C)
      16 - 18 Burnham St., 1918, Colonial Revival, Sturgis; Skinner & Walker; Shurtleff
(C)
      26 Burnham St., 1918, Colonial Revival, Sturgis; Skinner & Walker; Shurtleff
(C)
      32 - 42 Burnham St., 1918, Colonial Revival, Sturgis; Skinner & Walker; Shurtleff
      45 Burnham St., 1918, Colonial Revival, Sturgis; Skinner & Walker; Shurtleff
(C)
(C)
      46 Burnham St., 1918, Colonial Revival, Sturgis; Skinner & Walker; Shurtleff
      54 - 66 Burnham St., 1918, Colonial Revival, Sturgis; Skinner & Walker; Shurtleff
(C)
      57 - 73 Burnham St., 1918, Colonial Revival, Sturgis; Skinner & Walker; Shurtleff
(C)
(C)
      93 - 127 Burnham St., 1918, Colonial Revival, Sturgis; Skinner & Walker; Shurtleff
      122 - 132 Burnham St., 1918, Colonial Revival, Sturgis; Skinner & Walker; Shurtleff
(C)
(C)
      11 - 21 Cole St., 1918, Colonial Revival, Sturgis; Skinner & Walker; Shurtleff
(C)
      16 Cole St., 1918, Colonial Revival, Sturgis; Skinner & Walker; Shurtleff
      20 - 50 Cole St., 1918, Colonial Revival, Sturgis; Skinner & Walker; Shurtleff
(C)
      29 - 45 Cole St., 1918, Colonial Revival, Sturgis; Skinner & Walker; Shurtleff
(C)
      55 - 71 Cole St., 1918, Colonial Revival, Sturgis; Skinner & Walker; Shurtleff
(C)
(C)
      60 - 82 Cole St., 1918, Colonial Revival, Sturgis; Skinner & Walker; Shurtleff
(C)
      87 Cole St., 1918, Colonial Revival, Sturgis; Skinner & Walker; Shurtleff
      90 Cole St., 1918, Colonial Revival, Sturgis; Skinner & Walker; Shurtleff
(C)
(C)
      98 Flanders St., 1918, Colonial Revival, Sturgis; Skinner & Walker; Shurtleff
      114 - 126 Flanders St., 1918, Colonial Revival, Sturgis; Skinner & Walker; Shurtleff
(C)
      132 - 138 Flanders St., 1918, Colonial Revival, Sturgis; Skinner & Walker; Shurtleff
(C)
(C)
      158 - 174 Flanders St., 1918, Colonial Revival, Sturgis; Skinner & Walker; Shurtleff
```

Multiple Property Form Wartime Emergency Housing In Brigeport, 1916 - 1920

National Register of Historic Places Continuation Sheet

Section n	umber	7	Page	2
-----------	-------	---	------	---

Seaside Village Continued

(C)

```
165 - 177 Flanders St., 1918, Colonial Revival, Sturgis; Skinner & Walker; Shurtleff
(C)
     194 - 198 Flanders St., 1918, Colonial Revival, Sturgis; Skinner & Walker; Shurtleff
(C)
     195 - 203 Flanders St., 1918, Colonial Revival, Sturgis; Skinner & Walker; Shurtleff
(C)
(C)
     4 Forest Court, 1918, Colonial Revival, Sturgis; Skinner & Walker; Shurtleff
     21 - 37 Forest Court, 1918, Colonial Revival, Sturgis; Skinner & Walker; Shurtleff
(C)
     24 - 26 Forest Court, 1918, Colonial Revival, Sturgis; Skinner & Walker; Shurtleff
(C)
     76 - 90 Forest St., 1918, Colonial Revival, Sturgis; Skinner & Walker; Shurtleff
(C)
     77 - 99 Forest St., 1918, Colonial Revival, Sturgis; Skinner & Walker; Shurtleff
(C)
     239 - 241 Iranistan Avenue, 1918, Colonial Revival, Sturgis; Skinner & Walker; Shurtleff
(C)
     263 - 271 Iranistan Avenue, 1918, Colonial Revival, Sturgis; Skinner & Walker; Shurtleff
(C)
(C)
     285 - 291 Iranistan Avenue, 1918, Colonial Revival, Sturgis; Skinner & Walker; Shurtleff
     321 - 329 Iranistan Avenue, 1918, Colonial Revival, Sturgis; Skinner & Walker; Shurtleff
(C)
     337 - 347 Iranistan Avenue, 1918, Colonial Revival, Sturgis; Skinner & Walker; Shurtleff
(C)
      367 Iranistan Avenue, 1918, Colonial Revival, Sturgis; Skinner & Walker; Shurtleff
(C)
(C)
     373 - 387 Iranistan Avenue, 1918, Colonial Revival, Sturgis; Skinner & Walker; Shurtleff
     391 Iranistan Avenue, 1918, Colonial Revival, Sturgis; Skinner & Walker; Shurtleff
(C)
     419 - 439 Iranistan Avenue, 1918, Colonial Revival, Sturgis; Skinner & Walker; Shurtleff
(C)
     3 - 29 Little St., 1918, Colonial Revival, Sturgis; Skinner & Walker; Shurtleff
(C)
     14 - 24 Little St., 1918, Colonial Revival, Sturgis; Skinner & Walker; Shurtleff
(C)
      2 Sims St., 1918, Colonial Revival, Sturgis; Skinner & Walker; Shurtleff
(C)
     10 - 26 Sims St., 1918, Colonial Revival, Sturgis; Skinner & Walker; Shurtleff
(C)
     17 Sims St., 1918, Colonial Revival, Sturgis; Skinner & Walker; Shurtleff
(C)
     25 - 43 Sims St., 1918, Colonial Revival, Sturgis; Skinner & Walker; Shurtleff
(C)
(C)
      51 - 75 Sims St., 1918, Colonial Revival, Sturgis; Skinner & Walker; Shurtleff
      54 - 64 Sims St., 1918, Colonial Revival, Sturgis; Skinner & Walker; Shurtleff
(C)
     66 - 76 Sims St., 1918, Colonial Revival, Sturgis; Skinner & Walker; Shurtleff
(C)
      78 - 82 Sims St., 1918, Colonial Revival, Sturgis; Skinner & Walker; Shurtleff
(C)
(C)
     87 - 103 Sims St., 1918, Colonial Revival, Sturgis; Skinner & Walker; Shurtleff
     90 - 102 Sims St., 1918, Colonial Revival, Sturgis; Skinner & Walker; Shurtleff
(C)
     104 - 114 Sims St., 1918, Colonial Revival, Sturgis; Skinner & Walker; Shurtleff
(C)
     116 - 124 Sims St., 1918, Colonial Revival, Sturgis; Skinner & Walker; Shurtleff
(C)
      117 Sims St., 1918, Colonial Revival, Sturgis; Skinner & Walker; Shurtleff
(C)
      901 - 915 South St., 1918, Colonial Revival, Sturgis; Skinner & Walker; Shurtleff
```

Multiple Property Form
Wartime Emergency Housing In Bridgeport,
1916 - 1920

National Register of Historic Places Continuation Sheet

Section number	10	Page	1
----------------	----	------	---

Seaside Village

UTM References

A 18 651040 4558440 B 18 650900 4558580 C 18 651100 4558780 D 18 651300 4558510

Boundary Justification

The Seaside Village Historic District is located within a clearly defined neighborhood of Bridgeport outlined by the boundaries of the original land purchased by the United States Housing Corporation in 1918. Distinctive architectural features, including overall building design, slate gable roofs, and brick construction, identify the buildings associated with the United States Housing Corporation development. Landscape features, such as sidewalks, asymmetrical siting, and flowering trees, add cohesiveness to the district. The edges of the district are bordered by nineteenth and twentieth-century residential and commercial construction.

Multiple Property Form
Wartime Emergency Housing In Bridgeport
1916 - 1920

National Register of Historic Places Continuation Sheet

Section number Photos Page 1

Seaside Village Photographs

BP/1/7/89

Bridgeport, Connecticut Seaside Village #87 - 103 Simes Street, looking south Photograph # 1

BP/1/8/89

Bridgeport, Connecticut Seaside Village Courtyard off Simes Street (#96 ~ 124), looking west Photograph # 2

BP/1/9/89

Bridgeport, Connecticut Seaside Village 114 - 98 Simes Street Photograph # 3

BP/1/10/89

Bridgeport, Connecticut
Seaside Village
#163 - 181 Alsace Street, looking west
Photograph # 4

BP/1/11/89

MULTIPLE PROPERTY FORM. WARTIME EMERGENCY HOUSING IN BRIDGEPORT, 1916 - 1920 Bridgeport, Connecticut Seaside Village Courtyard at 213 - 223 Alsace Street Photograph # 5

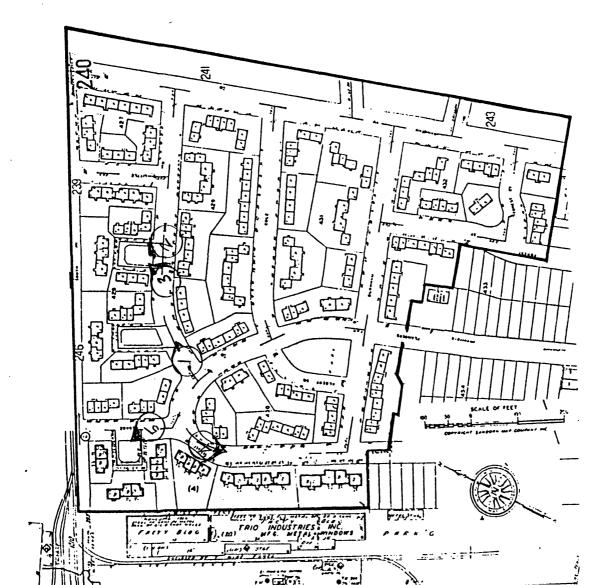
Multiple Property Form
Wartime Emergency Housing In Bridgeport
1916 - 1920

National Register of Historic Places Continuation Sheet

Map & Photo

Section number Key Page 1

Figure #1 Seaside Village Photo Keyand Boundary Map

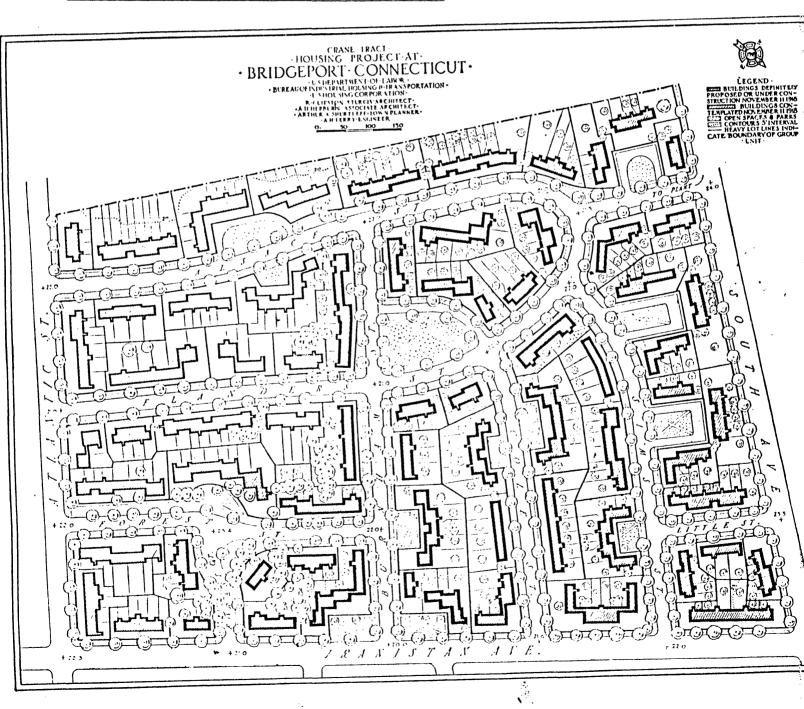


Multiple Property Form
Wartime Emergency Housing In Bridgeport
1916 - 1920

National Register of Historic Places Continuation Sheet

Section number Plan Page 1

Seaside Village, Bridgeport, Connecticut Report of the United States Housing Corporation p. 125

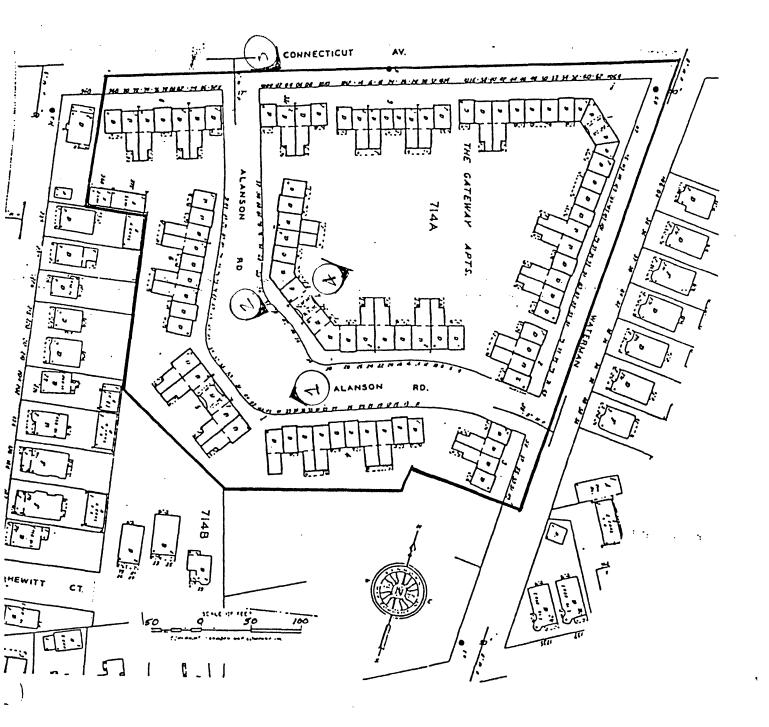


Multiple Property Form
Wartime Emergency Housing In Bridgeport
1916 - 1920

National Register of Historic Places Continuation Sheet

Section number ____ Key Page __ 1

Figure # 1 Gateway Village Photo Key and Boundary Map



Multiple Property Form
Wartime Emergency Housing In Bridgeport
1916 - 1920

National Register of Historic Places Continuation Sheet

Section number Photos Page 1

Gateway Village Photographs

BP/1/14/89

MULTIPLE PROPERTY FORM WARTIME EMERGENCY HOUSING IN BRIDGEPORT, 1916 - 1920 Bridgeport, Connecticut Gateway Village 43 - 39 Alanson Road, looking west Photograph # 1

BP/1/15/89

MULTIPLE PROPERTY FORM WARTIME EMERGENCY HOUSING IN BRIDGEPORT, 1916 - 1920 Bridgeport, Connecticut Gateway Village 52 - 34 Alanson Road, looking east Photograph # 2

BP/1/17/89

MULTIPLE PROPERTY FORM WARTIME EMERGENCY HOUSING IN BRIDGEPORT, 1916 - 1920 Bridgeport, Connecticut Gateway Village Connecticut Avenue, looking east from #1000 Photograph # 3

BP/1/16/89

MULTIPLE PROPERTY FORM WARTIME EMERGENCY HOUSING IN BRIDGEPORT, 1916 - 1920 Bridgeport, Connecticut Gateway Village Courtyard between Allanson Road, Connecticut Avenue, and Waterman Street, looking east Photograph # 4

Multiple Property Form
Wartime Emergency Housing in Bridgeport,
1916 - 1920

National Register of Historic Places Continuation Sheet

Section number _____10 Page ___1

Boundary Justification

The Gateway Village Historic District is located within a clearly defined neighborhood of Bridgeport outlined by the boundaries of the original land purchased by the the Bridgeport Housing Corporation in 1916. Distinctive architectural features, including overall building design, slate roofs and brick construction, identify the buildings associated with the Bridgeport Housing Corporation development. Landscape features, such as sidewalks, interior courtyards, and flowering trees, add cohesiveness to the district. The edges of the district are bordered by nineteenth and twentieth century residential and commercial construction.