
United States Department of the Interior National Park Service

# National Register of Historic Places Registration Form

1042



This form is for use in nominating or requesting determinations for individual properties and districts. See instructions in *How to Complete the National Register of Historic Places Registration Form* (National Register Bulletin 16A). Complete each item by marking "x' in the appropriate box or by entering the information requested. If an item does not apply to the property being documented, enter "N/A" for "not applicable." For functions, architectural classification, materials, and areas of significance, enter only categories and subcategories from the instructions. Place additional entries and narrative items on continuation sheets (NPS Form 10-900a). Use a typewriter, word processor, or computer, to complete all items.

1. Name of Property	
historic name St. Christopher's Episcopal Mission	
other name/site number St. Christopher's Mission to the Navajo	
2. Location	
street & town State Highway 163	not for publication
city or town Bluff	
state Utah code UT county San Juan cod	de_037zip code _87401
3. State/Federal Agency Certification	
Signature of certifying official/Title SHPD Date  Utah Division of State History, Office of Historic Preservation  State or Federal agency and bureau  In my opinion, the property  meets does not meet the National Register criticomments.)	teria. (  See continuation sheet for additional
Signature of certifying official/Title Date	OLIBORADE CON
State or Federal agency and bureau	dadin
4. National Park Service Certification I hereby certify that the property is:  See continuation sheet.  determined eligible for the National Register  See continuation sheet.  determined not eligible for the National Register.  removed from the National Register.  other, (explain:)	J. Vivian 11/18/02

Name of Property		City, C	ounty an	d State	
5. Classification					E SUPPLIED
Ownership of Property (check as many boxes as apply)	Category of Property (check only one box)			es within Property sted resources in the co	
public-local	district	Contributir	ng	Noncontributing	
□ private	□ building(s)	3	170	8	buildings
☐ public-State	site	0		0	sites
public-Federal	structure	0			structures
	☐ object		100		objects
		3	N.V.	8	Total
Name of related multiple pro (Enter "N/A" if property is not part of a		Number of co in the Nationa		ing resources prester	eviously listed
N/A			N/A		
6. Function or Use Historic Function (Enter categories from instructions)		(Enter c		s from instructions)	
RELIGION: religious facility, churc	ch school, church-related			ious facility, church sch	ool, church-related
residence		residence	е		
	*				878.8
7. Description Architectural Classification		Materi			
(Enter categories from instructions)				s from instructions)	
LATE 19 <sup>TH</sup> AND EARLY 20 <sup>TH</sup> CEN	NTURY REVIVALS:	foundat	tion _	STONE: sandstone	
Mission/Spanish Colonial Revival		walls	T View	STONE: sandstone	
OTHER: vernacular					
		roof		ASPHALT rolled roo	ofing
		other		WOOD: log vigas	

Bluff vicinity, San Juan County, Utah

See continuation sheet(s) for Section No. 7

St. Christopher's Episcopal Mission

Section No. 7 Page 1

St. Christopher's Mission, Bluff, San Juan County, UT

# **Narrative Description**

The St. Christopher's Mission complex is located two miles east of the town of Bluff, on state highway 163, in southeastern Utah. Part of a 165-acre tract of desert land bounded by the San Juan River to the south and winderoded sandstone bluffs to the north, the historic building complex comprises approximately eight acres. The complex consists of three contributing and eight noncontributing buildings along with various small structures. Across the river, just to the south, is the Navajo reservation. Also located outside the property is a cemetery and a narrow suspension footbridge, still in use, that was built to allow the Navajo children to cross the San Juan River to attend school at the mission.

## Mission House

The primary historic building, the mission house, was constructed c.1943-c.1951. It is located at the far north end of the property and is constructed of local red sandstone in a coursed rubble pattern. The stone for all the buildings was quarried from the bluffs north of the mission. The common room, or central portion, is the remains of an earlier stone house (date unknown, late-19<sup>th</sup> or early-20<sup>th</sup> century). Two wings project to the south on either side of this portion, forming a U-court plan. The west wing (1943) consists of cells that were used by the staff for sleeping quarters and the east wing was partitioned off to serve as a chapel and a temporary clinic until separate buildings could be constructed for these uses. The east wing burned down in 1950 and was immediately rebuilt, being completed in 1951. Constructed in a very simple vernacular Mission style, each of the exterior entryways from the courtyard into the individual rooms features an arched opening. The windows on the outward facing walls are multi-light wooden casements in rectangular openings.

The building features fairly shallow-pitched shed roofs over each of the sections. These are sheathed with boards and covered with asphalt rolled roofing. The entire roof system is supported by structural vigas that project from the stone walls just below the roofline. The common room at the rear of the court is of the same stone construction and has a stone fireplace and chimney that extends above the roof. This rear section has received three additions (dates unknown, but probably not long after the original construction). The first addition is of stone with a shed roof of a slightly flatter pitch than the original portion. This addition extended the rear (north) of the building approximately three feet. To this was added a log addition, which served as a dining room. This extends back another eight feet approximately and is constructed of round logs joined in a saddle-notch fashion; the floor consists of stone slabs. Another addition (c.1963 and remodeled c.1980s) was added to the northwest of the other additions to house a kitchen. This is a fairly large addition of stone construction with a wide, flat-pitched gable roof.

# Other Contributing Buildings

The second historic building is the schoolhouse, which is located directly east of the mission house. The mission started the school in 1944 in an old Civilian Conservation Corps (CCC) shack that they borrowed from

<sup>&</sup>lt;sup>1</sup> H. Baxter Liebler, *Boil My Heart for Me*, (New York: Exposition Press, 1969), p.41. "The Story of St. Christopher's Mission." As told by Father H. Baxter Liebler. Tape transcript, Reel-to-Reel 45, Special Collections & Archives, Merrill Library, Utah State University, 1959. This building is described variously as being either a house or an unfinished trading post.

Section No. 7 Page 2

St. Christopher's Mission, Bluff, San Juan County, UT

the government and had trucked to the mission; this has since been removed from the site. The existing coursed-rubble stone structure was constructed as a replacement in 1951-52. The building is approximately 20 x 60 feet, with seven arched openings on the front and ten windows at the rear. The walls are red sandstone quarried from the bluffs, similar to the mission house. Like the mission house, the school was designed in a vernacular Mission style with a shallow-pitched roof and wide eaves, with vigas projecting just under the roofline. The round-arched windows are open down to ground level and the original French doors have been filled in with plywood and horizontal aluminum sliding windows; this appears to be the only exterior alteration to the building. The rear windows have smaller square openings. The centrally placed entrance vestibule projects outward approximately six feet from the primary structure and has built-in planter boxes on either side. The building is now used as the winter chapel.

The third contributing building is the hospital/clinic, which is located south of the main mission house at the front of the complex. Like the previous buildings, this too is built of coursed-rubble sandstone. The mission offered medical services 1943, using the common room and then the east wing of the mission house. The hospital and clinic building was started in 1951 and the walls were up and roof on by at least 1954, possibly earlier. Because unskilled Navajo labor was employed in its construction and the only money available for materials was through donations,<sup>3</sup> the building proceeded slowly, finally being completed in 1956 (although, according to sources, it was in use prior to its completion). This building was described as having "four patient rooms with two beds in each, an examination room, dispensary, nurse's room, laboratory and utility space."4 The construction, like most of the other buildings is Mission style. The flat roof is of dimensioned lumber and sits over pine-planks on log vigas. Like the other two buildings described, the exterior of the original structure has changed little since its construction. However, there has been an addition of a greenhouse to the south end of the building. The angular addition is twice the height of the clinic and has a geometrical appearance with a steeply pitched overshot shed roof and angled, glazed wall. Although the walls consist mostly of glazing, there are stone knee-walls on the sides. The stone is of a larger size and redder color than the clinic portion. At this time the building is boarded up and not in use and plans are, as costs permit, to remove it and restore the original appearance of the building.

## Noncontributing Buildings and Structures

In addition to the historic buildings in the mission complex there are eight additional buildings and structures, several of which are only a few years from being considered eligible. The earliest is a staff-housing unit located northeast of the hospital/clinic, which is similar to the three historic buildings. It is of coursed-rubble stone construction and is designed in the Mission style with six arched openings that serve as recessed entryways to the apartments. The rear windows have square openings and metal multiple pane casements. The roof is flat

<sup>2</sup> H. Baxter Liebler, "Summary Self Survey Report, St. Christopher's Mission School, Bluff, Utah," unpublished, typed manuscript, 1954,

In a fairly recent, undated letter, Joan Liebler explained the mission's need for donations, "...it should be noted that the Domestic Missions Board of the Episcopal Church did not share Father Liebler's enlightened views on evangelization. They took a very strict view of the conduct of an Indian after conversion. Therefore Father Liebler did not feel justified in asking for financial support from the Church." The mission was thus incorporated as a non-profit organization. Ironically, Liebler was later asked to describe his work at the mission at a meeting in Virginia and many of his ideas were approved by the church and put into practice in other missions.

4Liebler, "Summary Self Survey Report," p.5.

Section No. 7 Page 3

St. Christopher's Mission, Bluff, San Juan County, UT

and has vigas projecting from the stone walls. The building was constructed soon after the hospital was completed in the mid-1950s (the exact date is not known). It was used as additional housing for staff and also for storage. The exterior has not been altered. Currently, the building is used as rental housing.

There are two other houses on the grounds. One, located directly north of the hospital/clinic, was used for the doctor and additional staff. It was constructed in 1958 and is a large, rambling Ranch house, constructed entirely of coursed-rubble sandstone. It is currently used as a vicarage. The other house, located to the west of the building group, was used as a vicarage and is now a residential rental. It dates from c.1960 and is a Ranch house with asbestos-shingle siding and sandstone slab chimney and panel detail.

A number of contemporary-style buildings were constructed on the grounds in the 1970s and 1980s (exact construction dates could not be found for most of these buildings). The building farthest east in the complex is a community center, which is in use by the mission for special activities and workshops. This building is square with a flat roof and is covered in plywood siding; it dates from the late 1970s. Also on the grounds, almost abutting the staff-housing unit at the southeast corner is a hexagonal building with a flat roof, plywood siding and large glazed panels. This building was constructed in the c.1970s and is used as the mission office. The most obvious building, and situated in the center of the complex, is a summer chapel. Somewhat resembling a tall, abstract teepee, the chapel was constructed in the mid 1960s<sup>5</sup> of cedar shakes and aluminum siding and replaced the original log cruciform chapel that was built in 1946 and destroyed by an arson-caused fire in 1964. Just to the east of this is a smaller octagonal building that is used as a sacristy and also more recently as a mission museum and gift shop. It is constructed of long un-coursed ashlar sandstone blocks and was probably built concurrently with the chapel (date unknown). Also on the grounds is a mobile home used as the current Priest's residence.

There are a few small structures<sup>6</sup> in the site that are worth mentioning. The original bell from when the mission was founded is supported under a small juniper-post campanile that sits just north of the sacristy (the bell came from a Pennsylvania Railroad locomotive). Located between the summer chapel and the main mission house is a small monument where Father Liebler's body is interred. The monument consists of the stone alter and statue of the Virgin Mary, both salvaged from the original chapel; a pole and wire fence surrounds the grassy monument area. A wood-frame outhouse, probably dating from the 1930s, was moved to the site in the late c.1940s<sup>9</sup> and is located at the front (south end) of the property in an open parking/camping area. Near the outhouse are what appear to be three small stone and concrete ovens set into the ground. To the north of the outhouse, across the parking circle, is an artesian well that remains a regular source of water for the local Navajo population.

<sup>&</sup>lt;sup>5</sup> Groundbreaking for the chapel was in April 1965 and it was dedicated 25 July 1968.

<sup>&</sup>lt;sup>6</sup> The structures are for the most part too small to count as either contributing or noncontributing and are only mentioned to provide a better description of the site.

<sup>&</sup>lt;sup>7</sup>Liebler, Boil My Heart For Me, p.52.

<sup>&</sup>lt;sup>8</sup> This area is the site of the original chapel that was destroyed by fire; Father Liebler is buried in the area of the north transept. <sup>9</sup>Ibid., p.52.

United States Department of the Interior National Park Service

# National Register of Historic Places Continuation Sheet

Section No. 7 Page 4

St. Christopher's Mission, Bluff, San Juan County, UT

The large site is fairly open and is terminated on the north by a high, wind-carved sandstone ridge, which adds to the austere beauty of the site. Except for Father Liebler's burial site, none of the complex has any lawn or pavement as the sandy hardpan forms a rather flat and maintenance-free surface. Several mature, deciduous trees are scattered throughout the site, providing much needed shade. The mission staff planted the trees when they first settled here to provide shade from the harsh southern Utah sun. The site is set off the road approximately 150 feet and a wood pole and wire fence surrounds the complex of buildings. Separating the complex from the highway is a ditch and a wide sandy area overgrown with deciduous trees. Fields and open land are located both east and west of the complex. The entire site retains a very natural and historic appearance, seeing little change in the past two decades.

St. Christopher's Episcopal Mission Name of Property	Bluff vicinity, San Juan County, Utah City, County and State
8. Description Applicable National Register Criteria (Mark "x" in one or more boxes for the criteria qualifying the property for National Register listing.)	Areas of Significance (enter categories from instructions)
A Property is associated with events that have made a significant contribution to the broad patterns of our history.	RELIGION  ETHNIC HERITAGE/NATIVE AMERICAN
☑ B Property is associated with the lives of persons significant in our past.	HEALTH/MEDICINE
C Property embodies the distinctive characteristics of a type, period, or method of construction or represents the work of a master, or possesses high artistic values, or represents a significant and distinguishable entity whose components lack individual distinction.	SOCIAL HISTORY
D Property has yielded, or is likely to yield, information important in prehistory or history.	Period of Significance 1943-1952
Criteria Considerations (Mark "x" in all the boxes that apply.)	Significant Dates
Property is:	1943, 1944, 1951
A owned by a religious institution or used for religious purposes.	
☐ B removed from its original location.	Significant Persons (Complete if Criterion B is marked above) Rev. H. Baxter Liebler
C a birthplace or grave.	Cultural Affiliation
☐ D a cemetery.	N/A
☐ E a reconstructed building, object, or structure.	
☐ F a commemorative property.	Architect/Builder Builders: Rev. H. Baxter Liebler and various Navajo volunteers
☐ G less than 50 years of age or achieved significance within the past 50 years.	and mission staff
Narrative Statement of Significance (Explain the significance of the property on one or more continuation sheets.)	⊠See continuation sheet(s) for Section No. 8
9. Major Bibliographical References	
<b>Bibliography</b> (Cite the books, articles, and other sources used in preparing this form on one or more co	ntinuation sheets.
Previous documentation on file (NPS):	Primary location of additional data:
□ preliminary determination of individual listing (36	State Historic Preservation Office     Other State agency     Federal agency     Local government     University     Other Name of repository:  Episcopal Diocese of Utah

Section No. 8 Page 1

St. Christopher's Mission, Bluff, San Juan County, UT

## Narrative Statement of Significance

St. Christopher's Mission, located just east of the town of Bluff, Utah, between a high sandstone bluff on the north and the San Juan River on the south, was established in 1943 with the construction of the Mission House and is significant under Criteria A and B. Under Criterion A, the mission is significant as the only Episcopal mission complex covering the 3000 square mile "Utah Strip" of the Navajo reservation. When Father H. Baxter Liebler established the mission in 1943, the conditions in which the Navajo lived in this region were probably the most primitive of any culture in the entire continental United States. Father Liebler was a countering influence that changed these conditions as he introduced education, hygiene, and medical care to this people. Under Criterion B, the mission is significant for its association with Father Liebler, who relinquished his parish in Connecticut in order to establish a mission in one of the most isolated regions of the country. Intrigued since boyhood by the American Indian culture, Father Liebler felt that his religious calling would best be applied in this traditional setting. Instead of insisting the Navajos learn only Anglo culture and worship traditions, Liebler learned Navajo customs and rudimentary language skills and blended the two, becoming more unified with the Navajo people he served. Because of his methods he was befriended and trusted by the people and spent the remainder of his life on or near the reservation. Liebler employed Navajo and other unskilled help in the construction of the earlier buildings of the complex, which are designed in the Mission style (albeit a vernacular interpretation). The mission is unique in Utah as the only historic Episcopal mission to the Native Americans and is an important contributing historic resource in the region.

# History of Bluff, Utah

Bluff City was founded in 1880 by a group of Mormon (Church of Jesus Christ of Latter-day Saints or LDS Church) pioneers who traveled the arduous "Hole-in-the-Rock" Trail (National Register listed 1982) to establish a community on the San Juan River in southeastern Utah. The settlers stopped in what is now Bluff (Bluff Historic District National Register listed 1995) because they were too exhausted to travel the twenty more miles to their intended destination. The settlement of Bluff was laid out in typical Mormon grid fashion, based on church-founder Joseph Smith's Plat of the City of Zion, with the church, school, and co-operative store in the center, surrounded by agricultural fields. Due to the powerful floods of the San Juan River, however, attempts to establish an agricultural base were repeatedly frustrated. Because of this, the settlers turned to raising livestock, which eventually became the primary industry in San Juan County in the late nineteenth and early twentieth centuries. Bluff's transition to a livestock economy ensured the success of the town during the first half of the century. By the middle of the 20th century Bluff had endured declines in population and agricultural activity, and boom-and-bust cycles associated with prospecting, mining, and oil development. Today tourism has become a driving force in the local economy.

Section No. 8 Page 2

St. Christopher's Mission, Bluff, San Juan County, UT

# St. Christopher's Mission

## Establishment of the Mission

H. Baxter Liebler, an Episcopal priest from Old Greenwich Connecticut, came to Bluff in 1943 to establish a mission to the Navajos, which he named St. Christopher's Mission. It is located on 165.5 acres of desert land three miles east of Bluff. The southern boundary of the property ends at the highway, across which is the boundary of the Navajo Reservation; the northern part of the mission expands into the red rock bluffs behind the mission. When Father Liebler arrived in Bluff, there were no missions, no schools, and no medical or hospital facilities for the Navajos living in the barren and remote Utah section of the reservation. Less then one hundred miles of road served 75,000 Navajos scattered across an expanse the size of West Virginia. Mormon settlers, the only people besides the Navajo who lived in the area, made minor attempts to proselytize the Navajos but otherwise led separate lives.

In these somewhat primitive economic and political conditions, Father Liebler arrived and created a mission on the frontier. No doctor or dentist apparently served the town of Bluff in the early 1940s. The one room schoolhouse in town faced the prospect of closing for lack of a teacher. People nearby had access to one single phone in a town that was little more than a simple cluster of dwellings around a gas station and grocery store. Coming from a heavily populated east-coast community, Father Liebler could not have found more dissimilar conditions in which to establish the mission. The first thing Father Liebler and those whom assisted him did when they arrived at the future site of the mission was to plant a garden. It became a symbol of two things, first to show that they were self-sufficient and second to show their determination to stay. They also built a stone church alter, which Father Liebler felt symbolized their desire to unify with the people and the land.

Five other volunteers arrived at Bluff with Father Liebler. They lived in tents for the better part of a year while they worked on the construction of the mission house. They had no architectural advice, but starting with the remains of an old house/trading post they, along with some Navajo helpers, erected the mission building. By the end of the first year the mission was becoming well established, for they had secured a well as a source of water, Father Liebler had become fairly fluent in the Navajo language, and they were now able to provide basic medical assistance to the Navajos.

The first volunteers to join the mission were Helen Sturges, a trained social worker who also acted as teacher at the mission, Brother Michael, Esther Bacon, a nurse, and Catherine Lucas who was "handy with throwing rocks around and doing physical work." Father Liebler's wife Francis also came, but later retired to Florida. Soon after, Brother Juniper arrived. A few years later arrived Catherine Pickett, who would spend the next twenty years working in the medical clinic, and Joan Eskell, who served as secretary for the mission and would later become Father Liebler's second wife. 12

<sup>11</sup> Utah State Historical Society and California State University, Fullerton Oral History Project Southeastern Utah Project. St. Christopher's Mission, Bluff, Utah O.H. 782-B O.H.-00,261 USHS Lib The Reverend Father H. Baxter Liebler, Interviewed by Daniel B. Kelly, June 27, 1972, Page 18.

<sup>12</sup> Father Liebler's first wife, Francis, never divorced him although she left the mission for Florida c.1945 and lived there until she died in the c. early 1970s. Following her death, Liebler married Joan Eskell; this enabled her to care for him without the possibility of scandal.

<sup>10</sup> St. Christopher is the patron saint of Earthly travelers.

Section No. 8 Page 3

St. Christopher's Mission, Bluff, San Juan County, UT

## Education

The school was started a year after the mission was established. For several years the school was held in a portable shack that was moved to the site. The children squatted on the floor and magazines were used both for desks and textbooks. The idea for the school came from the Navajos themselves. Father Liebler described the school as follows:

"St. Christopher's Mission is the only school in the area the size of Long Island for 1,500 Navajos living in the central part of the Utah strip of the Navajo Reservation. It is here that many Navajos are learning to speak their first words of English, to understand simple arithmetic, to read and write in their own language. Entire families come to school shy and hesitant, but eager for education. The aim of the school is to educate a few individuals to become leaders and intelligent workers for the Navajo people."

"The school has been held in a three room stone building since 1952 that houses the classes, school equipment, a library, and sound movie pictures projector used for weekly programs for Navajos and white schools of Bluff. The stone building is approximately 20 x 60 with large blackboards and good light from seven French doors and ten windows. It could be divided into four rooms, and has shelves for a fair sized library. The roof is supported by vigas and is well insulated. Artesian well water is piped to the school and there are coal stoves in each room so that school lunches may eventually be served in the school building. Outdoor toilet facilities are still in use, and the children use the mission shower." <sup>13</sup>

The school averaged from thirty to forty students annually. Daily lunches were provided and in the afternoon children were taught the crafts of silversmithing, weaving, and beadwork. Delousing was a weekly program at the school, with materials and instructions for delousing in the hogans. The care of hair, hands, and nose was taught, and prevention of tuberculosis (the number one cause of death among the Navajos during this time) and diarrhea, danger from flies, care of baby's milk, cooling by evaporation, and other matters practical to hogan living were emphasized.

The mission awarded scholarships to special children to provide an opportunity for higher education. After the age of fourteen the children were encouraged to attend federally funded schools for more advanced education. There was a great language problem as English was not well known to this group of Navajos in 1943, so the mission provided the children the opportunity to learn to read and write in English before they advanced to the federal schools. After several years the school building was no longer needed because the state began providing public school service, so it put in use as the winter chapel for the mission.

### Health

Medical assistance to the Navajos began with the founding of the mission in July of 1943. Navajo patronage of

<sup>&</sup>lt;sup>13</sup> H. Baxter Liebler, "Summary Self Survey Report", pp.1-2.

Section No. 8 Page 4

St. Christopher's Mission, Bluff, San Juan County, UT

the clinic increased gradually as their confidence in modern medical practices grew. Most of the Navajos of the area had never seen a real doctor. By contemporary standards, however, the clinic was still quite primitive. During the first six years a corner cupboard in the common room of the main mission house served as a clinic. In June of 1949, Catherine Pickett joined the staff as the first full time clinic worker. Prior to this date any member of the staff who could find the time did what they could for the sick Navajos who sought medical attention.

In May 1950, a room in the east wing of the mission house became the official clinic. Tragically, seven weeks later a fire totally destroyed this wing; the clinic and all medical supplies were lost. This wing was quickly rebuilt, but subsequently, construction began on a separate hospital/clinic building in 1951. This building took shape slowly because its construction relied on donations from church members and it was not completed until 1956. However, it was actually put into use once the roof was put on approximately two years earlier.

The clinic averaged nearly three hundred outpatients a month and the hospital beds were always occupied. During the years that the mission ran the hospital, there are estimates of five hundred Navajo births at the clinic. "The patients come from a very wide-spread area, many traveling as much as 40 miles by truck or wagon. Those who come from the south side of the San Juan River must either forge [sic] the river on foot or by horse, or go many miles around to the bridge. Patients come to the clinic regularly from as far as Aneth, Utah, in the east, and as far west as Monument Valley, Utah." Liebler and his staff would also often travel throughout the region in a donated WWII-surplus jeep providing spiritual and medical attention to the isolated Navajo families.

St. Christopher's Mission was the first medical facility to treat tuberculosis among the Navajos in Utah. At the time, the disease was in epidemic proportions. When necessary the mission assisted the Indian Service with immunizations. Minor eye, ear, nose and throat problems were treated; measles and pneumonia cases were also commonly treated. In 1974, Father Liebler was honored by the State of Utah with its Award of Merit "for long, dedicated service devoted to providing health services to the Navajo Indian community of Utah." <sup>15</sup>

Much more that just providing Christian spiritual direction for the Navajo in the Utah section of the reservation, Father Liebler established practices that were necessary for the health maintenance and educational instruction of this people. The nearest community of any size to this portion of Navajoland was Monticello, Utah, fifty miles to the north and most of the people had never visited the city nor were they accustomed to the mainstream culture, such as it was in this isolated section of the state.

#### Father H. Baxter Liebler

Harold Baxter Liebler was born in Brooklyn, New York, November 26, 1889. His family moved to New York City some years later and around 1903 they moved to Connecticut. Liebler attended Adelphi Academy and Horace Mann Elementary and High School. He received his B.A. in 1911 from Columbia College, and

\_

<sup>14</sup> Ibid., p.9

<sup>15</sup> H. Baxter Liebler, Boil My Heart for Me, afterward.

Section No. 8 Page 5

St. Christopher's Mission, Bluff, San Juan County, UT

graduated from Nashotah House (a theological school) in 1914. Liebler received his B.D. in 1915, and was ordained a deacon February 24, 1914. He became a priest of the Episcopal Church October 4, 1914.

His first assignment was rectorship of St. Matthias' Church, Waukesha, Wisconsin. Returning to the East he served as curate in St. Luke's Chapel of Trinity Parish, New York, slightly more then a year, and in 1918 became Rector of St. Paul's Church, Riverside, Connecticut. In 1925 he became priest in charge and later Rector of the Old Greenwich parish, St. Savior's, which he continued to serve for a total of 25 years.

"A boyhood interest in the American Indian developed into what was first a purely academic interest along more scientific lines, and after a vacation trip through the Southwest there began to dawn upon him a sense of vocation to do Indian work. A number of such vacation expeditions, searching for a tribe or group as yet untouched by any missionary activity, ended in 1942 when, with a pack burro and a pony he surveyed the Navajo Reservation in southern Utah. Appealing to the Bishop of the Missionary District of Utah for permission to establish a volunteer mission at or near Bluff, Utah which should be staffed by unpaid volunteers and supported independently, he received the blessing of Dr. Moulton and in 1943 founded St. Christopher's Mission." <sup>16</sup>

St. Christopher's Mission was unique among Indian missions at that period of history. Because Father Liebler believed in "complete respect for, not mere toleration for, but a respect for the Navajo religion." He believed that religion, education, and healing should go together. "Navajo religion is essentially a healing religion. Therefore we not only did not discourage participation in Navajo ceremonies and rituals, but even participated at times." The popular belief at that time was to try and "take the Indian out of the Indian" They were discouraged from speaking in their native tongues at the Federal Indian Schools and the hair of the boys was cut short.

Father Liebler grew his hair long and wore it tied in back like many Navajo men still wear their hair today. The Navajo name for Father Liebler was "The One With Long Hair Who Drags His Robe Around," or "Long Hair" for short. In Liebler's book about the mission, *Boil My Heart For Me*, Mark Maryboy, (a Navajo whom attended the mission school and is currently a county commissioner in San Juan County) in a forward quote wrote, "Father Liebler was called "Long Hair" by my people. As we watched him in church, we heard him talk and sing in the Navajo language, which we understood clearly. He was one of the kindest men I have ever known." <sup>20</sup>

Because of the remoteness of the mission and the uniqueness of the purpose, Liebler was constantly seeking donations of money and equipment to improve the facilities and provide greater service to the Navajo people. By acquiring Navajo and other volunteers and putting all his staff to work laboring in the construction of

19 Ibid.

<sup>&</sup>lt;sup>16</sup> Biographical Data Request, H. Baxter Liebler, Episcopal Diocese of Utah Archives, 25 November 1959.

<sup>&</sup>lt;sup>17</sup> The Story of St. Christopher's Mission," as told by Father H. Baxter Liebler, Tape transcript, Reel-to-Reel 45, Special Collections & Archives, Merrill Library, Utah State University, 1959.

<sup>18</sup> Ibid.

<sup>&</sup>lt;sup>20</sup> H. Baxter Liebler, Boil My Heart for Me, p.V.

Section No. 8 Page 6

St. Christopher's Mission, Bluff, San Juan County, UT

buildings, he was able to assemble a basic mission complex to meet these requirements. What could have taken perhaps five to ten years to construct, took nearly twenty because of the lack of resources and funding. Nevertheless, Liebler persevered and found ways to make due with the conditions at hand, completing a complex that benefited the local Navajo greatly.

Along with trying to construct and maintain the complex of buildings that make up the mission, Liebler had to concentrate his energy on his priestly duties of providing spiritual welfare to the surrounding Navajo population. This meant often traveling for days at a time to satellite missions at Montezuma Creek and Monument Valley and to remote Navajo families. He adjusted his schedule frequently to meet the needs of the families to which he attended. The conception of time for the Navajo was different from that of mainstream America and Liebler and his staff had to adjust to this way of living. Along with his travels around the region he held his weekly church meetings at the chapel and also performed marriages and family counseling. He also held annual Christmas celebrations where many of the families would camp at the site; eat meals provided by the mission and receive donated gifts of toys and clothing.

Father H. Baxter Liebler officially retired from St. Christopher's Mission in 1966. However, he did not officially "retire" from his service. He moved to Monument Valley and continued serving there for another sixteen years until his death in November 1982. At the graveside service, approximately 300 mourners followed the procession to his burial spot on the grounds of the mission – the site of the original chapel that had burned down nearly two decades earlier. The stone alter and the "Madonna of the Navajo" that were saved from the original chapel that burned now overlook the grave site.

The mission complex, while still in use, does not play the primary role it once used to. The various services provided by the mission were eventually taken over by tribal, federal, and state government offices, leaving the mission to perform ecclesiastical services. The site is much quieter now than it was when Father Liebler oversaw the complex. St. Christopher's Mission is now part of The Episcopal Church In Navajoland, a diocese that belongs to and is managed by the Navajos.

#### Architecture

The architectural style implemented in the early buildings of the mission is not entirely unique, but in its context it is somewhat unique for Utah. The early buildings (the main mission house, the school, the hospital/clinic, and the later staff housing) were designed in a simple, vernacular version of the Mission style. However, for the most part, this style was only popular from c.1905 up to the early 1930s, and was never that common in the state. <sup>21</sup> The significance lies partly in the late implementation of the Mission style, which Liebler and his staff chose as a symbol for the church. From the 1943-51 mission house, to the 1951-56 hospital/clinic (and even the later, c.1956 staff-housing unit), there are no other known Mission-style buildings in Utah that were built this late in the century.

<sup>&</sup>lt;sup>21</sup> There are only 68 recorded examples of the Mission style in the Utah SHPO database; of those only approximately 20 retain their architectural integrity.

Section No. 8 Page 7

St. Christopher's Mission, Bluff, San Juan County, UT

It is interesting that the Mission style would be chosen, since most other historic Episcopal Church buildings in Utah were constructed in a Gothic style. The Spanish missions that were established in the seventeenth and eighteenth centuries in the southwestern United States and up through California never made it as far north as Utah, although expeditions were carried out here. The architecture of these missions implemented the Spanish Colonial and other related Spanish styles. One possibility for Liebler's choice of the Mission style was that his background was "high church" or Anglo-Catholic and was therefore inclined to Catholic style and practice. 22 The Mission and other Spanish styles became quite popular for all types of buildings beginning in the latter decades of the 19th century (this in spite of two wars in that decade in which Spain was the enemy of the United States).<sup>23</sup> Most of the examples in Utah are small, residential buildings, although there are a few larger commercial examples.

Probably the most prominent reason for Father Liebler's choice was the simplicity of design. Because Liebler himself, along with whomever he could coax to help, would be constructing the mission buildings, ease of assembly and availability of materials was the guiding principle. Stone was by far the most available material and primarily required only a strong back to lift and position. Since the blocks were randomly sized and not precisely fashioned, masons could be trained quickly. Reference is made of two Navajo stonemasons by name, Tom Mustache and Shoodi. In an undated interview, Liebler explains the learning process of those he hired to construct the various buildings: "...the majority of the actual manual work on it [the hospital] were Navahoe [sic] Indians. Some of them had never... laid one stone upon another.... None of them had ever worked in cement...and yet some of them have become rather expert plasterers, carpenters, cabinet makers, as a result of the work that we have been able to give them...,"24

Perhaps Liebler also felt that the simple square forms and round arches would blend in better with the desert landscape and sandstone bluffs as well. Liebler describes the clinic building as "...a low flat building which blends in with the scenery. It is not an eyesore. It seems really to belong there because, of course, the stone from which it is built is the stone that nature has exposed there."25 Prior to deciding to use stone, the mission staff experimented with adobe bricks, a common building material throughout the state during the settlement era. But when it became obvious that making the bricks would be quite labor intensive, Liebler meditatively pronounced, "Centuries ago, God made mud into rock for us and tons of it lie here waiting for us to use."26 When they started to gather red sandstone rocks a local pointed out the fact that the red sandstone would disintegrate as quickly as would a pile of salt and that they should use the white sandstone.<sup>27</sup>

The historic buildings of St. Christopher's Mission appear as though they have been here much longer than fifty or sixty years. They still retain their architectural integrity, contributing a unique chapter to the history of San Juan County in southeastern Utah.

27 Ibid., p.42.

<sup>&</sup>lt;sup>22</sup> This information was provided by Ian Corbett, current vicar at St. Christopher's.

<sup>&</sup>lt;sup>23</sup> Alan Gowans, *The Comfortable House*, (Cambridge, MA: the MIT Press, 1986), pp. 106-110.

The Hospital Built by Faith," as told by Father H. Baxter Liebler, (Tape transcript, Reel-to-Reel 165, Special Collections & Archives, Merrill Library, Utah State University, 1959), p.5.

<sup>&</sup>lt;sup>25</sup> Ibid., p.5. <sup>26</sup> Liebler, Boil My Heart For Me, p.41.

Section No. 9 Page 1

St. Christopher's Mission, Bluff, San Juan County, UT

# **Bibliography**

- Biographical Data Request for H. Baxter Liebler, Episcopal Diocese of Utah Archives, November 12, 1959.
- Carter, Thomas and Peter Goss. *Utah's Historic Architecture*, 1847-1940: A Guide. Salt Lake City, UT: University of Utah Graduate School of Architecture and Utah State Historical Society, 1991.
- Gowans, Alan. The Comfortable House: North American Suburban Architecture, 1890-1930. Cambridge, MA: The MIT Press, 1986.
- Liebler, H. Baxter. Boil My Heart For Me. New York: Exposition Press, 1969.
- . "The Social and Cultural Patterns of the Navajo Indians." *Utah Historical Quarterly, Vol. XXX, No. 4.* Utah State Historical Society, Fall, 1962.
- \_\_\_\_\_\_. "Summary Self Survey Report, St. Christopher's Mission School, Bluff, Utah." Unpublished, typed manuscript, 1954.
- Liebler, Joan E. Undated (c.2000) letter.
- McAlester, Virginia & Lee. A Field Guide to American Houses. New York: Alfred A. Knopf, 1984.
- McPherson, Robert S., "'He Stood for Us Strongly': Father H. Baxter Liebler's Mission to the Navajo."

  American Indian Culture and Research Journal 23:2. 1999.
- San Juan Record. November 21, 1982, p.16; November 24, 1982, p.4.
- "The Hospital Built By Faith." As told by Father H. Baxter Liebler. Tape transcript, Reel-to-Reel 165, Special Collections & Archives, Merrill Library, Utah State University, 1959.
- "The Story of St. Christopher's Mission." As told by Father H. Baxter Liebler. Tape transcript, Reel-to-Reel 45, Special Collections & Archives, Merrill Library, Utah State University, 1959.
- "The Southwest Indian Mission, Inc." Pamphlet produced by the Southwest Indian Mission, c.1945?
- Utah State Historical Society and California State University, Fullerton Oral History Project Southeastern Utah Project. St. Christopher's Mission, Bluff, Utah, O.H. 782-B O.H.-00,261 USHS Lib. The Reverend Father H. Baxter Liebler, Interviewed by Daniel B. Kelly June 27<sup>th</sup>, 1972.

St. Christopher's Episcopal Mission Name of Property	Bluff vicinity, San Juan County, Utah City, County and State
10. Geographical Data	
Acreage of Property approx. 8 acres	
UTM References (Place additional boundaries of the property on a continuation sheet.)	
1 <u>1/2</u> <u>6/3/1/7/6/0</u> <u>4/1/2/7/3/2/0</u> <u>Northing</u>	2 / Zone Easting   / / / / / Northing
3 / Zone Easting / / / / / / Northing	4 1 Zone Easting IIII
SWt 1/4 of the SW 1/4 of Sect. 21; Lot 4 and the NW 1/4	(E 1/2 of the SE 1/4 of the SE 1/4 of Sect. 20; the W 1/2 of the of the NW 1/4 of Sect. 28; and lots 1, 2, and 5 of Sect. 29, T40S, and used for grazing sheep.
R22E, Salt Lake Meridian), most of this is open desert la Property Tax No. 40522E209000, 40522E216000, 40522E2  Boundary Justification (Explain why the boundaries were selected.) The boundaries are those that were historically and cont  11. Form Prepared By	90000, 40522E283000
Property Tax No. 40522E209000, 40522E216000, 40522E2 <b>Boundary</b> Justification (Explain why the boundaries were selected.)  The boundaries are those that were historically and cont	90000, 40522E283000  inue to be associated with the property.  See continuation sheet(s) for Section No. 10
Property Tax No. 40522E209000, 40522E216000, 40522E2  Boundary Justification (Explain why the boundaries were selected.) The boundaries are those that were historically and cont  11. Form Prepared By	90000, 40522E283000  inue to be associated with the property.  See continuation sheet(s) for Section No. 10
Property Tax No. 40522E209000, 40522E216000, 40522E2  Boundary Justification (Explain why the boundaries were selected.) The boundaries are those that were historically and cont  11. Form Prepared By  name/title Geraldean Meyer and J. Cory Jensen (Utal	90000, 40522E283000 inue to be associated with the property.  See continuation sheet(s) for Section No. 10  h SHPO Staff)
Property Tax No. 40522E209000, 40522E216000, 40522E2  Boundary Justification (Explain why the boundaries were selected.) The boundaries are those that were historically and cont  11. Form Prepared By  name/titleGeraldean Meyer and J. Cory Jensen (Utal organization	90000, 40522E283000  inue to be associated with the property.  See continuation sheet(s) for Section No. 10  h SHPO Staff)  date May 23, 2002
Property Tax No. 40522E209000, 40522E216000, 40522E2  Boundary Justification (Explain why the boundaries were selected.) The boundaries are those that were historically and cont  11. Form Prepared By  name/title Geraldean Meyer and J. Cory Jensen (Utal organization street & number 170 Lower Evergreen Drive	90000, 40522E283000  inue to be associated with the property.  See continuation sheet(s) for Section No. 10  h SHPO Staff)  date May 23, 2002 telephone 435/645-7490
Property Tax No. 40522E209000, 40522E216000, 40522E2  Boundary Justification (Explain why the boundaries were selected.) The boundaries are those that were historically and cont  11. Form Prepared By  name/title Geraldean Meyer and J. Cory Jensen (Utal organization street & number 170 Lower Evergreen Drive city or town Park City  Additional Documentation	g the property's location.  g the property's location. s having large acreage or numerous resources. raphs of the property.    90000, 40522E283000     See continuation sheet(s) for Section No. 10     A SHPO Staff)     date May 23, 2002     telephone 435/645-7490     state UT
Boundary Justification (Explain why the boundaries were selected.) The boundaries are those that were historically and cont  11. Form Prepared By  name/title Geraldean Meyer and J. Cory Jensen (Utal organization street & number170 Lower Evergreen Drive city or town Park City  Additional Documentation Submit the following items with the completed form:  Continuation Sheets  Maps A USGS map (7.5 or 15 minute series) indicating A Sketch map for historic districts and propertie Photographs: Representative black and white photog	g the property's location. s having large acreage or numerous resources. raphs of the property.  ginue to be associated with the property.  See continuation sheet(s) for Section No. 10  date May 23, 2002  telephone 435/645-7490  state UT zip code 84098
Boundary Justification (Explain why the boundaries were selected.) The boundaries are those that were historically and cont  11. Form Prepared By  name/title Geraldean Meyer and J. Cory Jensen (Utal organization street & number 170 Lower Evergreen Drive city or town Park City  Additional Documentation Submit the following items with the completed form:  Continuation Sheets  Maps A USGS map (7.5 or 15 minute series) indicating A Sketch map for historic districts and propertie Photographs: Representative black and white photog Additional items: (Check with the SHPO or FPO for any Property Owner	g the property's location. s having large acreage or numerous resources. raphs of the property.  ginue to be associated with the property.  See continuation sheet(s) for Section No. 10  date May 23, 2002  telephone 435/645-7490  state UT zip code 84098

Paperwork Reduction Act Statement: This information is being collected for applications to the National Register of Historic Places to nominate properties for listing or determine eligibility for listing, to list properties, and to amend existing listings. Response to this request is required to obtain a benefit in accordance with the National Historic Preservation Act, as amended (16 U.S.C. 470 et seq.).

Estimated Burden Statement: Public reporting burden for this form is estimated to average 18.1 hours per response including time for reviewing instructions, gathering and maintaining data, and completing and reviewing the form. Direct comments regarding this burden estimate or any aspect of this form to the Chief, Administrative Services Division, National Park Service, P.O. Box 37127, Washington, DC 20013-7127; and the Office of Management and Budget, Paperwork Reductions Projects (1024-0018), Washington, DC 20503.

Section No. PHOTOS Page 1

St. Christopher's Mission, Bluff, San Juan County, UT

### **Common Label Information:**

- 1. St. Christopher's Mission
- 2. Bluff, San Juan County, Utah
- 3. Photographer: Cory Jensen
- 4. Date: February 2002
- Negative on file at Utah SHPO.

### Photo No. 1:

South & east elevations of the mission house. Camera facing northwest.

#### Photo No. 2:

6. North & east elevations of mission house rear additions. Camera facing southwest.

## Photo No. 3:

East elevation of mission house rear additions. Camera facing west.

### Photo No. 4:

West elevation of mission house. Camera facing northeast.

# Photo No. 5:

Center court detail of mission house. Camera facing north.

## Photo No. 6:

Court wall detail of mission house. Camera facing southwest.

### Photo No. 7:

Interior of mission house center section. Camera facing south.

## Photo No. 8:

6. Interior of mission house center section. Camera facing northwest.

### Photo No. 9:

6. Interior of mission house rear section. Camera facing northeast.

### Photo No. 10:

6. South elevation of school building. Camera facing north.

### Photo No. 11:

6. South & east elevations of school building. Camera facing northwest.

Section No. PHOTOS Page 2

St. Christopher's Mission, Bluff, San Juan County, UT

## Photo No. 12:

6. North & east elevations of school building. Camera facing southwest.

### Photo No. 13:

6. South & east elevations of clinic building. Camera facing northwest.

### Photo No. 14:

6. North & east elevations of clinic building. Camera facing southwest.

## Photo No. 15:

6. North & east elevations of staff housing & mission office buildings. Camera facing southwest.

# Photo No. 16:

6. South & west elevations of staff housing & mission office buildings. Camera facing northeast.

#### Photo No. 17:

6. South & east elevations of vicarage. Camera facing northwest.

#### Photo No. 18:

6. North & east elevations of priest's residence. Camera facing southwest.

## Photo No. 19:

South & east elevations of caretaker's residence. Camera facing southwest.

### Photo No. 20:

6. South & east elevations of summer chapel & sacristy. Camera facing southwest.

### Photo No. 21:

North elevations of campanile. Camera facing south.

## Photo No. 22:

6. Father Liebler's burial site with alter and statue of Virgin. Camera facing southwest.

## Photo No. 23:

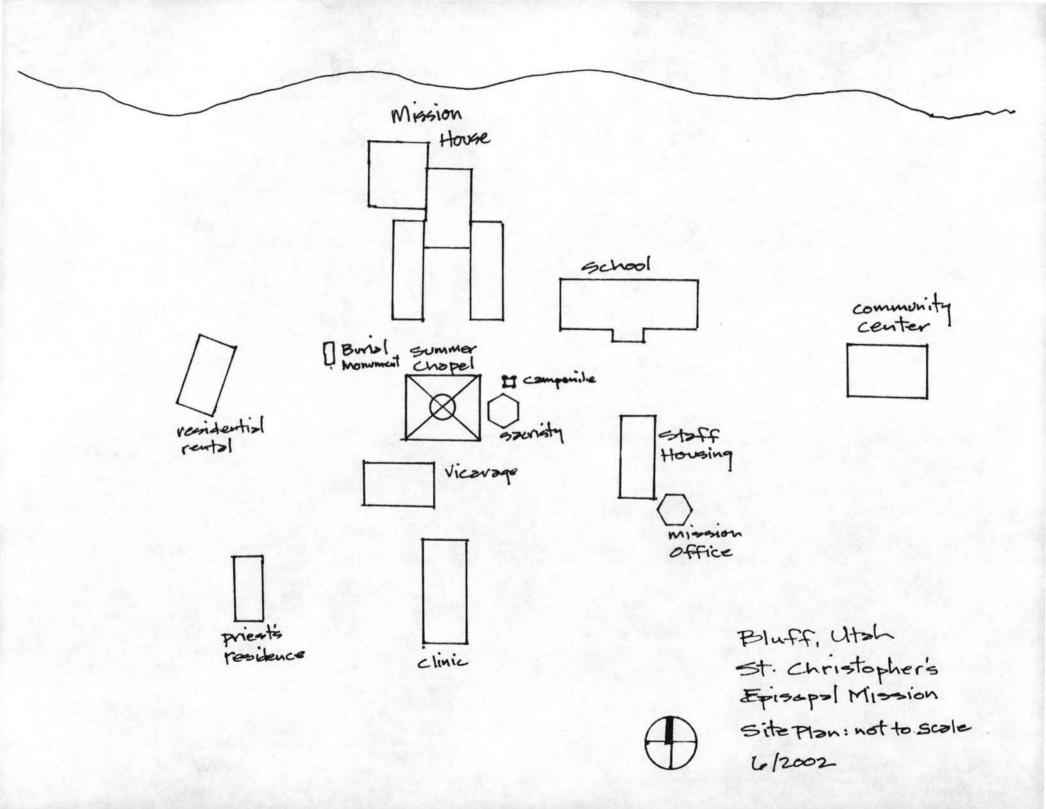
6. South & west elevations of community center. Camera facing northeast.

### Photo No. 24:

6. South elevation of mission office. Camera facing northwest.

### Photo No. 25:

6. Stone oven. Camera facing northeast.



P.4



20593

Father Liebler's mission at Bluff, Utah during construction St. Christopher's Missian

4×5



The High Altar, St. Christopher's Mission, Bluff, Utah

Eventery: The mission used in "The Peoples of What" (1976)


6846

L×5

NEGATIVE AVAILABLE

property of an experience of the state of the state of the

6848



Helen Sturges has pupils from 6 to 75 years old. A lesson in Navaho appears on the black-board showing the many accented letter found in that very difficult language.
Old schoolhouse, 1944 at the St. Christopher's Mission, Bluff, Utah.
Photo by: Geo.W.Thompson, Albuquerque, N.M.
Courtesy: St. Christopher's Mission.

6848

4×5

**NEGATIVE AVAILABLE** 



DB

Total to the sales helder 194-

+) al most hors

Left to right: Rev. Joseph Hogben,
Rev. H. Baxter Liebler, Rt. Rev. Stephen C. Clark, Sixth Episcopal Bishop
of Utah, Rev. William H. Wolfe. At
St. Elizabeth's Mission, Whiterocks,
1947. May 21,1948.
Courtesy: James Beless.

6833

4 x5

NEGATIVE AVAILABLE



St. Christopheis Egiscopal Micrion Eduff, Son Juan Co., UT



2) it. Christopher's Episcopal Minsion Gluff, San Juan Co., UT



3) est. Christopher's Episcopal Mission Druft, San Juan Co., UT



of anistopher's Episcopal Mission Bluff, Songwan Co., UT

300



(5) St. Christopher's Exiscopal Mission Bluff, San Juan Co., UT



(6) St. Christopher's Episcopal Mission Bluff, San Juan Co., UT



7) St. Christopheis Episcopal Mission Bloff, San Juan Co., UT



3) St. Christopher's Episcopal Mission Bluff, San Juan Co., UT



9 St. Christopher's Episcopal Mission Bluff, SanJuan Co., UT



5 St- Christopher's Episcopal Mission Bluff, San Juan Co., UT

T 798



St. Christopher's Episcopal mission Bluff, San Juan Co., UT



St. Christopher's Episcopal Mission Gluff, San Juan Co., UT



13) St. Christopher's Exiscopal Mission Bluff, San Juan Co., UT

5 798



St. Christopheis Mission Bluff, Son Juan Co., UT



(5) St. Christopher's Episcopel Mission Estuff, San Jean Co., UT

23 71-85 MMNN-11A- 79

NEEK.



(16) St. Christopher's Episcopal Mission Bluff, San Juan Co., UT



17) St. Christopher's Episcopal Wission Pruff, Sanfuan Co., UT



(8) St. Christopheis Episcopal Mission Bluff, San Juan Co., UT



19 St. Christophers Episcopal Wission Bruff, San Juan Co., UT



20 St. Christopheis Exiscopal Mission Bluff, San Juan Co., UT



2) St. Christopheis Episcopal Mission Bluff, San Juan Co., UT



St. Christopheis Episcopal Minsion Eluff, Can Juan, Co., UT



23) St. Christopher's Episcopal Mission Bluff, San Juan Co, UT

NN-199-798



ZA St. Christopher's Episcopal Mission Hull, Son Juan Co., UT



25 St. Christophers Episcopal Mission Bluff, Son Juan Ca, UT

verified or supplemented in 1986

# National Register of Historic Places

## Note to the record

Additional Documentation: 2014

United States Department of the Interior National Park Service

02001042

**National Register of Historic Places Registration Form** 

This form is for use in nominating or requesting determinations for individual p	roperties and districts. See instructions in National Register 280
Bulletin, How to Complete the National Register of Historic Places Registration documented, enter "N/A" for "not applicable." For functions, architectural cla	on Form. If any item does not apply to the property being
categories and subcategories from the instructions.	MAY 2 2 2014
1 Name of Dyanauty	NAT REGISTED OF MOTOR
<ol> <li>Name of Property         Historic name:St. Christopher's Episcopal Missi     </li> </ol>	NAT. REGISTER OF HISTORIC PLAN
Other names/site number: St. Christopher's Missio	on (additional documentation)
Name of related multiple property listing:	110 110 110 110 110 110 110 110 110 110
(Enter "N/A" if property is not part of a multiple pro	operty listing
2. Location	
Street & number: _State Highway 163	
City or town: Bluff State: UT	County: San Juan
Not For Publication: Vicinity: X	
3. State/Federal Agency Certification	
As the designated authority under the National History	oric Preservation Act, as amended,
I hereby certify that this nomination request the documentation standards for registering properti Places and meets the procedural and professional re-	es in the National Register of Historic
In my opinion, the property X meets does recommend that this property be considered significally level(s) of significance:	
national X statewideloc Applicable National Register Criteria:	cal
$\underline{X}A$ $\underline{X}B$ $\underline{X}C$ $\underline{D}$	
P. GAMBOURSON	puid 29, 2014
Signature of certifying official/Title:	Date
Utah Division of State History/Office of History	ric Preservation
State or Federal agency/bureau or Tribal Gov	vernment
In my opinion, the property meets does	not meet the National Register criteria.
Signature of commenting official:	Date
Title:	State or Federal agency/bureau or Tribal Government

United States Department of the Interior National Park Service / National Register of Historic Places Registration Form NPS Form 10-900 OMB No. 1024-0018 St. Christopher's Mission to the Navajo (additional documentation)

Name of Property San Juan County, Utah

County and State

4 No. 1D 1 C 1 C 1 C 1 C
4. National Park Service Certification
I hereby certify that this property is:
entered in the National Register
determined eligible for the National Register
determined not eligible for the National Register
removed from the National Bocumentation Approved
✓ other (explain:)
Joy Esson H. Boall 7.7.14 Signature of the Keeper Date of Action
5. Classification
Ownership of Property
(Check as many boxes as apply.)
Private: x
Public – Local
Public – State
Public – Federal
Category of Property
(Check only one box.)
Building(s)
District
Site
Structure
Object

United States Department of the Interior National Park Service / National Register of Historic Places Registration Form NPS Form 10-900 OMB No. 1024-0018

Christopher's Mission to the Navajo (additional ocumentation)		San Juan County, Utah
ame of Property	_	County and State
Number of Resources within Property	<b>5</b> 7	
(Do not include previously listed resour		
Contributing	Noncontributing	
7	3	buildings
		sites
	1	structures
		objects
7	4	Total
Number of contributing resources previous	ouely listed in the No	tional Pagistar 3
6. Function or Use Historic Functions (Enter categories from instructions.) RELIGION: religious facility, church s HEALTH CARE: clinic	school, church-related	d residence_
<b>Current Functions</b>		
(Enter categories from instructions.)		
RELIGION: religious facility, church s	school, church-related	d residence

National Park Service / National Register of Historic Places Registration Form OMB No. 1024-0018

San Juan County, Utah documentation)
Name of Property

7. Description

Architectural Classification
(Enter categories from instructions.)
LATE 19TH AND EARLY 20TH CENTURY REVIVALS:
Mission/Spanish Colonial Revival
MODERN MOVEMENT: Ranch Style, Other

**Materials:** (enter categories from instructions.)

Principal exterior materials of the property: <u>STONE</u>: <u>sandstone</u>, <u>WOOD</u>, <u>WOOD</u>: <u>shingle</u>; <u>METAL</u>: aluminum

#### **Narrative Description**

United States Department of the Interior

(Describe the historic and current physical appearance and condition of the property. Describe contributing and noncontributing resources if applicable. Begin with **a summary paragraph** that briefly describes the general characteristics of the property, such as its location, type, style, method of construction, setting, size, and significant features. Indicate whether the property has historic integrity.)

#### **Summary Paragraph**

The original nomination for St. Christopher's Episcopal Mission (NRIS #02001042) noted three buildings in the complex that were found to be contributing: the main mission office (photos 20-31), the school (photos 33-35) and the hospital/clinic (photos 1-5). With this amendment, an additional four previously non-contributing buildings are now considered contributing to the complex: the staff housing building,

United States Department of the Interior
National Park Service / National Register of Historic Places Registration Form
NPS Form 10-900
OMB No. 1024-0018

St. Christopher's Mission to the Navajo (additional	
documentation)	
Name of Property	

San Juan County, Utah

County and State

the primary residence, the summer chapel and the sacristy. The other buildings in the original nomination not noted here continue to be non-contributing. There have also been some other additions and demolitions in the complex over the past decade which are noted below. Because of the primitive and expedient nature of the construction and management of the mission, record keeping has been somewhat vague. Because of this, it is difficult to pinpoint some construction dates, and most are approximate within a couple of years.

## Narrative Description Contributing Buildings

#### **Staff Housing**

The earliest of the four now-contributing buildings is the staff housing unit (photos 36-39), located northeast of the hospital/clinic. The building was constructed soon after the hospital, being completed in the mid-1950s (the exact date is not known). It was originally used as additional housing for staff and also for storage. It is similar in appearance to the three already contributing buildings, being constructed of coursed-rubble sandstone and designed in a mid-century, but rustic interpretation of the Mission style, with full-width loggia across the front. The loggia has six arched openings that provide access to the individual apartment entryways. The square window openings on the west and north elevations originally featured metal, multi-pane casements, but these have been replaced with fixed wood-plank shutters because of interior modifications noted below.

Although the north and west facades are constructed of stone, the south elevation is made of concrete block, as is the exterior wall on the primary (east) façade behind the loggia. The right half of the block wall has been stuccoed. The south (rear) wall extends out to the east from the building and appears to have been partially removed, although when this occurred is not known. The roof is flat and has projecting log vigas at the roofline under the eaves. The interior was remodeled c. 2004 to alter the space for use as a museum. Some of the original interior walls that divided the apartments were removed to open up the space, and the rear (west) windows covered over in drywall on the interior. The exterior openings were retained, with wood shutters placed in the openings. As noted, the building is now used as a museum for the Mission. Despite the interior alterations, the building retains its overall historic appearance, with all the exterior architectural character-defining features that make it a contributing building in the complex.

#### Primary Residence

The primary residence (photos 6-8), located directly north of the hospital/clinic, was originally used as a residence for the doctor and additional staff. It was built in 1958 and is a ranch-style house with gable roof of a fairly flat pitch covered with rolled asphalt roofing. Like the other historical buildings on the complex, the unadorned mid-century modern ranch house is constructed entirely of coursed-rubble sandstone, although it does not have the arched fenestration and rustic appearance of the other stone buildings.

The south-facing primary façade has two entries. The main entrance is a single door. The other doorway, to the right and separated by a window has double doors. Both have wooden doors behind aluminum storm doors. There are three window openings on this facade. All three have a large central pane flanked by narrow double-hung windows. All have the original aluminum sash. The rear (north) façade has a projecting wing which appears to date from the original construction. Attached to the west of the wing is

United States Department of the Interior
National Park Service / National Register of Historic Places Registration Form
NPS Form 10-900

OMB No. 1024-0018

St. Christopher's Mission to the Navajo (additional	San Ju	an County, Utah
documentation)		
Name of Property	County	and State

a covered carport. There are windows on this and the narrow east and west facades similar to those on the front. The interior has received only very minor alteration over time. The house is currently used as a vicarage (residence of the priest overseeing the mission). Because the residence retains its historical integrity it is considered a contributing building in the mission complex.

#### Summer Chapel

The most prominent building, situated in the center of the complex, is the summer chapel (photos 10-15). The tall, three-sided pyramidal chapel was completed c. 1968 and replaced the original log cruciform chapel that was built in 1946 and destroyed by an arson-caused fire in 1964. The building is constructed of cedar shakes and aluminum siding on the exterior. Although it is not yet fifty years old, the summer chapel is the most visible building in the mission, and is the symbolic architectural focus of the complex. The size of the building with its contemporary design and triangular plan stands as an icon, in stark contrast to the vernacular and rustic appearance of the other stone buildings in the mission.

The majority of the chapel structure is the cedar shingle-covered roof which, because of its steep pitch, also acts as the exterior and interior walls of the building. A truncated center tower, covered in aluminum siding, projects vertically from the roof approximately half-way up, and has a smaller flat-pitched hipped cap. This acts as both a light monitor, with small windows at the top, as well as a steeple, supporting a small cross. The entryways to the chapel are located on each of the three sides in projecting gable-roofed dormers. At each corner is a recessed window area with aluminum sliders. These partially extend to each side, and allow light in at the floor level. The interior is an open-plan, being a single large room, open to the ceiling, with horizontal tongue and groove wood siding covering the walls/ceiling. Movable benches are set around the interior for use during mass, and there is a small platform in the middle of the room. The entire building is supported on a raised, stepped concrete platform that extends out to form a deck/walkway around the entire building.

#### Sacristy

Several feet to the east of the summer chapel is a smaller Navajo Hogan-inspired hexagonal building that was originally used as a sacristy and more recently shares space as a conference room (the north half is still used as a sacristy) (photos 16-17). It is constructed of ashlar sandstone blocks in random coursing. The walls support a medium pitched, standing-seam metal roof that appears to be a fairly recent replacement. The only fenestration on the building is the doorway on the west elevation, facing the east entrance to the summer chapel. Although the exact construction date is unknown, the structure was most likely built concurrently with the chapel, c.1968.

#### **Changes in the Complex and Non-contributing Buildings**

Although the main mission house and school have seen little physical change in the past decade, the clinic building, which was boarded up when the original nomination was written, has since been opened and has received some alterations. New vinyl windows have replaced the earlier windows, and the corrugated fiberglass-covered greenhouse addition at the south end has been altered. Most of the fiber glass has been removed and just the north section of steeply pitched roof retained with the sandstone side knee walls. A steeply sloped, standing seam-metal covered awning, supported on four large posts was constructed to replace the south end wall. It completes the roof form, being attached to the building only at the apex of the roof. However, because it is not walled in, the fenestration of the original building is now visible. The building still remains contributing in the complex.

United States Department of the Interior National Park Service / National Register of Historic Places Registration Form OMB No. 1024-0018 St. Christopher's Mission to the Navajo (additional San Juan County, Utah documentation) County and State Name of Property Except for the buildings described above, all other previous eligibility determinations from the original nomination remain the same, including the community center (photo 40), the c. 1960 ranch-style rental residence (altered) (photo 9), and the former priest's residence, a c. 1970s mobile home (photo 41). Also, one of the previously determined ineligible buildings, the hexagonal, 1970s-era mission office that abutted the staff-housing unit was demolished under the direction of Vicar Ian Corbett in 2006. A few years ago, the Margaret Denali family and James Sochi, local Navajos, built a traditional "shade" (photo 19), which is common on the nearby reservation. It is an approximately 18'x 24'open-air bowery consisting of a juniper post-and-beam structure supporting a roof of wire grid and pinion boughs. It is used in the summer to provide shade, and, according to Reverend Red Stevens, is well-used by the Navajos. This is considered a non-contributing (out-of-period) structure. In 2013, several frame stands (photo 42) were constructed in the complex for a farmer's market. These are non-contributing structures. Regarding the use of the land in the mission complex, activity has waxed and waned over the past seventy years. Various relics of activity, including Father Liebler's burial site (photo 46), stone and mud inground bake ovens (photo 45), and the rustic bell tower (photo 18) reflect past uses. However, more recently the Navajos have planted garden spots in the southeast corner of the mission property. Water is supplied by a well (photo 43) on the property and they have been very successful raising traditional crops of maize, squash and beans. 8. Statement of Significance **Applicable National Register Criteria** (Mark "x" in one or more boxes for the criteria qualifying the property for National Register listing.) A. Property is associated with events that have made a significant contribution to the X broad patterns of our history. Χ B. Property is associated with the lives of persons significant in our past. C. Property embodies the distinctive characteristics of a type, period, or method of Χ construction or represents the work of a master, or possesses high artistic values, or represents a significant and distinguishable entity whose components lack individual distinction. D. Property has yielded, or is likely to yield, information important in prehistory or history.

#### **Criteria Considerations**

(Mark "x" in all the boxes that apply.)

Х

United States Department of the Interior National Park Service / National Register of Historic Places Registration Form NPS Form 10-900 OMB No. 1024-0018

t. Christopher's ocumentation)	Mission to the Navajo (additional	San Juan County, Utah
ame of Property		County and State
A.	Owned by a religious institution or used for religious purposes	
В.	Removed from its original location	
C.	A birthplace or grave	
D.	A cemetery	
E.	A reconstructed building, object, or structure	
F.	A commemorative property	
G.	Less than 50 years old or achieving significance within the past	50 years
RELIGIO ETHNIC HEALTH EDUCA' SOCIAL ARCHIT	HERITAGE/NATIVE AMERICAN  I/MEDICINE  TION  HISTORY  ECTURE  Significance	
	t Dates 44, 1951, 958, 1968	
	only if Criterion B is marked above.)  r Liebler	

United States Department of the Interior
National Park Service / National Register of Historic Places Registration Form
NPS Form 10-900

St. Christopher's Mission to the Navajo (additional documentation)

Name of Property

San Juan County, Utah
County and State

#### Architect/Builder

Builder: Rev. H. Baxter Liebler, various Navajo volunteers and staff members

**Statement of Significance Summary Paragraph** (Provide a summary paragraph that includes level of significance, applicable criteria, justification for the period of significance, and any applicable criteria considerations.)

St. Christopher's Episcopal Mission (02001042), near Bluff, Utah, was initially listed on the National Register of Historic Places for statewide significance under Criteria A and B, as well as Criteria Consideration A as a religious-use property, with a period of significance dating 1943-1952. With this amendment, in addition to the previous criteria and criteria consideration, the mission is also being nominated for architectural significance under Criterion C. Also, the period of significance is being expanded to 1943-1968. Because of this, the number of contributing buildings in the complex has increased from three to seven.

St. Christopher's Episcopal Mission is a truly singular entity in Utah. Although a few religious groups had minor contact with the Navajo and the Utah strip of the Navajo reservation in particular, up to the mid-twentieth century, St. Christopher's was the only complex of its kind serving these people in remote and isolated southeastern Utah. Father H. Baxter Liebler and his small staff's role in establishing and building the mission, as well as the religious and social services they provided the Navajo here was quite unique in the state.

Under Criterion C, the buildings of St. Christopher's Mission are significant not only in the local region but statewide as well. The particularly rustic, mid-century interpretation of the Mission style of architecture for the earlier buildings of the complex is distinctive in Utah, where the Mission style was never popular during the period revival era of the early twentieth century. The uncommon architecture, combined with use of Navajo laborers to construct the buildings, make this collection of buildings very unique. Furthermore, compared with the rusticity of the early buildings, the later, contemporary style summer chapel stands out in stark contrast, and is the most visible architectural icon of the mission and the area. The chapel symbolizes the mission's presence in a vast, barren landscape and, although not quite fifty years old, is being considered a contributing building in the complex.

**Narrative Statement of Significance** (Provide at least **one** paragraph for each area of significance.)

#### **Architectural Significance**

Period revival architecture was quite popular in Utah and on the national level particularly during the first half of the twentieth century. The Spanish-influenced Mission Style was a major theme in domestic and commercial architecture of the Southwest during this era, but it never really caught on in Utah like in other Southwestern states, perhaps because the southern part of the state was sparsely populated and not

United States Department of the Interior National Park Service / National Register of Historic Places Registration Form NPS Form 10-900 OMB No. 1024-0018

St. Christopher's Missic	on to the Navajo (additional
documentation)	
Name of Property	

San Juan County, Utah

County and State

as economically sound—so. There are examples of the Mission style throughout Utah, but it was never as popular as other period revival styles, such as the English Tudor Revival and Colonial Revival. The particular interpretation of the Mission style Father Liebler applied in the design of the early buildings of St. Christopher's Episcopal Mission is even more unique, both in its appearance and in the materials used, in that it seems primitive, but also slightly modern. The primitivism of the first building, the main mission house, transitions to a slightly more modern appearance in the 1950s buildings, and particularly the residence, which has a mid-century Ranch influence. So there is a transition of architectural styles in the complex, from the quite-rustic main mission house to the very contemporary summer chapel.

Most examples of Mission Style in the state are commercial storefront buildings with a stylized rounded parapet typically framed with pilasters on either end of the building. Typical construction materials include brick masonry and stucco. Stone is not a common material in any of the examples, and especially in the style used in the mission buildings. The coursed rubble sandstone masonry of the earlier buildings in the complex makes them appear as though they could have been constructed much earlier than the 1940s-50s. This is probably mostly due to the isolation of the area, even up into the mid-twentieth century, and the lack of technology available in the region at that time.

None of the buildings feature parapets, which was a typical feature of the Mission style, particularly on commercial buildings. Instead they opt for flat roofs, which provide a slight nod to mid-century modernism. However, the projecting log vigas and Roman and segmental arched loggias and fenestration found on various buildings are the strongest statements of the Mission style in their vernacular manifestation at St. Christopher's.

The summer chapel, on the other hand, eschews the both the Mission style and the rusticity of the sandstone altogether. However, although these earlier stylistic themes were not adopted in the design of the later summer chapel, the contrast between the styles enhances the modern nature of its architecture. The triangular footprint and pyramidal shape of the building, not to mention its height, make this building the most recognizable of the complex, particularly from the road that passes by the mission, and is a recognizable symbol for the mission. The building is definitely an architectural statement of its time, unlike the more primitive stone buildings that appear to be from a much earlier era than when they were constructed. Juxtaposing the original buildings with the later contemporary style chapel (which replaced the original log chapel destroyed by fire), the complex takes on a different character from its original appearance. For this reason, the Summer Chapel is considered a contributing building in the complex. Because of the unique appearance of the Mission style used in the majority of the earlier buildings in the complex and the contrast of the contemporary style of the chapel, along with the vernacular building methods applied in the construction of the earlier stone buildings—utilizing help from local, unskilled Navajos the mission was established to serve—this nomination amends the original to include Architecture under Criterion C as an area of significance.

#### 9. Major Bibliographical References

**Bibliography** (Cite the books, articles, and other sources used in preparing this form.)

See original nomination for complete bibliography

United States Department of the Interior
National Park Service / National Register of Historic Places Registration Form
NPS Form 10-900
OMB No. 1024-0018

c. Christopher's Mission to the Navajo (additional ocumentation)	San Juan County, Uta
ame of Property	County and State
Previous documentation on file (NPS):	
preliminary determination of individual listing (36 CFR 67) h  X previously listed in the National Register previously determined eligible by the National Register designated a National Historic Landmark recorded by Historic American Buildings Survey # recorded by Historic American Engineering Record # recorded by Historic American Landscape Survey #	
Primary location of additional data:	
X State Historic Preservation Office Other State agency Federal agency Local government University Other Name of repository:	
Historic Resources Survey Number (if assigned):	
10. Geographical Data	
Acreage of Property <u>approx. 8 acres</u>	
Use either the UTM system or latitude/longitude coordinates	
Latitude/Longitude Coordinates  Datum if other than WGS84:  (enter coordinates to 6 decimal places)	
1. Latitude: 37.285205° Longitude: -109.514544°	

Verbal Boundary Description (Describe the boundaries of the property.)

The boundaries include the approximately 8-acre area immediately encircling the group of buildings that comprise the historic mission complex. Although the entire mission holdings include 165.5 acres (E 1/2 of the SE 1/4 of the SE 1/4 of Sect. 20; the W 1/2 of the SW 1/4 of

United States Department of the Interior
National Park Service / National Register of Historic Places Registration Form
NPS Form 10-900
OMB No. 1024-0018

St. Christopher's Mission to the Navajo (additional	
documentation)	
Name of Property	

San Juan County, Utah

County and State

the SW 1/4 of Sect. 21; Lot 4 and the NW 1/4 of the NW 1/4 of Sect. 28; and lots 1, 2, and 5 of Sect. 29, T40S, R22E, Salt Lake Meridian), most of this is open desert land used for grazing sheep.

Property Tax No. 40522E209000, 40522E216000, 40522E290000, 40522E283000

**Boundary Justification** (Explain why the boundaries were selected.)

The boundaries are those that were historically and are currently associated with the complex, and contain the building group within a larger parcel.

#### 11. Form Prepared By

name/title: <u>J. Cory Jensen</u>			
organization:Utah State Historic Preservation Office_			
street & number: _300 S. Rio Grande Street			
city or town: Salt Lake City state:UT	zip code:_	_84097	
e-mailcoryjensen@utah.gov			_
telephone: 801/245-7242			
date: April 17, 2014			

#### **Additional Documentation**

Submit the following items with the completed form:

- **Maps:** A **USGS map** or equivalent (7.5 or 15 minute series) indicating the property's location.
- **Sketch map** for historic districts and properties having large acreage or numerous resources. Key all photographs to this map.
- Additional items: (Check with the SHPO, TPO, or FPO for any additional items.)

### **Photographs**

Submit clear and descriptive photographs. The size of each image must be 1600x1200 pixels (minimum), 3000x2000 preferred, at 300 ppi (pixels per inch) or larger. Key all photographs to the sketch map. Each photograph must be numbered and that number must correspond to the photograph number on the photo log. For simplicity, the name of the photographer, photo date, etc. may be listed once on the photograph log and doesn't need to be labeled on every photograph.

San Juan County, Utah

County and State

## **Photo Log**

Name of Property

Name of Property: St. Christopher's Episcopal Mission

City or Vicinity: Bluff vicinity

County: San Juan County State: Utah

Photographer: J. Cory Jensen

Date Photographed: January 2014, November 2011 (photos 43-46)


Description of Photograph(s) and number, include description of view indicating direction of camera:

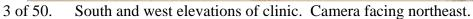
1 of 50. East elevation of clinic. Camera facing west.



San Juan County, Utah

Name of Property County and State







Name of Property

San Juan County, Utah

County and State

4 of 50. North and west elevations of clinic. Camera facing southeast.



5 of 50. North and east elevations of clinic. Camera facing southwest.



San Juan County, Utah

County and State

6 of 50. North and east elevations of primary residence. Camera facing southwest.



7 of 50. North and west elevations of primary residence. Camera facing southeast.

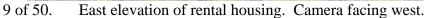


San Juan County, Utah

County and State

8 of 50. South and west elevations of primary residence. Camera facing northeast.







San Juan County, Utah

County and State

10 of 50. Southwest elevation of chapel. Camera facing northeast.



11 of 50. North and east elevations of chapel. Camera facing southwest.




Name of Property


San Juan County, Utah

County and State

12 of 50. South and east elevations of chapel. Camera facing northwest.




13 of 50. Interior of chapel, showing dais and stone floor. Camera facing west.



San Juan County, Utah

County and State


14 of 50. Interior of chapel. Camera facing south.



San Juan County, Utah

County and State

15 of 50. Interior of chapel. Camera facing west.




Name of Property


San Juan County, Utah

County and State

16 of 50. North and east elevations of sacristy. Camera facing southwest.



17 of 50. South elevations of sacristy. Camera facing north.



Name of Property

San Juan County, Utah

County and State

18 of 50. Southwest elevation of bell tower. Camera facing northeast.



Name of Property


San Juan County, Utah

County and State

19 of 50. West and south elevations of bowery. Camera facing northeast.



20 of 50. South and east elevations of mission house west wing. Camera facing northwest.




Name of Property


San Juan County, Utah

County and State

21 of 50. South elevation of mission house courtyard. Camera facing north.



22 of 50. South and west elevations of mission house east wing. Camera facing north.




Name of Property


San Juan County, Utah

County and State

23 of 50. South and west elevations of mission house west wing. Camera facing northeast.



24 of 50. South elevation of mission house rear section. Camera facing northeast.




Name of Property

San Juan County, Utah

County and State

25 of 50. West elevation of mission house center section. Camera facing east.



26 of 50. North and west elevations of mission house rear section. Camera facing southeast.




County and State


San Juan County, Utah

Name of Property

27 of 50. North elevation of main mission house. Camera facing south.



28 of 50. East and north elevations of mission house rear section. Camera facing west.



County and State

San Juan County, Utah

Name of Property

29 of 50. East & north elevations of mission house middle section. Camera facing southwest.



30 of 50. North & east elevations of mission house mid-section. Camera facing southwest.



Name of Property


San Juan County, Utah

County and State

31 of 50. North and east elevation of mission house east wing. Camera facing southwest.



32 of 50. South elevation of school. Camera facing north.




San Juan County, Utah


Name of Property

County and State

33 of 50. South and west elevations of school. Camera facing northeast.



34 of 50. South and east elevations of school. Camera facing northwest.



San Juan County, Utah

Name of Property

County and State

35 of 50. North and east elevation of school. Camera facing southwest.



36 of 50. North and east elevation of staff housing. Camera facing southwest.




Name of Property


San Juan County, Utah

County and State

37 of 50. South and west elevations staff housing. Camera facing northwest.



38 of 50. North and west elevations of staff housing. Camera facing southeast.




County and State

San Juan County, Utah

Name of Property

39 of 50. View under loggia, staff housing. Camera facing north.




Name of Property

San Juan County, Utah

County and State

40 of 50. South and east elevations of community center. Camera facing northwest.



41 of 50. South and east elevations of mobile home. Camera facing northwest.



St. Christopher's Mission to the Navajo (additional documentation)

Name of Property

San Juan County, Utah

County and State

42 of 50. Frames for market stands. Camera facing southeast.



St. Christopher's Mission to the Navajo (additional documentation)
Name of Property

County and State

San Juan County, Utah

Artesion well. Camera facing southwest. 43 of 50.



St. Christopher's Mission to the Navajo (additional documentation)
Name of Property

San Juan County, Utah

County and State

44 of 50. View of south end of complex, clinic in background. Camera facing northwest.



45 of 50. Oven. Camera facing northeast.



St. Christopher's Mission to the Navajo (additional documentation)
Name of Property


San Juan County, Utah

County and State

Niche and statue of Virgin Mary. Camera facing northwest. 46 of 50.



47 of 50 View of complex with school. Camera facing north.



County and State

San Juan County, Utah

Name of Property

48 of 50 View of complex from cliffs. Camera facing south.



49 of 50 View of complex with chapel sacristy and bowery. Camera facing west.



County and State

San Juan County, Utah

Name of Property

50 of 50. View of entrance sign. Camera facing southeast.



Paperwork Reduction Act Statement: This information is being collected for applications to the National Register of Historic Places to nominate properties for listing or determine eligibility for listing, to list properties, and to amend existing listings. Response to this request is required to obtain a benefit in accordance with the National Historic Preservation Act, as amended (16 U.S.C.460 et seq.).

**Estimated Burden Statement**: Public reporting burden for this form is estimated to average 100 hours per response including time for reviewing instructions, gathering and maintaining data, and completing and reviewing the form. Direct comments regarding this burden estimate or any aspect of this form to the Office of Planning and Performance Management. U.S. Dept. of the Interior, 1849 C. Street, NW, Washington, DC.

NPS Form 10-900-a OMB No. 1024-0018

**United States Department of the Interior** National Park Service

## **National Register of Historic Places Continuation Sheet**

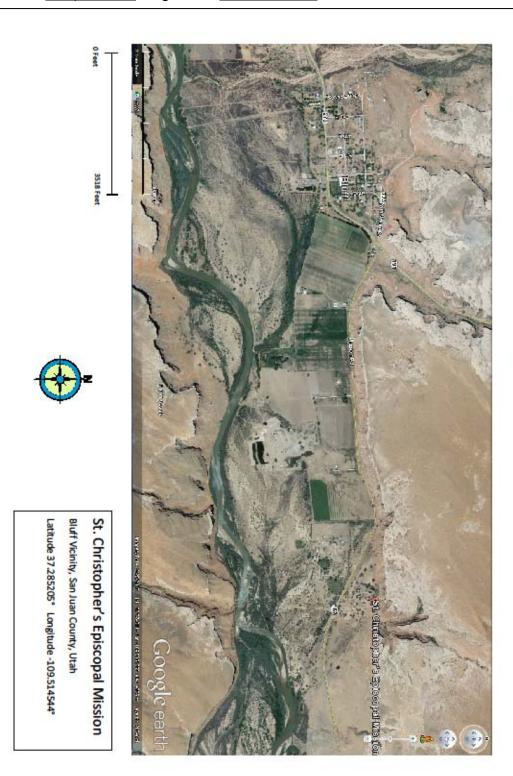
Section number Maps Page 42

St. Christopher's Episcopal Mission

Name of Property
San Juan County, Utah

County and State

Name of multiple listing (if applicable)



NPS Form 10-900-a

United States Department of the Interior National Park Service

## National Register of Historic Places **Continuation Sheet**

Section number Maps

Page

0 Feet

419 Feet

St. Christopher's Episcopal Mission Name of Property San Juan County, Utah County and State

OMB No. 1024-0018

Name of multiple listing (if applicable)

#### St. Christopher's Episcopal Mission

Bluff Vicinity, San Juan County, Utah

Latitude 37.285205° Longitude -109.514544°

OMB No. 1024-0018 NPS Form 10-900-a

United States Department of the Interior National Park Service

# National Register of Historic Places **Continuation Sheet**

Section number Maps

Page

St. Christopher's Episcopal Mission Name of Property San Juan County, Utah County and State

Name of multiple listing (if applicable)






Bluff Vicinity, San Juan County, Utah

**Building Identification** 

Contributing

Non-contributing





NPS Form 10-900-a OMB No. 1024-0018

**United States Department of the Interior** National Park Service

## **National Register of Historic Places Continuation Sheet**

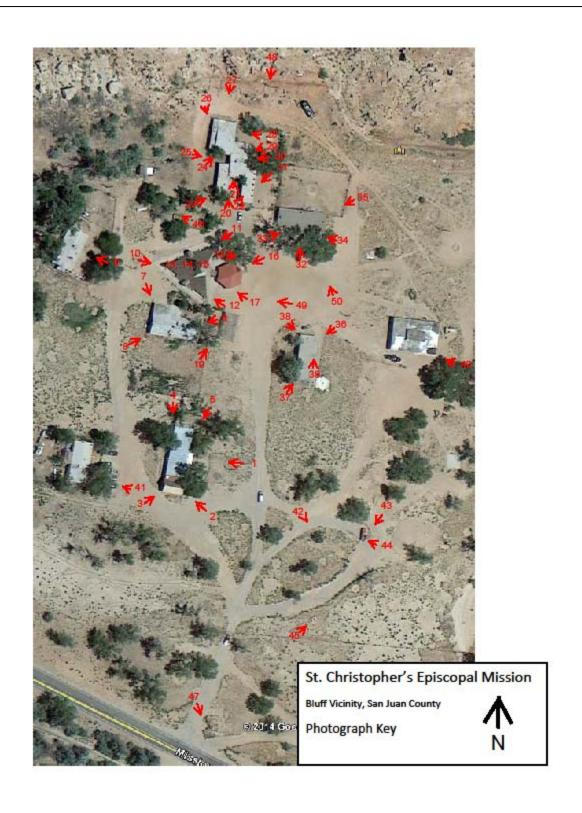
Section number Maps Page 45

St. Christopher's Episcopal Mission

Name of Property
San Juan County, Utah

County and State

Name of multiple listing (if applicable)









































































































#### National Register of Historic Places Memo to File

# Correspondence

The Correspondence consists of communications from (and possibly to) the nominating authority, notes from the staff of the National Register of Historic Places, and/or other material the National Register of Historic Places received associated with the property.

Correspondence may also include information from other sources, drafts of the nomination, letters of support or objection, memorandums, and ephemera which document the efforts to recognize the property.

## UNITED STATES DEPARTMENT OF THE INTERIOR NATIONAL PARK SERVICE

#### NATIONAL REGISTER OF HISTORIC PLACES EVALUATION/RETURN SHEET

REQUESTED ACTION: RESUBMISSION
PROPERTY St. Christopher's Episcopal Mission NAME:
MULTIPLE NAME:
STATE & COUNTY: UTAH, San Juan
DATE RECEIVED: 11/07/02 DATE OF PENDING LIST: DATE OF 16TH DAY: DATE OF 45TH DAY: 12/22/02 DATE OF WEEKLY LIST:
REFERENCE NUMBER: 02001042
DETAILED EVALUATION:
ACCEPT RETURN REJECT DATE
ABSTRACT/SUMMARY COMMENTS:

St. Christopher's Episcopal Mission is significant statewide under Criterion A in the areas of religion, Native American ethnic heritage, health and medicine, education, and social history, and under Criterion B, for its association with Father H. Baxter Liebler. Liebler, an Episcopal priest from Old Greenwich, Connecticut, came to the town of Bluff in 1943 to establish a mission to the Navajo people. The site Liebler selected for the mission was located three miles east of Bluff, in the midst of what was then one of the most isolated and desolate parts of the country. Liebler introduced education, modern hygiene, and medical care to the Navajos while respecting their traditional culture. He employed Navajo and other unskilled labor in the construction of the early buildings at the complex, which feature a vernacular interpretation of the Mission Style. St. Christopher's is the only historic Episcopal mission in Utah and reflects the interaction of Anglo and Native American cultures in mid-twentieth century Utah. It retains integrity from its period of significance.

RECOM./CRITERIA A, B	- // 1
RECOM. / CRITERIA M. D REVIEWER Daniel Vivian	DISCIPLINE TTISTORIAN
TELEPHONE (202)354-225	2 DATE 11/18/02

DOCUMENTATION see attached comments Y/N see attached SLR Y/N

### UNITED STATES DEPARTMENT OF THE INTERIOR

NATIONAL PARK SERVICE

NATIONAL REGISTER OF HISTORIC PLACES EVALUATION/RETURN SHEET  REQUESTED ACTION: NOMINATION
THE COLD THE TICK.
PROPERTY St. Christopher's Episcopal Mission NAME:
MULTIPLE NAME:
STATE & COUNTY: UTAH, San Juan
DATE RECEIVED: 8/07/02 DATE OF PENDING LIST: 8/20/02 DATE OF 16TH DAY: 9/05/02 DATE OF WEEKLY LIST: 8/21/02
REFERENCE NUMBER: 02001042
REASONS FOR REVIEW:
APPEAL: N DATA PROBLEM: N LANDSCAPE: N LESS THAN 50 YEARS: N OTHER: Y PDIL: N PERIOD: N PROGRAM UNAPPROVED: N REQUEST: N SAMPLE: N SLR DRAFT: N NATIONAL:
COMMENT WAIVER: N
ACCEPTRETURNREJECTDATE
ABSTRACT/SUMMARY COMMENTS:
See attached comments.
Return Patrick Andres 9/18/c2 REVIEWER/ MINEL / DISCIPLINE  DISCIPLINE

DOCUMENTATION see attached comments Y/N see attached SLR Y/N

TELEPHONE

18/2002

#### The United States Department of the Interior National Park Service

#### National Register of Historic Places Evaluation/Return Sheet

Property Name: St. Christopher's Episcopal Mission

San Juan County, Utah

Reference Number: 02001042

#### Reason for Return:

This nomination is being returned because it was submitted without photographs. Black and white photographs showing the nominated property are required as part of the additional documentation for the nomination. It appears that they were inadvertently omitted since the nomination form includes continuation sheets that list captions for twenty-four photographs. Please resubmit the nomination with photographs of the property.

Although we are unable to evaluate the integrity of the nominated property without the required photographs, the property description and resource count raise questions about the ability of the site to convey its historic significance. Several of the noncontributing buildings appear to be substantial structures, and the high ratio of noncontributing to contributing resources -- eight to three -- suggests that the property should be carefully evaluated to determine if it retains integrity. Based on the information provided, it is unclear if the several buildings erected since the end date of the period of significance have destroyed the overall integrity of the property.

Please feel free to contact me if you have any questions. You may reach me at (202) 354-2252 or by email at <Dan\_Vivian@nps.gov>. We look forward to receiving a revised nomination.

Daniel Vivian, Historian National Register of Historic Places 9/18/2002

## UNITED STATES DEPARTMENT OF THE INTERIOR NATIONAL PARK SERVICE

## NATIONAL REGISTER OF HISTORIC PLACES EVALUATION/RETURN SHEET

REQUESTED A	CTION: ADD	TIONA	L DOCUMENTA	TION	1		
PROPERTY NAME:	St. Christor	her's	Episcopal M	Miss	sion		
MULTIPLE NAME:							
STATE & COU	NTY: UTAH,	San J	uan				
DATE RECEIV DATE OF 16T DATE OF WEE		.52-10	DATE DATE	OF OF	PENDING LIST: 45TH DAY:	2/24/	<del>02</del> 14
REFERENCE N	TUMBER: 0200	1042					
REASONS FOR	REVIEW:						
APPEAL: N OTHER: N REQUEST: N	DATA PROBLE PDIL: SAMPLE:	EM: N N N	LANDSCAPE: PERIOD: SLR DRAFT:	N N N	LESS THAN 50 Y PROGRAM UNAPPE NATIONAL:	YEARS: ROVED:	N N N
COMMENT WAI	VER: N						
VACCEPT	RETURN	_	_REJECT		DATE		
ABSTRACT/SU	MMARY COMMEN	ITS:					
Additional Documentation Approved							

dont	Λ
RECOM./CRITERIA	/// 1
REVIEWER Calson Seall	DISCIPLINE / fix long
TELEPHONE	DATE 7-7.14

DOCUMENTATION see attached comments Y/N see attached SLR Y/N

If a nomination is returned to the nominating authority, the nomination is no longer under consideration by the NPS.



GARY R. HERBERT Governor

SPENCER J. COX Lieutenant Governor

Julie Fisher
Executive Director
Department of
Heritage & Arts



Brad Westwood Director



May 20, 2014

CAROL SHULL KEEPER NATIONAL REGISTER OF HISTORIC PLACES 1201 "I" (EYE) STREET, NW, 8<sup>th</sup> FLOOR (MS 2280) WASHINGTON, D.C. 20005

Dear Ms. Shull:

I am pleased to submit the enclosed National Register nominations that have been approved by the Utah State Historic Preservation Review Board and the Utah State Historic Preservation Officer to be considered for nomination to the National Register of Historic Places.

The enclosed disks contain the true and correct copy of the nominations for the following properties to the National Register of Historic Places:

David & Evinda Madsen House St. Christopher's Episcopal Mission (add. Doc.) San Juan County

Also enclosed is the Request for Removal for the following property also approved by the Utah State Historic Preservation Review Board and the Utah State Historic Preservation Officer:

**Brooks Arcade** 

Salt Lake County

Thank you for your assistance with these nominations. Please contact me at (801) 245-7242, or coryjensen@utah.gov if you have any questions.

Sincerely,

J. Cory Jensen

National Register Coordinator

Utah State Historic Preservation Office

**Enclosures** 

