Form 10-300 (Rev. 6-72)

UNITED STATES DEPARTMENT OF THE INTERIOR NATIONAL PARK SERVICE

DAT	Α	SH	EET
$\boldsymbol{\nu}$	111	\mathbf{O}_{i}	و مصو مصو

New Hampshire

STATE:

COUNTY:

		SISTER OF HISTOR RY - NOMINATION		COOS FOR NPS USE ONLY	
	(Type all entries	s - complete applicab	le sections)	ENTRY DATE	1
17	NAME	соприете аррисав		JUN 1 1 1075	1
	COMMON:				1
	Holton House	· · · · · · · · · · · · · · · · · · ·		(IIII)	
	AND/OR HISTORIC:				1
	Wilder-Holton I	House Land	•	(0)	
2.	LOCATION			RECEIVED	1\
	STREET AND NUMBER:			(8-1 MECE: 1ED	\mathbb{R}^{1}
	226 Main Street	t		MAY OF 103F	-
	CITY OR TOWN:		CON	IGRESSIONAL DISTRICT: MAY 05 1975	\Box
	Lancaster			econd //-	<u> 1</u> 2/
	STATE		CODE COUN	(373)	IJ
Processor.	New Hampshire (03584	33 C	00s 000	X.
3.	CLASSIFICATION			~~~~~~~~~~~~~~~~~~~~~~~~~~~~~~~~~~~~~~~	4
	CATEGORY	OWNE	RSHIP	STATUS ACCESSIBLE	
	(Check One)			TO THE PUBLIC	1
	District X Building	Public Publi	c Acquisition:	▼ Occupied Yes:	
	☐ Site ☐ Structure	X Private	☐ In Process	Unoccupied X Restricted	
	☐ Object	☐ Both	Being Consid	[] i leadifull work	
				in progress No	
	PRESENT USE (Check One or M	More as Appropriate)			1
	Agricultural G	overnment Par	k	☐ Transportation ☑ Comments	1
		_	rate Residence	Other (Specify) Tenant is	
	Educational Mi			caretaker	
	Entertainment X Mu	useum Scie	entific		
	OWNER OF PROPERTY				1
2022	OWNER'S NAME:			lz	S
	Lancaster Histo	orical Society		New	STAT
	STREET AND NUMBER:	·			177
	226 Main Stree	t		STATE: CODF WM New Hampshire 03584 33	
	CITY OR TOWN:			STATE: CODF 0	
	Lancaster			New Hampshire 03584 33	
5.	LOCATION OF LEGAL DESC	RIPTION			
	COURTHOUSE, REGISTRY OF				CC
		eds, Coos County	Courthous	e COO	COUNT
	STREET AND NUMBER:			ŭ	7 4:
	Main Street				
	CITY OR TOWN:			STATE	
	Tomosatan				
62000	Lancaster			New Hampshire 03584 33	
Ο,	REPRESENTATION IN EXIST	TING SURVEYS			m
		s Historic Prese	erration Dl	22	Z
	 				- R
			Legera: [2	State ☐ County ☐ Local ! !	» Z
	IDEPOSITORY FOR SURVEY RE				∑ ایہ
	DEPOSITORY FOR SURVEY RE		mant of r		=1
			ment of Re	sources & Economic Development	ABER 1005
	State of New Ho	ampshire, Depart		sources & Economic Development	ENTRY NUMBER
	State of New Ho		nex	Sources & Economic Development	RY NUMBER
	State of New Hostreet and Number: PO Box 856, 31	ampshire, Depart	nex		SER DAT

	·			(Check	k One)		
CONDITION	Excellent	🔀 Good	☐ Fair	☐ Dete	riorated	Ruins	Unexposed
CONDITION	(Check One)					(Che	ck One)
	🙀 Alter	red	Unaltered				🔯 Original Site
ESCRIBE THE PR	ESENT AND ORI	GINAL (if kno	own) PHYSICAI	_ APPEAF	RANCE		

Architecturally, the two story clapboarded house with its attached shed is an excellent example of a typical Northern New England Colontal Farmhouse. The main building is nearly cubic in volume, with a hipped roof, simple detailing and of an elegantly straight-forward design.

The basic structure appears to be of the heavy-timber frame variety, similar to barn construction. It is constructed with mortise and tenon joints and hand-wrought nails, and is three bays wide; the two end bays being seventeen feet each and the central one is nine feet; the 12 x 12 vertical members being highly visible on the interior. This frame was set around a single large chimney which was offset to the Northwest of the center of the house. The ten foot by eleven foot granite fieldstone foundation for this chimney still exists up to the first floor level in the cellar.

The exterior of the house is distinguished by its cubic shape, and a facade treatment which is common to the three exposed sides, consisting of a fenestration pattern of two-one-two. There are five openings on each floor, two grouped near each corner and one in the center. The windows are all shuttered. There are presently three corbelled brick chimneys which extend about five feet above where they enter the roof as they are near the outside walls on the north, south and west sides.

The ground floor is still basically intact with well-proportioned major rooms in the four corners with entry halls and accessory spaces intersecting in the middle. The clarity of the plan leads one to suspect that the one wall which is offset from one of the central bays was a later alteration of the original construction.

The upstairs was originally a convertible space which was used as a meeting hall. The interior space is characterized by being low, ceiling heights being about seven feet-three inches and door heights six feet-six inches.

The building is situated at its original site and it is interesting to note that it is oriented four square with the points of the compass. The site is now surrounded by commercial property, but steps have been taken and further plans are underway to insure the integrity of the site, primarily through a landscaping program and possible designation as a local historic district. The grounds are well laid out with a spacious yard surrounding the house and many large trees including blue spruce and a large pine which is believed to be virgin growth.

The house with attached shed probably remains in outline as originally constructed. Many interior changes were made 1893—1915. It is the desire of the Lancaster Historical Society to eventually restore the house to its original condition.

Continued on Continuation Sheet 1

Form 10-300a (July 1969)

UNITED STATES DEPARTMENT OF THE INTERIOR NATIONAL PARK SERVICE

NATIONAL REGISTER OF HISTORIC PLACES INVENTORY - NOMINATION FORM

C	ontin	uation	Sheet)	

STATE					
New Hampshire					
COUNTY					
Coos					
FOR NPS USE ONL	Υ				
ENTRY NUMBER DATE					
T MUS	1975.				

(Number all entries)

7. Description, continued.

Roof has been rebuilt, date uncertain; if after the 1917 fire, the style remained as before (as shown in photographs prior to that date.) There are no very early pictures to verify original type of roof...or anything else.

<u>Cellar</u> originally under less than half of the house, gradually extended, completed in early 1900's. Furnace installed, date unknown.

<u>Doors.</u> Original front door in southwest side replaced by two windows (about 1920-1930); original back door in northeast side replaced by a window at an earlier period. Originally the back door is said to have had a portecochere; no evidence remains. The present front door, on the southeast side, may have been a side door from the beginning, or may have been added some years after the house was built. A door, once the front door, now serves the shed.

Stairway, enclosed, leading up from the kitchen, remains but is blocked off at ceiling level. Very probably this was at first the only stairway, the present hall staircase being added later.

Windows, originally of 24 panes (12 over 12), were at some time replaced by windows of 12 panes (6 in each sash) everywhere except in the shed, where there are still two 24-paned windows.

 $\overline{ text{Floors}}$ of soft wood have been covered upstairs and down by hardwood boards except for one ground-floor room and some closets.

Second floor was at first one large room, with swinging partitions which converted it into several smaller rooms, or fastened to the ceiling when the place was used as a hall. The partitions were made permanent at some time after the early 1790's, and the second floor remodeled into a separate apartment in 1928. A closet still contains a section of the bench which once ran all the way around the entire space used as a hall.

Outbuildings, including several large barns and sheds were destroyed by fire in 1917. Only a small, brick smoke-house remains. A four-car garage was constructed, using as much as possible salvaged material from the barns.

Since 1965, changes made by the Lancaster Historical Society have included removing the bathtub and sink from the ground floor, adding a small pantry sink and a facsimile (unconnected to chimney) of the old kitchen hearth, fireplace and oven. Also a cement floor was poured in a portion of the attached shed, which had no floor, although the larger part of this shed is floored with wood.

PERIOD (Check One or More as	— · · · · -		
Pre-Columbian	☐ 16th Century	18th Century	X 20th Century
☐ 15th Century	17th Century	19th Century	
SPECIFIC DATE(S) (If Applicab		780	
REAS OF SIGNIFICANCE (Che		-	□ Heban Planning
Abor iginal Prehistoric	∑ Education	☐ Political	☐ Urban Planning ☑ Other (Specify)
Historic	☐ Engineering	Religion/Phi-	
☐ Agriculture	☐ Industry ;	losophy	Museum
X Architecture	☐ Landscape	Science	Historic
☐ Art	Architecture	Sculpture Social/Human-	
Commerce	Literature	itarian	
Communications	Military	☐ Theater	
Conservation	Music	☐ Transportation	
TATEMENT OF SIGNIFICANCE		_	
	• 		
Significance			
Exploration/Settl	omont		
DAPIGIACION BECCE	Chicito		
then a part of Gr the county, one-s Social/Humanitari	afton County. It tory houses known	is now considered to be older havi	ng been lost by fir
then a part of Gr the county, one-s Social/Humanitari The part this str ment is significa good-sized farm,	afton County. It tory houses known an cucture has played nt. From 1780 it beginning with ov	is now considered to be older havi	d the oldest house ng been lost by fir and historical deve a family operating ing become somewhat
then a part of Gr the county, one-s Social/Humanitari The part this str ment is significa good-sized farm, less by the time From the outset u Wilder-Holton hou church meetings. during the period that time just ac	afton County. It tory houses known an ructure has played int. From 1780 it beginning with ow the 1917 barn firmtil the 1791-179 ase served as a played	is now considered to be older having a fin local social was the home of the er 800 acres, have a stop to a second account of a Mace in which to hafter 1810 it was in session; the contract of the second sec	d the oldest house ng been lost by fir and historical deve a family operating ing become somewhat ctive farming. The cold both town and a boarding house ourthouse being at
then a part of Gr the county, one-s Social/Humanitari The part this str ment is significat good-sized farm, less by the time From the outset u Wilder-Holton househurch meetings, during the period that time just act It has been tradi station on the Un ardent abolitioni	afton County. It tory houses known an cucture has played int. From 1780 it beginning with ow the 1917 barn firmulation the 1791-179 is eserved as a played as when court was cross the street.	is now considered to be older having a in local social was the home of the result of a stop to a	d the oldest house ng been lost by fir and historical deve a family operating ing become somewhat ctive farming. eeting House, the old both town and a boarding house
then a part of Gr the county, one-s Social/Humanitari The part this str ment is significa good-sized farm, less by the time From the outset u Wilder-Holton hou church meetings. during the period that time just ac It has been tradi station on the Un ardent abolitioni Architecture	afton County. It tory houses known an cucture has played int. From 1780 it beginning with ow the 1917 barn firmtil the 1791-179 ase served as a played as when court was cross the street. Itionally accepted aderground Railway st.	is now considered to be older having a in local social was the home of the result of a stop to a	d the oldest house ng been lost by fir and historical deve a family operating ing become somewhat ctive farming. eeting House, the old both town and a boarding house ourthouse being at Holton house was a the owner being ar

Continued on Continuation Sheet 2

٧.				
			····	

Merrill, Mrs. Georgia, compiler (?) <u>History of Coos County</u> (Syracuse, New York: W. A. Fergusson and Company, Boston, 1888).

Somers, Rev. A. N. <u>History of Lancaster</u>, New Hampshire. (Concord, New Hampshire: The Rumford Press, 1899).

Bicentennial Committee, <u>Historical Sites and Houses of Lancaster</u>, NH. (Lancaster, New Hampshire, 1964.)

-	S0000000000000000000000000000000000000	08/06/08/08/09/09										
10	GEOGI	RAPHICAL	DATA									
\neg	l	LATITUDE A	ND LONGITU	DE COORDINATE	ES				AND LONG			
1			-	ATING THE PROP		0	DEF		L CENTER			ERTY
1	<u> </u>			T		R			LESS THA			
-	CORNER	LATI	TUDE	LONGITUE) E			ATITUDE		<u>L</u>	ONGITUD	E
- 1		Degrees Minu	ites Seconds	Degrees Minutes	Seconds		Degrees	Minutes	Seconds	Degrees	Minutes	Seconds
- 1	NW	•	, ,		"		44 °	29 '	50 *	71 °	34 '	38 "
- 1	ΝE		, ,,	0 ,	,,						- -	
	SE		, ,	0,	,							
	SW	<u>o</u> .	, ,	. ,	,				-			
ı			AGE OF NOM	INATED PROPER	RTY: O	/17) acre			·		
<u> </u>				FOR PROPERTI				TE OR C	OUNTY BO	UNDARIES		
- h	STATE:	- STATES AN	- COUNTIES	- OK FROPERII	CODE		OUNTY			211	111	CODE
	SIAIE:				CODE	┧,	OUNTY			a salasine		CODE
Į.					<u> </u>	1	·		<u> </u>		C. S.	
-	STATE:				CODE	ا ا	OUNTY:	1	/2/		``	ODE
1								<u> </u>	1	TECHN	<u> </u>	1511
ı	STATE:				CODE	1	OUNTY:	15	7			CODE
- 1						1		15	_1		1075	
- }	STATE:				CODE	+,	OUNTY:		- 11	HA NO	1319	CODE
	SIAIC:				CODE	┨`	OUN I I I	\ -	-\			100 de
	000000000000000000000000000000000000000					1			<i>-</i> 4	<u>,,,,,,,,,,,,,,,,,,,,,,,,,,,,,,,,,,,,,</u>	- ₇ ;	1457
		PREPARED	BY					,	<u> </u>		፤	<u> </u>
- 1		ID TITLE:							$\langle \dot{\chi} \rangle$	A SHAPE STORY		37
	Cec:	ile M. C	ostine,	President;	Fritz	Gı	riffin,	Archi	tect/			30
t	ORGANIZ	ATION								DATE	المستنزيل	
	Land	caster H	istorica	1 Society						Marc	h 17,	1975
- }		AND NUMBER					<u> </u>	· ·	·			
- 1					* *	'						
L		Main St	reer		·		<u>_</u>					
	CITY OR	TOWN:	ž		•	s	TATE					CODE
l	Land	caster				1	New Ha	mpshir	e 0358	4		33
12.	ŞTATE	LIAISON O	FFICER C	ERTIFICATION			N/	ATIONAL	REGIST	ER VERIF	CATION	4
Ť						#						
				A Company of the Comp								
	As the	designated	State Liais	on Officer for the	Na-			,				,
	tional	Historic Pre	eservation A	ct of 1966 (Publ	ic Law	1	1 hereby	certify the	hat this pr	operty is	included	in the
				s property for inc			Nationa 1	Registe	r,			
		· ·				I			n ~	_		
- 1			-	ertify that it has				11 /2	1.	7		ĺ
				teria and procedu			. /	/ J	410	· Waci	Dee	
	forth b	y the Nation	nal Park Ser	vice. The recom	mended		Diagram	Office of	Archeology	and Histor	ic Preser	vation
Į	level o	of significan	ce of this n	omination is:			Director,	Office of	Archeology	and Histor	.5 1 10001	
	N	ational []	State	☐ Local	×				,			
		•		7/-/		1		Colu	100-	_		
-			_	4. 1	_		Date	<u> </u>	10			
	Name	ST.	A = 1	runa	·	-				/		
	1,and	$\overline{}$				-	ATTEST	:	101			
		Commiss	sioher, 1	DRED				- /	(·] ·] / [·		//	1
		(/		000	.			1///	Λ· -	4/-	- //
	Title	State I	instoric	Preservation	on Off	-40	er		V // }	WAN	Yes	/(
l								Keepe	r of The N	lational R	egister	
			-									
l	Date	April :	30, 19 7 5				Date		T HULL	0 1971	/	
Ì						╙						0 931-894
											GI	- 11 4 4 1 4 4 4

Form 10-300a (July 1969)

UNITED STATES DEPARTMENT OF THE INTERIOR NATIONAL PARK SERVICE

NATIONAL REGISTER OF HISTORIC PLACES INVENTORY - NOMINATION FORM

(Continuation Sheet) 2

STATE	
New Hampshire	
COUNTY	
Coos	
FOR NPS USE ONL	Υ
ENTRY NUMBER	DATE
11 nini 1	1 1975

(Number all entries)

8. Significance, continued.

Education/Preservation

It is further significant in that it was preserved for nearly one hundred and sixty years by one family who refused many temptations to sacrifice it and who recently saw fit to convey it to the Lancaster Historical Society to be able to preserve it for perpetuity. It is now an historical museum serving the community, area and state as a depository and source of historical information and education.



Form 10-300a (July 1969)

UNITED STATES DEPARTMENT OF THE INTERIOR NATIONAL PARK SERVICE

NATIONAL REGISTER OF HISTORIC PLACES INVENTORY - NOMINATION FORM


(Continuation Sheet) 3

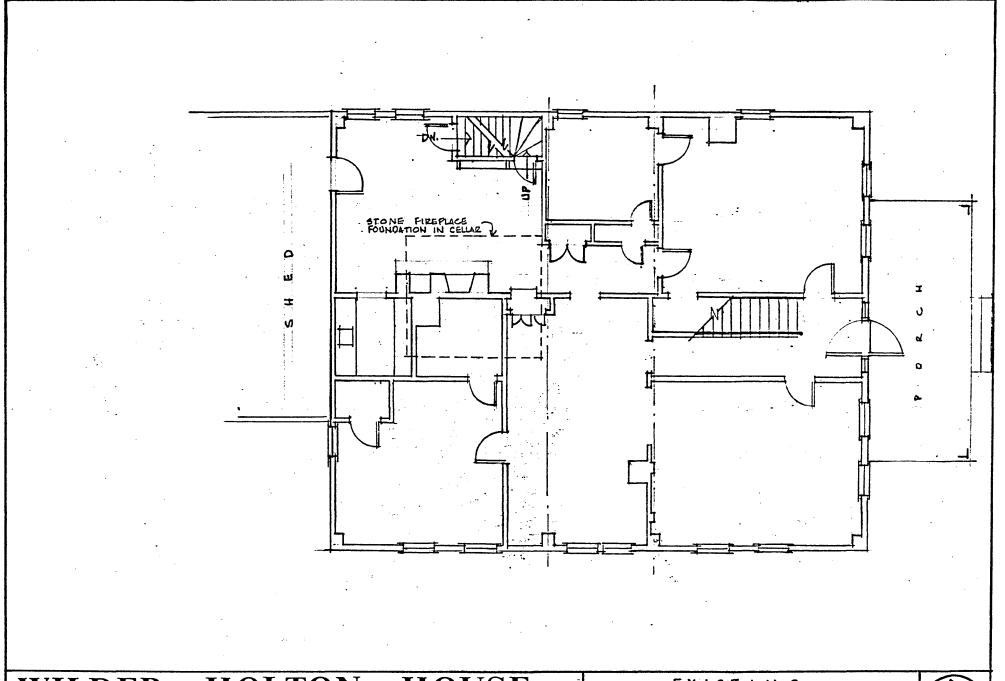
STATE		
New Hampshire		
COUNTY		
Coos		
FOR NPS USE ON	LY	
ENTRY NUMBER		DATE
.:UN	11	1975

(Number al	l entries)
------------	------------

- 10. GEOGRAPHICAL DATA, continued
- 10.2 UTM References

Zone 19
Easting 2-95-425 050
Northing 49-30-760





WILDER - HOLTON HOUSE

LANCASTER HISTORICAL SOCIETY 226 MAIN STREET . LANGASTER, N.H. 03684 GROUND FLOOR

PLAN

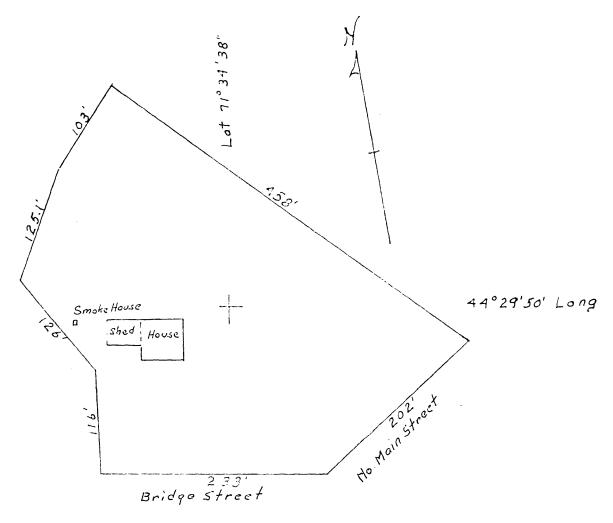
DRAWN:

SCALE: 18 = 1'-0"

DATE: 3.17.75



Plan of Lancaster Historical Society Property Lancaster, New Hampshire



Scale 1" = 100'