

PHOTOGRAPHER:UnknownPHOTO DATE:1929-30NEGATIVE AT:Jacka Photography, Phoenix, AzNEGATIVE FILE #:HP-1

DESCRIPTIVE DATA:

First campsite at Sun-Up Ranch. (Looking west) Jerry A. and Rose Jacka in photo.





PHOTOGRAPHER: Unknown PHOTO DATE: 1930/1932 NEGATIVE AT: Jacka Photography, Phoenix, Az NEGATIVE FILE #: HP-2 DESCRIPTIVE DATA: Tent site during construction of first dwelling at Sun-Up Ranch. (Looking north) Left to right: Jerry A. Jacka, Josephine Kubes and Rose Jacka.

> /€RRY JACKA PHOTOGRAPHY J P. O. BOX 9043 PHOENIX, ARIZ. 85068 602/944-2793





PHOTOGRAPHER: PHOTO DATE:	Rose Jacka Probably 1930	
NEGATIVE AT: NEGATIVE FILE #:	Jacka Photography, HP-4	Phoenix, Az

DESCRIPTIVE DATA:

Construction of first dwelling at Sun-Up Ranch. (Later became center room of ranch house). (Looking west) Jerry A. Jacka in photo.

.





PHOTOGRAPHER:Jerry A. JackaPHOTO DATE:Probably 1930NEGATIVE AT:Jacka Photography, Phoenix, AzNEGATIVE FILE #:HP-5

DESCRIPTIVE DATA:

Construction of first dwelling at Sun-Up Ranch (looking west). (Later became center room of ranch house). Rose Jacka "chinking" between building stones with small rocks and concrete. STRUCTURE #: A





HP-5



PHOTOGRAPHER:UnknownPHOTOD DATE:1933NEGATIVE AT:Jacka Photography, Phoenix, AzNEGATIVE FILE #:HP-82

DESCRIPTIVE DATA:

Construction phase of main Sun-Up Ranch house. Stone and concrete walls nearing completion. Front of house (Looking southwest). Jerry A. Jacka holding building stone at right of dwelling.



HP-82



PHOTOGRAPHER:Jerry A. JackaPHOTO DATE:1933NEGATIVE AT:Jacka Photography, Phoenix, AzNEGATIVE FILE #:HP-80

DESCRIPTIVE DATA:

Beginning construction of front wall of main Sun-Up Ranch house. Wall is visible at right side of original one-room dwelling which became the center roon of the house. Front door frame appears near center of photo.





PHOTOGRAPHER:UnknownPHOTO DATE:February 17, 1932NEGATIVE AT:Jacka Photography, Phoenix, AzNEGATIVE FILE #:HP-6DESCRIPTIVE DATA:HP-6

Sun-Up Ranch. First dwelling at left. Mr & Mrs Fred Mayer lived in tent and soon homesteaded the adjoining section of land. (Looking north) Left to right: Josephine Kubes, Jerry A. Jacka, Rose Jacka and Blanche Mayer.





PHOTOGRAPHER:UnknownPHOTO DATE:February 18, 1933NEGATIVE AT:Jacka Photography, Phoenix, AzNEGATIVE FILE #:HP-9

DESCRIPTIVE DATA:

First dwelling at Sun-Up Ranch. This room is now center room of ranch house. Windows retained in center room to allow cross ventilation (See #HP-57) (Looking northwest) Left to right: Jerry A. Jacka, Josephine Kubes and Rose Jacka.






PHOTOGRAPHER:Jerry A. JackaPHOTO DATE:Early 1930s (probably 1934-35)NEGATIVE AT:Jacka Photography, Phoenix, AzNEGATIVE FILE #:HP-12

DESCRIPTIVE DATA:

Windmill and concrete/stone water tank at left (later converted to tool shed/tack room). Pack train from sheep drive being loaded with barrels of water. (Looking north)

STRUCTURE #: E & F






PHOTOGRAPHER:Jerry A. JackaPHOTO DATE:Early 1930sNEGATIVE AT:Jacka Photography, Phoenix, AzNEGATIVE FILE #:HP-18

DESCRIPTIVE DATA:

247- 2-0-

Sheep watering at Sun-Up Ranch. (Looking northeast)



41-18



PHOTOGRAPHER:	Rose Jacka
PHOTO DATE:	Early 1930s
NEGATIVE AT:	Jacka Photography, Phoenix, Az
NEGATIVE FILE #:	HP-17

DESCRIPTIVE DATA:

Guest cabin which was originally living quarters for ranch hand, Bob Slusser (left). Jerry A. Jacka (right) and an unknown cowboy or sheepman (center). (Looking north)





PHOTOGRAPHER:Rose JackaPHOTO DATE:1939-40NEGATIVE AT:Jacka Photography, Phoenix, AzNEGATIVE FILE #:HP-32

DESCRIPTIVE DATA:

Front of Sun-Up Cafe (later destroyed for I-17 Highway Right-of-Way.) Looking west. Jerry A. Jacka on horseback.

۰.

STRUCTURE #: Demolished

JERRY-JACKA PHOTOGRAPHY P. O. BOX 9043 PHOENIX, ARIZ, 85089; 692/944-2799

HP-32



PHOTOGRAPHER: PHOTO DATE:	Jerry D. Jacka April 1985	
NEGATIVE AT:	Jacka Photography, Phoenix, A	
NEGATIVE FILE #:	HP-54	١Z

DESCRIPTIVE DATA:

Front of Sun-Up Ranch house. Constructed between 1929 and 1935. Roof extended to cover front concrete "patio" in 1946. Metal sash also replaced old wood windows, but original wood window casings remain to house sash. (Looking southwest) STRUCTURE #: A & R

Andrea Standard Barrier Standard Standard Standard Standard Standard

JÉRRY JACKA PHOTOGRAPHY P. 0. BOX 9043 PHOENIX, ARIZ. 85089 602/944-2798

HARADIONS AROLDEARS



PHOTOGRAPHER:Jerry D. JackaPHOTO DATE:April 1985NEGATIVE AT:Jacka Photography, Phoenix, AzNEGATIVE FILE #:HP-55

DESCRIPTIVE DATA:

South wall of Sun-Up Ranch house. A screen sleeping porch was originally located in dwelling at far left end. During 1945, stone pillars were extended above the low walls and metal sash was added to make an enclosed bedroom. (Looking northwest). STRUCTURE #: A & B






PHOTOGRAPHER:Jerry D. JackaPHOTO DATE:April 1985NEGATIVE AT:Jacka Photography, Phoenix, AzNEGATIVE FILE #:HP-56

DESCRIPTIVE DATA:

Rear and north sides of Sun-Up Ranch house. (Looking southeast)

STRUCTURE #: A & B



HP-56



PHOTOGRAPHER: PHOTO DATE:	Jerry D. Jacka April 1985	
NEGATIVE AT: NEGATIVE FILE #:	Jacka Photography, Phoenix, A HP-59	z

DESCRIPTIVE DATA:

Living room of Sun-Up Ranch house. Note original ceiling/roof. Patch to cover stovepipe hole in roof (distant left). Fireplace added in 1948. Original finely troweled concrete floors.

STRUCTURE #: A & B






PHOTOGRAPHER:	Jerry	D. Jacka		
PHOTO DATE:	April	1985		
NEGATIVE AT:	Jacka	Photography,	Phoenix.	A 7
NEGATIVE FILE #:	HP-57	, J-1-,		

DESCRIPTIVE DATA:

Center room of Sun-Up Ranch house. Interior of the first dwelling. Note rough stone interior walls and windows at left and right. Although originally "outside" windows, they were retained to allow cross ventilation through kitchen (right) and screen porch/ bedroom (left). Finely troweled concrete floors visible.

STRUCTURE #: A & B





PHOTOGRAPHER:	Jerry D. Jacka	
PHOTO DATE:	April 1985	
NEGATIVE AT:	Jacka Photography, Phoenix, Az	,
NEGATIVE FILE #:	HP-61	'

DESCRIPTIVE DATA:

Driveway at Sun-Up Ranch. Note desert vegetation. Citrus orchard visible to left and right of windmill. (Looking northwest)





PHOTOGRAPHER:Jerry D. JackaPHOTO DATE:April 1985NEGATIVE AT:Jacka Photography, Phoenix, AzNEGATIVE FILE #:HP-58

DESCRIPTIVE DATA:

Kitchen of Sun-Up Ranch house. Ceiling consists of original 2 x 4 rafters and tongue-and-groove roof which still serves as roof and ceiling. Note window of first dwelling (left) which is now the center room and finely troweled concrete floor.

STRUCTURE #: A & B

JERRY JACKA PHOTOGRAPHY P. O. BOX 9043 (NOENIX, ARIZ. 8500) 602/944-2750

HP-58



PHOTOGRAPHER:Jerry D. JackaPHOTO DATE:April 1985NEGATIVE AT:Jacka Photography, Phoenix, AzNEGATIVE FILE #:HP-66

DESCRIPTIVE DATA:

Smallest of two guest cabins at Sun-Up Ranch constructed about 1933. Originally served as quarters for ranch hand. (Looking southeast)

STRUCTURE #: C

ERRY JACKA, PHOTOGRAGNY P. G. BOX SOAS PHOENIX, ARIZ. 6500 602/944-2783

HP-66



PHOTOGRAPHER:Jerry D. JackaPHOTO DATE:April 1985NEGATIVE AT:Jacka Photography, Phoenix, AzNEGATIVE FILE #:HP-67

DESCRIPTIVE DATA:

Largest of two guest cabins at Sun-Up Ranch constructed about 1933-34. (Looking southeast)

STRUCTURE #: D



67



PHOTOGRAPHER:Jerry D. JackaPHOTO DATE:April 1985NEGATIVE AT:Jacka Photography, Phoenix, AzNEGATIVE FILE #:HP-65

DESCRIPTIVE DATA:

Sun-Up Ranch. Tool shed and tack room constructed from original concrete and stone water storage tank. (Looking northwest)

STRUCTURE #: E

JERRY JACKA PHOTOGRAPHY P. O. BOX 9043 PHOENIX, ANIZ. 85009 602/948-2783



PHOTO DATE:	Jerry D. Jacka April 1985	
NEGATIVE AT: NEGATIVE FILE #:	Jacka Photography, Phoenix, A HP-64	z

DESCRIPTIVE DATA:

DITORIO

· · · · ·

Sun-Up Ranch. Elevated water tanks and windmill. Concrete water storage tank at right constructed about 1949. Tool shed and tackroom constructed from stone water tank is visible behind tank towers. (Looking north) STRUCTURE #: F

> JERRY JACKA PHOTOGRAPHY P. O. BOX 9043 PHOENIX, ARIZ. 85000 602/944-2793



+P-64



PHOTOGRAPHER:Jerry D. JackaPHOTO DATE:January 1980NEGATIVE AT:Jacka Photography, Phoenix, AzNEGATIVE FILE #:HP-70 A

DESCRIPTIVE DATA:

Sun-Up Ranch appears in center (see outline). Gavilan Peak at top left, I-17 runs diagonally across center. New River also runs diagonally from left center to lower right. (Looking east to northeast).



HP-70



PHOTOGRAPHER:Jerry D. JackaPHOTO DATE:January 1980NEGATIVE AT:Jacka Photography, Phoenix, AzNEGATIVE FILE #:HP-70 B

DESCRIPTIVE DATA:

Sun-Up Ranch dwellings in foreground. I-17 frontage road at bottom of print. Main ranch house (largest roof area) and citrus orchard in center. Earthen dam (stock pond) at right front. Cleared area to right of driveway (center) is area used for watering sheep during 1930s. (Looking west).

> JERRY JACKA PHOTOGRAPHY P. O. BOX 9043 PHOENIX, ARIZ. 85005 602/944-2793

