Un	Form 10-900 ited States Department of the Interior	OMB No. 1024-0	⁰¹⁸ 994	
1212	tional Park Service ational Register of Historic Place	ces Registration Form	Arten parts	
Bul doc	a form is for use in nominating or requesting determinations for individual etin, <i>How to Complete the National Register of Historic Places Registra</i> umented, enter "N/A" for "not applicable." For functions, architectural gories and subcategories from the instructions.	ion Form. If any item does not apply to the prope classification, materials, and areas of significance, e	erty being	
1.	Name of Property Historic name: <u>Roanoke River & Railroad Histori</u> Other names/site number: VDHR# <u>128-6393</u> Name of related multiple property listing: <u>N/A</u> (Enter "N/A" if property is not part of a multiple p	c District NAT. REGISTER OF NATIONAL PA	HISTORICS	
2.	Location Street & number: <u>Albemarle Avenue</u> , SE; Fourth S Avenue, SE; Williamson Road, SE.	Street, SE; Jefferson Street, SE; Walr	<u>1ut</u>	
	City or town: <u>Roanoke</u> State: <u>Virginia</u> County: <u>Not For Publication:</u> <u>N/A</u> Vicinity: <u>N/A</u>	ndependent City		
3.	State/Federal Agency Certification			
	As the designated authority under the National His	toric Preservation Act, as amended,		
	I hereby certify that this \underline{x} nomination reque documentation standards for registering properties and meets the procedural and professional requires	in the National Register of Historic		
	In my opinion, the property \underline{x} meets $\underline{\ }$ does not recommend that this property be considered significance:	수 있는 것 같은 것이 있는 것이 같은 것은 것은 것은 것이 있는 것이 있는 것이 없는 것이 없는 것이 것이 없는 것이 것이 없는 것이 없	. I	
	nationalstatewidel	ocal		
	Applicable National Register Criteria:			
	$\underline{x} A \underline{B} \underline{x} C \underline{D}$			
	2000	10/4/1 3		
	Signature of certifying official/Title:	Date		
	Virginia Department of Historic Resources			
	State or Federal agency/bureau or Tribal Gover	nment		
	In my opinion, the property meets does no	t meet the National Register criteria.		
	Signature of commenting official:	Date	-	
	Title :	State or Federal agency/bureau or Tribal Government		
	1			

National Park Service / National Register of Historic Places Registration Form NPS Form 10-900 OMB No. 1024-0018

Roanoke River & Railroad Historic District

Name of Property

Roanoke, VA County and State

4. National Park Service Certification

I hereby certify that this property is:

- ✓ entered in the National Register
- _____ determined eligible for the National Register
- ____ determined not eligible for the National Register
- ____ removed from the National Register
- ____ other (explain:)

Signature of the Keeper

Date of Action

12.24.1

5. Classification

Ownership of Property

Private:	x
Public – Local	x
Public – State	
Public – Federal	

Category of Property

Building(s)	
District	x
Site	
Structure	
Object	

Roanoke River & Railroad Historic District Name of Property Roanoke, VA County and State

Number of Resources within Property

(Do not include previously listed resources in the count) Contributing Noncontributing

13	4	buildings
0	0	sites
3	2	structures
0	1	objects
16	7	Total

Number of contributing resources previously listed in the National Register _____2

6. Function or Use

Historic Functions

<u>COMMERCE/TRADE: warehouse</u> <u>INDUSTRY/PROCESSING/EXTRACTION: manufacturing facility</u> <u>INDUSTRY/PROCESSING/EXTRACTION: industrial storage</u> <u>TRANSPORTATION: rail-related</u> TRANSPORTATION: road-related

Current Functions

<u>COMMERCE/TRADE: business</u> <u>COMMERCE/TRADE: warehouse</u> <u>INDUSTRY/PROCESSING/EXTRACTION: industrial storage</u> <u>TRANSPORTATION: rail-related</u> <u>TRANSPORTATION: road-related</u> VACANT/NOT IN USE

Roanoke River & Railroad Historic District Name of Property Roanoke, VA County and State

7. Description

Architectural Classification

NO STYLE

MODERN MOVEMENT: Art Deco

MIXED

Materials:

Principal exterior materials of the property:

FOUNDATION: CONCRETE WALLS: BRICK, METAL (tin), METAL (iron) ROOF: METAL (tin), STONE (slate), TERRACOTTA

Narrative Description

Summary Paragraph

The Roanoke River & Railroad Historic District is located in the southeast section of the City of Roanoke, Virginia. The area is situated on 47 acres between South Jefferson Street to the west and the Roanoke River to the east with railroad tracks running through the middle of the district. The district developed as an industrial center in the late nineteenth and early twentieth centuries with the completion of the Roanoke & Southern Railway and Virginian Railway lines. A number of industrial enterprises emerged along the rail lines as the city grew. The buildings that remain in the district are the Virginian Railway Passenger Station, several warehouses, a few former manufacturing facilities, and a streetcar barn. Of the 23 total resources, 16 (70%) are contributing and 7 (30%) are non-contributing. The resources in the district relate to the railroad tracks rather than the streets. Most of the buildings are located along the former route of Walnut Avenue, which is now bypassed by the Walnut Avenue Bridge. The district boundaries are generally formed by Albemarle Avenue on the north; the Roanoke River on the east; and the east sides of South Jefferson Street and Interstate 581 on the west.

Roanoke River & Railroad Historic District Name of Property Roanoke, VA County and State

Narrative Description

The Roanoke River & Railroad Historic District is located on 47 acres in Southeast Roanoke. The district, bisected by train tracks, is bounded by the Roanoke River to the east and South Jefferson Street to the west. The area encompasses 23 resources, including the Virginian Railway Passenger Station (128-6461, NRHP 2003) and the Virginia Can Company / S.H. Heironimus Company Warehouse (128-5455, NRHP 2006). The district also includes a former streetcar barn, various warehouses, several former manufacturing facilities, a building related to railroad operations, and two bridges. Almost all of the primary resources within the district were constructed between 1905 and the late 1920s. The majority of the resources are located along the former route of Walnut Avenue, which is now bypassed by the Walnut Avenue Bridge (128-5433, NRHP eligible). These buildings are accessed by a ramp leading from the bridge to the unnamed and unpaved streets below. A large tract of land, once occupied by the expansive Adams, Payne & Gleaves Lumber Company, is located south of the Virginian Railway Passenger Station and the Walnut Avenue Bridge. A long, one-story brick lumber shed stands alone on the parcel. The building was historically surrounded by a livery stable, a warehouse, a water plant, a planing mill, and a coal storage building. The northern end of the district extends to Albemarle Avenue and includes resources along Fourth Street and Williamson Road. The buildings in the district continue to relate more directly to the railroad tracks than to any specific street. The road patterns around the district have changed considerably since the buildings were constructed, particularly with the completion of Interstate 581.

The buildings in the district are functional in design and construction with minimal detailing. The exception is the Virginian Railway Passenger Station, which was designed and constructed by the railroad company in 1909 in an eclectic style. The passenger station features a low-hipped roof of terra cotta tile with dormers and wide overhanging eaves. The yellow brick building consists of two sections - the passenger station and the express baggage and freight station, with a central covered walkway connecting them.

The industrial buildings in the district are predominately steel-frame structures with concrete or brick curtain walls. The buildings are generally one or two stories in height, with either a gabled roof with a monitor or a flat roof with a parapet. Windows extend along the side elevations to provide light, and loading docks and freight doors provide access. Detailing is minimal, usually limited to patterned or corbelled brickwork. The exception is the Dominion Metal Products building (ca. 1912) with its steel frame construction clad in decorative pressed tin that simulates a foundation of coursed stone, brick walls, and window and door trim of dressed stone.

The Walnut Avenue Bridge (1927) and the Jefferson Street Bridge (1928) lend an air of sophistication to the industrial area, as they connect to the early twentieth-century residential subdivisions of Riverland (128-5476, NRHP 2013) to the east and South Roanoke to the south. These ornate metropolitan-style concrete bridges feature "Egyptian Babylonian" style parapets and obelisk-shaped lamp posts. The Walnut Avenue Bridge features a ramp, with the same articulation, that leads from the bridge to the industrial buildings below.

Statement of Integrity

The Roanoke River & Railroad Historic District retains a relatively high level of integrity. Most of the extant buildings remain relatively intact with minimal alterations and are in relatively good condition. Of the 23 total resources in the district, including 17 buildings, 5 structures, and 1 object, there are 13 contributing buildings and 3 contributing structures. The two rail lines also remain active.

Roanoke River & Railroad Historic District

Name of Property

Roanoke, VA County and State

Inventory

The following inventory lists the contributing resources within the Roanoke River & Railroad Historic District. It is organized alphabetically by street name and then numerically by street number. Each entry provides the address, building name (if applicable), date of construction, architectural style, current building use, VDHR File number, and the contributing status within the district. Whether a building is considered contributing or non-contributing was determined based on its integrity as it supports Criterion A (Industry and Transportation) and Criterion C (Architecture) during the Period of Significance (1892-1959).

Albemarle Avenue, SE

315 Albemarle Avenue, SE 128-5455 Primary Resource Information: Factory, Stories 2.00, Style: No Style, 1912	Other DHR Id #: 128-	6393-0001	
Individual Resource Status: Factory	Contributing	Total:	1
Fourth Street, SE			
1119 Fourth Street, SE 128-5456 Primary Resource Information: Ice House, Stories 2.00, Style: No Style, 1915	Other DHR Id #: 128	6393-0002	
Individual Resource Status: Ice House	Contributing	Total:	1
1131 Fourth Street, SE 128-6393-0003 Primary Resource Information: Warehouse, Stories 1.00, Style: No Style, 195	Other DHR Id #: 0		
Individual Resource Status: Warehouse	Contributing	Total:	1
Individual Resource Status: Shed	Non-Contributing	Total:	1
Jefferson Street, SE			
Jefferson Street, SE 128-5435 Primary Resource Information: Bridge, Stories 0.00, Style: Art Deco, 1928	Other DHR Id #: 128	-6393-0004	
Individual Resource Status: Bridge	Contributing Structure	Total:	1
1402 Jefferson Street, SE 128-5461 Primary Resource Information: Depot, Stories 1.00, Style: Mixed, 1909	<i>Other DHR Id #:</i> 128	-6393-0005	
Individual Resource Status: Depot	Contributing	Total:	2
1620 Jefferson Street, SE 128-6393-0006 Primary Resource Information: Warehouse, Stories 1.00, Style: No Style, 190	Other DHR Id #: 6		
Individual Resource Status: Warehouse	Contributing	Total:	1
Walnut Avenue, SE			
Walnut Avenue, SE 128-5433 Primary Resource Information: Bridge, Stories 0.00, Style: Art Deco, 1927	Other DHR Id #: 128	-6393-0008	
Individual Resource Status: Bridge	Contributing Structure	Total:	1
323 Walnut Avenue, SE and 316 Walnut Avenue, SE 128-5458	Other DHR Id #: 128	-6393-0009	

Section 7 page 6

Roanoke River & Railroad Historic District	Roanoke, VA		_
ame of Property Primary Resource Information: Warehouse, Stories 1.00, Style: N	County and State		
Frimary Resource Information: Warehouse, Stories 1.00, Style: IN	10 Style, 1912		
Individual Resource Status: Warehouse	Contributing	Total:	
Individual Resource Status: Garage	Contributing	Total:	
326 Walnut Avenue, SE 128-5459	Other DHR Id #: 128	-6393-0010	
Primary Resource Information: Warehouse, Stories 2.00, Style: N	lo Style, 1927		
Individual Resource Status: Warehouse	Contributing	Total:	
Individual Resource Status: Dock	Contributing Structure	Total:	
330 Walnut Avenue, SE 128-5460	Other DHR Id #: 128	-6393-0011	
Primary Resource Information: Factory, Stories 1.00, Style: No S	tyle, 1912		
Individual Resource Status: Factory	Contributing	Total:	
338 Walnut Avenue, SE 128-5457	Other DHR Id #: 128	-6393-0012	
Primary Resource Information: Factory, Stories 1.00, Style: No S	ityle, 1911		
Individual Resource Status: Factory	Contributing	Total:	
Individual Resource Status: Office/Office Building.	Non-Contributing	Total:	
Individual Resource Status: Shelter	Non-Contributing Structu	ire Total:	
Villiamson Road, SE			
1255 Williamson Road, SE 128-5462 Primary Resource Information: Warehouse, Stories 2.00, Style: N	Other DHR Id #: 128 No Style, 1910	-6393-0013	
Individual Resource Status: Warehouse	Contributing	Total:	
Individual Resource Status: Office/Office Building	Non-Contributing	Total:	
1406 Williamson Road, SE 128-6393-0007	Other DHR Id #:		
Primary Resource Information: Rail-Related, Stories 1.00, Style:	No Style, 1946		
Individual Resource Status: Rail-Related	Contributing	Total:	
Individual Resource Status: Rail-Related	Non-Contributing Struct	ure Total:	
Individual Resource Status: Rail-Related	Non-Contributing Object		
Individual Resource Status: Commercial Building	Non-Contributing	Total:	

Roanoke River & Railroad Historic District Name of Property Roanoke, VA County and State

8. Statement of Significance

X

Applicable National Register Criteria

- X A. Property is associated with events that have made a significant contribution to the broad patterns of our history.
 - B. Property is associated with the lives of persons significant in our past.
 - C. Property embodies the distinctive characteristics of a type, period, or method of construction or represents the work of a master, or possesses high artistic values, or represents a significant and distinguishable entity whose components lack individual distinction.
 - D. Property has yielded, or is likely to yield, information important in prehistory or history.

Criteria Considerations

A. Owned by a religious institution or used for religious purposes
B. Removed from its original location
C. A birthplace or grave
D. A cemetery
E. A reconstructed building, object, or structure
F. A commemorative property
G. Less than 50 years old or achieving significance within the past 50 years

Roanoke River & Railroad Historic District Name of Property

Areas of Significance

ARCHITECTURE COMMERCE INDUSTRY TRANSPORTATION

Period of Significance

1892-1959

Significant Dates

Significant Person

N/A

Cultural Affiliation

Architect/Builder Norfolk & Western Railway Virginian Railway Company R.C. Churchill Company Roanoke, VA County and State

Roanoke River & Railroad Historic District Name of Property Roanoke, VA County and State

Statement of Significance Summary Paragraph

The tract of land along the Roanoke River in Southeast Roanoke developed quickly as an industrial center with the completion of the Roanoke & Southern Railway in 1892 and the Virginian Railway line in 1909. The industries that located along these two rail lines reflected the tremendous growth Roanoke experienced with the construction of the railroads. From lumber yards to iron and bridge works, the industries were directly tied to either the construction of the railroad or the many houses built during the early boom years of Roanoke.

The Roanoke River & Railroad Historic District is eligible for inclusion in the National Register of Historic Places under Criterion A in the areas of commerce, industry, and transportation for its role in the industrial development of the City of Roanoke as it rapidly grew after the construction of the railroad lines. The district is also eligible under Criterion C in the area of architecture as the construction, design, and siting of the various buildings reflects their unique functions and the period in which they were built. The Roanoke River & Railroad Industrial Historic District is significant on the local level for the period from 1892, the completion of the Roanoke & Southern Railway line, to 1959, when the Virginian Railway merged with Norfolk & Western and the station was no longer used for freight or passenger traffic. By this time, the other industries had also ceased to operate in their original capacities.

Narrative Statement of Significance

EXPANSION OF THE RAILROADS

The City of Roanoke blossomed in the late nineteenth century with the rapid expansion of the railroads. An era of tremendous growth and prosperity began after the Norfolk & Western Railroad chose to locate its new headquarters in the city in 1882. Other steam railroad companies followed suit and established in Roanoke in the following decades. A group of local businessmen formed the Roanoke & Southern Railway Company of Virginia in Roanoke in 1887. The company quickly merged with the Roanoke & Southern Railway Company of North Carolina and began to construct a rail line between Roanoke and Salem, North Carolina. The line, completed in January 1892, was immediately leased to Norfolk & Western and was purchased outright by them in 1906.¹

A year later, an industrial entrepreneur by the name of Henry Huttleston Rogers obtained a charter to create the Virginian Railway by consolidating the Deepwater and Tidewater rail lines. The new line would connect the West Virginia coal fields to the Sewells Point coal pier at Hampton Roads. The final portion of the track was laid in January 1909. Soon after, the rail company invested in a passenger depot in Roanoke, since it stood at the center of the line. The passenger depot was constructed between South Jefferson Street and Walnut Avenue (See Figure 1). The Virginian Railway operated as a successful competitor to the Norfolk & Western Railway for a number of years before it was absorbed by Norfolk & Western in 1959.²

INDUSTRIAL GROWTH IN SOUTHEAST ROANOKE

Industrial enterprises began to develop near the rail lines in Southeast Roanoke along the Roanoke River after the completion of the Virginian Railway. Prior to the construction of the new line, industrial development was concentrated along the Norfolk & Western Railroad line on Norfolk Avenue and Shenandoah Avenue in Northwest Roanoke. While both railroads dealt primarily with the transport of

Roanoke River & Railroad Historic District

Name of Property

Roanoke, VA County and State

coal, they also shipped other products, as well. The Sanborn Fire Insurance Maps show a number of industries that located on the narrow tract of land between the Roanoke River and the railroad lines in the early twentieth century. These industries largely specialized in the manufacture of building materials, as well as the production and transportation of agricultural products (See Figure 2).

LUMBER MILLS

Many lumber mills located in Southeast Roanoke at the start of the early twentieth century building boom to take advantage of the rail system for transporting their materials. The main companies in the area at the time were Adam, Payne & Gleaves, H.H. Lumber, Exchange Lumber, and Magic City Lumber. The largest lumber yard in the vicinity was Adams, Payne & Gleaves, founded in 1906 (See Figures 3-5). The opportunities in the construction industry first attracted Lynchburg natives L.G. Payne and the Adams Brothers to establish the Roanoke Brick Plant in 1890 in the area west of South Jefferson Street that is known today as South Roanoke Park. The business soon expanded with the addition of Taylor Gleaves as a partner and the establishment of the Adams, Payne & Gleaves Lumber Company in 1906. The sprawling lumber yard, located between the Roanoke River and South Jefferson Street, consisted of numerous lumber sheds, a planing mill, a dressed lumber shed, a warehouse, stables and a coal storage building.³ After suffering a fire in 1906, a water plant became a prominent feature on the property. The enterprise expanded in 1908 when it bought out the Magic City Lumber Company, which was located along the railroad tracks, between Jefferson Street and the Roanoke River.⁴ The successful company advertised in the city directory to have "Everything for a Building, but the Hardware."⁵

Another significant lumber company that located near the rail lines was the Exchange Lumber Company. The enterprise was formed by T.W. Goodwin, S.W. Jamison, B.P. Huff, and James P. Woods in 1899. The founders purchased a parcel on Williamson Road in 1906. The company doubled its yard capacity in the same year. The site included a lumber shed and a building that housed bench work, sawing, and planing functions.⁶ The Exchange Lumber Company sold its land and buildings to the Skyline Lumber Company in 1941. By that time, a mill work building was added on to the original saw mill, at the northern end of the lot.⁷ The property continued as a lumber yard until 1963.

MANUFACTURING

Roanoke saw an increase in manufacturing interests at the start of the twentieth century.⁸ Many manufacturers located on land proximate to the rail lines to facilitate the shipment of their products. One of these enterprises was Roanoke Iron & Bridge Works, organized in February 1906. The company was founded to construct bridgework for municipalities. The company was originally contracted by the larger, more established Virginia Bridge and Iron Company to erect bridges in the field. The contract was severed in 1911, and the company built its own shops at the intersection of the Virginian and Norfolk & Western railways (See Figure 6). Roanoke Iron & Bridge Works operated throughout the southern states, with branch offices in Georgia, South Carolina, and Florida. The company was contracted locally to build the Wasena Bridge for the Wasena Land Company. By 1912, the company had constructed 600 bridges and employed 350 men.⁹

Another manufacturer that located strategically along the rail lines was the Dominion Metal Products Corporation, which was organized by a group of local businessmen in 1911. The President and General Manager of the operation was James B. Botts and the Vice President was J.W. Hancock. The plant was constructed on the north side of Walnut Avenue, just east of the railroad lines (See Figure 7). A variety of metal products, including corrugated metal culverts and sheet metal building materials, were manufactured inside of the plant. The enterprise specialized in the production of rust-resistant metal and

Roanoke River & Railroad Historic District

Roanoke, VA

Name of Property "Acme and Imperial" riveted culverts. The exterior of the building showcased the products manufactured by the company.¹⁰

OTHER INDUSTRIES

The Virginia Can Company and the Roanoke City Mills appeared along the rail lines as Roanoke became a major shipping center for the agricultural products cultivated in the surrounding rural areas. The Virginia Can Company, built on Albemarle Avenue in 1912, was the first and largest local manufacturer of tin cans (See Figure 8). The recently demolished Roanoke City Mills were built in 1916, between South Jefferson Street and Adams, Payne & Gleaves. The large complex included grain silos, a flour mill, and a warehouse. Adjacent to the Virginia Can Company was the Citizens Crystal Ice Company, which is now occupied by Roanoke Fruit & Produce. Ice houses were historically located along rail lines to supply ice to railroads for the purpose of preserving perishable freight. The building was constructed adjacent to the tracks to keep the handling of the ice to a minimum.¹¹

TRANSPORTATION

The growth and development of Roanoke was influenced by the streetcar lines that opened up new areas for suburban expansion in the first quarter of the twentieth century. The Roanoke Railway & Electric Company (RR & E Co.) organized in 1887 with the first streetcar line to Vinton operating by 1899. The first power station and car house were located on Earnest Avenue (now Norfolk Avenue, SW), on land later occupied by the Norfolk & Western freight station.¹² In 1907, the RR & E Co. located its new power plant on the south side of Walnut Avenue. A car barn and a car repair shop were built next to the power plant in 1912 (See Figure 9). The repair shop was situated behind the car barn and included machine, paint, and woodworking shops.¹³

Within 15 years of laying its initial streetcar line, the RR & E Co. had added eight more lines, including: South Roanoke, West End and Norwich in 1890; Northeast and Franklin Road in 1892; Belmont in 1905; Highland in 1908; Raleigh Court in 1911; and Ninth Street in 1914.¹⁴ As part of this tremendous growth, the RR & E Co. announced plans in 1916 for a \$250,000 expansion of the car barns on Walnut Avenue in order to double their capacity.¹⁵ At its peak in 1925, the company operated approximately 50 cars over more than 30 miles of track. The rise of the automobile soon led to the decline of the streetcar. The RR & E Co. began removing its streetcar lines in 1937.¹⁶ Streetcar lines no longer existed in Roanoke by 1948.

A major transportation improvement took place in the district in the late 1920s when the Walnut Avenue and Jefferson Street bridges were constructed to provide easier passage over the railroad tracks. Prior to the construction of the Walnut Avenue Bridge, a smaller bridge existed to traverse the Roanoke River. A plan was in place to construct the Walnut Avenue Bridge across the Virginian Railway tracks to Jefferson Street by 1925. Many property owners in the area feared that their land would be condemned or purchased outright and vehemently opposed the bridge. The main objector was F.W. Kling of the Adams, Payne & Gleaves Lumber Company.¹⁷ The concrete bridge with "Egyptian Babylonian" features was finally completed in 1927 (See Figure 10). The Jefferson Street Bridge was completed a year later and connected the downtown to industries along South Jefferson Street, including Adams, Payne & Gleaves and the Roanoke City Mills. The construction of the Walnut Avenue Bridge and the Jefferson Street Bridge was a combined effort of the City of Roanoke and the railways. The R.C. Churchill Company was contracted as the builder and Benjamin H. Davis and Ambrose R. West were the project engineers for both projects. The bridges are both constructed in the Art Deco style and have similar features.

Roanoke River & Railroad Historic District Name of Property A NEW ERA Roanoke, VA County and State

Around the middle of the twentieth century, a few businesses in the district began to downscale or close and their buildings were sold to new industrial enterprises. The Adams, Payne & Gleaves lumber company began to downsize after the Great Depression and the death of the last partner, Taylor Gleaves, in 1936. By 1938, several of its buildings were leased out and used for non-lumber related business. In 1941, the lumber company ceased operating and the property was sold to the Virginia Scrap Iron and Metal Company in 1942. Strategically located near the railroads and the military offices along Reserve Avenue, the Virginia Scrap Iron Company took advantage of the scrap metal and iron market during and after World War II. The company continued to operate at this location until the end of the twentieth century. Similarly, the RR & E Co. buildings on Walnut Avenue were purchased by the Appalachian Power Company after the last of the streetcar lines were removed, circa 1948. The car barns were converted for warehouse and maintenance use. The power plant was eventually demolished in 1977.¹⁸ The Virginia Can Company (later the United States Can Company and the Continental Can Company) building became a clothing factory in 1952 and the warehouse for the local S.H. Heironimus department store chain in 1963. In 1959, the Virginian Railway merged with Norfolk & Western and the depot is no longer used for freight or passenger traffic.

Today, a cohesive collection of the original industrial buildings remain in the district. Most of the buildings associated with the former Adams, Payne & Gleaves lumber company and all of the buildings associated with the Roanoke City Mills were demolished circa 2010 as part of the South Jefferson Redevelopment project. The Virginia Can Company / S.H. Heironimus Company Warehouse has been rehabilitated for commercial use. A number of other buildings in the district are slated for rehabilitation, as well. The remaining buildings retain the industrial character of the district.

Roanoke River & Railroad Historic District Name of Property Roanoke, VA County and State

9. Major Bibliographical References

Bibliography

Barnes, Raymond. A History of Roanoke. Roanoke, VA: Commonwealth Press, 1968.

Blanton, Alison S. National Register Nomination: The Virginia Can Company, Roanoke, VA. Richmond, VA: The Virginia Department of Historic Resources, 2005.

Bruce, Carolyn Hale. Roanoke Past and Present. Norfolk, VA: The Donning Company, 1982.

Berg, Walter G. Buildings and Structures of American Railroads. New York: J. Wiley & Sons, 1893.

City of Roanoke, Department of Planning & Neighborhood Services. Roanoke, VA.

- Dalmas, James E. The Street Railways of Roanoke, Virginia. Roanoke, VA: Historical Society of Western Virginia, 2006.
- Hill Directory Company's Roanoke, Virginia City Directory. Richmond, Virginia: Hill Directory Company, Inc., 1912, 1915, 1920.

History Museum of Western Virginia, archives. Roanoke, VA.

- Jacobs, Edward B. Roanoke, Virginia, Its Location, Climate and Water Supply: Its Manufacturing, Commercial and Educational Advantages and General Desirability as a Place of Residence. Roanoke, VA: Stone Print & Mfg. Co, 1907.
- Jack, George S. and E.B. Jacobs. History of Roanoke County. Roanoke, VA: Stone Printing and Manufacturing Co., 1912.
- Pulice, Michael J. and John Kern. National Register Nomination: The Virginian Railway Passenger Station, Roanoke, VA. Richmond: Virginia Department of Historic Resources, 2002.
- Roanoke, Virginia: A City of Enterprise, Energy and Progress. Roanoke, VA: Published for Roanoke Booster Club under the auspices of the Association of Commerce, 1922.
- Sanborn Insurance Company, Sanborn Fire Insurance Maps: 1898, 1907, 1919, 1951. Roanoke, VA: Virginia Room, Roanoke City Public Library.
- Underwood and Underwood Aerial Photography, 1924. Roanoke, VA: Virginia Room, Roanoke City Public Library.

White, Clare. Roanoke: 1740-1982. Roanoke, Virginia: Roanoke Valley Historical Society.

Roanoke River & Railroad Historic District Name of Property Roanoke, VA County and State

Previous documentation on file (NPS):

- preliminary determination of individual listing (36 CFR 67) has been requested
- ____ previously listed in the National Register
- _____previously determined eligible by the National Register
- _____designated a National Historic Landmark
- _____ recorded by Historic American Buildings Survey #_____
- _____recorded by Historic American Engineering Record # _____
- _____ recorded by Historic American Landscape Survey # _____

Primary location of additional data:

- X State Historic Preservation Office
- ____ Other State agency
- ____ Federal agency
- ____ Local government
- _____ University
- ____ Other

Name of repository: Virginia Department of Historic Resources, Richmond, VA

Historic Resources Survey Number (if assigned): DHR File No. 128-6393

10. Geographical Data

Acreage of Property: 47 acres (approx.)

Use either the UTM system or latitude/longitude coordinates

Latitude/Longitude Coordinates

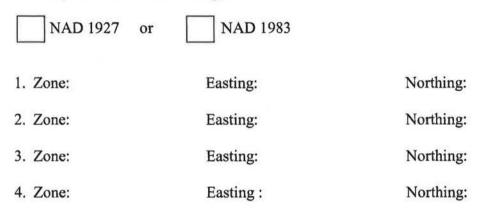
Datum if other than WGS84:_______(enter coordinates to 6 decimal places)

1. Latitude: 37.263256°	Longitude: -79.942722°
2. Latitude: 37.263256°	Longitude: -79.935499°
3. Latitude: 37.255407°	Longitude: -79.936367°
4. Latitude: 37.255407°	Longitude: -79.942722°

Roanoke River & Railroad Historic District Name of Property Roanoke, VA County and State

Or UTM References

Datum (indicated on USGS map):



Verbal Boundary Description

The boundary includes all tax parcels indicated within the boundary line on the attached Roanoke River & Railroad Historic District Tax Parcel Map.

Boundary Justification

The boundary encompasses the surviving industrial and railroad-related buildings and structures that were built along the rail lines as the city grew in the late nineteenth and early twentieth centuries. The resources within the district, with their functional design and minimal detailing, represent the industrial heritage of the area.

11. Form Prepared By

name/title: <u>Katherine V. Coffield & Alison S. Blanton</u> organization: <u>Hill Studio, PC</u> street & number: <u>120 Campbell Avenue SW</u> city or town: <u>Roanoke</u> state: <u>Virginia</u> zip code: <u>24011</u> e-mail: <u>ablanton@hillstudio.com</u> telephone: <u>540-342-5263</u> date: <u>May 2013</u>

Roanoke River & Railroad Historic District Name of Property Roanoke, VA County and State

Additional Documentation

Submit the following items with the completed form:

- Maps: A USGS map or equivalent (7.5 or 15 minute series) indicating the property's location.
- Sketch map for historic districts and properties having large acreage or numerous resources. Key all photographs to this map.
- Additional items: (Check with the SHPO, TPO, or FPO for any additional items.)

Roanoke River & Railroad Historic District Name of Property Roanoke, VA County and State

Photographs

Photo Log

Name of Property: Roanoke River & Railroad Historic District

City or Vicinity: Roanoke (City)

County:

State: Virginia

Photographer: Phillip Moore

Date Photographed: Spring 2013

Description of Photograph(s) and number, include description of view indicating direction of camera:

- Photo 1 of 10: Adams, Payne & Gleaves, looking SE
- Photo 2 of 10: Dominion Metal, looking SE
- Photo 3 of 10: Dominion Metal, looking SW

Photo 4 of 10: Garage, looking NW

- Photo 5 of 10: Streetcar Barn, looking SW
- Photo 6 of 10: Virginian Station & Walnut Avenue Bridge, looking NE
- Photo 7 of 10: Albemarle Avenue & Fourth Street, looking NE
- Photo 8 of 10: Exchange Lumber & Rail Related, looking SW
- Photo 9 of 10: Jefferson Street Bridge, looking SW
- Photo 10 of 10: Roanoke Iron & Bridge Works, looking NW

Paperwork Reduction Act Statement: This information is being collected for applications to the National Register of Historic Places to nominate properties for listing or determine eligibility for listing, to list properties, and to amend existing listings. Response to this request is required to obtain a benefit in accordance with the National Historic Preservation Act, as amended (16 U.S.C.460 et seq.).

Estimated Burden Statement: Public reporting burden for this form is estimated to average 100 hours per response including time for reviewing instructions, gathering and maintaining data, and completing and reviewing the form. Direct comments regarding this burden estimate or any aspect of this form to the Office of Planning and Performance Management. U.S. Dept. of the Interior, 1849 C. Street, NW, Washington, DC.

End Notes

- ¹ Jack & Jacobs, 97.
- ² Pulice & Kern.
- ³ Sanborn, 1907.
- ⁴ Barnes, 453.
- ⁵ Hill Directory Company, 1920.
- ⁶ Sanborn, 1919.

Roanoke River & Railroad Historic District Name of Property

Roanoke, VA County and State

- 7 Sanborn, 1951.
- ^e Jacobs, 15.
- ⁹ Jack & Jacobs, 124.
- ¹⁰ Ibid, 136.
- ¹¹ Berg, 60.
- ¹² Dalmas, 6.
- ¹³ Ibid, 41.
- ¹⁴ Ibid, 12.
- ¹⁵ Barnes, 535.
- ¹⁶ Ibid, 777.
- ¹⁷ Ibid, 646.
- ¹⁸ Dalmas, 35-41.

National Register of Historic Places Continuation Sheet

Roanoke River & Railroad Historic District Name of Property Roanoke, VA County and State

Name of multiple listing (if applicable)

Section number Additional Documentation Page 1

Index of Figures

Figure 1: Virginian Railway Passenger Depot, 1910.

Figure 2: Aerial view of the industrial area between the Roanoke River and the railroad lines, 1924.

Figure 3: Postcard from Adams, Payne & Gleaves Lumber Co, 1907.

Figure 4: "Bird's-Eye View of Plant." Adams, Payne & Gleaves Lumber Co, looking southeast, 1912.

Figure 5: View, looking southwest, of the Adams, Payne & Gleaves Lumber Co, 1922.

Figure 6: Roanoke Iron & Bridge Works, 1922.

Figure 7: Dominion Metal Products Corporation, 1912.

Figure 8: Virginia Can Company, 1922.

Figure 9: Aerial view of the Roanoke Railway & Electric Company complex, 1924.

Figure 10: Postcard with a view of the Walnut Avenue Bridge, undated.

NPS Form 10-900-a (Rev. 8/2002)

United States Department of the Interior National Park Service

National Register of Historic Places Continuation Sheet

Section number Additional Documentation Page 2

Passenger Stotion - Roonoke, Va. - Aug. 3, 1910

Figure 1: Virginian Railway Passenger Depot, 1910. Source: History Museum of Western Virginia, archives. Roanoke, VA.

Roanoke River & Railroad Historic District Name of Property Roanoke, VA County and State

Name of multiple listing (if applicable)

National Register of Historic Places Continuation Sheet

Section number Additional Documentation Page 3



Figure 2: Aerial view of the industrial area between the Roanoke River and the railroad lines, 1924. *Source:* Underwood and Underwood Aerial Photography, 1924. Virginia Room, Roanoke City Public Library.

Roanoke River & Railroad Historic District Name of Property Roanoke, VA County and State

Name of multiple listing (if applicable)

NPS Form 10-900-a (Rev. 8/2002)

United States Department of the Interior National Park Service

National Register of Historic Places Continuation Sheet

Roanoke River & Railroad Historic District Name of Property Roanoke, VA County and State

Name of multiple listing (if applicable)

Section number Additional Documentation Page 4





Figure 3: Postcard from Adams, Payne & Gleaves Lumber Co, 1907. Source: City of Roanoke, Department of Planning & Neighborhood Services. Roanoke, VA.



Figure 4: "Bird's-Eye View of Plant." Adams, Payne & Gleaves Lumber Co, looking southeast, 1912. *Source:* Jack, George S. and E.B. Jacobs. History of Roanoke County. Roanoke, Virginia: Stone Printing and Manufacturing Co., 1912.

National Register of Historic Places Continuation Sheet

Section number Additional Documentation Page 5



Adams, Payne and Gleaves, Inc .- "Everything for Building, but Hardware."

Figure 5: View, looking southwest, of the Adams, Payne & Gleaves Lumber Co, 1922.

Source: Roanoke, Virginia: A City of Enterprise, Energy and Progress. Roanoke, VA: Published for Roanoke Booster Club under the auspices of the Association of Commerce, 1922.

Roanoke River & Railroad Historic District Name of Property Roanoke, VA County and State

Name of multiple listing (if applicable)

National Register of Historic Places Continuation Sheet

Section number Additional Documentation Page 6




Figure 6: Roanoke Iron & Bridge Works, 1922.

Source: Roanoke, Virginia: A City of Enterprise, Energy and Progress. Roanoke, VA: Published for Roanoke Booster Club under the auspices of the Association of Commerce, 1922.



Figure 7: Dominion Metal Products Corporation, 1912. Source: Jack, George S. and E.B. Jacobs. History of Roanoke County. Roanoke, VA: Stone Printing and Manufacturing Co., 1912.

Roanoke River & Railroad Historic District Name of Property Roanoke, VA County and State

Name of multiple listing (if applicable)

National Register of Historic Places Continuation Sheet

Section number Additional Documentation Page 7

Roanoke River & Railroad Historic District Name of Property Roanoke, VA County and State

Name of multiple listing (if applicable)




Figure 8: Virginia Can Company, 1922.

Source: Roanoke, Virginia: A City of Enterprise, Energy and Progress. Roanoke, VA: Published for Roanoke Booster Club under the auspices of the Association of Commerce, 1922.

National Register of Historic Places Continuation Sheet

Section number Additional Documentation Page 8

Figure 9: Aerial view of the Roanoke Railway & Electric Company complex, 1924. Source: Underwood and Underwood Aerial Photography, 1924. Virginia Room, Roanoke City Public Library.

Roanoke River & Railroad Historic District Name of Property Roanoke, VA County and State

Name of multiple listing (if applicable)

National Register of Historic Places Continuation Sheet

Name of Property Roanoke, VA County and State Name of multiple listing (if applicable)

Roanoke River & Railroad Historic District

Section number Additional Documentation Page 9





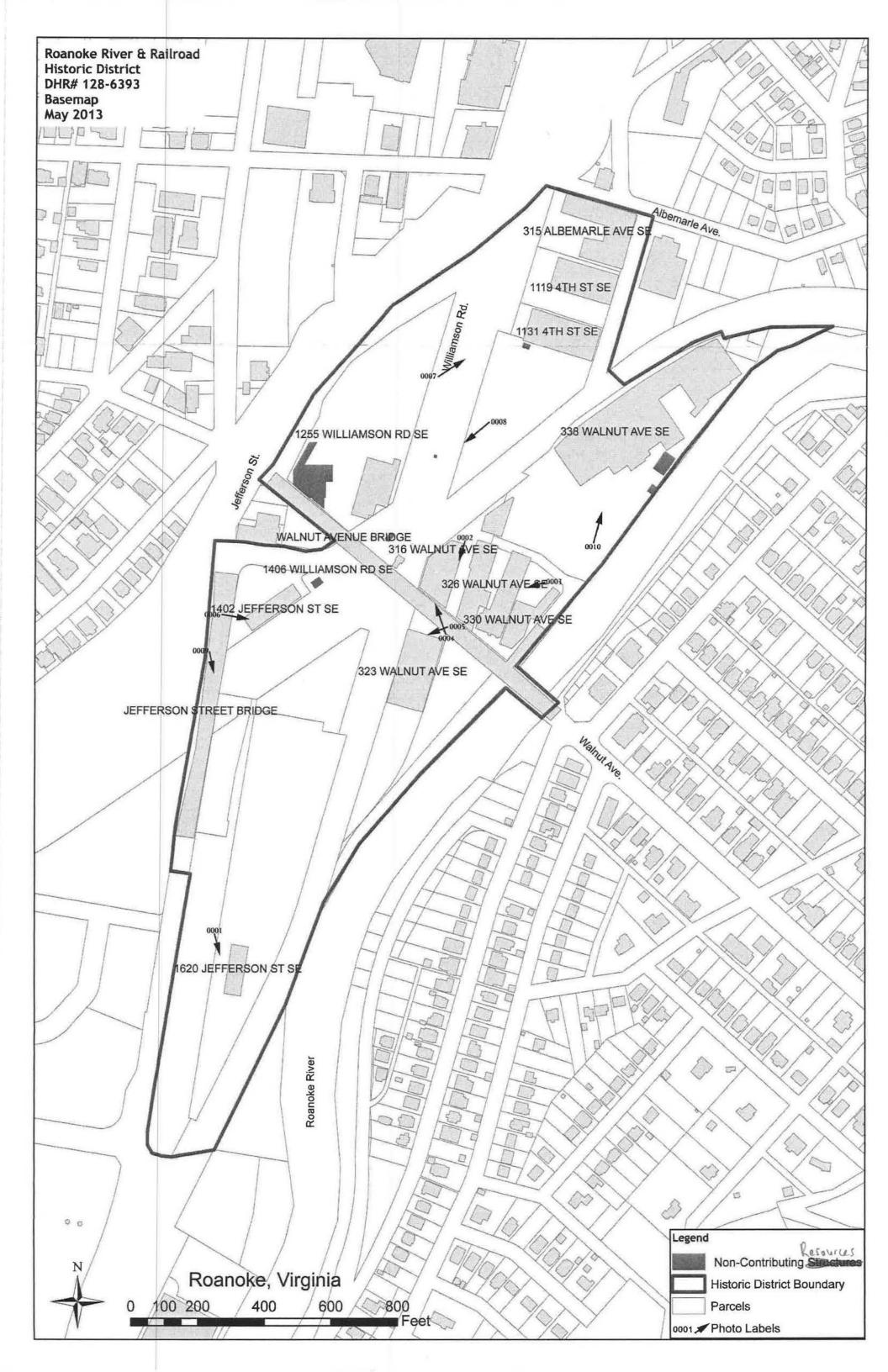
Figure 10: Postcard with a view of the Walnut Avenue Bridge, undated. *Source:* History Museum of Western Virginia, archives. Roanoke, VA.

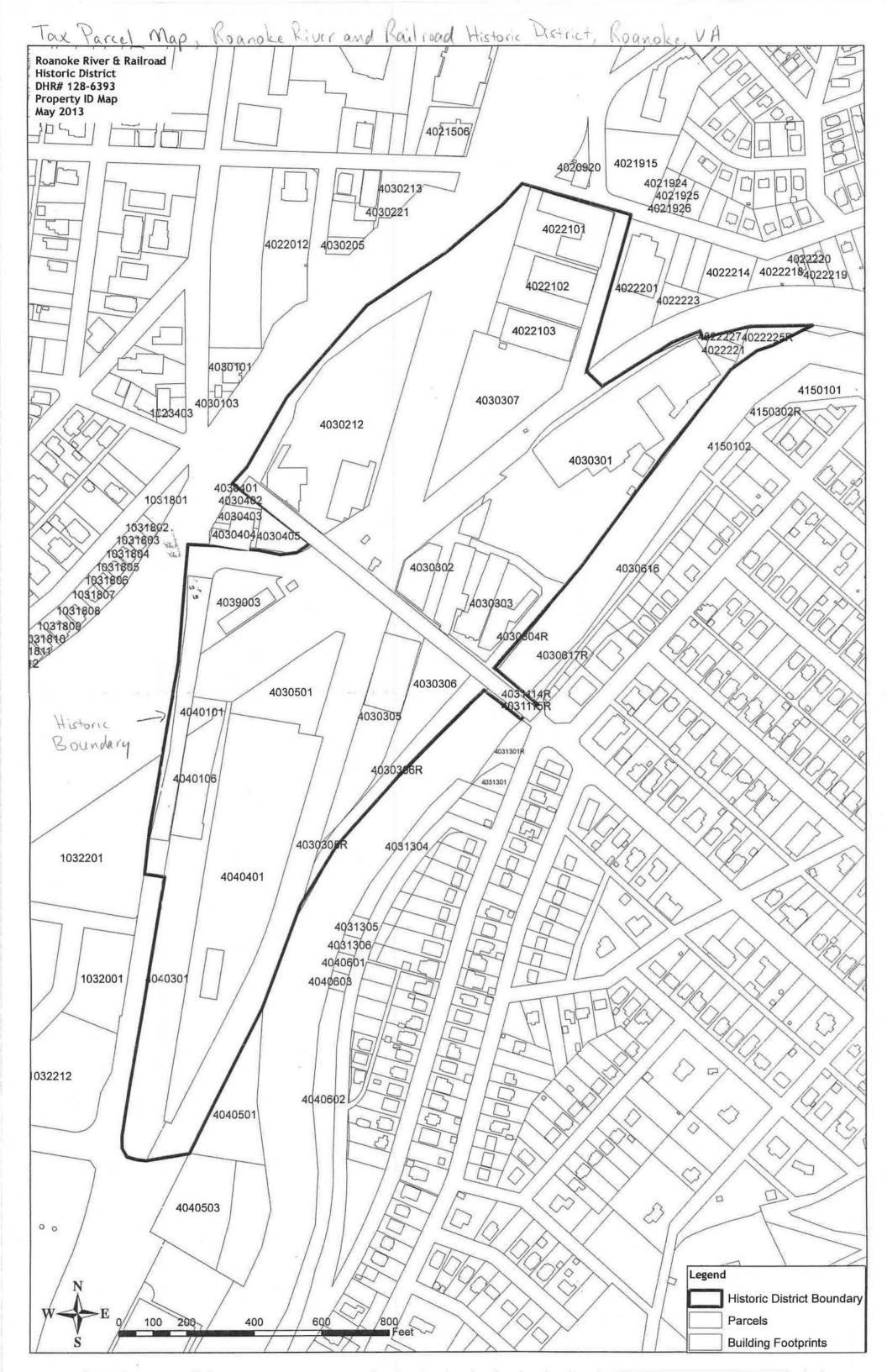
Roanoke River & Railroad HD - Roanoke, VA

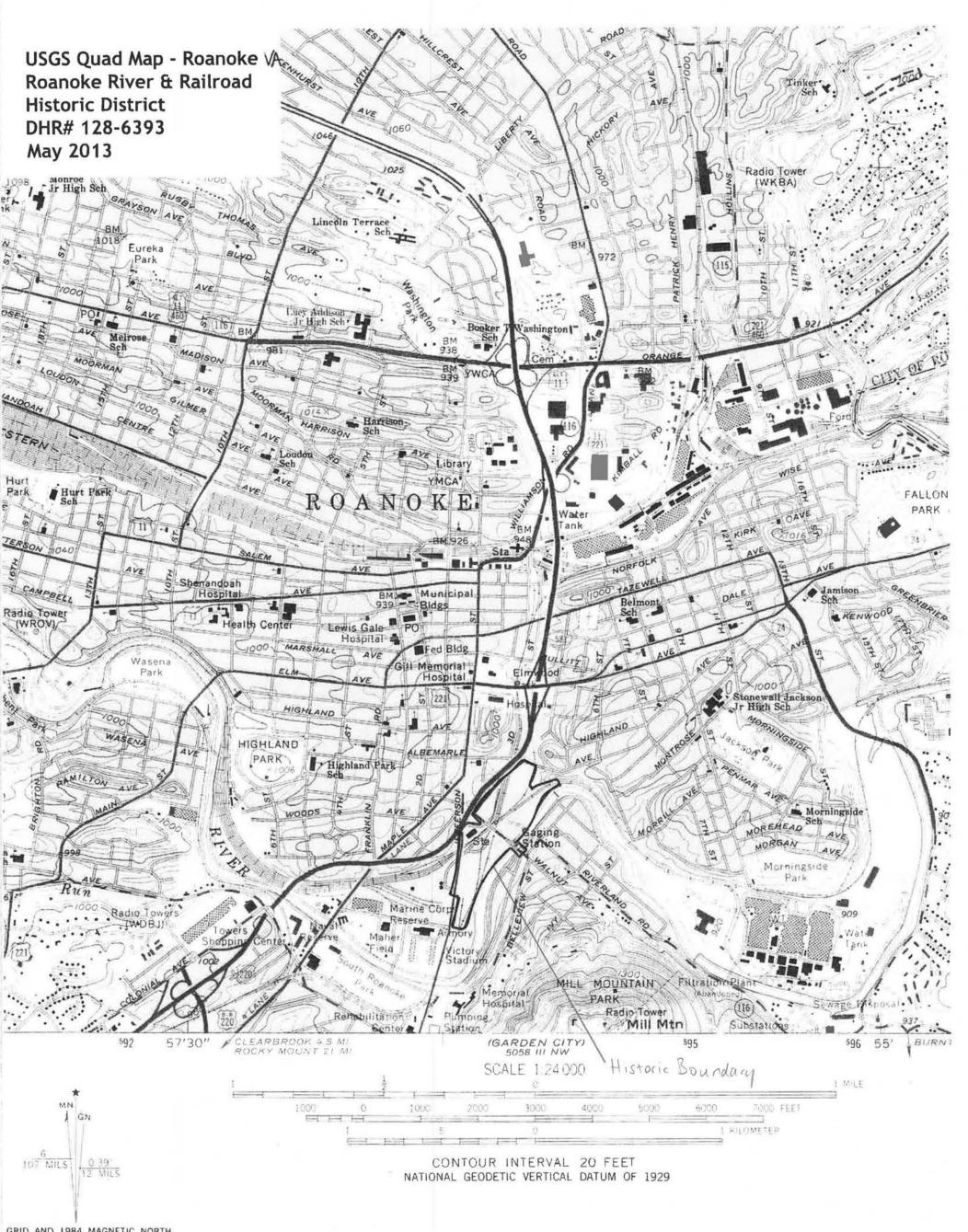


Nw Corner – Lat. 37.263256
 Long. -79.942722
 NE Corner - Lat. 37.263256
 Long. -79.935499

SE Corner – Lat. 37.255407 Long. -79.936367
SW Corner - Lat. 37.255407 Long. -79.942722







THIS MAP COMPLIES WITH NATIONAL MAP ACCURACY STANDARDS

GRID AND 1984 MAGNETIC NORTH CLINATION AT CENTER OF SHEET





















National Register of Historic Places

Note to the record

Additional Documentation: 2014

United States Department of the Interior National Park Service / National Register of Historic Places Registration Form NPS Form 10-900 OMB No. 1024-0018

Roanoke River & Railroad Historic District Name of Property Roanoke, VA County and State

Inventory

The following inventory lists the contributing resources within the Roanoke River & Railroad Historic District. It is organized alphabetically by street name and then numerically by street number. Each entry provides the address, building name (if applicable), date of construction, architectural style, current building use, VDHR File number, and the contributing status within the district. Whether a building is considered contributing or non-contributing was determined based on its integrity as it supports Criterion A (Industry and Transportation) and Criterion C (Architecture) during the Period of Significance (1892-1959).

Albemarle Avenue, SE

315 Albemarle Avenue, SE 128-5455 Primary Resource Information: Factory, Stories 2.00, Style: No Style, 1912	Other DHR Id #: 128	-6393-0001	
Individual Resource Status: Factory	Contributing	Total:	I
Fourth Street, SE			
1119 Fourth Street, SE 128-5456 Primary Resource Information: Ice House, Stories 2.00, Style: No Style, 1915	Other DHR Id #: 128	-6393-0002	
Individual Resource Status: Ice House	Contributing	Total:	1
1131 Fourth Street, SE 128-6393-0003 Primary Resource Information: Warehouse, Stories 1.00, Style: No Style, 195	Other DHR Id #: 50		
Individual Resource Status: Warehouse	Contributing	Total:	1
Individual Resource Status: Shed	Non-Contributing	Total:	1
Jefferson Street, SE			
Jefferson Street, SE 128-5435 Primary Resource Information: Bridge, Stories 0.00, Style: Art Deco, 1928	<i>Other DHR Id #:</i> 128	-6393-0004	
Individual Resource Status: Bridge	Contributing Structure	Total:	1
1402 Jefferson Street, SE 128-5461 Primary Resource Information: Depot, Stories 1.00, Style: Mixed, 1909	<i>Other DHR Id #:</i> 128	-6393-0005	
Individual Resource Status: Depot	Contributing	Total:	2
1620 Jefferson Street, SE 128-6393-0006 Primary Resource Information: Warehouse, Stories 1.00, Style: No Style, 190	Other DHR Id #: 06		
Individual Resource Status: Warehouse	Contributing	Total:	1
Walnut Avenue, SE			
Walnut Avenue, SE 128-5433 Primary Resource Information: Bridge, Stories 0.00, Style: Art Deco, 1927	Other DHR Id #: 128	-6393-0008	
Individual Resource Status: Bridge	Contributing Structure	Total:	1
323 Walnut Avenue, SE 128-5458	323 Walnut Avenue, SE 128-5458 Other DHR Id #: 128-6393-0		

United States Department of the Interior National Park Service / National Register of Historic Places Registration Form NPS Form 10-900 OMB No. 1024-0018

oanoke River & Railroad Historic District Roanoke, VA			
Name of Property County and State			
Primary Resource Information: Warehouse, Stories 1.00, Style: No S	Style, 1912		
Individual Resource Status: Warehouse	Contributing	Total:	
326 Walnut Avenue, SE and 316 Walnut Avenue, SE 128-5459 Primary Resource Information: Warehouse, Stories 2.00, Style: No S	Other DHR Id #: 128	-6393-0010	
Tranary Resource Information. Watenouse, Stories 2.00, Style. 100	style, 1927		
Individual Resource Status: Warehouse	Contributing	Total:	
Individual Resource Status: Dock	Contributing Structure	Total:	
Individual Resource Status: Garage	Contributing	Total:	
330 Walnut Avenue, SE 128-5460	Other DHR Id #: 128	-6393-0011	
Primary Resource Information: Factory, Stories 1.00, Style: No Style	e, 1912		
Individual Resource Status: Factory	Contributing	Total:	
338 Walnut Avenue, SE 128-5457	Other DHR Id #: 128	-6393-0012	
Primary Resource Information: Factory, Stories 1.00, Style: No Style	e, 1911		
Individual Resource Status: Factory	Contributing	Total:	
Individual Resource Status: Office/Office Building.	Non-Contributing	Total:	
Individual Resource Status: Shelter	Non-Contributing Structu	re Total:	
Williamson Road, SE			
1255 Williamson Road, SE 128-5462	<i>Other DHR Id #:</i> 128	-6393-0013	
Primary Resource Information: Warehouse, Stories 2.00, Style: No S	Style, 1910		
Individual Resource Status: Warehouse	Contributing	Total:	1
Individual Resource Status: Office/Office Building	Non-Contributing	Total:	
1406 Williamson Road, SE 128-6393-0007	Other DHR Id #:		
Primary Resource Information: Rail-Related, Stories 1.00, Style: No	Style, 1946		
Individual Resource Status: Rail-Related	Contributing	Total:	
Individual Resource Status: Rail-Related	Non-Contributing Structu	re Total:	
Le divide al Deserver Clatter Dall Delated	Non-Contributing Object		
Individual Resource Status: Rail-Related	Non-Contributing Object	1 0+6+++	

UNITED STATES DEPARTMENT OF THE INTERIOR NATIONAL PARK SERVICE

NATIONAL REGISTER OF HISTORIC PLACES EVALUATION/RETURN SHEET

REQUESTED ACTION: ADDITIONAL DOCUMENTATION

PROPERTY Roanoke River and Railroad Historic District NAME:

MULTIPLE NAME:

STATE & COUNTY: VIRGINIA, Roanoke

DATE	RECEIVED:	21/08/13	DATE OF	PENDING LIST:	
DATE	OF 16TH DAY:	5.28.14	DATE OF	45TH DAY:	12/25/13
DATE	OF WEEKLY LIST:				7.18 14
					hered C

REFERENCE NUMBER: 13000994

REASONS FOR REVIEW:

APPEAL:	N	DATA PROBLEM:	N	LANDSCAPE:	N	LESS THAN 50 YEARS:	Ν
OTHER:	Ν	PDIL:	Ν	PERIOD:	N	PROGRAM UNAPPROVED:	N
REQUEST:	Ν	SAMPLE:	Ν	SLR DRAFT:	Ν	NATIONAL:	Ν

COMMENT WAIVER: N

ACCEPT RETURN REJECT DATE

ABSTRACT/SUMMARY COMMENTS:

Additional Documentation Approved

RECOM. /CRITERIA CCOPT	nin 1
REVIEWER Eason Beall	DISCIPLINE History
TELEPHONE	DATE 7.14.14

DOCUMENTATION see attached comments Y/N see attached SLR Y/N

If a nomination is returned to the nominating authority, the nomination is no longer under consideration by the NPS.

National Register of Historic Places Memo to File

Correspondence

The Correspondence consists of communications from (and possibly to) the nominating authority, notes from the staff of the National Register of Historic Places, and/or other material the National Register of Historic Places received associated with the property.

Correspondence may also include information from other sources, drafts of the nomination, letters of support or objection, memorandums, and ephemera which document the efforts to recognize the property.

UNITED STATES DEPARTMENT OF THE INTERIOR NATIONAL PARK SERVICE

NATIONAL REGISTER OF HISTORIC PLACES EVALUATION/RETURN SHEET

REQUESTED ACTION: NOMINATION

PROPERTY Roanoke River and Railroad Historic District NAME:

MULTIPLE NAME:

STATE & COUNTY: VIRGINIA, Roanoke

DATE RECEIVED: 11/08/13 DATE OF PENDING LIST: 12/09/13 DATE OF 16TH DAY: 12/24/13 DATE OF 45TH DAY: 12/25/13 DATE OF WEEKLY LIST:

REFERENCE NUMBER: 13000994

REASONS FOR REVIEW:

APPEAL: N DATA PROBLEM: N LANDSCAPE: N LESS THAN 50 YEARS: N OTHER: N PDIL: N PERIOD: N PROGRAM UNAPPROVED: N REQUEST: N SAMPLE: N SLR DRAFT: N NATIONAL: N COMMENT WAIVER: N

_reject _12-24-13 ATE RETURN ACCEPT

ABSTRACT/SUMMARY COMMENTS:

Entered in The National Register of Historic Piaces

RECOM./CRITERIA

REVIEWER

DISCIPLINE

TELEPHONE

DATE

DOCUMENTATION see attached comments Y/N see attached SLR Y/N

If a nomination is returned to the nominating authority, the nomination is no longer under consideration by the NPS.

	ALC: N	See.
	輸	The second
	槛	
A CONTRACTOR	TAT	Sec. 1



COMMONWEALTH of VIRGIN

Department of Historic Resources

2801 Kensington Avenue, Richmond, Virginia 23221

Kathleen S. Kilpatrick Director

Tel: (804) 367-2323 Fax: (804) 367-2391 TDD: (804) 367-2386 www.dhr.virginia.gov

November 6, 2013

Mr. Paul Loether Chief, National Register of Historic Places and National Historic Landmarks Programs National Park Service 2280 National Register of Historic Places 1201 "I" (Eye) Street, N.W. Washington D.C. 20005

RE: Barton Lodge, Bath County; John Wesley Methodist Episcopal Church and Cemetery, Bath County; Switchback School, Bath County; Three Hills, Bath County; Elmwood Farm and Browning Store (2013 Boundary Increase), Culpeper County; C. P. Jones House and Law Office, Highland County; Huntland, Loudoun County; The White House, Page County; Major James Woods House, Nelson County; Robinson House, City of Richmond; Roanoke River and Railroad Historic District, City of Roanoke, Virginia

Dear Mr. Loether:

The enclosed nominations, referenced above, are being submitted for inclusion in the National Register of Historic Places. The nominations have been considered, and approved, by the State Review Board and the SHPO has recommended them for listing. Any letters of comment or objection have been copied at the end of the nomination material, along with any FPO notification letters.

Should you have any questions, please do not hesitate to contact me. My direct phone line is 804-482-6439.

Sincerely,

Lena Sweeten McDonald National/State Register Historian

Enclosures

Administrative Services 10 Courthouse Ave. Petersburg, VA 23803 Tel: (804) 862-6416 Fax: (804) 862-6196 Capital Region Office 2801 Kensington Avenue Richmond, VA 23221 Tel: (804) 367-2323 Fax: (804) 367-2391 Tidewater Region Office 14415 Old Courthouse Way 2nd Floor Newport News, VA 23608 Tel: (757) 886-2807 Fax: (757) 886-2808 Western Region Office 962 Kime Lane Salem, VA 24153 Tel: (540) 387-5396 Fax: (540) 387-5446 Northern Region Office 5357 Main Street P.O. Box 519 Stephens City, VA 22655 Tel: (540) 868-7030 Fax: (540) 868-7033

Douglas W. Domenech Secretary of Natural Resources



COMMONWEALTH of VIRGINIA

Department of Historic Resources

2801 Kensington Avenue, Richmond, Virginia 23221

Molly Joseph Ward Secretary of Natural Resources

May 27, 2014

Mr. Paul Loether Chief, National Register of Historic Places and National Historic Landmarks Programs National Park Service 2280 National Register of Historic Places 1201 "I" (Eye) Street, N.W. Washington D.C. 20005

RE: Correction to Roanoke River and Railroad Historic District, City of Roanoke, Virginia

Dear Mr. Loether:

The enclosed nomination correction, referenced above, is being submitted for inclusion in the National Register of Historic Places. The garage at 316 Walnut Avenue (secondary resource) was originally grouped in a survey record with the Roanoke Railway and Electric Company trolley barn at 323 Walnut Avenue (VDHR 128-5458). These properties were grouped together when they were first surveyed in 1999. During research for a tax credit application, additional information was found that shows a functional relationship existed between 316 Walnut Avenue and 326 Walnut Avenue (VDHR 128-5459), rather than between 323 and 316 Walnut. The buildings at 326 and 316 Walnut were built by Appalachian Power (AEP) as part of their complex.

The enclosed two pages provided *corrected* inventory entries for 323 Walnut Avenue and 316 and 326 Walnut Avenue in Section 7 of the historic district nomination. All are contributing to the historic district, so the district sketch map has not been revised. Please note that the district's historic boundaries *have not been changed*.

Should you have any questions, please do not hesitate to contact me. My direct phone line is 804-482-6439.

Sincerely,

Lena Sweeten McDonald National/State Register Historian

K 316 Walnut Ave "Garage" resourceassociated with 326 d 316 Walnut Ave, not 323 Walnut Ave.

Enclosures

Administrative Services 10 Courthouse Ave. Petersburg, VA 23803 Tel: (804) 862-6408 Fax: (804) 862-6196 Capital Region Office 2801 Kensington Avenue Richmond, VA 23221 Tel: (804) 367-2323 Fax: (804) 367-2391 Tidewater Region Office 14415 Old Courthouse Way 2nd Floor Newport News, VA 23608 Tel: (757) 886-2818 Fax: (757) 886-2808 Western Region Office 962 Kime Lane Salem, VA 24153 Tel: (540) 387-5443 Fax: (540) 387-5446 Northern Region Office 5357 Main Street P.O. Box 519 Stephens City, VA 22655 Tel: (540) 868-7029 Fax: (540) 868-7033

Julie V. Langan Director

Tel: (804) 367-2323 Fax: (804) 367-2391

www.dhr.virginia.gov